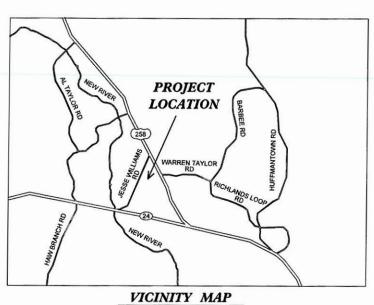
APPENDIX C

As-Built Plan Sheet



NOT TO SCALE

DIRECTIONS FROM RALEIGH:
PROCEED EAST ON I-40 FOR APPROXIMATELY 74 MILES. THEN TAKE EXIT 373 FOR
NC-24 E/ NC-903 TOWARDS KENANSVILLE. TAKE A LEFT OFF I-40 ONTO NC-24 E/ NC-903.
AFTER 6 MILES TAKE A RIGHT TO STAY ONTO NC-24 E. IN 19 MILES TAKE A LEFT ONTO
JESSE WILLIAMS RD. THE SITE WILL BE ON THE RIGHT APPROXIMATELY 0.8 MILES UP

NCDENR DIVISION OF MITIGATION SERVICES

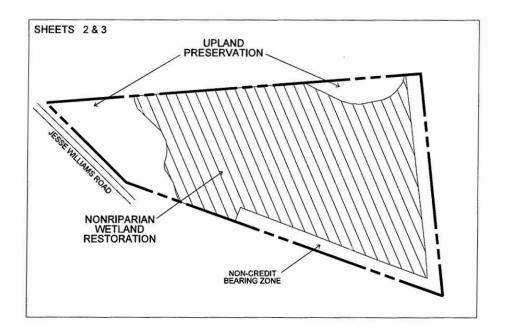
95362 N.C. 1 3

AS-BUILT PLAN

BEAR BASIN RESTORATION SITE

ONSLOW COUNTY, NORTH CAROLINA WHITE OAK RIVER BASIN

UPPER NEW RIVER WATERSHED 03030001010010



INDEX OF SHEETS

- AS-BUILT TITLE SHEET
- AS-BUILT SITE PLAN AS-BUILT PLANTING PLAN

GRAPHIC SCALES

-50 -25 0 SITE AND PLANTING PLANS

PROJECT DATA

NONRIPARIAN WETLAND RESTORATION = 8.6 ACRES

KCI Associates of North Carolina, P.A. SUITE 220 LANDMARK CENTER II, 460ISIX FORKS RD., RALEIGH, NC 27609

FNGINEERS . PLANNERS . ECOLOGISTS

GARY M. MRYNCZA, P.E. PROJECT ENGINEER

Prepared in the Office of:

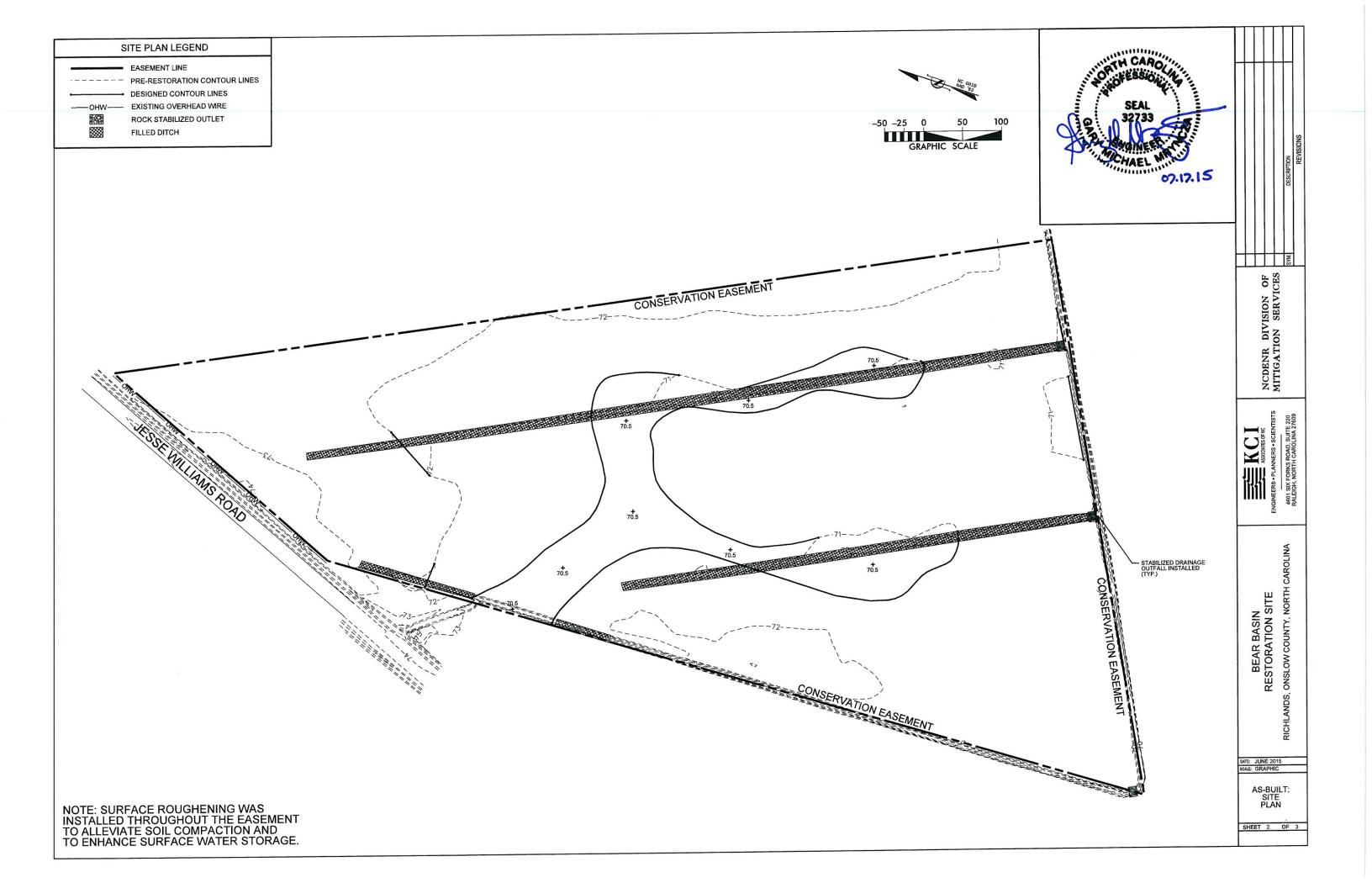
TIM MORRIS WETLAND DESIGN



Prepared for:

NCDENR DIVISION OF MITIGATION SERVICES

> JEFF JUREK CONTRACT ADMINISTRATOR

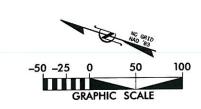



WETLAND PLANTING ZONE

NON-RIPARIAN WETLAND RESTORATION HARDWOOD FLATS VEGETATIVE COMMUNITY

18" - 24" BARE ROOT MATERIAL 971 STEMS/ACRE, RANDOM SPECIES PLACEMENT

COMMON NAME	SCIENTIFIC NAME	WETLAND INDICATOR	% OF TOTAL	# OF PLANTS
CHERRYBARK OAK	QUERCUS PAGODA	FAC	22	2200
BALD CYPRESS	TAXODIUM DISTICHUM	OBL	15	1500
RIVER BIRCH	BETULA NIGRA	FACW	11	1100
TULIP POPLAR	LIRIODENDRON TULIPIFERA	FACW	11	1100
WATER OAK	QUERCUS NIGRA	FAC	10	1000
WILLOWOAK	QUERCUS PHELLOS	FACW-	7	700
GREEN ASH	FRAXINUS PENNSYLVANICA	FACW	6	600
BUTTON BUSH	CEPHALANTHUS OCCIDENTAL	IS OBL	5	500
SWEETBAY MAGNOLIA	MAGNOLIA VIRGINIANA	FACW	5	500
RED CHOKEBERRY	ARONIA ARBUTIFOLIA	FACW	2	250
HIGHBUSH BLUEBERRY	VACCINIUM CORYMBOSUM	FACW	2	250
SWAMP CHESTNUT OAK	QUERCUS MICHAUXII	FACW-	2	200
PERSIMMON	DIOSPYROS VIRGINIANA	FAC	2	200
	DIOOF FROD VIRGINIAN	12.5.55	100	10.100





CONSERVATION EASEMENT CONSERVATION EASEMENT SESSE NILLANS ROAD THE CONSERVATION EASEMENT UPLAND PLANTING ZONE 18" - 24" BARE ROOT MATERIAL 1000 STEMS/ACRE, RANDOM SPECIES PLACEMENT WETLAND INDICATOR % OF TOTAL # OF PLANTS SCIENTIFIC NAME **COMMON NAME** QUERCUS PAGODA LIRIODENDRON TULIPIFERA QUERCUS SHUMARDII DIOSPYROS VIRGINIANA FACW FACU FAC 600 400 300 300 CHERRYBARK OAK TULIP POPLAR SHUMARD OAK PERSIMMON

1600

NCDENR DIVISION OF MITIGATION SERVICES

ONSLOW COUNTY, NORTH CAROLINA BEAR BASIN RESTORATION SITE

DATE: JUNE 2015 SCALE: GRAPHIC

AS-BUILT: PLANTING PLAN

SHEET 3 OF 3