NOT AN INSTRUMENT PROJECT

Mitigation Plan Black Gum Creek Wetland Restoration Site DMS Project Number 97063 Robeson County, North Carolina Lumber River Basin Cataloging Unit 03040203



Prepared for:

NC Department of Environmental Quality Division of Mitigation Services 1652 Mail Service Center Raleigh, NC 27699 Mitigation Plan Final June 2016 Black Gum Creek Wetland Restoration Site DMS Project Number 97063 Robeson County, North Carolina Lumber River Basin Cataloging Unit 03040203

Prepared for:

NC Department of Environmental Quality Division of Mitigation Services 1652 Mail Service Center Raleigh, NC 27699

EXECUTIVE SUMMARY

The Black Gum Creek Project (project) is a wetland rehabilitation and preservation project being constructed for the NC Division of Mitigation Services (DMS). The Project site is a former agricultural field in the Lumber River Basin, 8-digit HUC 03040203, in northwest Robeson County. The project is located approximately 6 miles north of Maxton, off Modest Rd.

Portions of the site have been cleared and ditched to facilitate agriculture. The site offers an opportunity to rehabilitate remaining wetlands on-site and preserve existing forested wetlands.

The Lumber River Basin Restoration Priorities state that the goals for the Black Gum Creek 14-digit HUC are:

• Replacing buffer

- Repairing channelized streams
- Preservation of existing resources.

Additional goals for the project include:

- Restoring a hardwood flat vegetation community
- Expanding forested wetland complex

These project goals will be addressed through the following objectives

- Plant native tree/shrub species
- Preserve existing hardwood flat/pocosin wetlands

The project site will be monitored for five years for vegetative and hydrology success.

Black Gum Creek Site, Robeson County #97063								
	Mitigation Credits							
	Riparian Non-Ripari Stream Wetland Wetland							
Туре	R	RE	R	RE	R	RE		
Acres	-			-	9.9	77.0		
Ratio			-	-	1.5	10.0		
Credits	-	-	-	-	6.6	7.7		
Total Credits	-	-	-	-	6.6	7.7		

Table of Contents

1.0 Restoration Project Goals and Objectives	1
2.0 Site Selection	1
2.1 Directions	1
2.2 Site Selection	2
2.3 Vicinity Map	3
2.4 Watershed Map	4
2.5 Soil Survey	5
2.6 Current Condition Plan View	6
2.7 Existing Hydrology Features	7
2.8 Historical Condition Aerials	8
2.9 Site Photographs	9
3.0 Site Protection Instrument	10
3.1 Site Protection Instrument Summary Information	10
3.2 Site Protection Figure	11
4.0 Baseline Information	12
4.1 Watershed Summary Information	13
4.2 Wetland Summary Information	13
4.3 Regulatory Considerations	13
5.0 Determination of Credits	14
6.0 Mitigation Work Plan	15
6.1 Targeted Wetland Types and Communities	15
6.2 Design Parameters	15
6.3 Proposed Mitigation Plan View	16
7.0 Maintenance Plan	17
8.0 Performance Standards	
9.0 Monitoring Requirements	
10.0 Long Term Management Plan	19

11.0 Adaptive Management Plan	19
12.0 Financial Assurances	
13.0 Other Information	20
13.1 Definitions	20
13.2 References	20

Appendix A - Site Protection Instrument

Appendix B - Baseline Information Data

USACE Jurisdictional Determination

- FHWA Categorical Exclusion Form
- DWR Letter

Appendix C - Mitigation Work Plan Data and Analyses

- Soils Report
- Interagency Review Team (IRT) Memo
- Hydrographs

Appendix D - Project Plan Sheet

1.0 RESTORATION PROJECT GOALS AND OBJECTIVES

DMS develops River Basin Restoration Priorities to guide its restoration activities within each of the 54 cataloging units. RBRPs delineate specific watersheds that exhibit both need and opportunity for stream, wetland and riparian buffer restoration. These watersheds are called Targeted Local Watersheds (TLWs) and receive priority for DMS planning and restoration project funds.

The project site is located in Lumber River Basin in the 14-digit HUC 03040203020010, Lumber River watershed. This watershed has been designated a Targeted Local Watershed by DMS in the <u>2008 Lumber River Basin Restoration Priorities (RBRP)</u>. The watershed is characterized by 50% forested and 41% agricultural area.

The Lumber River Basin Restoration Priorities state the goals for the Black Gum Creek 14-digit HUC are:

- Replacing buffer
- Repairing channelized streams
- Preservation of existing resources.

Additional goals for the project include:

- Restoring a hardwood flat vegetation community
- Expanding forested wetland complex

The project goals will be addressed through the following objectives

- Plant native tree/shrub species
- Preserve existing hardwood flat forested wetland

2.0 SITE SELECTION

2.1 Directions

- From Raleigh (79° 19' 49" W, 34° 49' 9" N)
- Take I-95 S to exit 41, NC-59
- Turn right onto NC-59 N
- After 0.7 mile turn left onto Shipman Rd
- After 1.0 mile turn right on US 301-S
- After 2.4 miles turn right onto NC-71 S
- After 6.6 miles turn right onto NC 20/W Main St.
- After 5.8 miles turn left onto N Old Wire Rd
- After 11.0 miles continue onto Modest Rd

• After 1.6 miles turn right onto Winston Rd

2.2 Site Selection

The site is part of the 03040203 USGS Catalog Unit located in the Lumber River Basin. The Lumber River Basin straddles the border of North and South Carolina and is populated with small municipalities with the exception of Lumberton. The populations within the site are stable and land use is predominantly forests and agriculture.

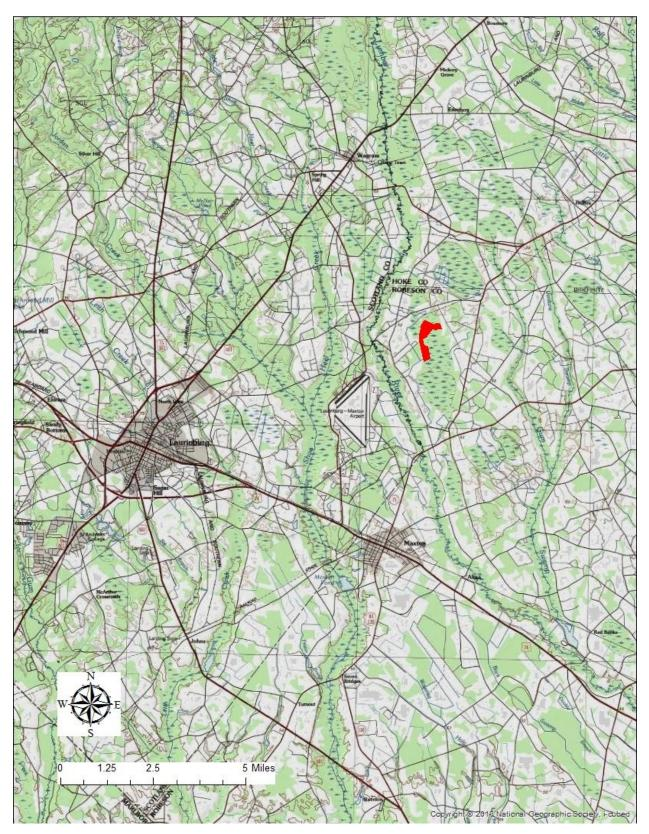
The project site is surrounded by forested areas and agricultural parcels. The nearest access is from Modest Rd near Maxton, NC. The site is located on an interstream divide between the Lumber River and Black Gum Swamp. The site has been altered since the mid-80s. Areas have been ditched and former wetlands were cleared. The existing site conditions are shown in Section 2.6. The site has some areas exhibiting wetland hydrology and soils but are lacking in hydrophytic vegetation, labeled Hydric Soils in Section 2.6. Several ditch features exist on the site as shown in Section 2.7. The project site is characterized as being a non-riparian wetland area, see letter from DWQ in Appendix B.

Historic aerials, found in Section 2.8, were examined for any information about changes to hydrology and vegetation. The historical aerials were obtained from USGS Earth Explorer for 1950, 1976, 1981 and 1987. The site was cleared and ditched between 1981 and 1987 and has been in agricultural production since it was cleared.

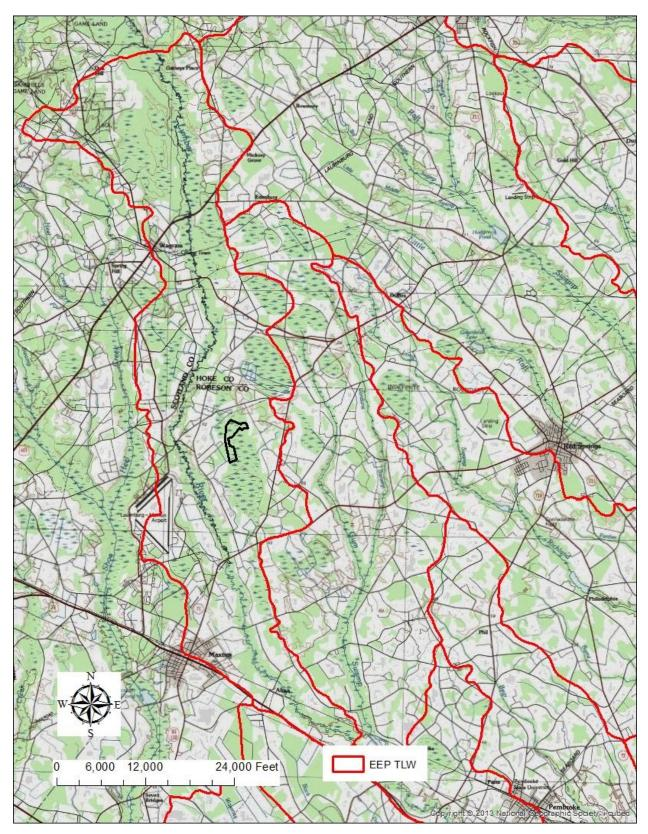
The majority of the site lies within the Atlantic Southern Loam Plains (Level IV 65I) ecoregion of the Atlantic Coastal Plain physiographic region. A very small portion on the western edge is categorized as Southeastern Floodplains and Low Terrace (Level IV 65p).

An in depth soil investigation was completed in February 2014 by a licensed soil scientist, documenting the soils and hydrology on-site. A report can be found Appendix C. The soils within the wetland reestablishment areas are mainly Plummer, Rains and Rutlege. The soils in the preservation areas are Plummer and Rutlege.

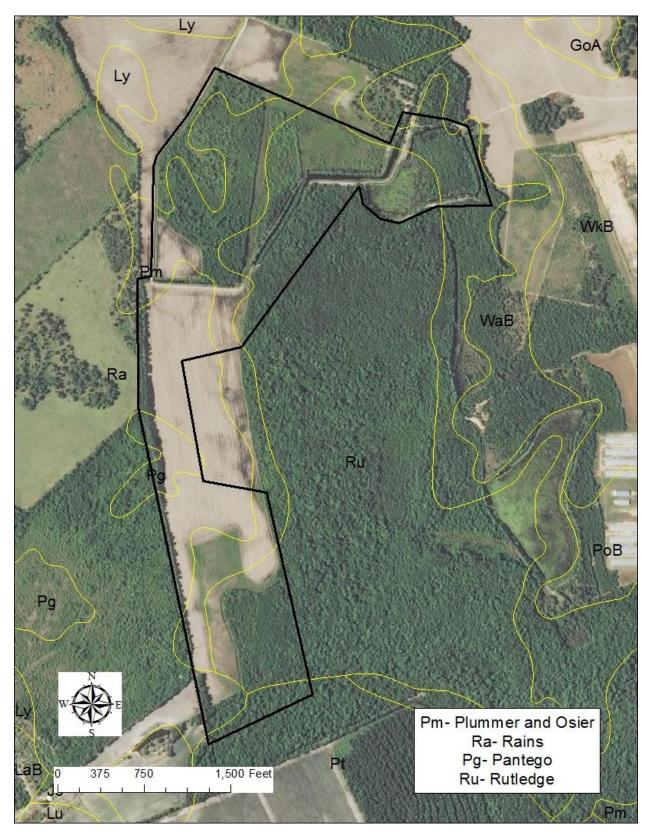
2.3 Vicinity Map



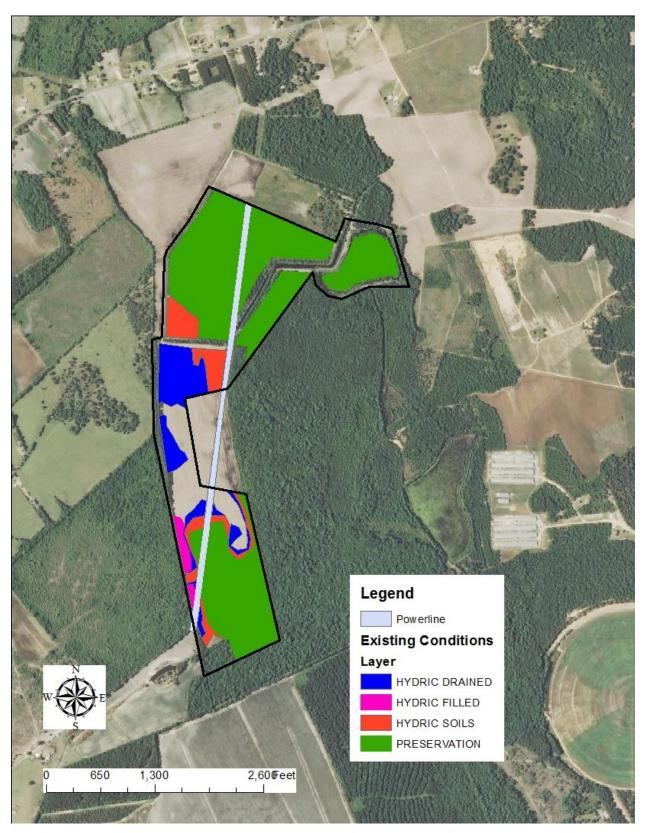
2.4 Watershed Map



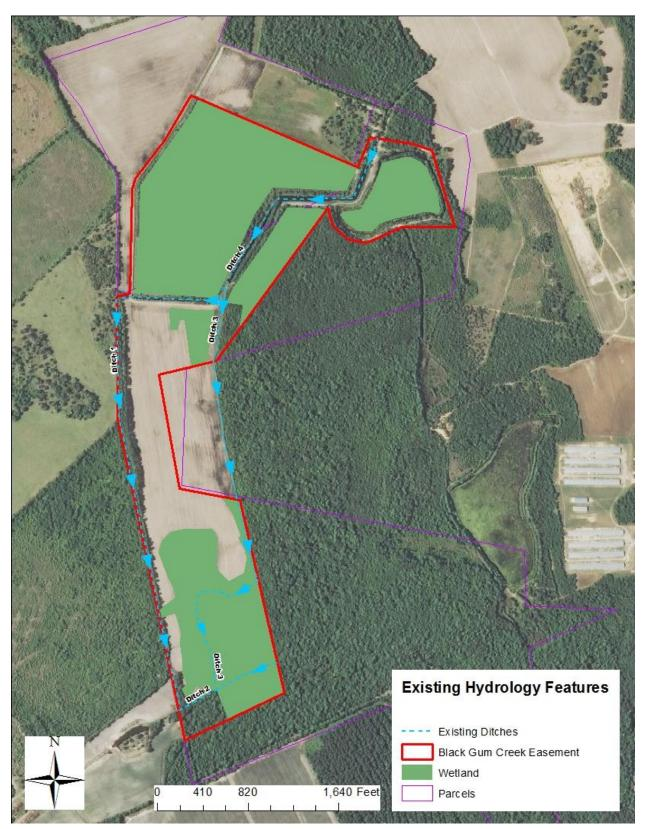
2.5 Soils Map



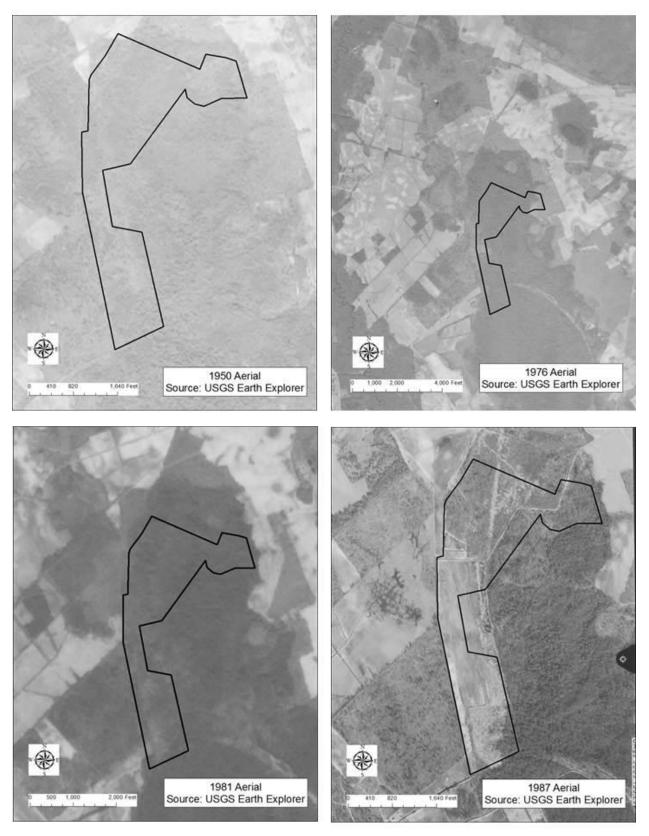
2.6 Existing Conditions



2.7 Existing Hydrology Features



2.8 Historical Aerials



2.9 Site Photographs



Date 3/5/2014 Looking South



Date 3/5/2014 Looking East near successional area

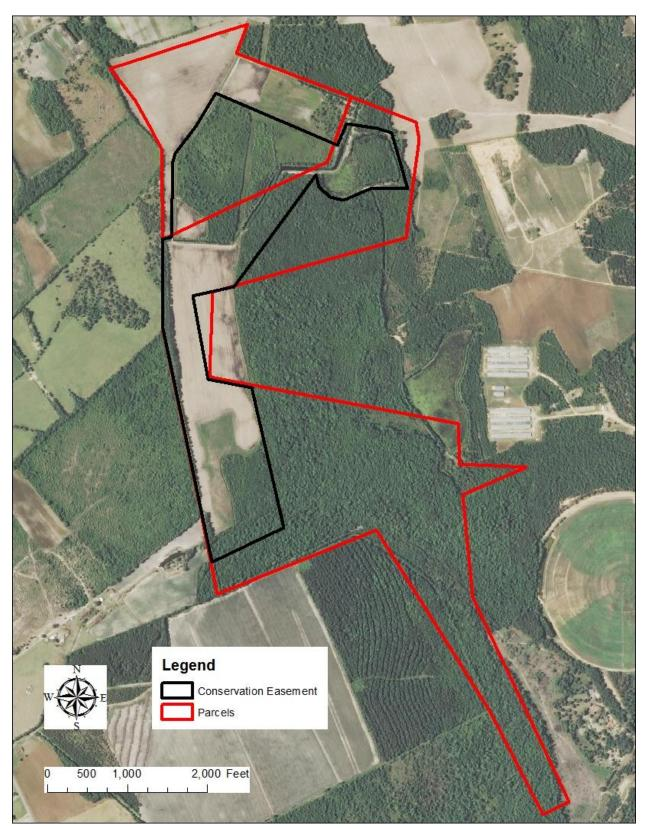
3.0 SITE PROTECTION INSTRUMENT

3.1 Site Protection Instrument Summary Information

The land required for construction, management and stewardship of the mitigation project includes the following parcels. The conservation easement document was finalized in February 2006.

	Landowners	County	Site Protection Instrument	Deed Book and Page Number	Acreage Protected
Parcel A	C.R. & Shirley Creech	Robeson	Conservation Easement	DB 1518 PG 1-9	147.47

3.2 Site Protection Instrument



4.0 BASELINE INFORMATION

Project Information						
Project Name	Black Gum Creek					
County	Robeson					
Project Area (acres)		147.47				
Project Coordinates (lat. & long.)	79)°19'44" W 34°4	9'12" N			
Project Waters	hed Summary	Information				
Physiographic Province	Coastal Plain					
River Basin	Lumber					
USGS Hydrologic Unit 8-Digit	3040203	USGS Hydrologic Unit 14-Digit	03040203020010			
DWR Sub-basin		03-07-51				
Project Drainage Area (ac)		N/A				
Project Drainage Area %		<1%				
CGIA Land Use Classification	50%	Forested, 41% A	griculture			
Existing Wetla	nd Summary	Information				
Parameters	1	3				
Size of Wetland (acres)	9.9	10	67			
Wetland Type	Non-riparian	Non-riparian	Non-riparian			
Mapped Soil Series	Rains & Plummer/ Osier	Plummer/Osier & Rutledge	Rutledge			
Drainage Class	Poorly & Very Poorly Drained	Very Poorly Drained	Very Poorly Drained			
Soil Hydric Status	Hydric	Hydric	Hydric			
Source of Hydrology	Precipitation	Precipitation	Precipitation			
Hydrologic Impairment	None	None	None			
Existing Vegetation	Crops	Successional	Forested			
Percent composition of exotic invasive vegetation	0%	0%	0%			
Regulat	ory Considera	tions				
Regulation	Applicable Resolved Documenta					
Waters of the U.S. Section 404	Yes	Yes	Jurisdictional Determination			
Waters of the U.S. Section 401	Yes	Yes	Jurisdictional Determination			
Endangered Species Act	N/A	N/A	N/A			
Historic Preservation Act	N/A N/A N/A					

Coastal Zone Management Act (CZMA)/ Coastal Area Management Act (CAMA)	N/A	N/A	N/A
FEMA Floodplain Compliance	N/A	N/A	N/A
Essential Fisheries Habitat	N/A	N/A	N/A

4.1 Watershed Summary Information

The site is part of the 03040203 USGS Cataloging Unit located with the Lumber River Basin (Lumber River Watershed). The Lumber River Basin straddles the border of North and South Carolina. The populations of the counties within the watershed are stable and land use is predominately agricultural. The surrounding areas are not likely to be developed in the near future.

The site is classified as non-riparian and is on an interstream divide between the Lumber River to the west and Gum Swamp to the east. The surrounding areas are mainly agricultural fields with very little impervious surface.

4.2 Wetland Summary Information

There are approximately 9.9 acres with wetland hydrology and hydric soils, but lack wetland vegetation. This area is being used for agricultural purposes. There are two jurisdictional wetlands, 10 acres of a successional wetland and forested hardwood flat. The vegetation composition of the successional wetland is *Liquidambar styraciflua, Acer rubrum, Rubus spp., Diospyros virginiana* and *Rhus spp.* There is another forested hardwood flat/pocosin, 67.0 acres, located along the eastern and northern portions of the conservation easement, which includes an area that is currently impounded, likely a result of beaver activity. The vegetation is comprised of *Magnolia virginana, Acer rubrum, Liriodendron tulipifera, Pinus taeda* and *Nyssa bilfora*. All of the on-site wetlands have hydrology driven by rainwater and are not subject to overland flooding.

4.3 Regulatory Considerations

A jurisdictional determination was approved by the US Army Corps of Engineers on January 6, 2016. Once the jurisdictional boundaries of the wetlands were determined and formalized through the jurisdictional determination process, the potential of restoring functions of the existing wetland areas using the definitions of "rehabilitation" and 'reestablishment" provided in 40 CFR Part 230(Final Rule).

There a no permits required for this project because it is planting only, there are no land disturbing activities.

5.0 DETERMINATION OF CREDITS

						Robeson C ct # 97063	Junty						
					Mitigatio	n Credits							
	Str	Stream Ripa		Riparian Wetland		Non-riparian Wetland				Nitrogen Nutrient Offset	Phosphorous Nutrient Offse		
Туре	R	RE	R	RE	R	RE							
Linear Feet/Acres					9.9	77							
Total Credits	-	-	-	-	6.6	7.7							
					Project Co	mponents							
Project Compone -or- Reach ID	31	ationing/ ocation		kisting ge/Acrea	age	Approach (PI, PII etc		Restorati or- Restorat Equival	tion	Restoratio n Footage or Acreage	Mitiantion		
Wetland 1		-		9.9		-		R	R 9		R 9.9		1.5*
Wetland 2	Wetland 2 -		10.0			-		RE		10.0	10		
Wetland 3		-	67.0			-		RE		67.0	10		
				C	omponent	Summatior	n						
Restoration Level		Stream lear feet)		iparian (acr	Wetland es)	Non-rip Wetla (acre	and	Bi (squa	uffer are fe		Upland (acres)		
			Riv	verine	Non- Riverine		-						
Restoration		-		-		9.9)	-			-		
Enhancement				-	-	-		-			-		
nhancement I -													
Enhancement II		-											
Creation				-	-	-							
Preservation		-		-	-	77.	0				-		
High Quality Preservation		-		-	-	-				-			
R=Restoration, RE	= Resto	ration Equ	uivalent										

6.0 MITIGATION PLAN WORK

6.1 Target Wetland Types and Plant Communities

The areas exhibiting wetland hydrology and soils will be planted with species from the Hardwood Flat Forest Community (NCWAM, v. 4.1 2010) as well as other similar species found in the adjacent forested wetland. The planting plan will consist of some of the following:

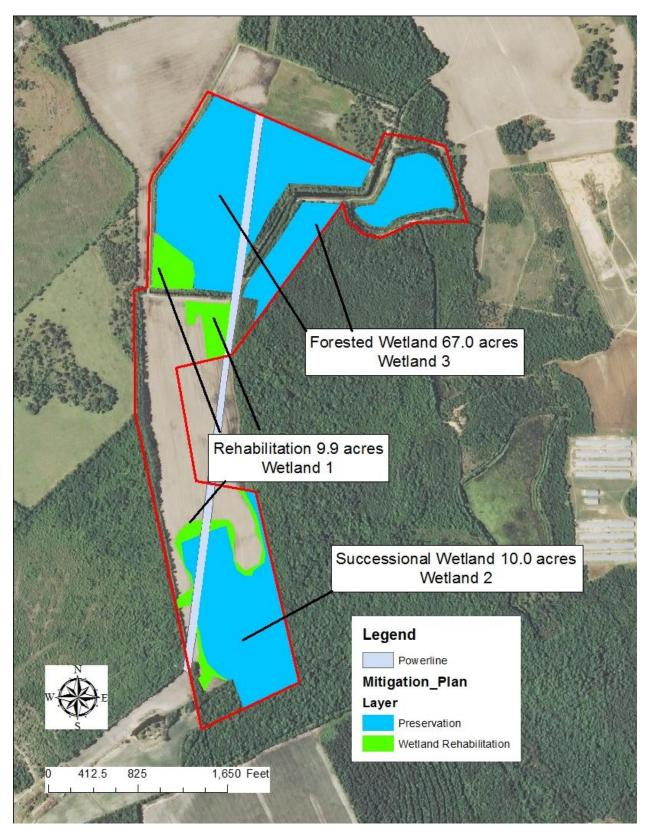
Acer rubrum Fraxinus pennsylvanica Platanus occidentalis Nyssa biflora Quercus michauxii Quercus nigra Quercus lyrata Ulmus americana

An herbaceous seed mix will not be applied due to lack of ground disturbance. The site will be planted to a density that will have a trajectory for success at the end of 5 years.

6.2 Design Parameters

The site will be planted with a selection of species from the planting list to ensure a trajectory towards success at the end of 5 years of monitoring. The site will be maintained for invasive species including Chinese privet (Ligustrum sinense) and other common invasive species to the area to allow native species to flourish.

6.3 Proposed Mitigation Plan View



7.0 MAINTENANCE PLAN

NCDMS shall monitor the site on a regular basis and shall conduct a physical inspection of the site a minimum of once per year throughout the post-construction monitoring period until performance standards are met. These site inspections may identify site components and features that require routine maintenance. Routine maintenance should be expected most often in the first two years following site construction and may include the following:

Wetland	Routine wetland maintenance and repair activities may include supplemental installations of target vegetation within the wetland. Areas where stormwater and floodplain flows intercept the wetland may also require maintenance to prevent scour.
Vegetation	Vegetation shall be maintained to ensure the health and vigor of the targeted plant community. Routine vegetation maintenance and repair activities may include supplemental planting, pruning, mulching, and fertilizing. Exotic invasive plant species shall be controlled by mechanical and/or chemical methods. Any vegetation control requiring herbicide application will be performed in accordance with NC Department of Agriculture (NCDA) rules and regulations.
Site Boundary	Site boundaries shall be identified in the field to ensure clear distinction between the mitigation site and adjacent properties. Boundaries may be identified by fence, marker, bollard, post, tree- blazing, or other means as allowed by site conditions and/or conservation easement. Boundary markers disturbed, damaged, or destroyed will be repaired and/or replaced on an as needed basis.

Additionally, a powerline easement runs across the project site but, there is no credit accounted for in the footprint.

8.0 PERFORMANCE STANDARDS

Vegetation

An average density of 260 planted stems/acre must be surviving after five years of monitoring. The post construction as-built will outline monitoring features. Stem counts will be conducted in the vegetation plots, which will be placed randomly after the site has been planted.

Hydrology

Wetland hydrology monitoring will be conducted to ensure the jurisdictional wetlands are meeting 8% wetland hydrology. The site will present continuous saturated or inundated hydrologic conditions for at least 8% of the growing season during normal weather conditions. A "normal" year is based on NRCS climatological data for Robeson County, using the 30th to 70th percentile thresholds as the range of normal. The growing season for Robeson County, using the 50% chance of higher than 28 F method, is from March 22th through November 5th, 228 days (WETS Table, Robeson County).

Hydrologic performance will be determined through evaluation of automatic recording gauge data supplemented by documentation of wetland hydrology indicators as defined in the 1987 USACE Delineation Manual, daily data will be collected from automatic wells over the 5-year monitoring period. These data will determine if the wetland meets the hydrology success criteria of the water table being within 12 inches of the ground surface continuously for greater than 8% of the growing season.

9.0 MONITORING REQUIREMENTS

Annual monitoring data will be reported using the DMS monitoring template. The monitoring report shall provide a project data chronology that will facilitate an understanding of project status and trends, population of DMS databases for analysis, research purposes, and assist in decision making regarding project close-out.

Required	Parameter	Quantity	Frequency	Notes
Yes	Groundwater Hydrology	Quantity and location of gauges will be determined in consultation with DMS	annual	Groundwater monitoring gauges with data recording devices will be installed on site; the data will be downloaded on a quarterly basis
Yes	Vegetation	Quantity and location of vegetation plots will be determined in consultation with DMS	Monitoring Years 1, 2,3,4,5	Vegetation will be monitored using the Carolina Vegetation Survey (CVS) protocols
	Exotic and nuisance vegetation		Semi- annual	Locations of exotic and nuisance vegetation will be mapped
	Project boundary		Semi- annual	Mapping of fence damage, vegetation damage, boundary encroachments

The first scheduled vegetation monitoring will be conducted during the first full growing season following project completion. Monitoring will occur in years 1, 2, 3, 4 and 5. The survivability of the vegetation plantings will be evaluated using a 100m² vegetative sampling plots randomly placed in the planted areas.

Groundwater elevations will be monitored to evaluate jurisdictional wetland hydrology. Verification of wetland hydrology will be determined by automatic recording of well data collected within the project area.

Permanent photographic reference points will be established to assist in characterizing each site and to allow qualitative evaluation of site conditions. The location of each photo point will be marked in the monitoring plan and the bearing/orientation of the photograph will be documented.

Annual monitoring reports will be prepared and submitted after all monitoring tasks for each year are completed. The report will document the monitored components and include all collected data and photographs. Each report will provide the new monitoring data and compare the most recent results against previous findings. The monitoring report format will be similar to that set out in the most recent DMS monitoring protocol.

10.0 LONG TERM MANAGEMENT PLAN

Upon approval for close-out by the Interagency Review Team (IRT) the site will be transferred to a third party for long term management as described in DMS's In Lieu Fee Instrument. This party shall be responsible for periodic inspection of the site to ensure that restrictions required in the conservation easement or the deed restriction document (s) are upheld. Endowment funds required to uphold easement and deed restrictions shall be negotiated prior to site transfer to the responsible party.

11.0 ADAPTIVE MANAGEMENT PLAN

Upon completion of site construction DMS will implement the post-construction monitoring protocols previously defined in this document. Project maintenance will be performed as described previously in this document. If, during the course of annual monitoring it is determined the site's ability to achieve site performance standards are jeopardized, DMS will notify the USACE of the need to develop a Plan of Corrective Action. The Plan of Corrective Action may be prepared using in-house technical staff or may require engineering and consulting services. Once the Corrective Action Plan is prepared and finalized DMS will:

- 1. Revise performance standards, maintenance requirements, and monitoring requirements as necessary and/or required by the USACE.
- 2. Obtain other permits as necessary.
- 3. Implement the Corrective Action Plan.
- 4. Provide the USACE a Record Drawing of Corrective Actions. This document shall depict the extent and nature of the work performed.

12.0 FINANCIAL ASSURANCES

Pursuant to Section IV H and Appendix III of the Division of Mitigation Services' In-Lieu Fee Instrument dated July 28, 2010, the North Carolina Department of Environment and Natural Resources has provided the U.S. Army Corps of Engineers Wilmington District with a formal commitment to fund projects to satisfy mitigation requirements assumed by DMS. This commitment provides financial assurance for all mitigation projects implemented by the program.

13.0 OTHER INFORMATION

13.1 Definitions

8-digit Catalog Unit (CU) - The USGS developed a hydrologic coding system to delineate the country into uniquely identified watersheds that can be commonly referenced and mapped. North Carolina has 54 of these watersheds.

14-digit Hydrologic Unit (UC) - In order to address watershed management issues at a smaller scale, the U.S. Natural Resources Conservation Service (NRCS) developed a methodology to delineate and uniquely identify watersheds at a scale smaller than the 8-digit catalog unit. A hydrologic unit is a drainage area delineated to nest in a multilevel, hierarchical drainage system. Its boundaries are defined by hydrographic and topographic criteria that delineate an area of land upstream from specific point of a river, stream or similar surface waters. North Carolina has 1,601 14-digit HUs.

RBRP - The River Basin Restoration Priorities are documents that delineate specific watersheds (TLWs) within a river basin that exhibit both the need and opportunity for wetland, stream and riparian buffer restoration.

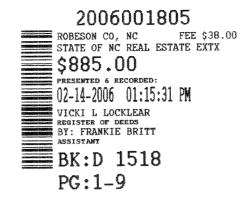
TLW - Target Local Watersheds, are 14-digit hydrologic units which receive priority for DMS planning and restoration project funds

13.2 References

- 40 CFR Part 230. 2008. Compensatory Mitigation for Losses of Aquatic Resources; Final Rule. Office of the Federal Registry, Washington, DC. Pp.19594-19705.
- Environmental Laboratory. 1987. Corps of Engineers Wetlands Delineation Manual, Technical Report Y-87-1. Vicksburg, MS: U.S. Army Engineer Waterways Experiment Station.
- NCDENR, Division of Mitigation Services. 2008. Lumber River Basin Restoration Priority 2008. Raleigh, NC. Last accessed 9/2014 at: <u>http://portal.ncdenr.org/c/document_library/get_file?uuid=717199f1-8604-4487-bd2b-e076bd5a9612&groupId=60329</u>
- NC Wetland Functional Assessment Team. 2010. NC Wetland Assessment Method (NC WAM) User Manual, version 4.1. Last accessed 9/2014 at:

http://portal.ncdenr.org/c/document_library/get_file?uuid=76f3c58b-dab8-4960-ba43-45b7faf06f4c&groupId=38364

USDA, Natural Resources Conservation Service, Water and Climate Center. 2007. WETS Table for Robeson County, North Carolina. Last accessed 9/2014 at: <u>http://agacis.rcc-acis.org/37155/wets</u> Appendix A Site Protection Instrument



EXCISE TAX \$885.00 STATE OF NORTH CAROLINA

HOLD: RAMSAUR & MCLEAN, PROFESSIONAL ASSOCIATION CONSERVATION EASEMENT

ROBESON COUNTY SPO File Number: 78-AAC

#3 - .

۵°.

Prepared by: Office of the Attorney General Property Control Section Return to: Blane Rice, State Property Office 1321 Mail Service Center Raleigh, NC 27699-1321

•

THIS CONSERVATION EASEMENT DEED, made this 7th day of February, 2006, by C. R. Creech and wife, Shirley Creech, ("Grantors"), to the State of North Carolina, ("Grantee"), whose mailing address is State of North Carolina, Department of Administration, State Property Office, 1321 Mail Service Center, Raleigh, NC 27699-1321. The designations Grantors and Grantee as used herein shall include said parties, their heirs, successors, and assigns, and shall include singular, plural, masculine, feminine, or neuter as required by context.

WITNESSETH:

WHEREAS, pursuant to the provisions of N.C. Gen. Stat. § 143-214.8 et seq., the State of North Carolina has established the Ecosystem Enhancement Program (formerly known as the Wetlands Restoration Program) within the Department of Environment and Natural Resources for the purposes of acquiring, maintaining, restoring, enhancing, creating and preserving wetland and riparian resources that contribute to the protection and improvement of water quality, flood prevention, fisheries, aquatic habitat, wildlife habitat, and recreational opportunities; and

WHEREAS, The State of North Carolina is qualified to be the Grantee of a Conservation Easement pursuant to N.C. Gen. Stat. § 121-35; and

WHEREAS, the Ecosystem Enhancement Program in the Department of Environment and Natural Resources has approved acceptance of this instrument; and

WHEREAS, the Department of Environment and Natural Resources, the North Carolina Department of Transportation and the United States Army Corps of Engineers, Wilmington District entered into a Memorandum of Agreement, (MOA) duly executed by all parties in Greensboro, NC on July 22, 2003. This MOA recognizes that the Ecosystem Enhancement Program is to provide for compensatory mitigation by effective protection of the land, water and natural resources of the State by restoring, enhancing and preserving ecosystem functions; and

WHEREAS, the acceptance of this instrument for and on behalf of the State of North Carolina was granted to the Department of Administration by resolution as approved by the Governor and Council of State adopted at a meeting held in the City of Raleigh, North Carolina, on the 8th day of February 2000; and

÷,

, s.,

WHEREAS, Grantors own in fee simple certain real property situated, lying, and being in Smiths Township, Robeson County, North Carolina (the "**Property**"), and being more particularly described as that certain parcel of land containing approximately 300 acres and being conveyed to the Grantors by deed as recorded in **Deed Book 948 at Page 0130** of the Robeson County Registry, North Carolina; and

WHEREAS, Grantors are willing to grant a Conservation Easement over the herein described areas of the Property, thereby restricting and limiting the use of the included areas of the Property to the terms and conditions and purposes hereinafter set forth, and Grantee is willing to accept such Conservation Easement. This Conservation Easement shall be for the protection and benefit of the waters of the Lumber River watershed.

NOW, THEREFORE, in consideration of the mutual covenants, terms, conditions, and restrictions hereinafter set forth, Grantors unconditionally and irrevocably hereby grant and convey unto Grantee, its successors and assigns, forever and in perpetuity, a Conservation Easement of the nature and character and to the extent hereinafter set forth, over a described area of the Property, referred to hereafter as the "Easement Area", for the benefit of the people of North Carolina, and being all of the tract of land as identified as 147.47 ac. +/- as shown on a plat survey entitled "Conservation Easement Survey for the State of North Carolina Ecosystem Enhancement Program – Black Gum Project" revised November 4, 2005, certified by Phillip B. Culbreth, P.L.S. The 147.47 acre tract is more particularly described as follows:

See attached SCHEDULE A.

The purposes of this Conservation Easement are to maintain, restore, enhance, create and preserve wetland and/or riparian resources in the Easement Area that contribute to the protection and improvement of water quality, flood prevention, fisheries, aquatic habitat, wildlife habitat, and recreational opportunities; to maintain permanently the Easement Area in its natural condition, consistent with these purposes; and to prevent any use of the Easement Area that will significantly impair or interfere with these purposes. To achieve these purposes, the following conditions and restrictions are set forth:

I. DURATION OF EASEMENT

This Conservation Easement shall be perpetual. It is an easement in gross, runs with the land, and is enforceable by Grantee against Grantors, their personal representatives, heirs, successors, and assigns, lessees, agents, and licensees.

II. GRANTORS RESERVED USES AND RESTRICTED ACTIVITES

The Easement Area shall be restricted from any development or usage that would impair or interfere with the purposes of this Conservation Easement. Unless expressly reserved as a compatible use herein, any activity in, or use of, the Easement Area by the Grantors is prohibited as inconsistent with the purposes of this Conservation Easement. Any rights not expressly reserved hereunder by the Grantors have been acquired by the Grantee. The following specific uses are prohibited, restricted, or reserved as indicated:

A. **Recreational Uses.** Grantors expressly reserve the right to undeveloped recreational uses, including hiking, bird watching, hunting and fishing, and access to the Easement Area for the purposes thereof. Usage of motorized vehicles in the Easement Area is prohibited, except as they are used exclusively for management, maintenance, or stewardship purposes, and on existing trails, paths or roads.

,**'** ,

, e ,

B. Educational Uses. The Grantors reserve the right to engage in and permit others to engage in educational uses in the Easement Area not inconsistent with this Conservation Easement, and the right of access to the Easement Area for such purposes including organized educational activities such as site visits and observations. Educational uses of the property shall not alter vegetation, hydrology or topography of the site.

C. Vegetative Cutting. Except as related to the removal of non-native plants, diseased or damaged trees, and vegetation that obstructs, destabilizes or renders unsafe the Easement Area to persons or natural habitat, all cutting, removal, mowing, harming, or destruction of any trees and vegetation in the Easement Area is prohibited.

D. Industrial, Residential and Commercial Uses. All are prohibited in the Easement Area.

E. Agricultural Use. All agricultural uses within the Easement Area including any use for cropland, waste lagoons, or pastureland are prohibited.

F. New Construction. There shall be no building, facility, mobile home, antenna, utility pole, tower, or other structure constructed or placed in the Easement Area.

G. Roads and Trails. There shall be no construction of roads, trails, walkways, or paving in the Easement Area. Existing roads or trails located in the Easement Area may be maintained by Grantors in order to minimize runoff, sedimentation and for access to the interior of the Property for management, maintenance, stewardship purposes, or undeveloped recreational and educational uses of the Easement Area. Existing roads, trails or paths may be maintained with loose gravel or permanent vegetation to stabilize or cover the surfaces.

H. Signs. No signs shall be permitted in the Easement Area except interpretive signs describing restoration activities and the conservation values of the Easement Area, signs identifying the owner of the Property and the holder of the Conservation Easement, signs giving directions, or signs prescribing rules and regulations for the use of the Easement Area may be allowed.

I. **Dumping or Storing.** Dumping or storage of soil, trash, ashes, garbage, waste, abandoned vehicles, appliances or machinery, or other material in the Easement Area is prohibited.

J. Grading, Mineral Use, Excavation, Dredging. There shall be no grading, filling, excavation, dredging, mining, or drilling; no removal of topsoil, sand, gravel, rock, peat, minerals, or other materials.

K. Water Quality and Drainage Patterns. There shall be no diking, draining, dredging, channeling, filling, leveling, pumping, impounding or diverting, causing, allowing or permitting the diversion of surface or underground water. No altering or tampering with water control structures or devices, or disruption or alteration of the restored, enhanced, or created drainage patterns. All removal of wetlands, polluting or discharging into waters, springs, seeps, or wetlands, or use of pesticide or biocides is prohibited. In the event of an emergency interruption or shortage of all other water sources, water from within the Easement Area may temporarily be used for good cause shown as needed for the survival of livestock and agricultural production.

L. Subdivision and Conveyance. No further subdivision, partitioning, or dividing of the Easement Area is allowed. Unless agreed to by the Grantee in writing, any future conveyance of the Easement Area and the rights as conveyed herein shall be as a single block of property. Any future conveyance of the remaining fee simple rights shall be subject to this Conservation Easement. Grantors agree for itself, its successors and assigns, that in the event it transfers the Property, or any portion thereof, such transfer is subject to the Grantee's right of ingress, egress, and regress over and across the Property to the Easement Area for the purposes set forth herein.

· · · .

M. Development Rights. All development rights are removed from the Easement Area and shall not be transferred.

N. Disturbance of Natural Features. Any change, disturbance, alteration or impairment of the natural features of the Easement Area or any intentional introduction of nonnative plants, trees and/or animal species by Grantors is prohibited.

The Grantors may request permission to vary from the above restrictions for good cause shown, provided that any such request is consistent with the purposes of this Conservation Easement. The Grantors shall not vary from the above restrictions without first obtaining written approval from the N.C. Ecosystem Enhancement Program, whose mailing address is 1652 Mail Services Center, Raleigh, NC 27699-1652.

III. GRANTEE RESERVED USES

A. Ingress, Egress, Regress and Inspection. The Grantee, its employees and agents, successors and assigns, receive the perpetual right of general ingress, egress, and regress to the Easement Area over the Property at reasonable times to undertake any activities to restore, manage, maintain, enhance, and monitor the wetland and riparian resources of the Easement Area, in accordance with restoration activities or a long-term management plan. Unless otherwise specifically set forth in this Conservation Easement, the rights granted herein do not include or establish for the public any access rights.

B. Restoration Activities. These activities include planting of trees, shrubs and herbaceous vegetation, installation of monitoring wells, utilization of heavy equipment to grade, fill, and prepare the soil, modification of the hydrology of the site, and installation of natural and manmade materials as needed to direct in-stream, above ground, and subterraneous water flow.

IV. ENFORCEMENT AND REMEDIES

A. Enforcement. To accomplish the purposes of this Conservation Easement, Grantee is allowed to prevent any activity within the Easement Area that is inconsistent with the purposes of this Easement and to require the restoration of such areas or features of the Easement Area that may have been damaged by such activity or use. Upon any breach of the terms of this Conservation Easement by Grantors, their successors or assigns, that comes to the attention of the Grantee, the Grantee shall, except as provided below, notify the Grantors, their successors or assigns in writing of such breach. The Grantors shall have ninety (90) days after receipt of such notice to correct the conditions constituting such breach. If the breach remains uncured after ninety (90) days, the Grantee may enforce this Conservation Easement by appropriate legal proceedings including damages, injunctive and other relief. The Grantee shall also have the power and authority, consistent with its statutory authority: (a) to prevent any impairment of the Easement Area by acts which may be unlawful or in violation of this Conservation Easement; (b) to otherwise preserve or protect its interest in the Property; or (c) to seek damages from any appropriate person or entity. Notwithstanding the foregoing, the Grantee reserves the immediate right, without notice,

to obtain a temporary restraining order, injunctive or other appropriate relief if the breach of the term of this Conservation Easement is or would irreversibly or otherwise materially impair the benefits to be derived from this Conservation Easement. The Grantors and Grantee acknowledge that under such circumstances damage to the Grantee would be irreparable and remedies at law will be inadequate. The rights and remedies of the Grantee provided hereunder shall be in addition to, and not in lieu of, all other rights and remedies available to Grantee in connection with this Conservation Easement.

.

B. Inspection. The Grantee, its employees and agents, successors and assigns, have the right, with reasonable notice, to enter the Easement Area over the Property at reasonable times for the purpose of inspection to determine whether the Grantors, their successors or assigns are complying with the terms, conditions and restrictions of this Conservation Easement.

C. Acts Beyond Grantors' Control. Nothing contained in this Conservation Easement shall be construed to entitle Grantee to bring any action against Grantors, their successors or assigns, for any injury or change in the Easement Area caused by third parties, resulting from causes beyond the Grantors' control, including, without limitation, fire, flood, storm, and earth movement, or from any prudent action taken in good faith by the Grantors under emergency conditions to prevent, abate, or mitigate significant injury to life, damage to property or harm to the Property resulting from such causes.

D. Costs of Enforcement. Beyond regular and typical monitoring, any costs incurred by Grantee in enforcing the terms of this Conservation Easement against Grantors, their successors or assigns, including, without limitation, any costs of restoration necessitated by Grantors' acts or omissions in violation of the terms of this Conservation Easement, shall be borne by Grantors.

E. No Waiver. Enforcement of this Easement shall be at the discretion of the Grantee and any forbearance, delay or omission by Grantee to exercise its rights hereunder in the event of any breach of any term set forth herein shall not be construed to be a waiver by Grantee.

V. MISCELLANEOUS

A. This instrument sets forth the entire agreement of the parties with respect to the Conservation Easement and supersedes all prior discussions, negotiations, understandings or agreements relating to the Conservation Easement. If any provision is found to be invalid, the remainder of the provisions of the Conservation Easement, and the application of such provision to persons or circumstances other than those as to which it is found to be invalid, shall not be affected thereby.

B. Any notices shall be sent by registered or certified mail, return receipt requested to the parties at their addresses shown above or to other address(es) as either party establishes in writing upon notification to the other.

C. Grantors shall notify Grantee in writing of the name and address and any party to whom the Property or any part thereof is to be transferred at or prior to the time said transfer is made. Grantors further agree to make any subsequent lease, deed, or other legal instrument by which any interest in the Property is conveyed subject to the Conservation Easement herein created.

D. The Grantors and Grantee agree that the terms of this Conservation Easement shall survive any merger of the fee and easement interests in the Property or any portion thereof.

This Conservation Easement may be amended, but only in a writing signed by all parties E. hereto, and provided such amendment does not affect the qualification of this Conservation Easement or the status of the Grantee under any applicable laws, and is consistent with the purposes of the Conservation Easement.

The parties recognize and agree that the benefits of this Conservation Easement are in F. gross and assignable provided, however, that the Grantee hereby covenants and agrees, that in the event it transfers or assigns this Conservation Easement, the organization receiving the interest will be a qualified holder under N.C. Gen. Stat. § 121-34 et seq. and § 170(h) of the Internal Revenue Code, and the Grantee further covenants and agrees that the terms of the transfer or assignment will be such that the transferee or assignee will be required to continue in perpetuity the conservation purposes described in this document.

VI. **OUIET ENJOYMENT**

Grantors reserve all remaining rights accruing from ownership of the Property, including the right to engage in or permit or invite others to engage in only those uses of the Easement Area that are expressly reserved herein, not prohibited or restricted herein, and are not inconsistent with the purposes of this Conservation Easement. Without limiting the generality of the foregoing, the Grantors expressly reserve to the Grantors, and the Grantors' invitees and licensees, the right of access to the Easement Area, and the right of quiet enjoyment of the Easement Area.

TO HAVE AND TO HOLD the said rights and easements perpetually unto the State of North Carolina for the aforesaid purposes.

AND Grantors covenant that Grantors are seized of said premises in fee and have the right to convey the permanent Conservation Easement herein granted; that the same are free from encumbrances and that Grantors will warrant and defend title to the same against the claims of all persons whomsoever.

IN TESTIMONY WHEREOF, the Grantors have hereunto set their hands and seals, the day and year first above written.

C. R. Creech (SEAL)

SCHEDULE A

First Tract

* * * * * * *

Lying and being in Smiths Township, Robeson County, North Carolina, on the south side of but not adjacent to Secondary Road No. 1310, on the west side of but not adjacent to Secondary Road No. 1313, Bounded on the north and south by other lands of C.R. Creech, on the east by C.R. Creech, Darryl Locklear, and Rose L. McNeil, on the west by lands now or formerly owned by William Steed, David Tolar, Kathy McKay and more particularly described as follows to wit:

Beginning at an iron stake in the western line of the original tract of which this is a part, said point of beginning being North 11 degrees 46 minutes 55 seconds West 406.92 feet from the southwest corner of the original tract of which this is a part, and running thence as a line of Thomas Stanton to and with the line of the land now or formerly owned by William Steed. thence North 11 degrees 46 minutes 55 seconds West for a distance of 2978.30 feet to a concrete monument, a corner of said Steed land, thence North 00 degrees 32 minutes 31 seconds West for a distance of 1115.03 feet to a concrete monument, an original corner, thence North 76 degrees 54 minutes 32 seconds East for a distance of 120.80 feet to a rebar set, a new corner, thence North 01 degree 16 minutes 50 seconds East for a distance of 945.47 feet to a rebar set, thence North 17 degrees 56 minutes 11 seconds East for a distance of 98.02 feet to a rebar set, thence North 36 degrees 47 minutes 26 seconds East for a distance of 446.05 feet to a rebar set, thence North 30 degrees 23 minutes 27 seconds East for a distance of 469.79 feet to a rebar set, thence South 66 degrees 37 minutes 45 seconds East for a distance of 1653.04 feet to a rebar set, thence North 22 degrees 04 minutes 00 seconds East for a distance of 294.54 feet to a rebar set, thence South 80 degrees 53 minutes 59 seconds East for a distance of 384.85 feet to a rebar set, thence South 71 degrees 58 minutes 50 seconds East for a distance of 194.20 feet to a rebar set, thence South 16 degrees 27 minutes 51 seconds East for a distance of 720.65 feet to a rebar set, thence South 89 degrees 26 minutes 29 seconds West for a distance of 475.03 feet to a rebar set, thence South 66 degrees 20 minutes 36 seconds West for a distance of 357.83 feet to a rebar set, thence North 77 degrees 18 minutes 36 seconds West for a distance of 170.38 feet to a rebar set, thence North 49 degrees 36 minutes 02 seconds West for a distance of 189.49 feet to a rebar set, thence North 13 degrees 15 minutes 21 seconds West for a distance of 161.89 feet to a rebar set, thence South 36 degrees 12 minutes 56 seconds West for a distance of 1724.20 feet to a rebar in the line of Darryl Locklear (Deed Book 797 at Page 29, Robeson County Registry), thence South 76 degrees 51 minutes 16 seconds West for a distance of 530.36 feet to an iron stake, a corner of said Locklear land, thence South 10 degrees 10 minutes 23 seconds East for a distance of 1056.00 feet to a one inch pipe, a corner of Rose L. McNeil, thence South 79 degrees 32 minutes 52 seconds East for a distance of 557.19 feet to a rebar set, thence South 12 degrees 53 minutes 08 seconds East for a distance of 1797.44 feet to a rebar set, thence South 64 degrees 32 minutes 43 seconds West for a distance of 998.79 feet to the point or place of beginning.

Together with and subject to covenants, easements, and restrictions of record.

Said property contains 147.47 acres, more or less.

CpC

Second Tract

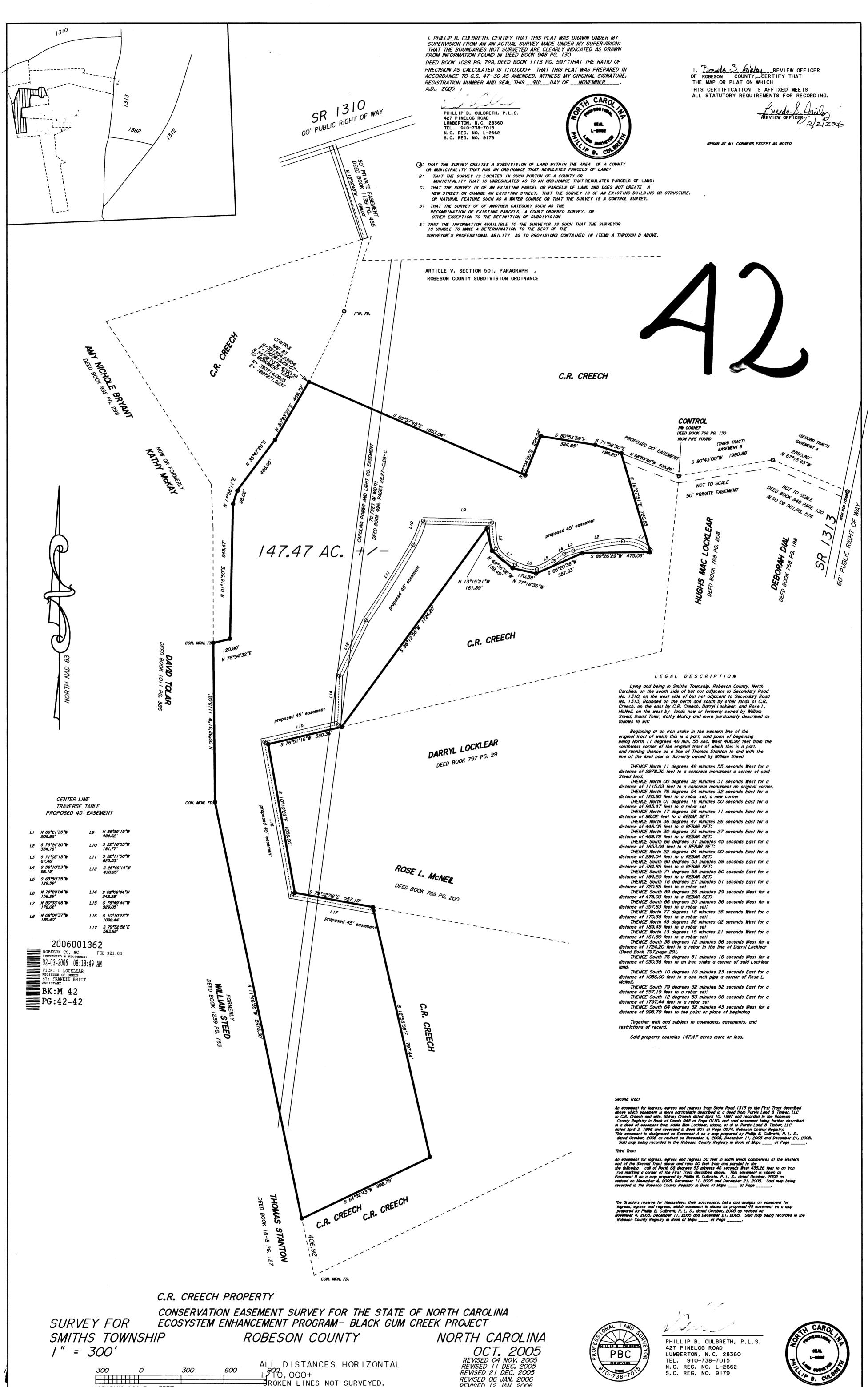
The non-exclusive right to use an easement for ingress, egress and regress from State Road 1313 to the First Tract described above which easement is more particularly described in a deed from Purvis Land & Timber, LLC to C.R. Creech and wife, Shirley Creech dated April 10, 1997 and recorded in the Robeson County Registry in Book of Deeds 948 at Page 0130, and said easement being further described in a deed of easement from Addie Mae Locklear, widow, et al to Purvis Land & Timber, LLC dated April 3, 1996 and recorded in Book 901 at Page 0574, Robeson County Registry. This easement is designated as Easement A on a map prepared by Phillip B. Culbreth, P. L. S., dated October, 2005 as revised on November 4, 2005, December 11, 2005, December 21, 2005, January 6, 2006 and January 12, 2006. Said map being recorded in the Robeson County Registry in Book of Maps 42 at Page 42. Nothing herein shall preclude the Grantors, their heirs and assigns, from using this easement for ingress, egress and regress.

Third Tract

The non-exclusive right to use an easement for ingress, egress and regress 50 feet in width which commences at the western end of the Second Tract above and runs 50 feet from and parallel to the following call: North 68 degrees 53 minutes 46 seconds West 435.26 feet to an iron rod marking a corner of the First Tract described above. This easement is shown as Easement B on a map prepared by Phillip B. Culbreth, P. L. S., dated October, 2005 as revised on November 4, 2005, December 11, 2005, December 21, 2005, January 6, 2006 and January 12, 2006. Said map being recorded in the Robeson County Registry in Book of Maps 42 at Page 42. Nothing herein shall preclude the Grantors, their heirs and assigns, from using this easement for ingress, egress and regress.

The Grantors reserve for themselves, their successors, heirs and assigns an easement for ingress, egress and regress, which easement is shown as "proposed 45' easement" on a map prepared by Phillip B. Culbreth, P. L. S., dated October, 2005 as revised on November 4, 2005, December 11, 2005, December 21, 2005, January 6, 2006 and January 12, 2006. Said map being recorded in the Robeson County Registry in Book of Maps 42 at Page 42.

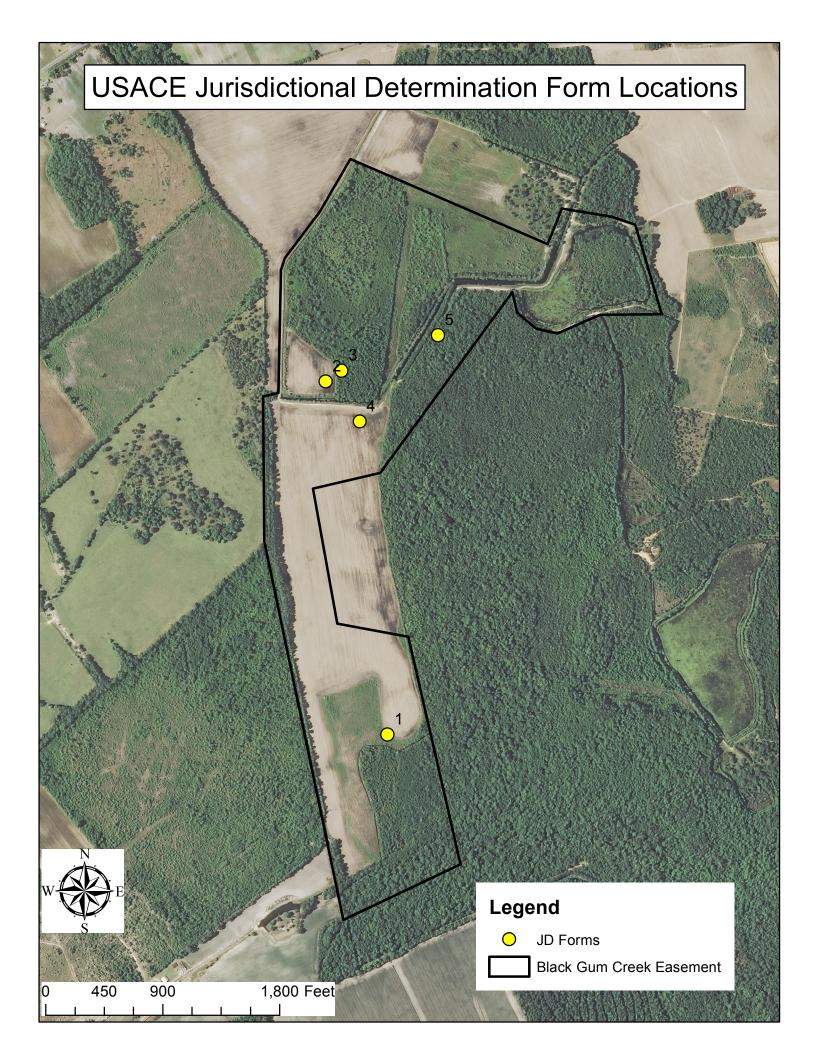
at Crowk



REVISED 12 JAN. 2006 GRAPHIC SCALE - FEET

Appendix B

Baseline Information



WETLAND DETERMINATION DATA FORM – Atlantic and Gulf Coastal Plain Region

Project/Site: Black Gum Creek	City/County: Robes	son	Sampling Date: 2-28-14
Applicant/Owner: Creech/EEP	5. AAA 65	State: NC	Sampling Date: <u>2-28-14</u> Sampling Point: <u>1</u>
Investigator(s): Steve Stokes/Tommy Seelinger	_ Section, Township, I		
Landform (hillslope, terrace, etc.): Depression Subregion (LRR or MLRA): LRR T Lat: 34.4	_ Local relief (concave	e, convex, none): <u>Concave</u>	€ Slope (%): _0-1 Datum:
Soil Map Unit Name: Rutlege		NWI classifi	cation: PSSI
Are climatic / hydrologic conditions on the site typical for this time of	year? Yes X No		Remarks.)
Are Vegetation, Soil, or Hydrology significant	tly disturbed? A	re "Normal Circumstances"	present? Yes X No
Are Vegetation, Soil, or Hydrology naturally p		needed, explain any answe	
SUMMARY OF FINDINGS – Attach site map showin	ng sampling poin	t locations, transects	s, important features, etc.
Hydrophytic Vegetation Present? Yes X No Hydric Soil Present? Yes X No Wetland Hydrology Present? Yes X No Remarks: Yes X No			No
Logged between 7/2006 and 10/2008			
HYDROLOGY			
Wetland Hydrology Indicators:		Secondary Indica	ators (minimum of two required)
Primary Indicators (minimum of one is required; check all that apply	<u>v)</u>	Surface Soil	Cracks (B6)
🛛 🔄 Surface Water (A1)		Sparsely Ve	getated Concave Surface (B8)
High Water Table (A2)		📙 Drainage Pa	16 IV.
Saturation (A3)	161 CT	Moss Trim L	a 12
	pheres along Living Ro	CARDING ADMIN DAMA CONTRACTOR DAMAGENCIA	Water Table (C2)
Sediment Deposits (B2)		Crayfish Bur	
	uction in Tilled Soils (C	10 10 10 10 10 10 10 10 10 10 10 10 10 1	fisible on Aerial Imagery (C9)
Algal Mat or Crust (B4)			Position (D2)
L Iron Deposits (B5) Deposits (B5) Other (Explain in Inundation Visible on Aerial Imagery (B7)	Remarks)	Shallow Aqu ✓ FAC-Neutra	50102 5446 Mc24102 5 50 4 51
Water-Stained Leaves (B9)			moss (D8) (LRR T, U)
Field Observations:		C ophughum	
Surface Water Present? Yes X No Depth (inche	es): 7-10		
Water Table Present? Yes No Depth (inche			
Saturation Present? Yes X No Depth (inche (includes capillary fringe)	es): Surface	Wetland Hydrology Prese	nt? Yes X No
Describe Recorded Data (stream gauge, monitoring well, aerial pho	otos, previous inspectio	ons), if a∨ailable:	
Demorko:			
Remarks:			

VEGETATION (Four Strata) - Use scientific names of plants.

Sampling Point: _				-
Samuinu Point.	Com	nlina	Doint	
	Salli	uniu	POIL.	

	Absolute	Dominant	Indicator	Dominance Test worksheet:	
Tree Stratum (Plot size:)		Species?		Number of Dominant Species	~
1				That Are OBL, FACW, or FAC: 3 (A)	Ì
2				Total Number of Dominant	
3				Species Across All Strata: <u>3</u> (B)	ĺ
4				Percent of Dominant Species	
5				That Are OBL, FACW, or FAC: 100 (A/	'В)
6				Prevalence Index worksheet:	
7				Total % Cover of: Multiply by:	
8				OBL species x 1 =	
		= Total Cov		FACW species x 2 =	
50% of total cover:	20% of	total cover	:	FAC species x 3 =	
Sapling/Shrub Stratum (Plot size:)	40	v	FAC	FACU species x 4 =	
1. <u>Acer rubrum</u>		Х		UPL species x 5 =	
2				Column Totals: (A) (E	2)
3			· <u> </u>		<i>(</i> ,
4	- 100		a. <u> </u>	Prevalence Index = B/A =	
5				Hydrophytic Vegetation Indicators:	
6				1 - Rapid Test for Hydrophytic Vegetation	
7				2 - Dominance Test is >50%	
8			· <u> </u>	3 - Prevalence Index is ≤3.0 ¹	
		= Total Cov	/er	Problematic Hydrophytic Vegetation ¹ (Explain)	
50% of total cover:	20% of	total cover	:		
Herb Stratum (Plot size:)				¹ Indicators of hydric soil and wetland hydrology must	8
1. Scirpus cyperinus	40	<u>x</u>	OBL	be present, unless disturbed or problematic.	<i>i</i> .
2. Acer rubrum	10	<u>X</u>	FAC	Definitions of Four Vegetation Strata:	
3. Solidago spp	_			Tree – Woody plants, excluding vines, 3 in. (7.6 cm)	or
4. Rubus spp.				more in diameter at breast height (DBH), regardless	
5				height.	
6				Sapling/Shrub – Woody plants, excluding vines, less	s
7				than 3 in. DBH and greater than 3.28 ft (1 m) tall.	F 8
8				Herb – All herbaceous (non-woody) plants, regardles	
9				of size, and woody plants less than 3.28 ft tall.	,5
10					
11				Woody vine – All woody vines greater than 3.28 ft in height.	
12					
		= Total Cov	/er		
50% of total cover:	2				
Woody Vine Stratum (Plot size:)			•		
1					
2					
3					
4 5					
		= Total Cov		Hydrophytic Vegetation	
50% of total cover:				Present? Yes X No	
	10	total cover	16 <u></u>		
Remarks: (If observed, list morphological adaptations bel	ow).				

SOIL

Profile Desc	ription: (Describe	to the depth	needed to docur	nent the i	ndicator	or confirm	the absence of indi	ators.)	
Depth	Matrix			x Features					
(inches)	Color (moist)	<u> %</u> _	Color (moist)		Type ¹	_Loc ²		Remarks	i
0-20	10YR 2/1			1972 1.78					0.1 1 1 1
	a 74								
	1 1			<u> </u>			N		
	-	•							
	. H								2
¹ Type: C=C	oncentration, D=Dep	letion, RM=R	educed Matrix, M	S=Masked	Sand Gr	ains.	² Location: PL=Po	e Lining, M=Ma	trix.
Hydric Soil	Indicators: (Applic	able to all LF	RRs, unless othe	rwise note	ed.)		Indicators for Pro	blematic Hydri	c Soils ³ :
Histosol	(A1)		Polyvalue Be	elow Surfac	ce (S8) (L	.RR S, T, U) 🔲 1 cm Muck (A) (LRR O)	
🔲 Histic E	oipedon (A2)		Thin Dark Su	urface (S9)	(LRR S,	T, U)	2 cm Muck (A	0) (LRR S)	
5 mar 10 mar	stic (A3)		Loamy Muck	Par ears war and		(O)			e MLRA 150A,B)
A second s	en Sulfide (A4)		Loamy Gleye		F2)		AT 254 (1976)		9) (LRR P, S, T)
	d Layers (A5)		Depleted Ma	and the second	(C)		A second se	ght Loamy Soils	s (F20)
	Bodies (A6) (LRR P ucky Mineral (A7) (LI	S	Depleted Da				(MLRA 153) Red Parent M	13 I	
	esence (A8) (LRR L		Redox Depre					Dark Surface (TI	F12)
	ick (A9) (LRR P, T)	,	Marl (F10) (L		-,		Other (Explain		,
	d Below Dark Surfac	e (A11)	Depleted Oc	hric (F11)	(MLRA 1	51)			
Thick Da	ark Surface (A12)		Iron-Mangan	ese Masse	es (F12) (LRR O, P,	T) ³ Indicators of	hydrophytic veg	getation and
	rairie Redox (A16) (I		NO. 10 10 10 10			', U)	0.50 Mag 73	frology must be	10 King (1997)
· · · · · · · · · · · · · · · · · · ·	/lucky Mineral (S1) (I	LRR O, S)					unless dist	irbed or problen	natic.
the second se	Bleyed Matrix (S4) Redox (S5)		Piedmont Flo				0.6.)		
	Matrix (S6)						A 149A, 153C, 153D)		
	rface (S7) (LRR P, \$	5, T, U)				, (,,,		
	Layer (if observed)								
Type:			_						
Depth (in	ches):						Hydric Soil Preser	t? Yes <u>X</u>	No
Remarks:		2	<u>.</u>				10	v	
B	ore started ca	iving							

WETLAND DETERMINATION DATA FORM – Atlantic and Gulf Coastal Plain Region

Project/Site: _Black Gum Creek	City/County: Robeson		Sampling Date: 9/30/2014
Applicant/Owner: Creech/EEP	City/County: Robeson	State: NC	Sampling Point: 2
Heather Smith (Kristie Corcon	Section, Township, Range:		· · · · · ·
Landform (hillslope, terrace, etc.): Depression Subregion (LRR or MLRA): LRR T Lat: 34	Local relief (concave, conve	ex, none): Concave	• Slope (%): 0-1
Subregion (LRR or MLRA): LRR T	49' 12 N Long	79 19' 51 W	Datum:
Soil Map Unit Name: Plummer		NWI classifi	cation: PSSI
Are climatic / hydrologic conditions on the site typical for this time	of vear? Yes X No	(If no. explain in F	(emarks.)
Are Vegetation Y, Soil, or Hydrologysignifica			
Are Vegetation, Soil, or Hydrology naturali			
SUMMARY OF FINDINGS – Attach site map show			
	3674 2023		, important reatures, etci
Hydrophytic Vegetation Present? Yes X No		a	
Hydrophytic Vegetation Present? Yes X No Hydric Soil Present? Yes X No Wetland Hydrology Present? Yes X No	within a Wetland?	Yes X	No
Wetland Hydrology Present? Yes X No Remarks:			32
Data point in old ag field			
HYDROLOGY			
Wetland Hydrology Indicators:		Secondary Indica	ators (minimum of two required)
Primary Indicators (minimum of one is required; check all that ap		_ <u>√</u> Surface Soil	
□ Surface Water (A1) □ Aquatic Fauna □ High Water Table (A2) □ Marl Deposits			getated Concave Surface (B8)
			atterns (B10)
	ae Odor (C1) ospheres along Living Roots (C3	Moss Trim L	Water Table (C2)
	educed Iron (C4)	Crayfish Bur	CARDALAMAN D. MEANAD WAY INCIDENT
	eduction in Tilled Soils (C6)		fisible on Aerial Imagery (C9)
Algal Mat or Crust (B4) 🛛 🔲 Thin Muck Sur	face (C7)	🗹 Geomorphic	Position (D2)
Iron Deposits (B5)	in Remarks)	Shallow Aqu	itard (D3)
Inundation Visible on Aerial Imagery (B7)		FAC-Neutra	
Water-Stained Leaves (B9)		Sphagnum r	moss (D8) (LRR T, U)
Field Observations:	L = 31		
Surface Water Present? Yes No Depth (inc Water Table Present? Yes X No Depth (inc	thes): 8		
Saturation Present? Yes X No Depth (inc	hes): 6 Wetland	d Hydrology Prese	nt? Yes ^X No
(includes capillary fringe)	p1	12.0 22.02	
Describe Recorded Data (stream gauge, monitoring well, aerial p			
Have gauge data from a higher elevation	snowing 22.8% in the	e growing sea	ason
Remarks:			

VEGETATION (Four Strata) - Use scientific names of plants.

Com	nlina	Doint	1
Sam	DIIIU	Point:	

	Absolute Dominant	t Indicator	Dominance Test worksheet:
Tree Stratum (Plot size:)	<u>% Cover Species</u>		Number of Dominant Species
1			That Are OBL, FACW, or FAC: (A)
2			Total Number of Dominant
3	- 20		Species Across All Strata: <u>1</u> (B)
4			Percent of Dominant Species
5			That Are OBL, FACW, or FAC: 100 (A/B)
6	· · · · · · · · · · · · · · · · · · ·		Prevalence Index worksheet:
7	- S1	·:	
8			Total % Cover of:Multiply by:
	= Total Co	ver	OBL species x 1 =
50% of total cover:	20% of total cove	r:	FACW species x 2 =
Sapling/Shrub Stratum (Plot size:)			FAC species x 3 =
1			FACU species x 4 =
2			UPL species x 5 =
3			Column Totals: (A) (B)
4			Design la part la designal D(A)
5.			Prevalence Index = B/A =
~			Hydrophytic Vegetation Indicators:
6			1 - Rapid Test for Hydrophytic Vegetation
7			2 - Dominance Test is >50%
8			☐ 3 - Prevalence Index is ≤3.0 ¹
	= Total Co		Problematic Hydrophytic Vegetation ¹ (Explain)
50% of total cover:	20% of total cove	r:	
Herb Stratum (Plot size: 20)	00 V		¹ Indicators of hydric soil and wetland hydrology must
1. Typha spp.			be present, unless disturbed or problematic.
2. Panicum spp.	5	•s:	Definitions of Four Vegetation Strata:
3. Polygnum spp.	5	. <u> </u>	Tree – Woody plants, excluding vines, 3 in. (7.6 cm) or
4			more in diameter at breast height (DBH), regardless of
5	- 21		height.
6		· · · · · · · · ·	Sapling/Shrub – Woody plants, excluding vines, less
7			than 3 in. DBH and greater than 3.28 ft (1 m) tall.
8			Herb – All herbaceous (non-woody) plants, regardless
9			of size, and woody plants less than 3.28 ft tall.
10			Mandu day All ward wines such than 2.20 ft in
11			Woody vine – All woody vines greater than 3.28 ft in height.
12.			
	= Total Co	ver	
50% of total cover:	2		
Woody Vine Stratum (Plot size:)			
1			
2			
3			
4	2015		
5			Hydrophytic
6414-00-00, \$25665 04 34	= Total Co		Vegetation Present? Yes No
50% of total cover:	20% of total cove	r:	
Remarks: (If observed, list morphological adaptations bel	ow).		
Surrounding areas had goldenrod and	dog fennel, wei	re slightl	ly higher in elevation.
		·	en en se en entre restre vander bilderen en e

SOIL

Profile Desc	ription: (Describe	to the dep	th needed to docum	nent the	indicator	or confirr	n the absence	e of indicators.)
Depth (inches)	Matrix Color (moist)	%	Redo> Color (moist)	<u>Feature</u> %	es Type ¹	Loc ²	Texture	Remarks
<u>0-8</u>	10YR 2/1	100					lfs	Kontarta
8-10	10YR 4/1	100		0	-		s	· ·
10-14	10YR 4/1	70	7.5YR 2.5/2	30	- <u>-</u>	PL, M	s	· · · · · · · · · · · · · · · · · · ·
14-20	7.5YR 2.5/2	30	1.011(2.0/2		- —	- <u>_</u> ,	<u> </u>	·
	7.011(2.0)2		<u>e 2</u> 2	1. 	-			a 2 <mark></mark>
	-				10		c.	a
								·
17		·		-			2,	
			=Reduced Matrix, MS LRRs, unless other			ains.		: PL=Pore Lining, M=Matrix. s for Problematic Hydric Soils ³ :
Histosol Histic Ep Black Hi Hydroge Stratified Organic 5 cm Mu Muck Pr 1 cm Mu Depleted Thick Da Coast Pr Sandy M Sandy R Stripped Dark Su	(A1) bipedon (A2) stic (A3) en Sulfide (A4) d Layers (A5) Bodies (A6) (LRR P ucky Mineral (A7) (LR esence (A8) (LRR U tek (A9) (LRR P, T) d Below Dark Surface ark Surface (A12) rairie Redox (A16) (M fucky Mineral (S1) (L Beyed Matrix (S4) Redox (S5) Matrix (S6) rface (S7) (LRR P, S	, T, U) RR P, T, U)) e (A11) /ILRA 150/ .RR O, S) 5, T, U)	 Polyvalue Bel Thin Dark Sur Loamy Mucky Loamy Gleye Depleted Mat Redox Dark S Depleted Dar Redox Depre Marl (F10) (L Depleted Och Iron-Mangane Delta Ochric of Reduced Veri Piedmont Flo 	ow Surfa face (SS / Minera d Matrix rix (F3) Surface (k Surfac (k Surfac (k Surfac (k Surfac (k Surfac) (k Su	ace (S8) (L ace (S8) (L (F1) (LRR S, (F1) (LRR (F2) F6) e (F7) F8) (MLRA 1 Ses (F12) ((LRR P, T LRA 151) (MLRA 15 Soils (F19)	T, U) ₹ O) LRR O, P ; U) 50A, 150B (MLRA 1	U) 1 cm 2 cm Redu Piedn Anom (ML Red F Very Other , T) ³ Indi we un	Muck (A9) (LRR O) Muck (A10) (LRR S) ced Vertic (F18) (outside MLRA 150A,B) nont Floodplain Soils (F19) (LRR P, S, T) halous Bright Loamy Soils (F20) .RA 153B) Parent Material (TF2) Shallow Dark Surface (TF12) • (Explain in Remarks) ficators of hydrophytic vegetation and etland hydrology must be present, less disturbed or problematic.
Type: Depth (ind	Layer (if observed):						Hydric Soi	Il Present? Yes X No
Remarks:							Hydric 30	

WETLAND DETERMINATION DATA FORM – Atlantic and Gulf Coastal Plain Region

Project/Site: Black Gum Creek	12	City/County: F	Robeson		Sampling Date:	9-30-2014
Applicant/Owner: Creech/EEP		2017 - 2015 		State: NC		
Investigator(s): Heather Smith/Kristie Corsor	n	Section, Town	ship, Range: _	A3-	947 - 247 - FESSAR	
Landform (hillslope, terrace, etc.): Depression				, none): <u>None</u>	Slo	pe (%): <u>0-1</u>
Subregion (LRR or MLRA): LRR T	Lat: <u>34°49</u>	'13.354''N	Long:	79°19'50.44''W	Da	atum:
Soil Map Unit Name: Plummer				NWI classific	cation: PSSI	
Are climatic / hydrologic conditions on the site type Are Vegetation, Soil, or Hydrology Are Vegetation, Soil, or Hydrology SUMMARY OF FINDINGS – Attach site	y significantly y naturally pro	disturbed? oblematic?	No Are "Norm (If needed,	(If no, explain in R al Circumstances" explain any answe	Remarks.) present? Yes <u>X</u> ers in Remarks.)	
Hydric Soil Present? Yes 2	X No X No X No		Sampled Area a Wetland?	Yes X	No	_
Remarks:						

HYDROLOGY	
Wetland Hydrology Indicators: Secondary Indicators (minin	num of two required)
Primary Indicators (minimum of one is required; check all that apply)	6)
Surface Water (A1) Aquatic Fauna (B13) Sparsely Vegetated Co	ncave Surface (B8)
High Water Table (A2) Marl Deposits (B15) (LRR U) Drainage Patterns (B10)))
Saturation (A3) Hydrogen Sulfide Odor (C1) Moss Trim Lines (B16)	
Water Marks (B1) Qxidized Rhizospheres along Living Roots (C3) Dry-Season Water Tab	le (C2)
Sediment Deposits (B2) Presence of Reduced Iron (C4) Crayfish Burrows (C8)	
Drift Deposits (B3)	erial Imagery (C9)
Algal Mat or Crust (B4) L Thin Muck Surface (C7) Geomorphic Position (E	02)
Iron Deposits (B5) Uother (Explain in Remarks) Shallow Aquitard (D3)	
Inundation Visible on Aerial Imagery (B7)	
Water-Stained Leaves (B9)	LRR T, U)
Field Observations:	
Surface Water Present? Yes <u>No X</u> Depth (inches):	
Water Table Present? Yes X No Depth (inches): 8	
Saturation Present? Yes X No Depth (inches): 6 Wetland Hydrology Present? Yes	XNo
(includes capillary fringe) Describe Recorded Data (stream gauge, monitoring well, aerial photos, previous inspections), if available:	10° 13 0
Describe Recorded Data (stream gauge, monitoring weil, aenar protos, previous inspections), il available.	
Remarks:	

VEGETATION (Four Strata) – Use scientific names of plants.

			2
Com	nling	Point:	
Jan	pining	FOIL.	

501	Absolute	Dominant	Indicator	Dominance Test worksheet:
<u>Tree Stratum</u> (Plot size: <u>50'</u>)	201010	<u>Species?</u>		Number of Dominant Species
1. Liquidambar styraciflua	50	<u>x</u>	FAC	That Are OBL, FACW, or FAC: <u>3</u> (A)
2. Liriodendron tulipifera	5	<u></u>	FACU	Total Number of Dominant
3. Acer rubrum		<u>x</u>	FAC	Species Across All Strata: <u>3</u> (B)
4. Pinus serotina	2		FACW	Percent of Dominant Species
5	<u></u>	;	;	That Are OBL, FACW, or FAC: <u>100</u> (A/B)
6				
7	·			Prevalence Index worksheet:
8			:	Total % Cover of: Multiply by:
		= Total Cov	er	OBL species x 1 =
50% of total cover:	20% of	total cover		FACW species x 2 =
Sapling/Shrub Stratum (Plot size:)				FAC species x 3 =
1. Acer rubrum	10	Х	FAC	FACU species x 4 =
2. Vaccinium spp.	5			UPL species x 5 =
3.		s	a di	Column Totals: (A) (B)
19				
4				Prevalence Index = B/A =
5				Hydrophytic Vegetation Indicators:
6				1 - Rapid Test for Hydrophytic Vegetation
7				2 - Dominance Test is >50%
8				3 - Prevalence Index is ≤3.0 ¹
	8	= Total Cov		Problematic Hydrophytic Vegetation ¹ (Explain)
50% of total cover:	20% of	total cover		
Herb Stratum (Plot size:)				¹ Indicators of hydric soil and wetland hydrology must
1. Osmunda cinnamomea	2		FACW	be present, unless disturbed or problematic.
2. Woodwardia areolata	1		OBL	Definitions of Four Vegetation Strata:
3				Tree – Woody plants, excluding vines, 3 in. (7.6 cm) or
4				more in diameter at breast height (DBH), regardless of
5				height.
6				Sapling/Shrub – Woody plants, excluding vines, less
7				than 3 in. DBH and greater than 3.28 ft (1 m) tall.
8				Herb – All herbaceous (non-woody) plants, regardless of size, and woody plants less than 3.28 ft tall.
9				or size, and woody plants loss than 5.20 it tall.
10				Woody vine – All woody vines greater than 3.28 ft in
11	· · · · · · · · · · · · · · · · · · ·	·	<u> </u>	height.
12	. <u> </u>			
	2	= Total Cov		
50% of total cover:	20% of	total cover	·	
Woody Vine Stratum (Plot size:)				
1	e: <u> </u>	s	<u> </u>	
2			;	
3				
4				
5				Hydrophytic
		= Total Cov	er	Vegetation
50% of total cover:				Present? Yes No
Remarks: (If observed, list morphological adaptations belo	12		2. <u>1. 1</u> .	
Site was cut over between 1987 and 19	993			

l

SOIL

Profile Desc	ription: (Describe	to the depth	n needed to docun	nent the i	indicator	or confirm	n the absence of indicators.)
Depth	Matrix			<u>x Feature</u>		. 🤊	
<u>(inches)</u> 0-8	<u>Color (moist)</u> 10YR 2/1	- <u>%</u> - 100	Color (moist)		Type ¹	_Loc ²	<u>Texture</u> <u>Remarks</u> lfs
	*				· 12		
8-10	10YR 4/1	100					S
10-14	10YR 4/1		7.5YR 2.5/2	30	<u> </u>	PL, M	S
14-20	7.5YR 2.5/2	100		745			<u>s</u>
12 22							
				1			
				0			
	oncentration, D=Dep	letion DM-E	Deduced Matrix MS		d Sand Gr		² Location: PL=Pore Lining, M=Matrix.
The fact of the fact of the factor of the factor	Indicators: (Applic	10 00 00 00 00 00 00 00 00 00 00 00 00 0	ten ten Sun	117 12	1 N N	anis.	Indicators for Problematic Hydric Soils ³ :
Histosol	123 T. Z.		Polyvalue Be			RRSTI	
	oipedon (A2)		Thin Dark Su				2 cm Muck (A10) (LRR S)
Black Hi	enderse taketers eta la aurren.		Loamy Mucky				Reduced Vertic (F18) (outside MLRA 150A, B)
Hydroge	n Sulfide (A4)		🔲 Loamy Gleye	d Matrix ((F2)		Piedmont Floodplain Soils (F19) (LRR P, S, T)
	l Layers (A5)		Depleted Mat				Anomalous Bright Loamy Soils (F20)
	Bodies (A6) (LRR P	S	Redox Dark				(MLRA 153B)
	icky Mineral (A7) (LI		Depleted Dar				Red Parent Material (TF2)
	esence (A8) (LRR L ick (A9) (LRR P, T)	J)	Redox Depre	· · · · · · · · · · · · · · · · · · ·	8)		Very Shallow Dark Surface (TF12) Other (Explain in Remarks)
	d Below Dark Surfac	e (Δ11)	Depleted Och		MIRA 1	51)	
The second	ark Surface (A12)	• (/(II)	Iron-Mangan	and the second	Pre-sector Instantion of the		T) ³ Indicators of hydrophytic vegetation and
 A statistic statistics 	rairie Redox (A16) (I	WLRA 150A)	A THE REPORT OF A DESCRIPTION OF A DESCR				wetland hydrology must be present.
220 020 020	lucky Mineral (S1) (I		Delta Ochric				unless disturbed or problematic.
🔲 Sandy G	Bleyed Matrix (S4)		Reduced Ver	tic (F18) ((MLRA 15	50A, 150B)	
🔲 Sandy R	edox (S5)		Piedmont Flo	odplain S	oils (F19)	(MLRA 14	I9A)
	Matrix (S6)		Anomalous B	Bright Loai	my Soils (F20) (MLR	RA 149A, 153C, 153D)
2 2	rface (S7) (LRR P, S						
	Layer (if observed)						
Type:	ches):		_				Hydric Soil Present? Yes \underline{X} No
0333 23							Hydric Soll Present? Tes
Remarks:							

WETLAND DETERMINATION DATA FORM – Atlantic and Gulf Coastal Plain Region

Project/Site: Black Gum Creek	City/County: Robes	on	Sampling Date: 9-30-2014		
Applicant/Owner: Creech/EEP	City/County: Robes	State: NC	Sampling Point: 4		
Upathar Smith (Kristia Caroon	Section, Township, R				
Depression		Concave	Slope (%); 0-1		
Subregion (LRR or MLRA): LRR T	Lat: 34°49'9.442"N	Long: 79°19'48.713"W	Datum:		
Soll Map Unit Name: Plummer		NWI classifi	ation: PSSI		
Are climatic / hydrologic conditions on the site typical for t	his time of year? Yes X No	(If no explain in F	emarks)		
Are Vegetation, Soil, or Hydrology					
Are Vegetation, Soil, or Hydrology Are Vegetation, Soil, or Hydrology					
SUMMARY OF FINDINGS – Attach site ma					
	10.4 JUL 144407	12			
Hydrophytic Vegetation Present? Yes X Hydric Soil Present? Yes X Yes X	No Is the Sample				
Hydric Soil Present? Yes X Wetland Hydrology Present? Yes X	No within a Wetl	and? Yes <u>X</u>	No		
Remarks:					
Is an old ag field, stopped production	this year				
HYDROLOGY					
Wetland Hydrology Indicators:		Secondary Indica	ators (minimum of two required)		
Primary Indicators (minimum of one is required; check a	ll that apply)	Surface Soil	Cracks (B6)		
Surface Water (A1)	ic Fauna (B13)	Sparsely Ve	getated Concave Surface (B8)		
	Deposits (B15) (LRR U)	📙 Drainage Pa	16 11		
	gen Sulfide Odor (C1)		8 Q		
	ed Rhizospheres along Living Roc nce of Reduced Iron (C4)	Dry-Season Crayfish Bur	Water Table (C2)		
	nt Iron Reduction in Tilled Soils (C6		isible on Aerial Imagery (C9)		
	Auck Surface (C7)	S 2 2 2 2 2 2 2 2 2 2 2 2 2 2 2 2 2 2 2	Position (D2)		
	(Explain in Remarks)	🔲 Shallow Aqu	620 20		
Inundation Visible on Aerial Imagery (B7)	FAC-Neutral Test (D5)				
Water-Stained Leaves (B9)		🔲 Sphagnum r	noss (D8) (LRR T, U)		
Field Observations:					
Surface Water Present? Yes No X	epth (inches):				
vvater Table Present? Yes <u>~</u> No L	pepth (inches): <u>10</u>		Y V		
Saturation Present? Yes X No E (includes capillary fringe)	· · · · · · · · · · · · · · · · · · ·	Vetland Hydrology Prese	nt? Yes No_X		
Describe Recorded Data (stream gauge, monitoring wel					
Have gauge data showing wetland h	lydrology for 10% of g	rowing season			
Remarks:					

VEGETATION (Four Strata) - Use scientific names of plants.

		g Point:	1
Sai	mnlini	a Doint	
υai	Inplinity	g i Onit.	

	Absolute Dominant Indicator	Dominance Test worksheet:
<u>Tree Stratum</u> (Plot size:) 1	<u>% Cover Species? Status</u>	Number of Dominant Species That Are OBL, FACW, or FAC: (A)
2		- 9 2 - 2 N
3		Total Number of Dominant Species Across All Strata: (B)
4		
5		Percent of Dominant Species
		- That Are OBL, FACW, or FAC: (A/B)
6		Prevalence Index worksheet:
7		Total % Cover of: Multiply by:
8	= Total Cover	OBL species x 1 =
EQ0/ of total any any		FACW species x 2 =
1945 and Wellow on CEMPS 12 (2014) 12 - 10-	20% of total cover:	FAC species x 3 =
Sapling/Shrub Stratum (Plot size:)		FACU species x 4 =
1		UPL species x 5 =
2		Column Totals: (A) (B)
3		
4		
5		
6		
7		- 🔲 2 - Dominance Test is >50%
8	24	- 🔲 3 - Prevalence Index is ≤3.0 ¹
	= Total Cover	Problematic Hydrophytic Vegetation ¹ (Explain)
50% of total cover:	20% of total cover:	
Herb Stratum (Plot size:)		¹ Indicators of hydric soil and wetland hydrology must
1. Panicum spp.		be present, unless disturbed or problematic.
2. Polygnum spp.		Definitions of Four Vegetation Strata:
3	· · · · · · · · · · · · · · · · · · ·	Tree – Woody plants, excluding vines, 3 in. (7.6 cm) or
4		more in diameter at breast height (DBH), regardless of
5		height.
6		Sapling/Shrub – Woody plants, excluding vines, less
7		than 3 in. DBH and greater than 3.28 ft (1 m) tall.
8		 Herb – All herbaceous (non-woody) plants, regardless
9		of size, and woody plants less than 3.28 ft tall.
10		0 0-070
11		Woody vine – All woody vines greater than 3.28 ft in height.
12.		in organization of the second s
	= Total Cover	
50% of total cover:	20% of total cover:	
Woody Vine Stratum (Plot size:)		
1		
2		-
		•
3		·
4		
5		- Hydrophytic Vegetation
5001 51 1 1	= Total Cover	Present? Yes No
	20% of total cover:	·
Remarks: (If observed, list morphological adaptations belo	OW).	

SOIL

Drofile Door	vintion: (Describe	ta tha danth	naadad ta daarumant th	a indiantar ar confir	n tha abaanaa af in	diastara)	
		to the deput	needed to document th		n the absence of it	idicators.)	
Depth (inches)	<u>Matrix</u> Color (moist)		<u>Redox Featu</u> Color (moist) %		Texture	Remarks	
0-6.5	10YR 2/1	100			ml	Komuns	
6.5-15	10YR 2/1	100			<u> </u>		2 ¹¹
15-20	10YR 4/1	100			sl		~
20-44	10YR 4/1	100			scl		4
							2
<u> </u>							
			educed Matrix, MS=Masl			Pore Lining, M=Matrix.	
Histosol	(A1)	adie to all LR	The second se	rface (S8) (LRR S, T,	U) 🔲 1 cm Muck	Problematic Hydric So (A9) (LRR O)	lis":
 Beneficial and the second secon	pipedon (A2)		Thin Dark Surface (0110909100901000000 100000 000 10000	 Contract Contract Contra Contract Contract C	(A10) (LRR S)	
Black Hi	stic (A3) n Sulfide (A4)		Loamy Mucky Miner			′ertic (F18) (outside ML Floodplain Soils (F19) (L	
	1 Layers (A5)		Depleted Matrix (F3			Bright Loamy Soils (F2	
	Bodies (A6) (LRR F	P, T, U)	Redox Dark Surface	e (F6)	(MLRA 1	53B)	SC
	icky Mineral (A7) (L		Depleted Dark Surfa			t Material (TF2)	
	esence (A8) (LRR I	J) (L	Redox Depressions			w Dark Surface (TF12)	
	ick (A9) (LRR P, T) d Below Dark Surfac	e (A11)	Marl (F10) (LRR U) Depleted Ochric (F1			lain in Remarks)	
	ark Surface (A12)			asses (F12) (LRR O, P	, T) ³ Indicators	s of hydrophytic vegetat	ion and
Coast Pr	rairie Redox (A16) (MLRA 150A)	Umbric Surface (F1		a ost szemenyesetetete	hydrology must be pres	
	1ucky Mineral (S1) (LRR O, S)	Delta Ochric (F17) (listurbed or problematic	1
the second secon	Bleyed Matrix (S4)			8) (MLRA 150A, 150B			
	edox (S5) Matrix (S6)			n Soils (F19) (MLRA 1 4 oamy Soils (F20) (MLF			
	rface (S7) (LRR P, -	s т ш			(A 145A, 155C, 155	(U)	
	Layer (if observed)						
Туре:			_				
Depth (inc	ches):		-		Hydric Soil Pres	sent? Yes <u>X</u>	No
Remarks:							

WETLAND DETERMINATION DATA FORM – Atlantic and Gulf Coastal Plain Region

Project/Site: Black Gum Creek	City/County: Robe	son	_ Sampling Date: <u>9/30/2014</u>	
Applicant/Owner: Creech/EEP	65 SER 61	State: NC	_ Sampling Point: <u>5</u>	
Investigator(s): Heather Smith/Kristie Corson	Section, Township,	Range:		
Landform (hillslope, terrace, etc.):			e Slope (%): 0-1	
	34°49'16.045"N	Long: <u>79°19'41.541"</u> V	V Datum:	
Soil Map Unit Name: Rutlege		NWI classifi	ication: PSSI	
Are climatic / hydrologic conditions on the site typical for this til Are Vegetation, Soil, or Hydrology sign Are Vegetation, Soil, or Hydrology natu SUMMARY OF FINDINGS – Attach site map sh	ificantly disturbed? A urally problematic? (I	o (If no, explain in l vre "Normal Circumstances" f needed, explain any answ	Remarks.) present? Yes X No ers in Remarks.)	
Hydrophytic Vegetation Present? Yes X No Hydric Soil Present? Yes X No Wetland Hydrology Present? Yes X No	within a We	V	No	
Remarks:				

Wetland Hydrology Indicators: Secondary Indicators (minimum of two required) Primary Indicators (minimum of one is required; check all that apply) Surface Soil Cracks (B6) Surface Water (A1) Aquatic Fauna (B13) Sparsely Vegetated Concave Surface (B8) High Water Table (A2) Marl Deposits (B15) (LRR U) Drainage Patterns (B10) Saturation (A3) Hydrogen Sulfide Odor (C1) Moss Trim Lines (B16) Water Marks (B1) Oxidized Rhizospheres along Living Roots (C3) Dry-Season Water Table (C2) Sediment Deposits (B2) Presence of Reduced Iron (C4) Crayfish Burrows (C8) Drift Deposits (B3) L Recent Iron Reduction in Tilled Soils (C6) Saturation Visible on Aerial Imagery (C9) Algal Mat or Crust (B4) Thin Muck Surface (C7) Geomorphic Position (D2) Iron Deposits (B5) U Other (Explain in Remarks) Shallow Aquitard (D3) Inundation Visible on Aerial Imagery (B7) FAC-Neutral Test (D5) Water-Stained Leaves (B9) Sphagnum moss (D8) (LRR T, U) Field Observations: Yes No X Depth (inches): Yes X No Depth (inches): 6 Yes X No Depth (inches): 4 Surface Water Present? Water Table Present? Wetland Hydrology Present? Yes X No_ Saturation Present? (includes capillary fringe) Describe Recorded Data (stream gauge, monitoring well, aerial photos, previous inspections), if available: Remarks:

HYDROLOGY

VEGETATION (Four Strata) - Use scientific names of plants.

Samp		-	- 5
Samn	lina	Doint	
Janp	mg	FUIII	S., 1997

	Absolute	Dominant	Indicator	Dominance Test worksheet:
Tree Stratum (Plot size:)		Species?		Number of Dominant Species
1. Magnolia virginiana	10	Х	FACW	That Are OBL, FACW, or FAC: 3 (A)
2 Acer rubrum	50	Х	FAC	
3. Liriodendron tulipifera	5		FACU	Total Number of Dominant Species Across All Strata: 3 (B)
4 Pinus taeda	• ; <u> </u>		FAC	Species Across All Strata: <u>3</u> (B)
5 Nyssa biflora	5		OBL	Percent of Dominant Species
	- —			That Are OBL, FACW, or FAC: <u>100</u> (A/B)
6	• · · · · · · · · · · · · · · · · · · ·		;	Prevalence Index worksheet:
7				
8	<u> </u>			Total % Cover of: Multiply by:
51		= Total Cov	er	OBL species x 1 =
50% of total cover:	20% of	total cover		FACW species x 2 =
			· · · · · ·	FAC species x 3 =
Sapling/Shrub Stratum (Plot size:)				FACU species x 4 =
1.				UPL species x 5 =
2	5.0 <u>.</u>			
3				Column Totals: (A) (B)
4				Prevalence Index = B/A =
5.				
				Hydrophytic Vegetation Indicators:
6				1 - Rapid Test for Hydrophytic Vegetation
7				2 - Dominance Test is >50%
8				3 - Prevalence Index is ≤3.0 ¹
		= Total Cov	er	Problematic Hydrophytic Vegetation ¹ (Explain)
50% of total cover:	20% of	total cover:	. <u></u>	_ ,,, , ,, ,
Herb Stratum (Plot size:)				The discharge of two data and the structure of two data is a second
			OBL	¹ Indicators of hydric soil and wetland hydrology must be present, unless disturbed or problematic.
5				
2				Definitions of Four Vegetation Strata:
3				Tree – Woody plants, excluding vines, 3 in. (7.6 cm) or
4				more in diameter at breast height (DBH), regardless of
5				height.
6				Sapling/Shrub – Woody plants, excluding vines, less
				than 3 in. DBH and greater than 3.28 ft (1 m) tall.
7				
8				Herb – All herbaceous (non-woody) plants, regardless
9	(S)			of size, and woody plants less than 3.28 ft tall.
10			. <u> </u>	Woody vine – All woody vines greater than 3.28 ft in
11				height.
12.				
		= Total Cov		
50% of total cover:	2			
CARCARE DIS SUMMER BOARD IS SUMMER	20 % 01	total cover.		
Woody Vine Stratum (Plot size:)	00	v	0.01	
1. Smilax laurifolia	30	<u>X</u>	OBL	
2				
3				
4				
5				United States
				Hydrophytic Vegetation
		= Total Cov		Present? Yes No
50% of total cover:	20% of	total cover:		
Remarks: (If observed, list morphological adaptations below	ow).			

VEGETATION (Four Strata) - Use scientific names of plants.

Samp		-	- 5
Samn	lina	Doint	
Janp	mg	FUIII	S., 1997

	Absolute	Dominant	Indicator	Dominance Test worksheet:
Tree Stratum (Plot size:)		Species?		Number of Dominant Species
1. Magnolia virginiana	10	Х	FACW	That Are OBL, FACW, or FAC: 3 (A)
2 Acer rubrum	50	Х	FAC	
3. Liriodendron tulipifera	5		FACU	Total Number of Dominant Species Across All Strata: 3 (B)
4 Pinus taeda	• ; <u> </u>		FAC	Species Across All Strata: <u>3</u> (B)
5 Nyssa biflora	5		OBL	Percent of Dominant Species
	- —			That Are OBL, FACW, or FAC: <u>100</u> (A/B)
6	•		;	Prevalence Index worksheet:
7				
8	<u> </u>			Total % Cover of: Multiply by:
51		= Total Cov	er	OBL species x 1 =
50% of total cover:	20% of	total cover		FACW species x 2 =
			· · · · · ·	FAC species x 3 =
Sapling/Shrub Stratum (Plot size:)				FACU species x 4 =
1.				UPL species x 5 =
2	5.0 <u>.</u>			
3				Column Totals: (A) (B)
4				Prevalence Index = B/A =
5.				
				Hydrophytic Vegetation Indicators:
6				1 - Rapid Test for Hydrophytic Vegetation
7				2 - Dominance Test is >50%
8				3 - Prevalence Index is ≤3.0 ¹
		= Total Cov	er	Problematic Hydrophytic Vegetation ¹ (Explain)
50% of total cover:	20% of	total cover:	. <u></u>	_ ,,, , ,, ,
Herb Stratum (Plot size:)				The discharge of two data and the structure of two data is a second
			OBL	¹ Indicators of hydric soil and wetland hydrology must be present, unless disturbed or problematic.
5				
2				Definitions of Four Vegetation Strata:
3				Tree – Woody plants, excluding vines, 3 in. (7.6 cm) or
4				more in diameter at breast height (DBH), regardless of
5				height.
6				Sapling/Shrub – Woody plants, excluding vines, less
				than 3 in. DBH and greater than 3.28 ft (1 m) tall.
7				
8				Herb – All herbaceous (non-woody) plants, regardless
9	(S)			of size, and woody plants less than 3.28 ft tall.
10			. <u> </u>	Woody vine – All woody vines greater than 3.28 ft in
11				height.
12.				
		= Total Cov		
50% of total cover:	2			
CARCARE STRATE BOARDANER	20 % 01	total cover.		
Woody Vine Stratum (Plot size:)	00	v	0.01	
1. Smilax laurifolia	30	<u>X</u>	OBL	
2				
3				
4				
5				United States
- O				Hydrophytic Vegetation
		= Total Cov		Present? Yes No
50% of total cover:	20% of	total cover:		
Remarks: (If observed, list morphological adaptations below	ow).			

SOIL

SOIL							Sampling PC	лпс
Profile Desc	ription: (Describe t	to the depth r	needed to docum	ent the indicator	or confirm	the absence	of indicators.)	
Depth	Matrix		Redox	Features				
(inches)	Color (moist)	%	Color (moist)	<u> </u>	Loc ²	Texture	Remark	(S
0-20	10YR 2/1	100				mlfs		
-	i.		7					
	×			·			8	
							2	
	11 11	·	3	8 		100 000 100 000	2 	
19 (C)	······						3	
2 <u></u> c2	(in-						8	
	ncentration, D=Depl				ains.		PL=Pore Lining, M=N	
Hydric Soil I	ndicators: (Applica	able to all LR	Rs, unless other	wise noted.)		Indicators	ofor Problematic Hyd	ric Soils ³ :
Histosol	(A1)		Polyvalue Bel	ow Surface (S8) (L	.RR S, T, U	l) 🔲 1 cm M	Muck (A9) (LRR O)	
	ipedon (A2)		 SP DEDAL PROPERTY AND INCOME. 	face (S9) (LRR S,	presentation up a pro-		Muck (A10) (LRR S)	
Black His	Second approved by particular	1	DEPENDENT BOOLST STORE STORE	Mineral (F1) (LRF	1.		ced Vertic (F18) (outsid	de MLRA 150A.B)
0 3275 FS	n Sulfide (A4)		Loamy Gleye	a caro con colonica de			nont Floodplain Soils (F	
 A solution of the solution of the	Layers (A5)		Depleted Mat				alous Bright Loamy So	
	Bodies (A6) (LRR P,	тш	Redox Dark S	na sala di sana na san		and the second s	RA 153B)	
	cky Mineral (A7) (LR	S		k Surface (F7)			arent Material (TF2)	
	esence (A8) (LRR U)	93	Redox Depre				Shallow Dark Surface (TF12)
	ck (A9) (LRR P, T)	,	Marl (F10) (L	A DOMESTIC AND A DOMESTIC AND A DOMESTIC AND A DOMESTICA AND A DOMESTICA AND A DOMESTICA AND A DOMESTICA AND A			(Explain in Remarks)	
and the second se	Below Dark Surface	- (Δ11)	Contraction and the second second	ric (F11) (MLRA 1	51)			
	rk Surface (A12)			ese Masses (F12)		T) ³ India	cators of hydrophytic ve	agetation and
and the second s	airie Redox (A16) (N	U RA 150A)	 EDT WARNY - EDGGLASSING EDG002010 	ce (F13) (LRR P, T		0.21 0.02101.000	tland hydrology must b	SUGES CONTRACTORY - 1 WARDON
1 220 CED 0 5	lucky Mineral (S1) (L		ACC 24 12 13 27	(F17) (MLRA 151)	, 0,		less disturbed or proble	
The second second second	leyed Matrix (S4)		and the second of the second s	ic (F18) (MLRA 15	04 1508)		less disturbed or proble	matic.
The second se	edox (S5)	5,		odplain Soils (F19)				
		i.					45201	
	Matrix (S6)	τ IN -	Anomalous B	right Loamy Soils (A 145A, 155C	, 1550)	
	face (S7) (LRR P, S							
	ayer (if observed):							
Туре:			-				Y	
Depth (inc	ches):		_			Hydric Soil	I Present? Yes <u>X</u>	No
Remarks:								

U.S. ARMY CORPS OF ENGINEERS WILMINGTON DISTRICT

Action Id. SAW-2015-01605

County: Robeson

U.S.G.S. Quad: NC - Gaddysville

NOTIFICATION OF JURISDICTIONAL DETERMINATION

Owner:

C.R. Creech and Shirley Creech 1594 Lakewood Falls Goldston, North Carolina 27252

Agent:

Kristin Miguez NCDENR Division of Mitigation Services 1652 Mail Service Center Raleigh, North Carolina 27699



JAN 1 1 2016

Size (acres)Approximately 147.47 acresNearest WaterwayTributary to Lumber RiverUSGS HUC03040203

Nearest Town <u>Maxton</u> River Basin <u>Lumber</u> Coordinates Latitude:

Lumber Latitude: <u>34.81917 MITIGATION SERVICES</u> Longitude: <u>-79.33028 W</u>

Location description: <u>The 147.47 acres review area is located within two parcels (930827101800 & 930900996500)</u>, near 1563 Modest Road, near the town of Maxton, Robeson County, North Carolina.

Indicate Which of the Following Apply:

A. Preliminary Determination

Based on preliminary information, there may be waters of the U.S. including wetlands on the above described project area . We strongly suggest you have this property inspected to determine the extent of Department of the Army (DA) jurisdiction. To be considered final, a jurisdictional determination must be verified by the Corps. This preliminary determination is not an appealable action under the Regulatory Program Administrative Appeal Process (Reference 33 CFR Part 331). If you wish, you may request an approved JD (which may be appealed), by contacting the Corps district for further instruction. Also, you may provide new information for further consideration by the Corps to reevaluate the JD.

B. Approved Determination

- There are Navigable Waters of the United States within the above described project area subject to the permit requirements of Section 10 of the Rivers and Harbors Act and Section 404 of the Clean Water Act. Unless there is a change in the law or our published regulations, this determination may be relied upon for a period not to exceed five years from the date of this notification.
- ▲ There are waters of the U.S. including wetlands on the above described project area subject to the permit requirements of Section 404 of the Clean Water Act (CWA)(33 USC § 1344). Unless there is a change in the law or our published regulations, this determination may be relied upon for a period not to exceed five years from the date of this notification.

_ We strongly suggest you have the waters of the U.S. including wetlands on your project area delineated. Due to the size of your property and/or our present workload, the Corps may not be able to accomplish this wetland delineation in a timely manner. For a more timely delineation, you may wish to obtain a consultant. To be considered final, any delineation must be verified by the Corps.

 \underline{X} The waters of the U.S. including wetlands on your project area have been delineated and the delineation has been verified by the Corps. We strongly suggest you have this delineation surveyed. Upon completion, this survey should be reviewed and verified by the Corps. Once verified, this survey will provide an accurate depiction of all areas subject to CWA jurisdiction on your property which, provided there is no change in the law or our published regulations, may be relied upon for a period not to exceed five years.

The waters of the U.S. including wetlands have been delineated and surveyed and are accurately depicted on the plat identified below. Unless there is a change in the law or our published regulations, this determination may be relied upon for a period not to exceed five years from the date of this notification.

- There are no waters of the U.S., to include wetlands, present on the above described property which are subject to the permit requirements of Section 404 of the Clean Water Act (33 USC 1344). Unless there is a change in the law or our published regulations, this determination may be relied upon for a period not to exceed five years from the date of this notification.
- The property is located in one of the 20 Coastal Counties subject to regulation under the Coastal Area Management Act (CAMA). You should contact the Division of Coastal Management in Wilmington, NC, at (910) 796-7215 to determine their requirements.

Placement of dredged or fill material within waters of the US and/or wetlands without a Department of the Army permit may constitute a violation of Section 301 of the Clean Water Act (33 USC § 1311). If you have any questions regarding this determination and/or the Corps regulatory program, please contact Kyle Dahl at 910-251-4469 or Kyle.J.Dahl@usace.army.mil,

C. Basis For Determination: This site exhibit wetland criteria as described in the 1987 Corps Wetland Delineation Manual and the appropriate regional supplement. The site also contains features with an Ordinary High Water Mark that are also jurisdictional. The site contains waters and wetlands abutting a tributary of the Lumber River, a TNW in the downstream reaches. The enclosed map titled "Black Gum Creek Wetlands" dated November 2015, accurately depicts the geographic extent of jurisdictional waters on wetlands on-site.

D. Remarks:

E. Attention USDA Program Participants

This delineation/determination has been conducted to identify the limits of Corps' Clean Water Act jurisdiction for the particular site identified in this request. The delineation/determination may not be valid for the wetland conservation provisions of the Food Security Act of 1985. If you or your tenant are USDA Program participants, or anticipate participation in USDA programs, you should request a certified wetland determination from the local office of the Natural Resources Conservation Service, prior to starting work.

F. Appeals Information (This information applies only to approved jurisdictional determinations as indicated in B. above)

This correspondence constitutes an approved jurisdictional determination for the above described site. If you object to this determination, you may request an administrative appeal under Corps regulations at 33 CFR Part 331. Enclosed you will find a Notification of Appeal Process (NAP) fact sheet and request for appeal (RFA) form. If you request to appeal this determination you must submit a completed RFA form to the following address:

US Army Corps of Engineers South Atlantic Division Attn: Jason Steele, Review Officer 60 Forsyth Street SW, Room 10M15 Atlanta, Georgia 30303-8801

In order for an RFA to be accepted by the Corps, the Corps must determine that it is complete, that it meets the criteria for appeal under 33 CFR part 331.5, and that it has been received by the Division Office within 60 days of the date of the NAP. Should you decide to submit an RFA form, it must be received at the above address by 3/6/2016.

w the Div **It is not necessary to submit an RFA form to the Division Office if you do not object to the determination in thi RECEIVED correspondence.**

Corps Regulatory Official:

Date: January 6, 2016

Expiration Date: January 6, 2021

DIVISION OF MITIGATION SERVICES

JAN 1 1 2016

NOTIFICATION OF ADMINISTRATIVE APPEAL OPTIONS AND PROCESS AND REQUEST FOR APPEAL

	加工业主要的数据				
File Number: SAW-2015-01605	Date: January 6, 2016				
Attached is:					
INITIAL PROFFERED PERMIT (Standard Permit or Letter of permission)					
PROFFERED PERMIT (Standard Permit or Letter of permission)					
PERMIT DENIAL					
APPROVED JURISDICTIONAL DETERMINATION					
PRELIMINARY JURISDICTIONAL DETERMINATION					
	r Letter of permission) RMINATION				

SECTION 1 - The following identifies your rights and options regarding an administrative appeal of the above decision. Additional information may be found at <u>http://www.usace.army.mil/Missions/CivilWorks/RegulatoryProgramandPermits.aspx</u> or Corps regulations at 33 CFR Part 331.

A: INITIAL PROFFERED PERMIT: You may accept or object to the permit.

- ACCEPT: If you received a Standard Permit, you may sign the permit document and return it to the district engineer for final authorization. If you received a Letter of Permission (LOP), you may accept the LOP and your work is authorized. Your signature on the Standard Permit or acceptance of the LOP means that you accept the permit in its entirety, and waive all rights to appeal the permit, including its terms and conditions, and approved jurisdictional determinations associated with the permit.
- OBJECT: If you object to the permit (Standard or LOP) because of certain terms and conditions therein, you may request that the permit be modified accordingly. You must complete Section II of this form and return the form to the district engineer. Your objections must be received by the district engineer within 60 days of the date of this notice, or you will forfeit your right to appeal the permit in the future. Upon receipt of your letter, the district engineer will evaluate your objections and may: (a) modify the permit to address all of your concerns, (b) modify the permit to address some of your objections, or (c) not modify the permit having determined that the permit should be issued as previously written. After evaluating your objections, the district engineer will send you a proffered permit for your reconsideration, as indicated in Section B below.
- B: PROFFERED PERMIT: You may accept or appeal the permit
- ACCEPT: If you received a Standard Permit, you may sign the permit document and return it to the district engineer for final authorization. If you received a Letter of Permission (LOP), you may accept the LOP and your work is authorized. Your signature on the Standard Permit or acceptance of the LOP means that you accept the permit in its entirety, and waive all rights to appeal the permit, including its terms and conditions, and approved jurisdictional determinations associated with the permit.
- APPEAL: If you choose to decline the proffered permit (Standard or LOP) because of certain terms and conditions therein, you may appeal the declined permit under the Corps of Engineers Administrative Appeal Process by completing Section II of this form and sending the form to the division engineer. This form must be received by the division engineer within 60 days of the date of this notice.

C: PERMIT DENIAL: You may appeal the denial of a permit under the Corps of Engineers Administrative Appeal Process by completing Section II of this form and sending the form to the division engineer. This form must be received by the division engineer within 60 days of the date of this notice.

D: APPROVED JURISDICTIONAL DETERMINATION: You may accept or appeal the approved JD or provide new information.

- ACCEPT: You do not need to notify the Corps to accept an approved JD. Failure to notify the Corps within 60 days of the date of this notice, means that you accept the approved JD in its entirety, and waive all rights to appeal the approved JD.
- APPEAL: If you disagree with the approved JD, you may appeal the approved JD under the Corps of Engineers Administrative Appeal Process by completing Section II of this form and sending the form to the district engineer. This form must be received by the division engineer within 60 days of the date of this notice.



JAN 1 1 2016

DIVISION OF MITIGATION SERVICES

E: PRELIMINARY JURISDICTIONAL DETERMINATION: You do not need to respond to the Corps regarding the preliminary JD. The Preliminary JD is not appealable. If you wish, you may request an approved JD (which may be appealed), by contacting the Corps district for further instruction. Also you may provide new information for further consideration by the Corps to reevaluate the JD.						
SECTION II - REQUEST FOR APPEAL or OBJECTIONS	TO AN INITIAL PROFFEREI) PERMIT				
REASONS FOR APPEAL OR OBJECTIONS: (Describe y proffered permit in clear concise statements. You may attac objections are addressed in the administrative record.)						
ADDITIONAL INFORMATION: The appeal is limited to a record of the appeal conference or meeting, and any suppler clarify the administrative record. Neither the appellant nor t However, you may provide additional information to clarify record.	nental information that the revie- he Corps may add new informat	w officer has determined is needed to ion or analyses to the record.				
POINT OF CONTACT FOR QUESTIONS OR INFORMA	TION:					
If you have questions regarding this decision and/or the		arding the appeal process you may				
appeal process you may contact:	also contact:					
District Engineer, Wilmington Regulatory Division,	Mr. Jason Steele, Administrativ	ve Appeal Review Officer				
Attn: Kyle Dahl	CESAD-PDO					
(910) 251-4469	U.S. Army Corps of Engineers					
Kyle.J.Dahl@usace.army.mil	60 Forsyth Street, Room 10M1	5				
	Atlanta, Georgia 30303-8801					
DICUT OF ENTRY. Your densities below most the state	Phone: (404) 562-5137	announced and announced				
RIGHT OF ENTRY: Your signature below grants the right						
consultants, to conduct investigations of the project site during the course of the appeal process. You will be provided a 15 day notice of any site investigation, and will have the opportunity to participate in all site investigations.						
	Date:	Telephone number:				
Signature of appellant or agent.						

For appeals on Initial Proffered Permits send this form to:

District Engineer, Wilmington Regulatory Division, Kyle Dahl, 69 Darlington Ave., Wilmington, NC 28403

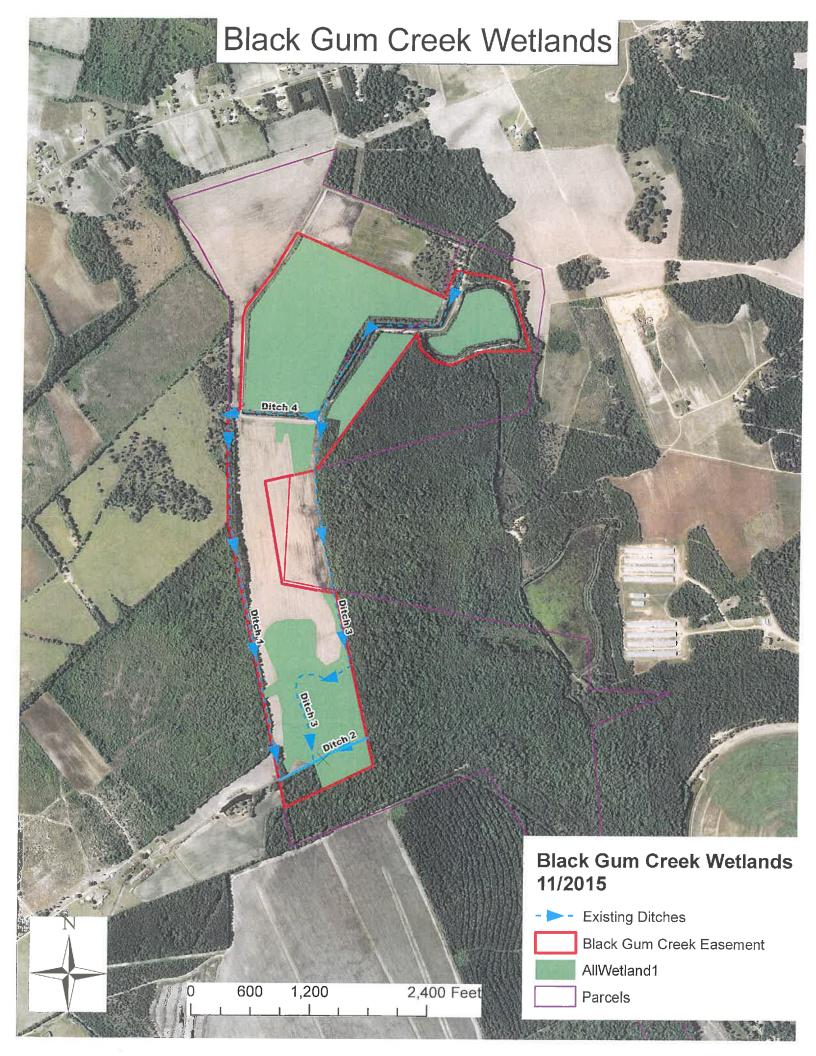
For Permit denials, Proffered Permits and approved Jurisdictional Determinations send this form to:

Division Engineer, Commander, U.S. Army Engineer Division, South Atlantic, Attn: Mr. Jason Steele, Administrative Appeal Officer, CESAD-PDO, 60 Forsyth Street, Room 10M15, Atlanta, Georgia 30303-8801 Phone: (404) 562-5137



JAN 1 1 2016

DIVISION OF MITIGATION SERVICES



Appendix A

Categorical Exclusion Form for Ecosystem Enhancement Program Projects Version 1.4

Note: Only Appendix A should to be submitted (along with any supporting documentation) as the environmental document.

Par	t 1: General Project Information
Project Name:	BLOCK COM CERK
County Name:	Robeson
EEP Number:	42221
Project Sponsor:	IFIFP
Project Contact Name:	Heather Smith
Project Contact Address:	1652 Mal Service Center Ralegy NO 27699
Project Contact E-mail:	heather. C. Sin. threin denr. you
EEP Project Manager:	Heither South
	Project Description
This is a wetking	d rehabilitation project. It involves
Planting activitie	is only. 9.9 acres will be plunted
on the site,	
	For Official Use Only
Reviewed By:	
Date	EEP Project Manager
Conditional Approved By:	
Date	For Division Administrator
	FHWA
Check this box if there are	outstanding issues
Final Approval Bu	
Final Approval By:	$\bigcap 1$
	H1. K
9-17-14	Vallarm
Date	For Division Administrator
Putt	FHWA

Version 1.4, 8/18/05

Part 2: All Projects	
Regulation/Question	Response
Coastal Zone Management Act (CZMA)	
1. Is the project located in a CAMA county?	☐ Yes ⊠ No
2. Does the project involve ground-disturbing activities within a CAMA Area of Environmental Concern (AEC)?	☐ Yes ☐ No ☑ N/A
3. Has a CAMA permit been secured?	Yes No N/A
4. Has NCDCM agreed that the project is consistent with the NC Coastal Management Program?	☐ Yes ☐ No ☑ N/A
Comprehensive Environmental Response, Compensation and Liability Act (C	ERCLA)
1. Is this a "full-delivery" project?	☐ Yes X No
2. Has the zoning/land use of the subject property and adjacent properties ever been designated as commercial or industrial?	Yes No N/A
3. As a result of a limited Phase I Site Assessment, are there known or potential hazardous waste sites within or adjacent to the project area?	☐ Yes ☐ No ☑ N/A
4. As a result of a Phase I Site Assessment, are there known or potential hazardous waste sites within or adjacent to the project area?	☐ Yes ☐ No ☑ N/A
5. As a result of a Phase II Site Assessment, are there known or potential hazardous waste sites within the project area?	│ Yes │ No │ N/A
6. Is there an approved hazardous mitigation plan?	☐ Yes ☐ No ☑ N/A
National Historic Preservation Act (Section 106)	
1. Are there properties listed on, or eligible for listing on, the National Register of Historic Places in the project area?	Yes
2. Does the project affect such properties and does the SHPO/THPO concur?	Ves No N/A
3. If the effects are adverse, have they been resolved?	Yes No N/A
Uniform Relocation Assistance and Real Property Acquisition Policies Act (Un	iform Act)
1. Is this a "full-delivery" project?	☐ Yes ⊠ No
2. Does the project require the acquisition of real estate?	Ves No NA
3. Was the property acquisition completed prior to the intent to use federal funds?	Ves No N/A
 4. Has the owner of the property been informed: * prior to making an offer that the agency does not have condemnation authority; and * what the fair market value is believed to be? 	☐ Yes ☐ No ☑ N/A



North Carolina Department of Cultural Resources

State Historic Preservation Office

Ramona M. Bartos, Administrator

Governor Pat McCrory Secretary Susan Kluttz Office of Archives and History Deputy Secretary Kevin Cherry

August 19, 2014

MEMORANDUM

TO:	Heather Smith
	Ecosystem Enhancement Program
	NC Department of Environment and Natural Resources

FROM: Ramona M. Bartos Reletor Ramona M. Bartos

SUBJECT: Black Gum Creek Wetland Mitigation, Robeson County, ER 14-1737

Thank you for your letter of July 28, 2014, concerning the above project.

We have conducted a review of the project and are aware of no historic resources which would be affected by the project. Therefore, we have no comment on the project as proposed.

The above comments are made pursuant to Section 106 of the National Historic Preservation Act and the Advisory Council on Historic Preservation's Regulations for Compliance with Section 106 codified at 36 CFR Part 800.

Thank you for your cooperation and consideration. If you have questions concerning the above comment, please contact Renee Gledhill-Earley, environmental review coordinator, at 919-807-6579. In all future communication concerning this project, please cite the above-referenced tracking number.

Michael F. Easley, Governor



William G. Ross Jr., Secretary North Carolina Department of Environment and Natural Resources

> Alan W. Klimek, P.E. Director Division of Water Quality

November 29, 2006

Mr. Edward Samanns Louis Berger Group 30 Vreeland Road Florham Park, New Jersey 07932-1904

Dear Mr. Samanns:

DEC 01 2006

RE: Division of Water Quality comments on Black Gum Stream Restoration Project ENHANCEMENT PROGRAM Robeson County DWQ # 2006-1819

As you know, staff of the NC Division of Water Quality and the US Army Corps of Engineers visited the site on October 20, 2006 at your and the Ecosystem Enhancement Program's request to make a decision regarding the amount of stream and riparian wetland credits that may be available on this site. If EEP continues to pursue its development as a compensatory mitigation site. In addition to our observations that day, we have reviewed LIDAR maps, local topographic maps and aerial photos as well as the information contained in your November 8, 2006 letter. I have met with Scott McLendon with the US Army Corps of Engineers to discuss these findings and the Corps concurs with the conclusions in this letter.

We believe that there is no stream credit and no riparian wetland credit available on this site. The site is characterized by non-riparian soil series (especially Rains, Pantego and Rutledge series) and is located in an interstream divide (between the Lumber River and Gum Swamp). The LIDAR data show an ill-defined low area at the southernmost part of the site – however, this feature lacks the clear crenulation shape indicative of small stream valleys elsewhere in the area. The Plummer-Osier soil series occurs primarily on second terraces of larger streams such as the Lumber River and Gum Swamp and is also found surrounding interstream flats and Carolina Bays (which is the location of this series on this site). In short, the site is an interstream divide and therefore would only provide non-riparian wetland mitigation.

We also believe that this is an excellent non-riparian wetland mitigation site since it will serve to tie together two large, previously segmented wetlands. If you or EEP has the need for non-riparian mitigation in this cataloging unit, we believe that this site is an excellent candidate to meet that need.

I can be reached at 919-733-9646 if you have any questions.

Sincerely yours, John Dorney

Cc:

Scott McLendon, Wilmington District US Army Corps of Engineers Mike O'Rourke, Louis Berger Group, 1513 Walnut St., Suite 250, Cary, NC 27511 Jeff Jurek, NC Ecosystem Enhancement Program Central files Ken Averitte, Fayetteville Regional Office File copy

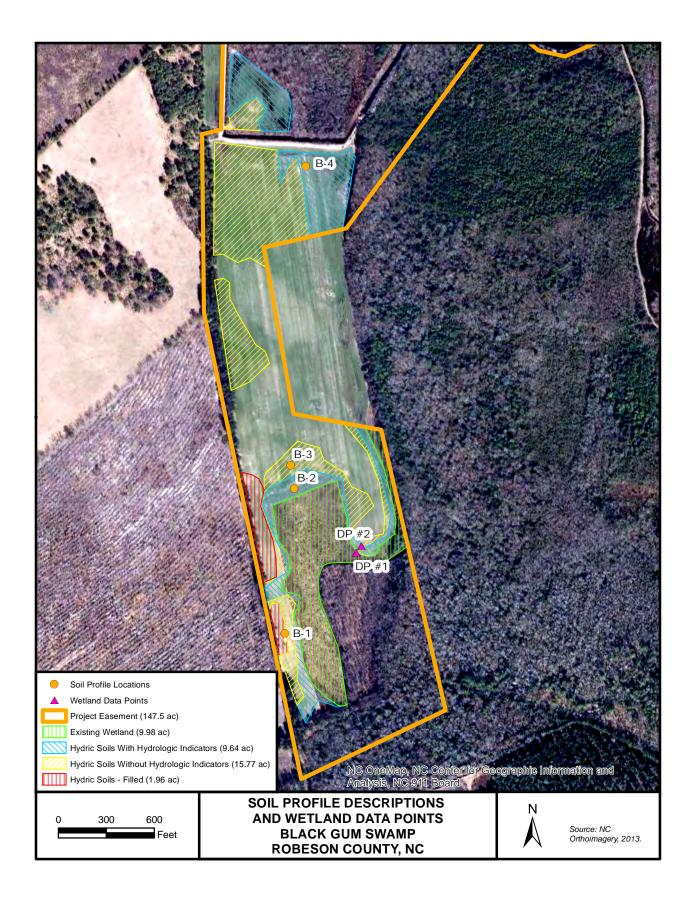
401 Oversight/Express Review Permits Unit 1650 Mail Service Center, Raleigh, North Carolina 27699-1650 2321 Crabtree Boulevard, Suite 250, Raleigh, North Carolina 27604 Phone: 919-733-1786 / FAX 919-733-6893 / Internet: <u>http://h2o.enr.state.nc.us/ncwetIands</u>



An Equal Opportunity/Affirmative Action Employer - 50% Recycled/10% Post Consumer Paper

Appendix C

Mitigation Work Plan Data and Analyses





SOIL PROFILE DESCRIPTION

Client:	KCI Associate	s of North Caroli	na, P.A.		Date: February 28, 2014			
Project:	Black Gum Cr	eek				Project #: 16133502B SD.ED State: NC		
County:	Robeson							
Location:	Winston Road,	Maxton, NC			Site/Lot:	Boring #1		
Soil Series:						-		
Soil Classifica	tion:							
AWT:	25"	SHWT:		Slope:	0-2%		Aspect:	
Elevation:		_	Drainage:	Poorly			Permeability:	Moderate slow
Vegetation:	Soybeans							
Borings termi	inated at	55	Inches					
			-					
HORIZON	DEPTH (IN)	MATRIX	MOTTLES	TEXTURE	STRUCTURE	CONSISTENCE	BOUNDARY	NOTES
Fill	0-2	10YR 4/2		fsl	х			fill
	2-6	10YR 4/1		fsl				
	6-12	10YR 4/1 c2f	10YR 5/6 c2d	sl				
			10YR 2/1					
	12-16	10YR 2/1		loam	1 Cg			high Om 15%
	16-20	10YR 4/1		sl	1 m Sble			
	20-25	10YR 4/	7.5YR 6/6 c2d	sl	1 m Sble			
	25-36	10YR 5/1		scl				
		10YR 5/1	10YR 5/8 c2d	scl	2 m Sble			
	36-50	10YR 7/1	10 YR 5/8 f1d	scl	2 m Sble			
	50-55	10YR 7/1		S	sg			
		1						

COMMENTS:

DESCRIBED BY:

SFS

DATE:

2/28/2014



SOIL PROFILE DESCRIPTION

Client:	KCI Associates	of North Carolin	na, P.A.	Date: February 28, 20	014		
Project:	Black Gum Cree	ek		Project #: 16133502B S	Project #: 16133502B SD.ED		
County:	Robeson			State: NC			
Location:	Winston Road,	Maxton, NC		Site/Lot: Boring #2	Site/Lot: Boring #2		
Soil Series:							
Soil Classificat	ion:						
AWT:	10"	SHWT:	Slope:	Aspect:			
Elevation:			Drainage: Poorly	Permeability:	Moderate and moderate slow		
Vegetation:	Soybeans						
Borings termin	nated at	48	Inches				

HORIZON	DEPTH (IN)	MATRIX	MOTTLES	TEXTURE	STRUCTURE	CONSISTENCE	BOUNDARY	NOTES
	0-6.5	10YR 3/1	10YR 5/6 f1d	1				
	6.5-13	10YR 4/1	10YR 5/6 c2d	scl	2 m sble	mfr	5%	heavy scl - angals pin corpali
	13-20	10YR 4/1	10YR 5/6 c2d	scl		mfi	10-20%	
	20-36	10YR 5/2	10YR 5/6 c2d	scl		mfi	5%	
	36-48	10YR 7/1		scl	massive	mfi		
				sand	sg	mfi		

COMMENTS: seepage of H2O at 10", no oxidized roots

DESCRIBED BY:

SFS

DATE: <u>2/28/2014</u>



SOIL PROFILE DESCRIPTION

Client: KCI	KCI Associates of North Carolina, P.A.						Date: February 28, 2014			
Project: Blac	k Gum Cree	ek				Project #: 16133502B SD.ED State: NC				
County: Robe	eson									
	ston Road, I	Maxton, NC				Site/Lot:	Boring #3			
Soil Series:						-				
Soil Classification:										
AWT: 15"	-	SHWT:		Slope:	0-2%		Aspect:			
Elevation:			Drainage:				Permeability:			
Vegetation: Soyl	beans									
Borings terminated	at	42	Inches							
	-		-							
HORIZON DE	EPTH (IN)	MATRIX	MOTTLES	TEXTURE	STRUCTURE	CONSISTENCE	BOUNDARY	NOTES		
	0-5	10YR 3/1		sl						
	5-12	10YR 5/1	10YR 5/6 c2d	sl	1 f sble					
	12-15	10YR 6/1	10YR 5/6 c2d	sl	1 f sble					
	15-30	10YR 6/1		sl						
	30-42	10YR 7/1	10 YR 6/4 c2d	sl	mass					
	42-	10YR 7/1		s	sg					

COMMENTS: sat'd 15", 24"

DESCRIBED BY:

SFS

DATE:

2/28/2014



r

SOIL PROFILE DESCRIPTION

Client:	KCI Associate	es of North Carolina, P.A.		Date: February 28, 2014				
Project:	Black Gum Cr	reek		Project #: 16133502B SD.ED				
County:	Robeson			State: NC				
Location:	Winston Road	, Maxton, NC		Site/Lot: Boring #4				
Soil Series:								
Soil Classifica	ation:							
AWT:	18"	SHWT:	Slope:	Aspect:				
Elevation:		Draina	ge:	Permeability: moderately slow				
Vegetation:	Soybeans							
Borings term	inated at	42 Inches						

HORIZON	DEPTH (IN)	MATRIX	MOTTLES	TEXTURE	STRUCTURE	CONSISTENCE	BOUNDARY	NOTES
	0-6.5	10YR 2/1		ml		mfr		
	6.5-15	10YR 2/1		1				coarse sand
	15-20	1-YR 4/1		sl	1m sble	mfr		
	20-44	10YR 4/1		scl	1 m sble			
	44-50	10YR 7/2		с	mass	m		

COMMENTS: water ____ in hole at 18"

DESCRIBED BY:

SFS

DATE:

2/28/2014



North Carolina Department of Environment and Natural Resources

Pat McCrory Governor	Michael Ellison, Director Ecosystem Enhancement Program	John E. Skvarla, III Secretary
То:	Todd Tugwell, IRT Chair	
From:	Heather Smith, EEP Eastern Project Manger	
Subject:	IRT ACTION AGENDA ITEM Rehabilitation of Non-Riparian Wetlands (Black Gum Creek) Lumber 03040203 Robeson County	
Date:	July 2, 2014	

Black Gum Creek is an EEP site that is currently in agriculture. There are two large ditches along either side of the field which have a draining effect on the site. There are approximately 10 acres within the 147 acre parcel, exhibiting hydric soils and wetland hydrology indicators. The hydrology indicators noted on-site are ponded water, saturated soil above 12", and gauge data from 2014 growing season.

To place the property acquisition by EEP in perspective, this project began as a full delivery in 2005 for 10,000 linear feet of stream. No wetland credit was proposed by the Provider. Easement acquisition occurred prior to the completion of the Restoration Plan. When the Plan was provided from the Provider to EEP, much debate between the Provider, agencies, and EEP ensued. The concerns related to the application of the stream design. After much debate, the Provider requested cancellation of the full delivery contract. Since the easement was already acquired, the easement remained with EEP. Agency comments at that time indicated that wetland mitigation seemed more plausible than stream.

EEP Staff met on-site with Todd Tugwell, Tyler Crumbley, Mickey Sugg and David Bailey on 4/15/2013 to discuss Black Gum Creek. At the conclusion of the site visit, it was decided that the areas exhibiting both hydric soils and wetland hydrology were suitable for non-riparian wetland rehabilitation. In addition, the areas where wetland hydrology was restored and planted were acceptable for wetland restoration. EEP has determined that restoring wetland hydrology to some of the drained hydric soils is not feasible. This is due to the potential for hydrologic trespass. EEP would like to proceed by utilizing wetland rehabilitation option for 9.9 acres of the 147 acre site. Below is an explanation of the information gathered in the last year for the boundaries of non-riparian wetland rehabilitation.

KCI conducted a detailed examination of soils on-site looking for hydric soils and hydric soils with wetland hydrology indicators. Additionally, five gauges were installed by EEP on-site in March 2014. The gauge data was downloaded from 5 gauges and some of the areas deemed not to have wetland hydrology by KCI are exhibiting greater than 5% wetland hydrology. The growing season for Robeson County is 228 days, 5% of the growing season is 11.25 days. The rainfall according to the Red Springs rain gauge measured above average rainfall for the months of January, March and April. February and May were between the 30^{th} and 70^{th} percentile. The following are the consecutive days at or above a 12" groundwater table:

Gauge 1-46 days (20.2%)

Gauge 2-10 days (4.4%)

Gauge 3-12 days (5.3%)

1652 Mail Service Center, Raleigh, North Carolina 27699-1652 Phone: 919-707-8976 \ Internet: www.ncdenr.gov Gauge 4- 52 days (22.8%)

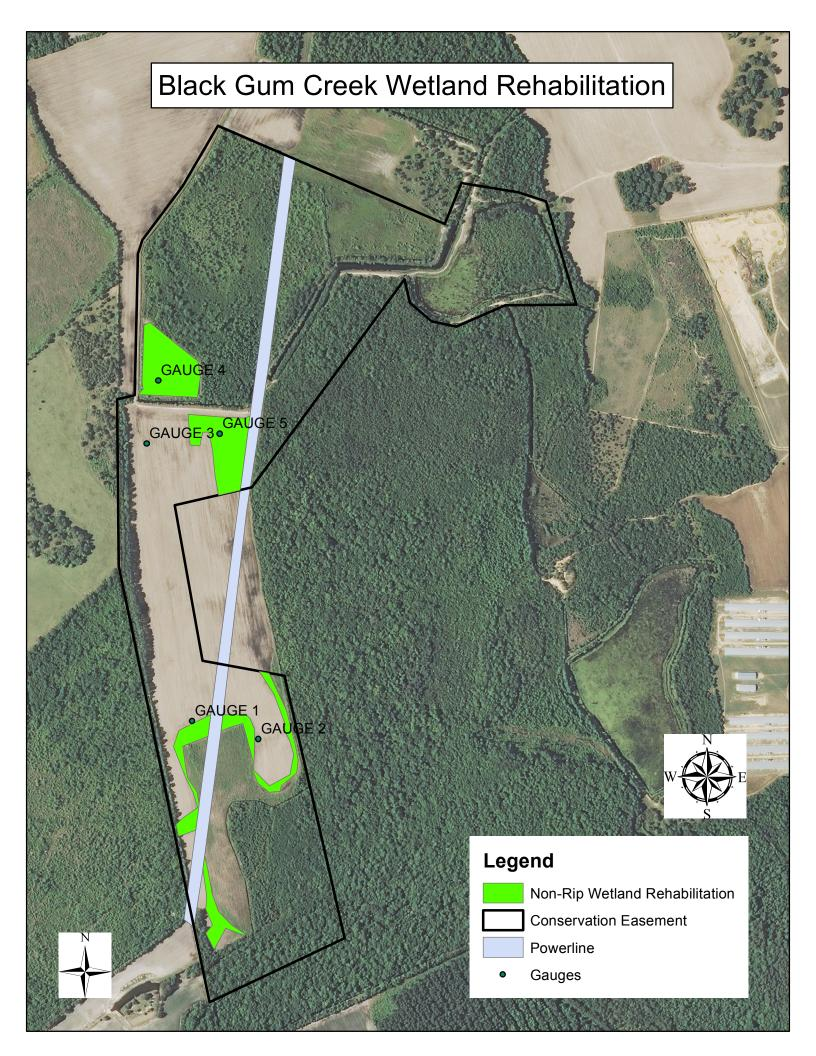
Gauge 5-23 days (10.1%)

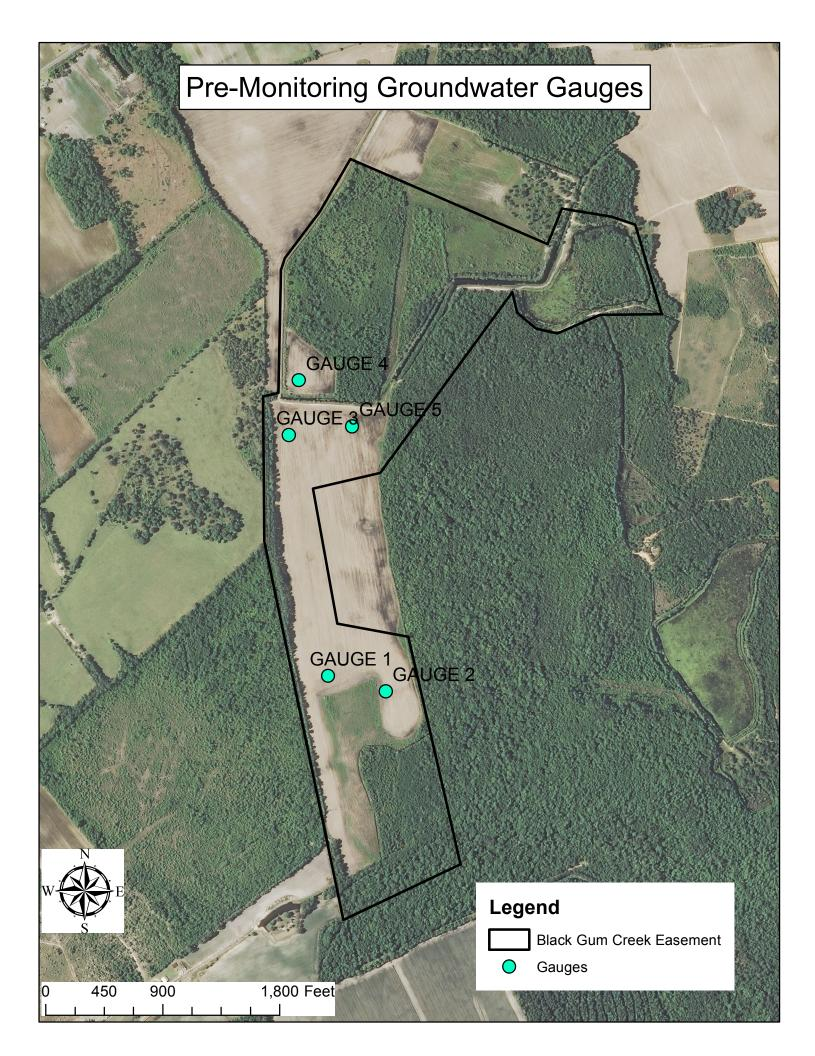
Gauges 1-4 were placed in areas considered (by KCI) to be drained hydric soils and Gauge 5 was placed in an area considered to have hydric soils and wetland hydrology. EEP is presenting a conservative area of wetland rehabilitation due to the above average rainfall at the beginning of the growing season.

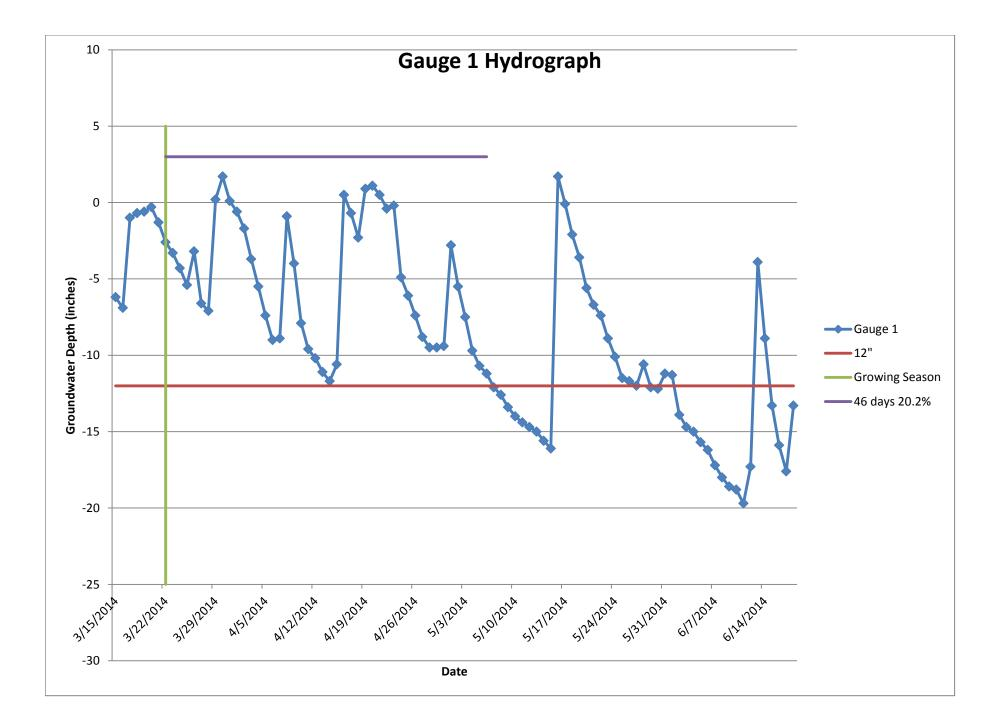
Based on this information and removing the estimated alignment of the powerline easement the site could generate 6.6 Non-Riparian WMUs at 1.5:1 ratio for wetland rehabilitation. (Please see attached map) If this preliminary plan is acceptable to the IRT the EEP will develop an abbreviated, revised mitigation plan which will included a formal USACE Jurisdictional Determination, planting of the site, and monitoring of hydrologic and vegetation parameters for 5 years.

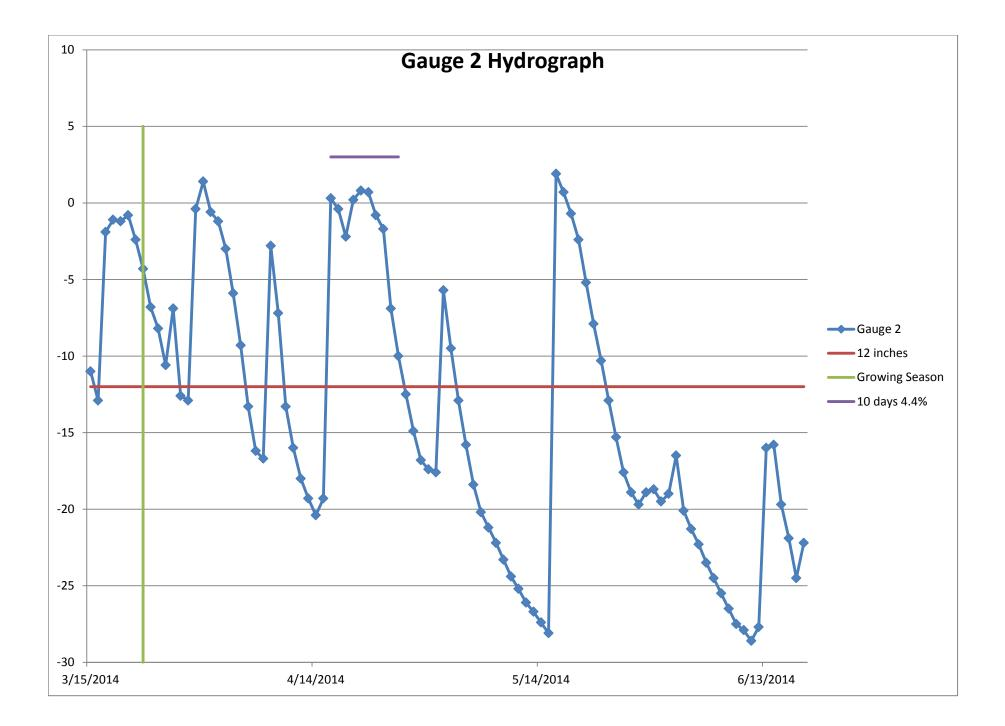
REQUESTED IRT ACTION:

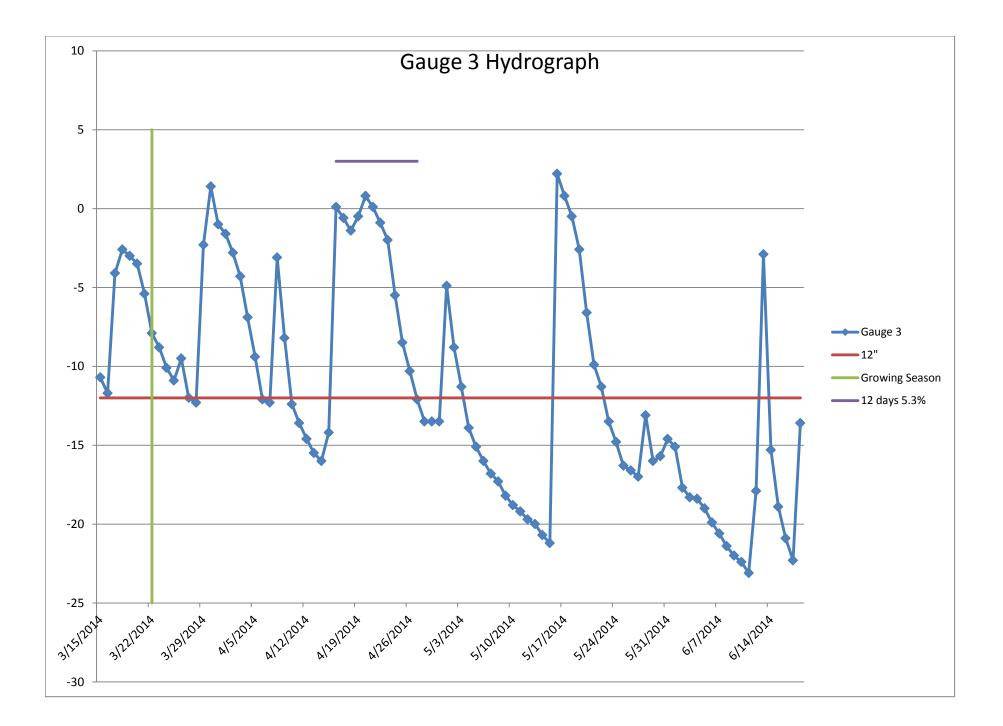
Prior to formal submittal of a revised mitigation plan, the EEP is seeking the IRT's agreement for the above strategy.

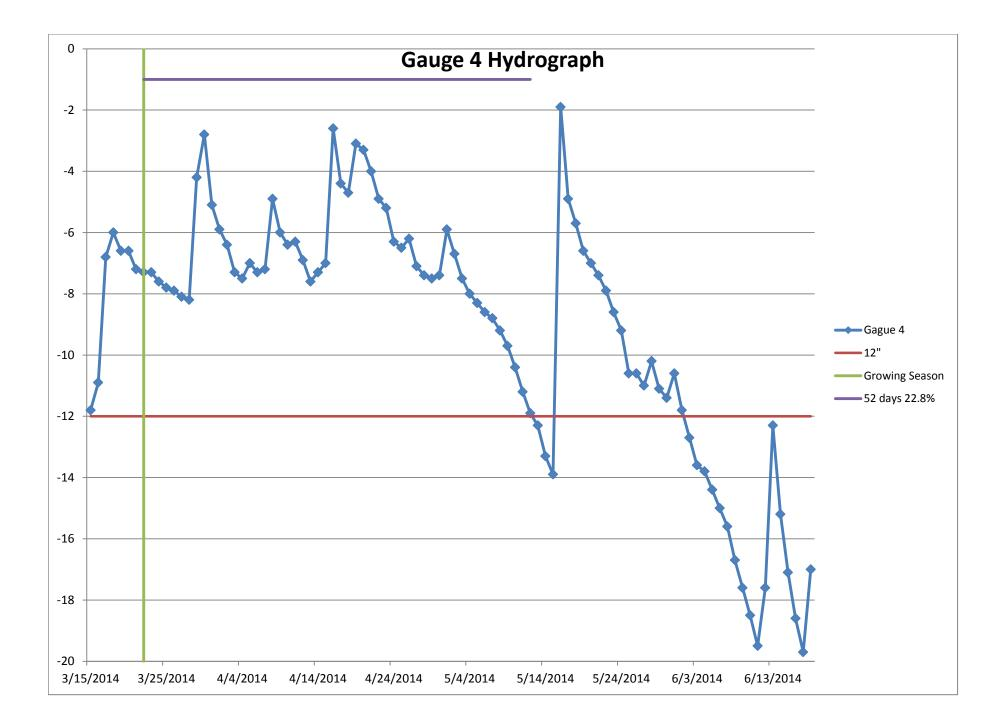


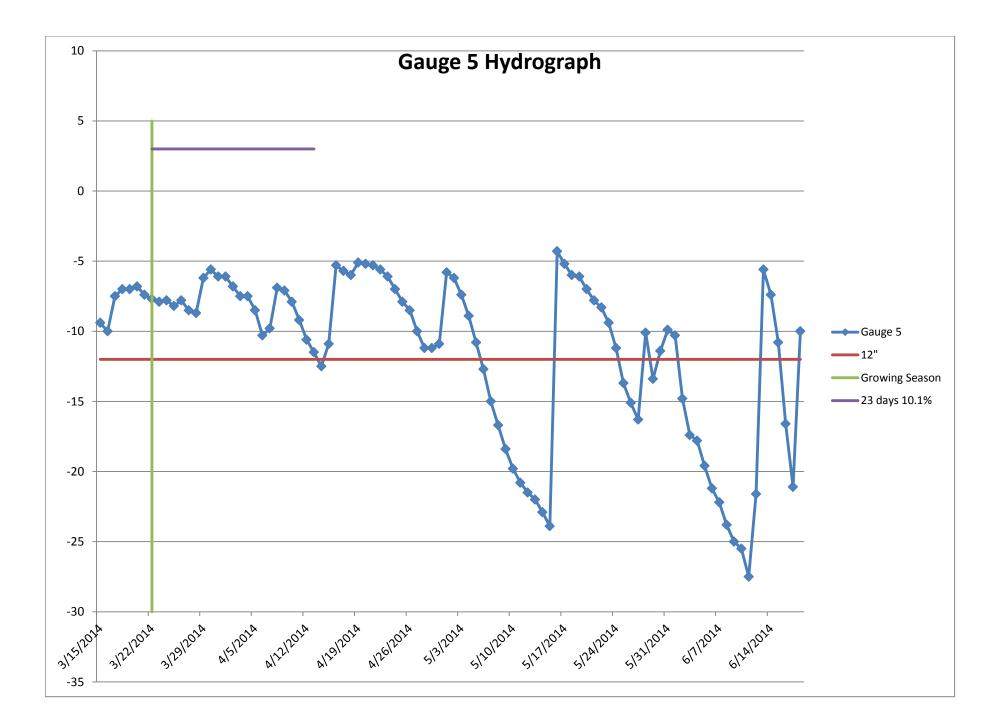












Appendix D

Project Plan Sheets

