

2:\HDR Projects\Owen\_Farms\6.0\_CAD\6.5\_Proj\6.5.6\_Asbuilt Plans (AutoCad)\OwenFarms\_psh\_01.dwg, 5/27/2021 8:57:24 AM

Z:NHDR Projects/Owen\_Farms/6,0\_CAD/6,5,Froj/6,5,6\_Asbuilt Plans (AutoCad)/OwenFarms\_psn\_05,dwg, 5/2/72021 10:25:20 AM

SEAL
050744

OFRESSION

SEAL
050744

OFRESSION

SEAL
050744

OFRESSION

SIGNER

OFRESSION

ARGINAL STREET

HDR Engineering, Inc. of the Carolinas 555 Favetteville St, Sulte 900 Raleigh, N.C. 27601 N.C. B.E.L.S. License Number: F-0116

SC. 25 0

03-11-2021

RECORD DRAWING SHEET

7

100064

L. I IDN TI OJGCIS/OWEIT AITBIOLO. CAD IO. CT I OJGC. V. ASOLIII TIAIS (AUGOCAU)/OWEIT AITBIOLOWY, OZITZOZ I S.CO.CO ANI

RECORD DRAWINGS

This record drawing has been prepared in part, based upon information furnished by others. While this information is believed to be reliable, the Engineer cannot assure its accuracy, and thus is not responsible for the accuracy of this record drawing or for any errors or omissions which may have been incorporated into it as a result. Those relying on this record document are advised to obtain independent verification of its accuracy before applying for any purpose.



HDR Engineering, Inc. of the Carolinas 555 Fayetteville St, Sulte 900 Raleigh, N.C. 27601 N.C. B.E.L.S. License Number: F-0116

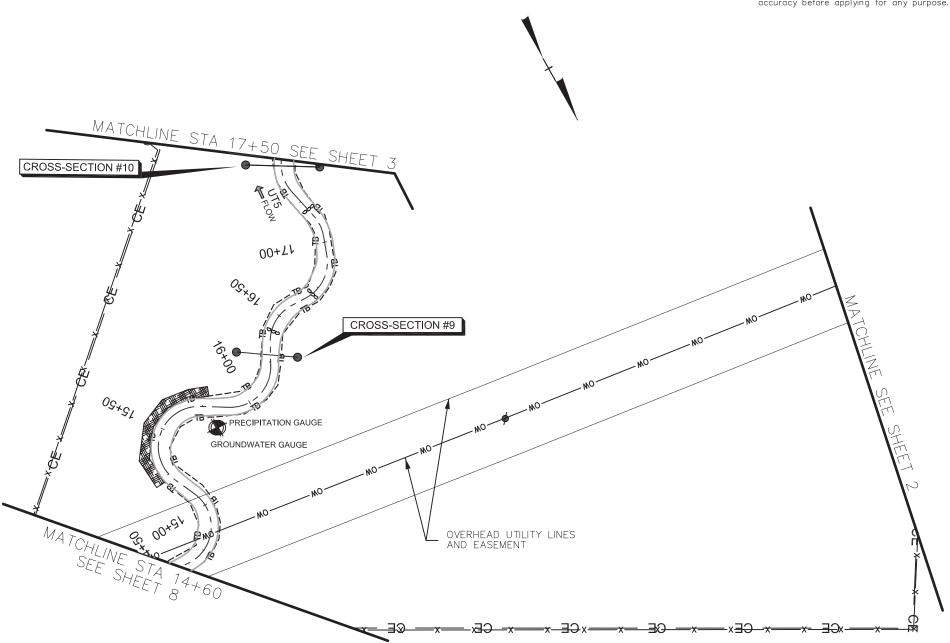
STREAM


SC, GRAPHIC : 25 0

RECORD DRAWING SHEET

9 DMS ID #

100064





3101 Poplarwood Ct Raleigh N.C. 27604 icense No. C-4174

ND MANAGEMENT GROUP

a DANEY company

FOR

HDR Engineering, Inc. of the Carolinas 555 Fayetteville St. Suite 900 Raleigh, N.C. 27601

N.C.B.E.L.S. License Number: F-0116

HD HD 555 N.C

COUNTY, NORTH CAROLINA TA 10+00 - 12+00 7A-, -UT7B-

GRAPHIC SCALE
25 0 25 50
PLANS

DATE: 03-15-2021

ASBUILT PLAN


SHEET 10 DMS ID #

100064

jects\Owen\_Farms\6.0\_CAD\6.5\_Proj\6.5.6\_Asbuilt Plans (AutoCad)\OwenFarms\_psh\_10.dwg, 5/27/2021 1\

RECORD DRAWINGS

This record drawing has been prepared in part, based upon information furnished by others. While this information is believed to be reliable, the Engineer cannot assure its accuracy, and thus is not responsible for the accuracy of this record drawing or for any errors or omissions which may have been incorporated into it as a result. Those relying on this record document are advised to obtain independent verification of its accuracy before applying for any purpose.



PREPARED

9

OFFICE

THE  $\leq$  HDR Engineering, Inc. of the Carolinas 555 Fayetteville St. Sulie 900 Raleigh, N.C. 27601 N.C. B.E.L.S. License Number: F-0116 N

TE PROJECT | OLINIA

STREAM

SCALE 25

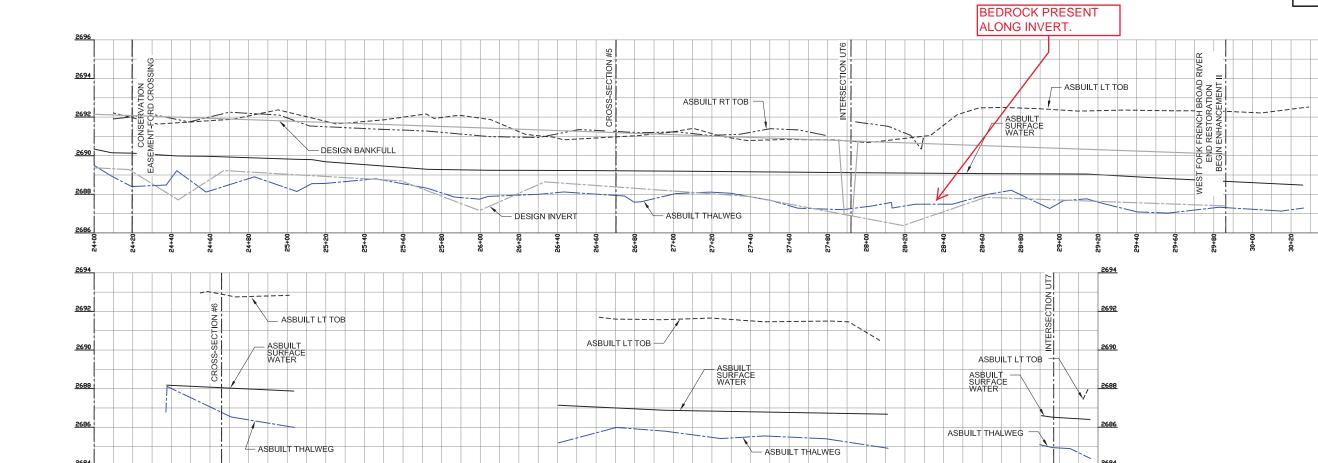
GRAPHIC 25 0

DATE: 03-15-2021

> RECORD DRAWING SHEET

> 12 DMS ID #

100064




LONGITUDINAL PROFILE- WEST FORK FRENCH BROAD

HORIZONTAL SCALE: 1" = 20' FULL SIZE, 1" = 40' HALF SIZE VERTICAL SCALE: 1" = 2' FULL SIZE, 1" = 4' HALF SIZE

RECORD DRAWINGS

This record drawing has been prepared in part, based upon information furnished by others. While this information is believed to be reliable, the Engineer cannot assure its accuracy, and thus is not responsible for the accuracy of this record drawing or for any errors or omissions which may have been incorporated into it as a result. Those relying on this record document are advised to obtain independent verification of its accuracy before applying for any purpose.



SEAL 050744 OFESSION SEAL 050744 OFESSION OFESSION S/26/2000 DIG DRG Services, P.C. 3101 Poplarwood C DRG Services, P.C. 3101 Poplarwood Ct Raleigh N.C. 27604 License No. C-4174

HDR Engineering, Inc. of the Carolinas 555 Fayetteville St. Sulie 900 Raleigh, N.C. 27601 N.C. B.E.L.S. License Number: F-0116 N

STREAM SCALE 25

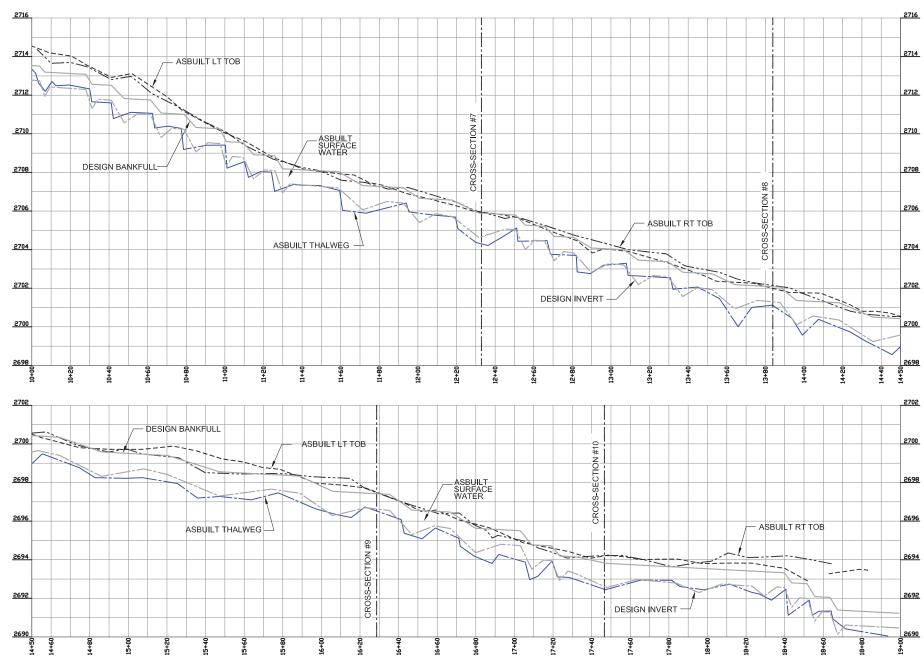
GRAPHIC 25 0

DATE: 03-15-2021

> RECORD DRAWING SHEET

13 DMS ID #


100064



LONGITUDINAL PROFILE- UT5 HORIZONTAL SCALE: 1" = 20' FULL SIZE, 1" = 40' HALF SIZE VERTICAL SCALE: 1" = 2' FULL SIZE, 1" = 4' HALF SIZE

RECORD DRAWINGS

This record drawing has been prepared in part, based upon information furnished by others. While this information is believed to be reliable, the Engineer cannot assure its accuracy, and thus is not responsible for the accuracy of this record drawing or for any errors or omissions which may have been incorporated into it as a result. Those relying on this record document are advised to obtain independent verification of its accuracy before applying for any purpose.



of the Carolinas Raleigh, N.C. 27601 Number: F-0116

 $\geq$ 

PREPARED

HDR Engineering, Inc. or 555 Fayetteville St. Suite 900 R.N.C.B.E.L.S. License Nt.

 $\vdash$ 

STREAM GRAPHIC

25 (1,1,1) DATE:

> RECORD DRAWING SHEET

14 DMS ID #

100064



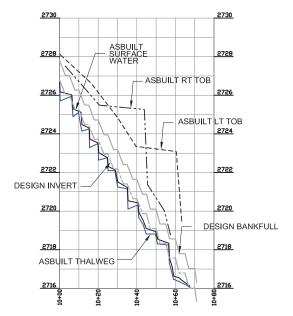
LONGITUDINAL PROFILE- UT3 HORIZONTAL SCALE: 1" = 20' FULL SIZE, 1" = 40' HALF SIZE VERTICAL SCALE: 1" = 2' FULL SIZE, 1" = 4' HALF SIZE

2694

ASBUILT RT TOB-

DESIGN INVERT

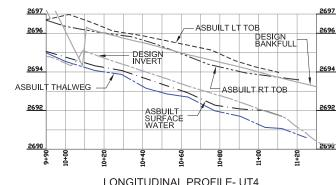
- ASBUILT LIT TOB



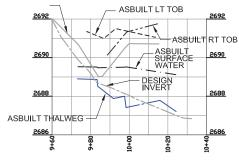
LONGITUDINAL PROFILE- UT4A HORIZONTAL SCALE: 1" = 20' FULL SIZE, 1" = 40' HALF SIZE VERTICAL SCALE: 1" = 2' FULL SIZE, 1" = 4' HALF SIZE



LONGITUDINAL PROFILE- UT8 HORIZONTAL SCALE: 1" = 20' FULL SIZE, 1" = 40' HALF SIZE VERTICAL SCALE: 1" = 2' FULL SIZE, 1" = 4' HALF SIZE



LONGITUDINAL PROFILE- UT4 HORIZONTAL SCALE: 1" = 20' FULL SIZE, 1" = 40' HALF SIZE VERTICAL SCALE: 1" = 2' FULL SIZE, 1" = 4' HALF SIZE




LONGITUDINAL PROFILE- UT6 HORIZONTAL SCALE: 1" = 20' FULL SIZE, 1" = 40' HALF SIZE VERTICAL SCALE: 1" = 2' FULL SIZE, 1" = 4' HALF SIZE

## RECORD DRAWINGS

RECORD DRAWINGS

This record drawing has been prepared in part, based upon information furnished by others. While this information is believed to be reliable, the Engineer cannot assure its accuracy, and thus is not responsible for the accuracy of this record drawing or for any errors or omissions which may have been incorporated into it as a result. Those relying on this record document are advised to obtain independent verification of its accuracy before applying for any purpose.



HDR Engineering, Inc. of the Carolinas 555 Fayetteville St. Sulie 900 Raleigh, N.C. 27601 N.C. B.E.L.S. License Number: F-0116

OFFICE

IN THE

PREPARED

C

STREAM

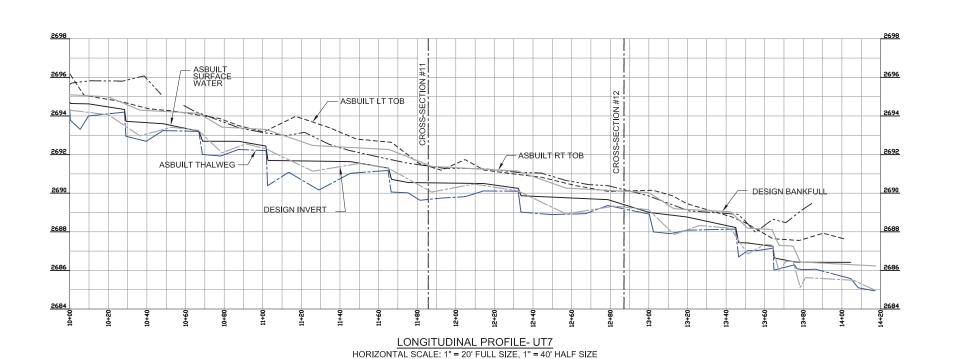
SCALE 25 GRAPHIC 25 0

DATE: 03-15-2021

> RECORD DRAWING SHEET

15 DMS ID #

100064



VERTICAL SCALE: 1" = 2' FULL SIZE, 1" = 4' HALF SIZE

# **LEGEND**

CROSS-SECTION REBAR

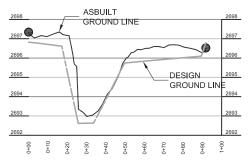
ASBUILT GROUND LINE

0+10 0+20 0+30 0+50 0+60 0+60

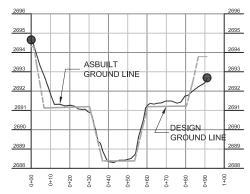
CROSS-SECTION #3- WEST FORK FRENCH BROAD

HORIZONTAL SCALE: 1" = 20' FULL SIZE, 1" = 40' HALF SIZE

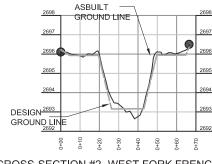
VERTICAL SCALE: 1" = 2' FULL SIZE, 1" = 4' HALF SIZE



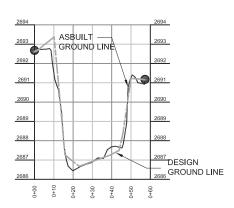
CROSS-SECTION #1- WEST FORK FRENCH BROAD HORIZONTAL SCALE: 1" = 20' FULL SIZE, 1" = 40' HALF SIZE VERTICAL SCALE: 1" = 2' FULL SIZE, 1" = 4' HALF SIZE



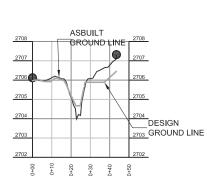
CROSS-SECTION #5- WEST FORK FRENCH BROAD HORIZONTAL SCALE: 1" = 20' FULL SIZE, 1" = 40' HALF SIZE VERTICAL SCALE: 1" = 2' FULL SIZE, 1" = 4' HALF SIZE



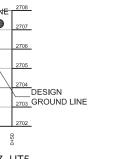
CROSS-SECTION #2- WEST FORK FRENCH BROAD HORIZONTAL SCALE: 1" = 20' FULL SIZE, 1" = 40' HALF SIZE VERTICAL SCALE: 1" = 2' FULL SIZE, 1" = 4' HALF SIZE



CROSS-SECTION #6- WEST FORK FRENCH BROAD HORIZONTAL SCALE: 1" = 20' FULL SIZE, 1" = 40' HALF SIZE VERTICAL SCALE: 1" = 2' FULL SIZE, 1" = 4' HALF SIZE



CROSS-SECTION #7- UT5 HORIZONTAL SCALE: 1" = 20' FULL SIZE, 1" = 40' HALF SIZE VERTICAL SCALE: 1" = 2' FULL SIZE, 1" = 4' HALF SIZE



GROUND LINE

CROSS-SECTION #8- UT5 HORIZONTAL SCALE: 1" = 20' FULL SIZE, 1" = 40' HALF SIZE VERTICAL SCALE: 1" = 2' FULL SIZE, 1" = 4' HALF SIZE



RECORD DRAWINGS This record drawing has been prepared in part, based upon information furnished by others. While this information is believed to be reliable,

2692

While this information is believed to be reliable, the Engineer cannot assure its accuracy, and thus is not responsible for the accuracy of this record drawing or for any errors or omissions which may have been incorporated into it as a result. Those relying on this record document are advised to obtain independent verification of its accuracy before applying for any purpose.

GROUND LINE

0+10 0+20 0+30 0+40 0+60 0+60 0+80 0+80

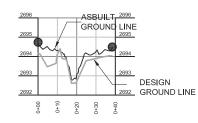
CROSS-SECTION #4- WEST FORK FRENCH BROAD

HORIZONTAL SCALE: 1" = 20' FULL SIZE, 1" = 40' HALF SIZE


VERTICAL SCALE: 1" = 2' FULL SIZE, 1" = 4' HALF SIZE

GROUND LINE

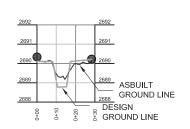
CROSS-SECTION #9- UT5 HORIZONTAL SCALE: 1" = 20' FULL SIZE, 1" = 40' HALF SIZE VERTICAL SCALE: 1" = 2' FULL SIZE, 1" = 4' HALF SIZE



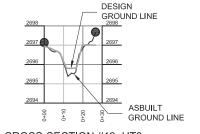
CROSS-SECTION #10- UT5 HORIZONTAL SCALE: 1" = 20' FULL SIZE, 1" = 40' HALF SIZE VERTICAL SCALE: 1" = 2' FULL SIZE, 1" = 4' HALF SIZE




CROSS-SECTION #11- UT7 HORIZONTAL SCALE: 1" = 20' FULL SIZE, 1" = 40' HALF SIZE VERTICAL SCALE: 1" = 2' FULL SIZE, 1" = 4' HALF SIZE



CROSS-SECTION #12- UT7 HORIZONTAL SCALE: 1" = 20' FULL SIZE, 1" = 40' HALF SIZE VERTICAL SCALE: 1" = 2' FULL SIZE, 1" = 4' HALF SIZE



CROSS-SECTION #13- UT8 HORIZONTAL SCALE: 1" = 20' FULL SIZE, 1" = 40' HALF SIZE VERTICAL SCALE: 1" = 2' FULL SIZE, 1" = 4' HALF SIZE



CROSS-SECTION #14- UT8 HORIZONTAL SCALE: 1" = 20' FULL SIZE, 1" = 40' HALF SIZE VERTICAL SCALE: 1" = 2' FULL SIZE, 1" = 4' HALF SIZE



DRG Services, P.C 3101 Poplarwood ( Raleigh N.C. 2760 License No. C-417 of the Carolinas | Raleigh, N.C. 27601 | Number: F-0116

OFFICE  $\geq$ ARED

HDR Engineeri 555 Fayetteville St, N.C.B.E.L.S. L N

ng, Suite

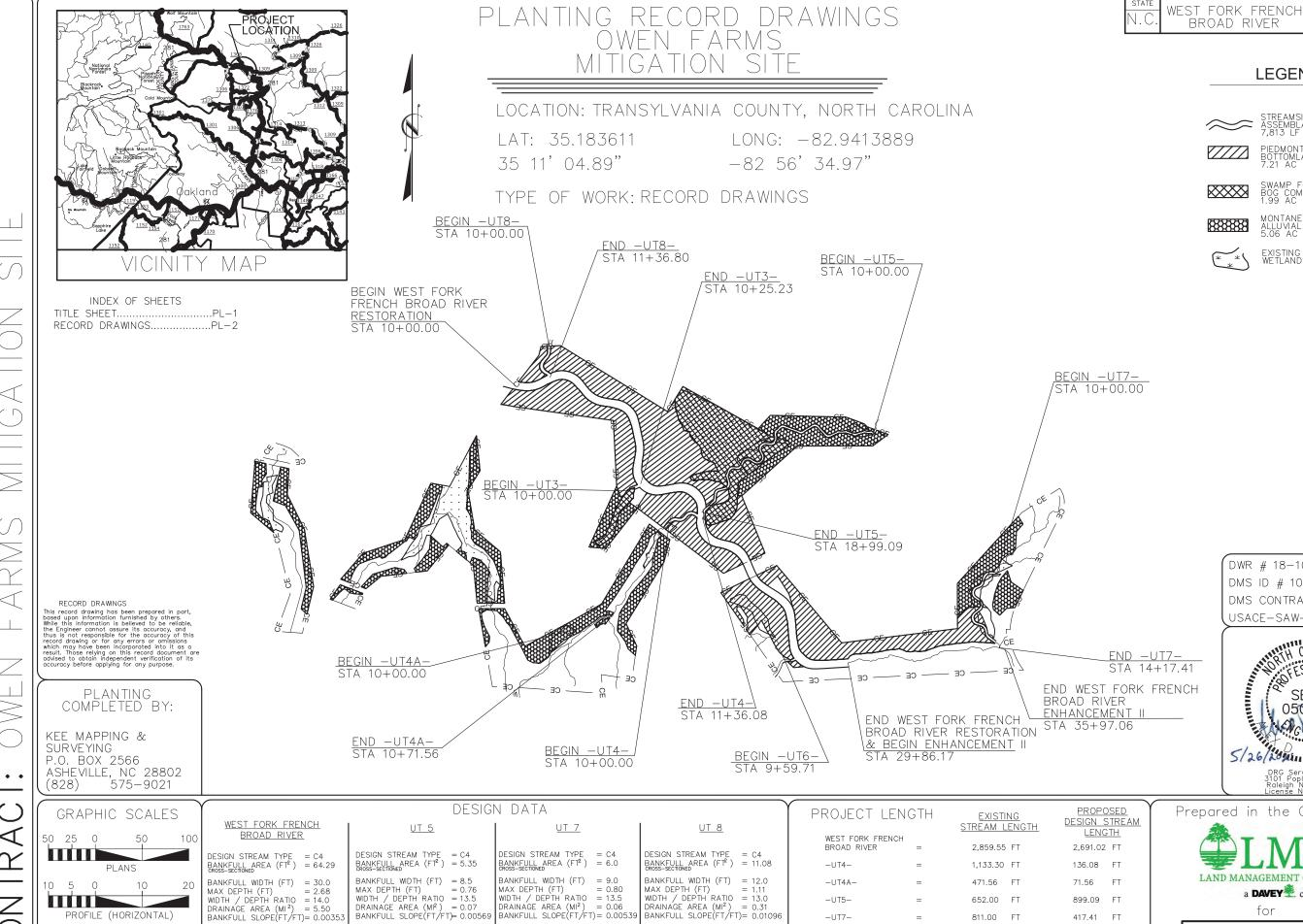
S

GRAPHIC 25 0

ATF: 03-15-2021 RECORD DRAWING

> SHEET 16 DMS ID #

100064



**LEGEND** 

BROAD RIVER

PL-1

MONTANE ALLUVIAL FOREST



DWR # 18-1033 DMS ID # 100064 DMS CONTRACT 7532 USACE-SAW-2018-01165



BANKFULL WIDTH (FT) = 30.0 MAX DEPTH (FT) = 2.68 WIDTH / DEPTH RATIO = 14.0 DRAINAGE AREA (MI<sup>2</sup>) = 5.50 BANKFULL SLOPE(FT/FT) = 0.00353

PROFILE (HORIZONTAL)

CHRISTOPHER L. SMITH PROJECT DESIGNER / ENGINEER

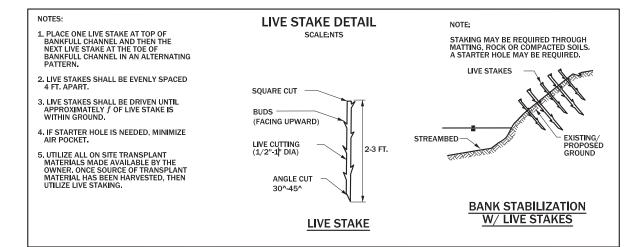
-UT7-811.00 FT 417.41 FT -UT8-49.00 FT 136.80 FT Prepared in the Office of:

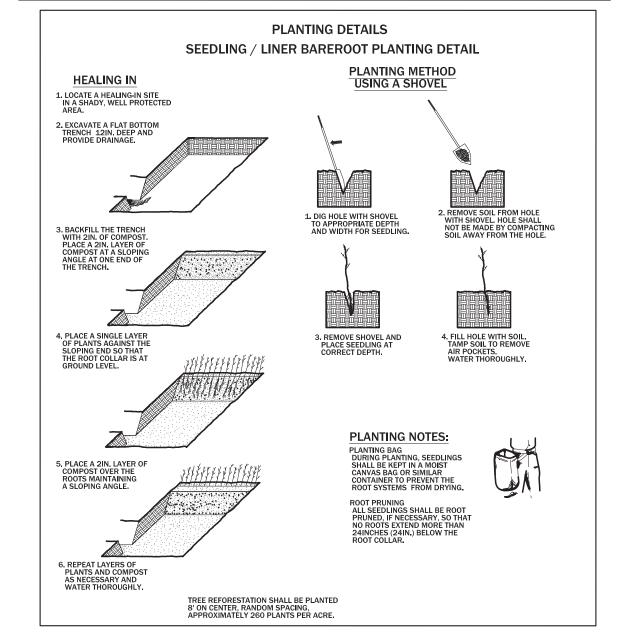



a **DAVEY** company

HDR Engineering, Inc. of the Carolino 555 Fayetteville St, Suite 900 Raleigh, N.C. 27601 N.C.B.E.L.S. License Number: F-0116

Zone 1: Streamside Assemblage	Feet of Stream Bank 7,813 ft	Unit Type*	Plant Spacing 4 ft	
Common Name	Scientific Name	+ " +	% Composition	# Planted
Black willow	Salix nigra	L	25	489
Tag alder	Alnus serrulata	L	<del>-25</del> 15	480
Silky dogwood	Cornus amomum	L	25	489
Elderberry	Sambucus canadensis	R	10	196
Sycamore	Platanus occidentalis	R	25	489
-			TOTAL	1,956
one 2: Piedmont/Mountain Bottomland	Area	T	Plant Spacing	
Forest	7.21 ac		8 ft	
Common Name	Scientific Name		% Composition	# Planted
Tulip tree	Liriodendron tulipifera	R	15	737
River birch	Betula nigra	R	15	737
Sycamore	Platanus occidentalis	R	20	982
Shagbark hickory	Carya ovata	R	15	737
American elm	Ulmus Americana	R	10	491
Flowering dogwood	Cornus florida	R	<u> </u>	-246
Bitternut hickory	Carya cordiformis	R	15	737
Mountain silverbell	Halada tatraptara		5	246
-			TOTAL	4,913
Zone 3: Swamp Forest-Bog Complex	Area		Plant Spacing	
Zone 3: Swamp Forest-Bog Complex	1.99 ac		8 ft	
Common Name	Scientific Name	R	% Composition	# Planted
Silky willow	Salix sericea	R	15	204
Tag alder	Alnus serrulata	R	<del></del> 10	271
Possanniaw vibarnam	Vibaniani naaani	ñ	20	271
Red chokeberry	Aronia arbutifolia	R	15	204
Silky dogwood	Cornus amomum	R	15	204
Mountain helly	Han montaine	ñ	10	136
Swamp roce	Rose poliustrio	n		68
Buttonbush	Cephalanthus occidentalis	R	20	271
Spicebush	Lindera benzoin	R	15	204
Elderberry	Sambucus canadensis	R	10	136
			TOTAL	1,358
Zone 4: Montane Alluvial Forest	Area	1 T	Plant Spacing	
	5.06 ac	$\bot$	8 ft	
Common Name	Scientific Name		% Composition	# Planted
Sycamore	Platanus occidentalis	R	16.6	517
Yellow birch	Betula alleghaniensis	R	16.6	
Mileten In	Quercus alba	R	21.6	-689
White oak	Liriodendron tulipifera	R	<del></del> 16.6	517
Tulip tree	Linoaenaron taiipijera			0.45
	Betulu lerku	Ñ	10	345
Tulip tree		R	<del>-15-</del> 16.6	545 517
Tulip tree Sweet birch	Betulu lentu			







ADMINAGEMENT GROUP

a DANEY & company

FOR

HDR Engineering, Inc. of the Carolinas
555 Fayetteville St. Suite 900 Radegh, N.C. 27601

N.C.B.E.L.S. License Number: F-0116

ΘF

PREPARED IN THE OFFICE

HDR Enginee 555 Fayetteville SI N.C.B.E.L.S.

FARMS MITIGATION SITE ITLAND RESTORATION PRO NIA COUNTY, NORTH CAROLINA

GRAPHIC SCALE

O 25 50
TRANSYL

PLANS

DATE: 03-11-2021

RECORD DRAWING

SHEET PL-2

DMS ID # 100064