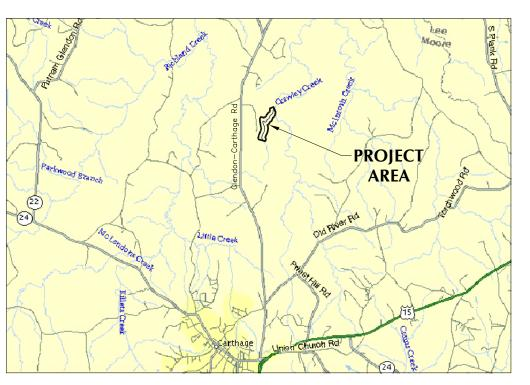
## STONEBRIDGE STREAM AS-BUILT PLANS

APRIL 2006



VICINITY MAP


## ENVIRONMENTAL BANC & EXCHANGE, LLC

MANAGERS, BANKERS AND TRADERS OF ENVIRONMENTAL RIGHTS

10055 RED RUN BOULEVARD, SUITE 130 OWINGS MILLS, MARYLAND 21117-4860









PROJECT MANAGER ME DRAWN BY TRS	DRAWING SCALE 1" = 100' PROJECT DATE 03/30/2004	<b>₩</b> K
APPROVED BY ME	PROJECT NUMBER 3024600RA	<b>DICKSON</b>
FILE NAME as-built.dwg	PLOT DATE 10/24/06	community infrastructure consultant

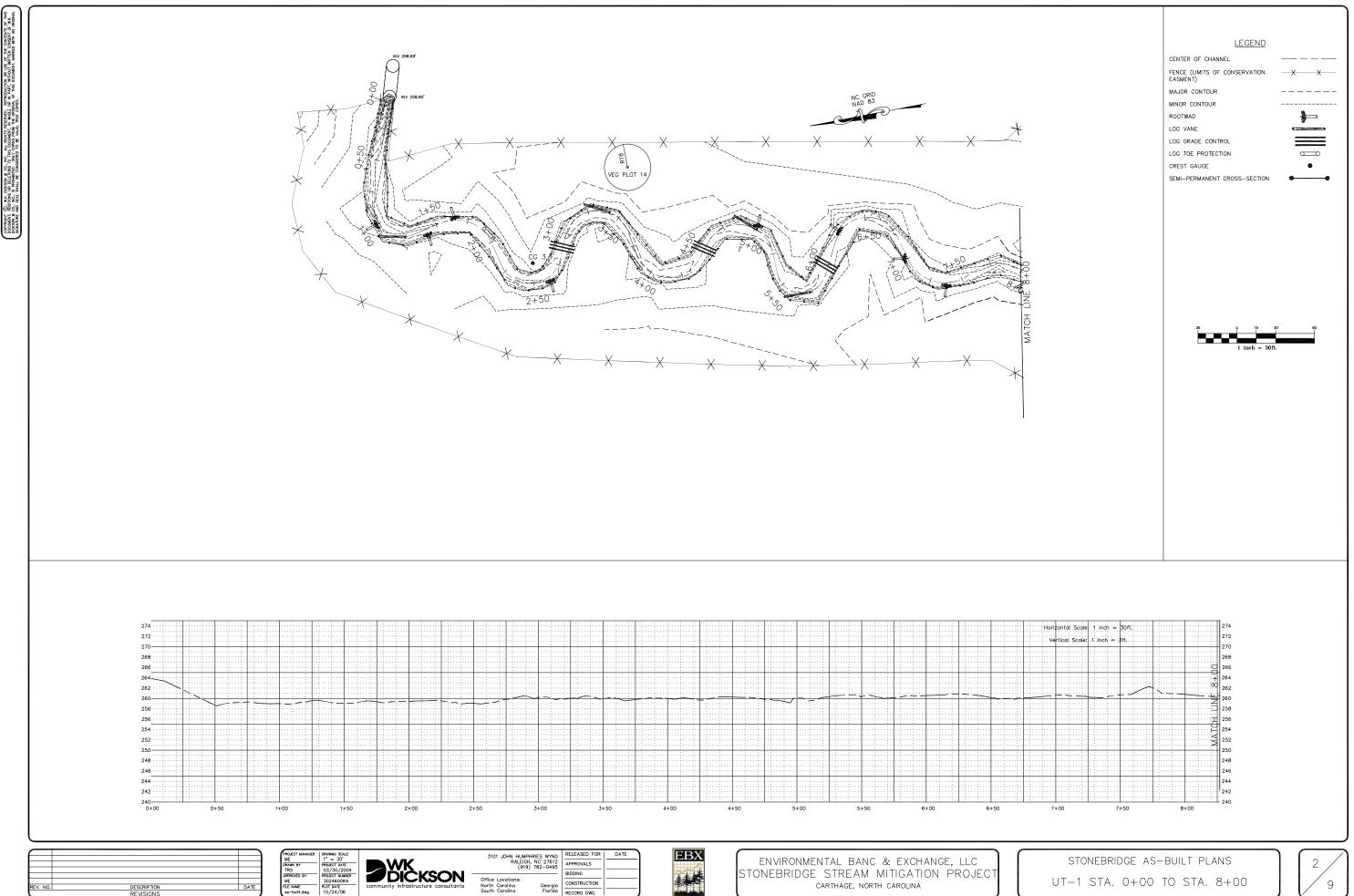
: 04 ER	<b>DICKSON</b> community infrastructure consultants	Of No So
---------------	---	----------------

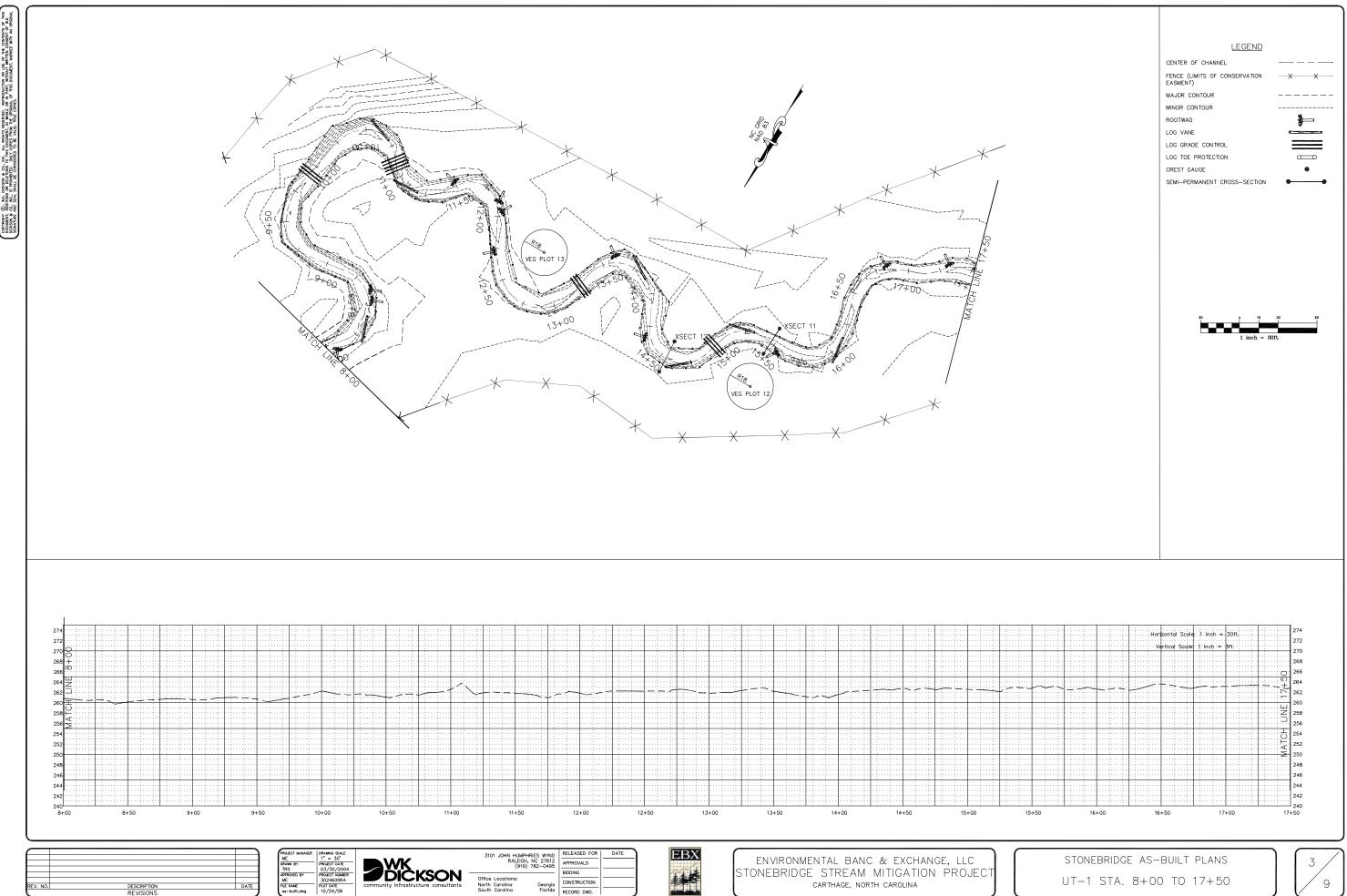
MPHRIES WYND	RELEASED FOR	DATE
GH, NC 27612 19) 782-0495	APPROVALS	
	BIDDING	
Georgia	CONSTRUCTION	
Florida	RECORD DWG.	

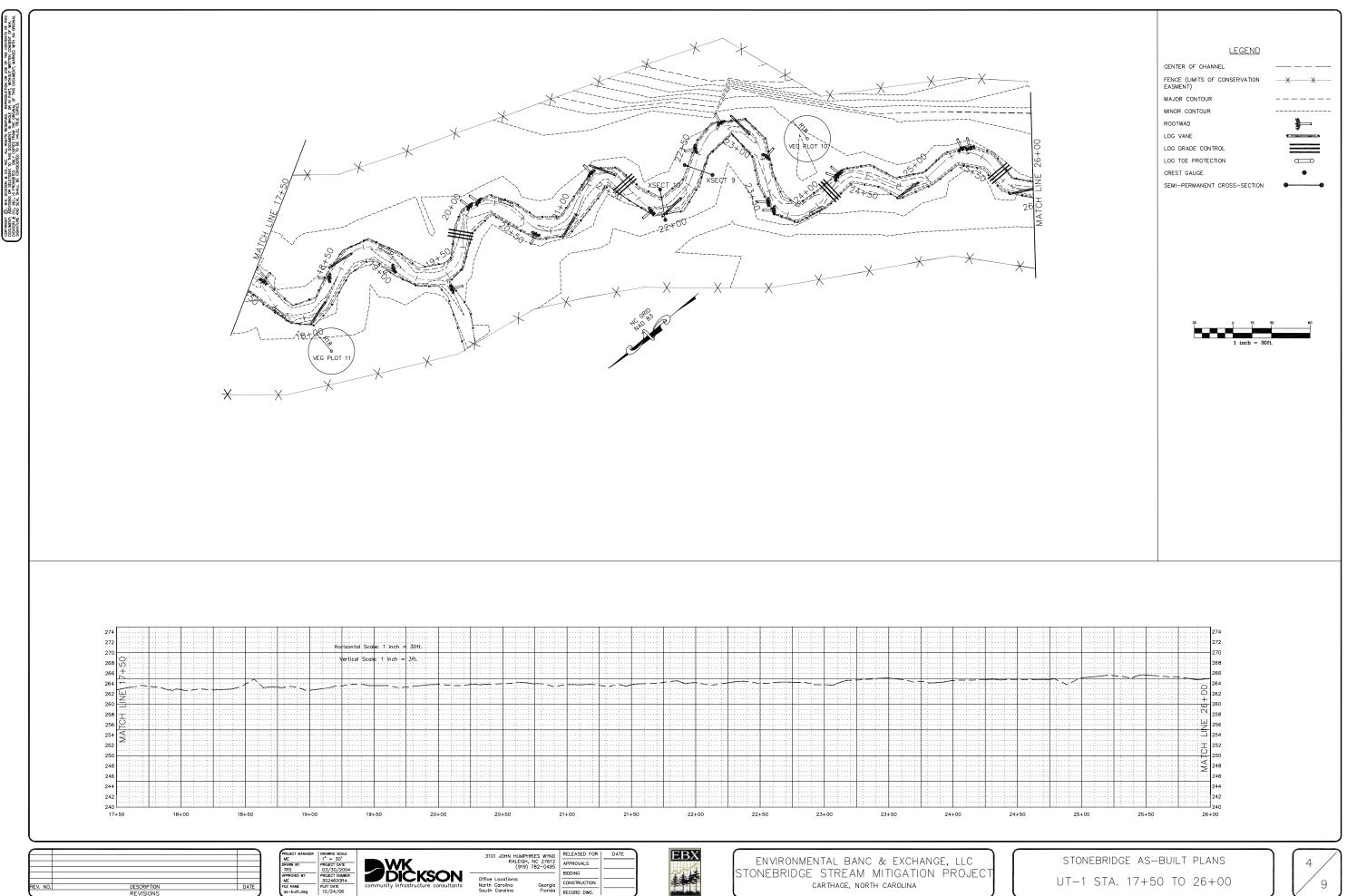


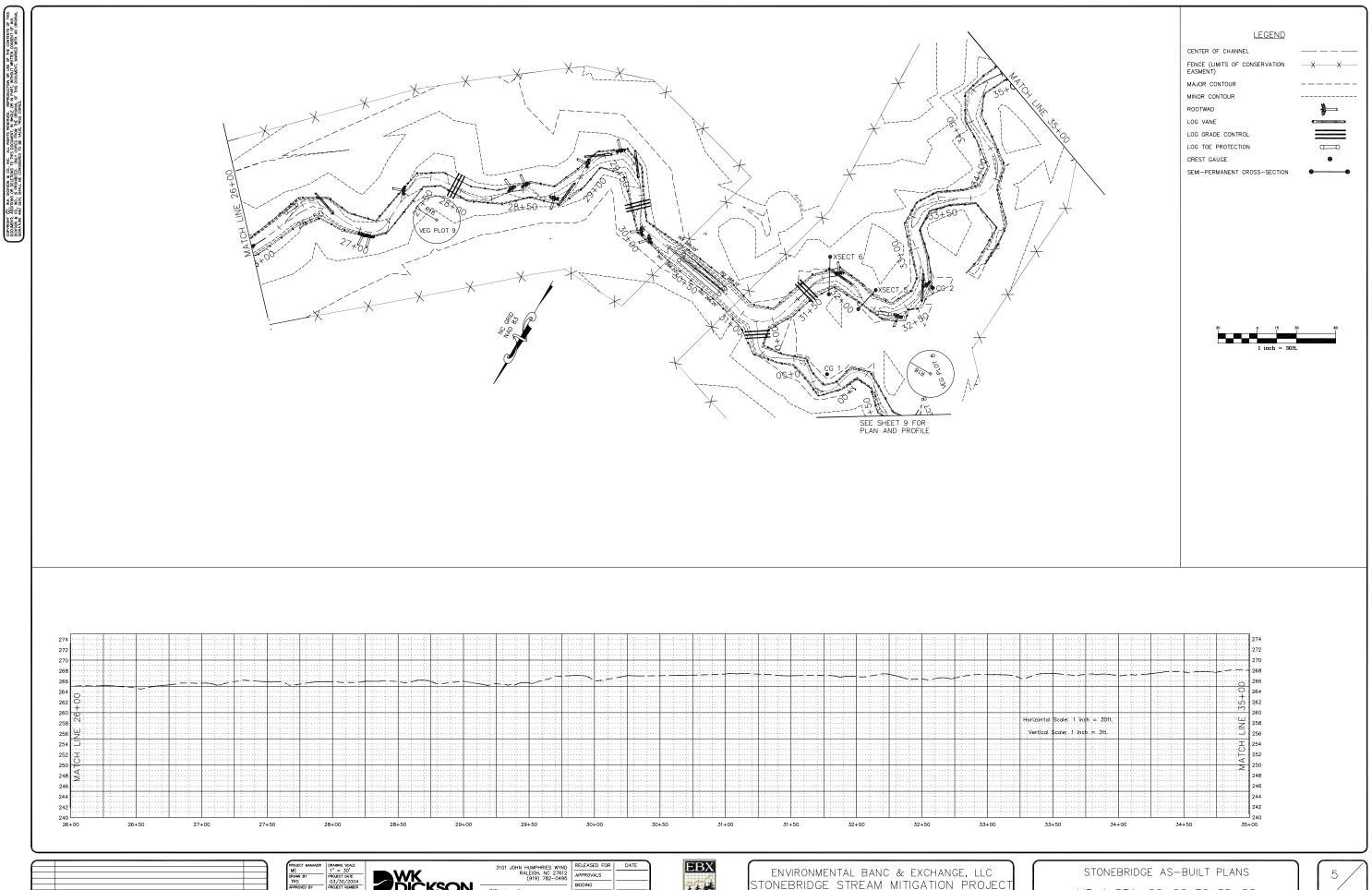
ENVIRONMENTAL BANC & EXCHANGE, LLC STONEBRIDGE STREAM MITIGATION PROJEC CARTHAGE, NORTH CAROLINA

STONEBRIDGE AS-BUILT PLANS STREAM MITIGATION AS-BUILT SURVEY



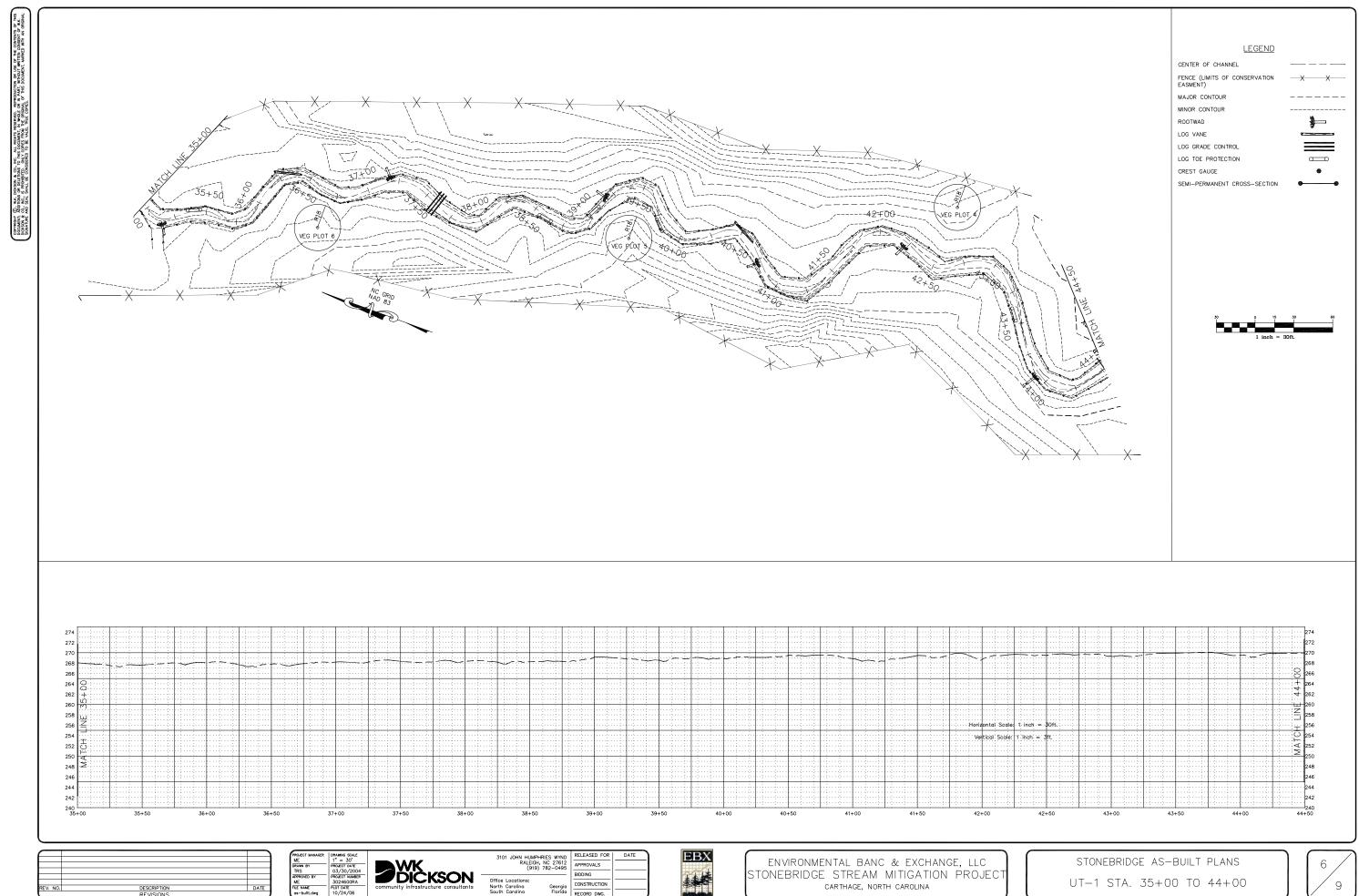


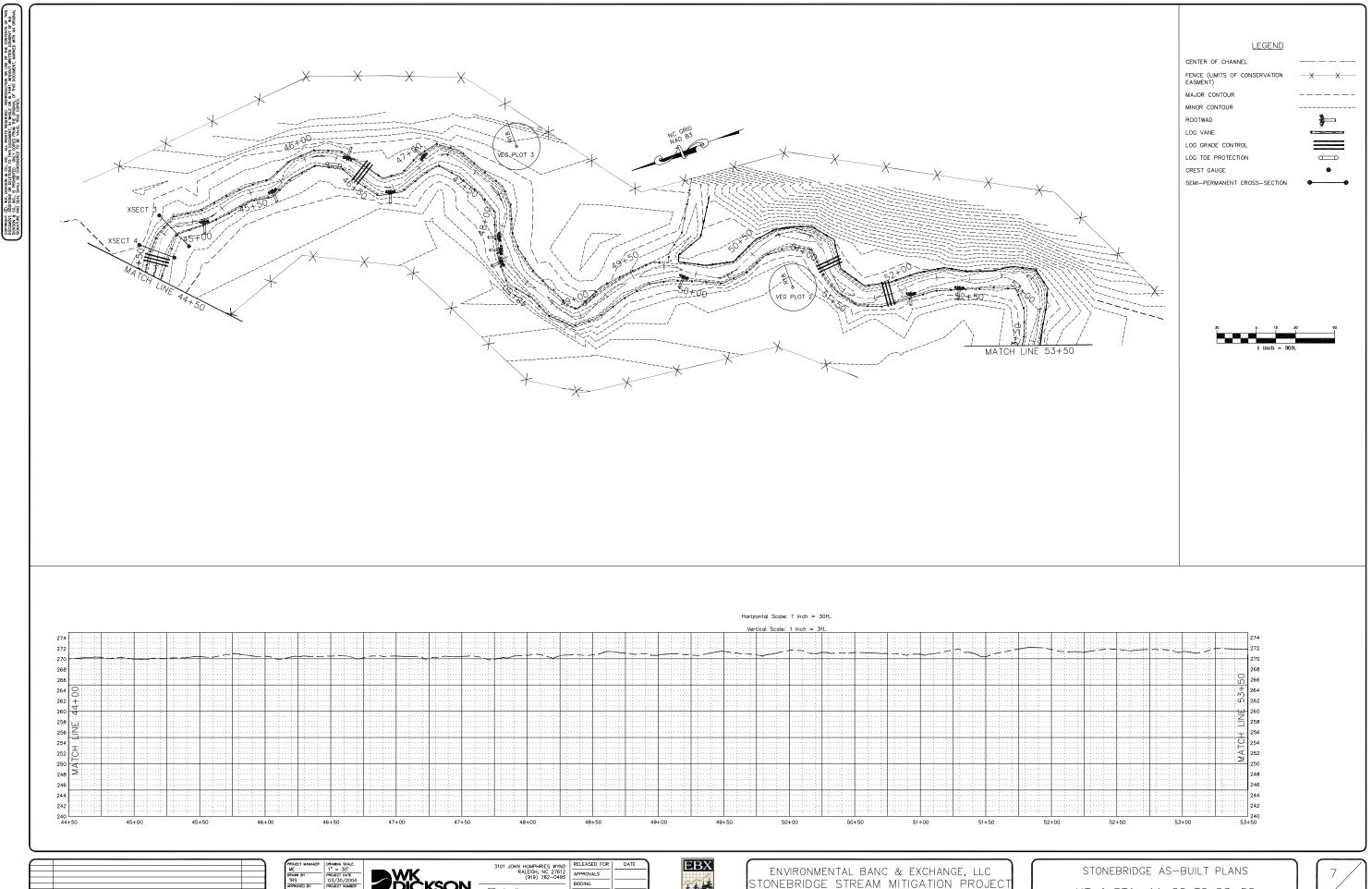




CARTHAGE, NORTH CAROLINA

UT-1 STA. 26+00 TO 35+00



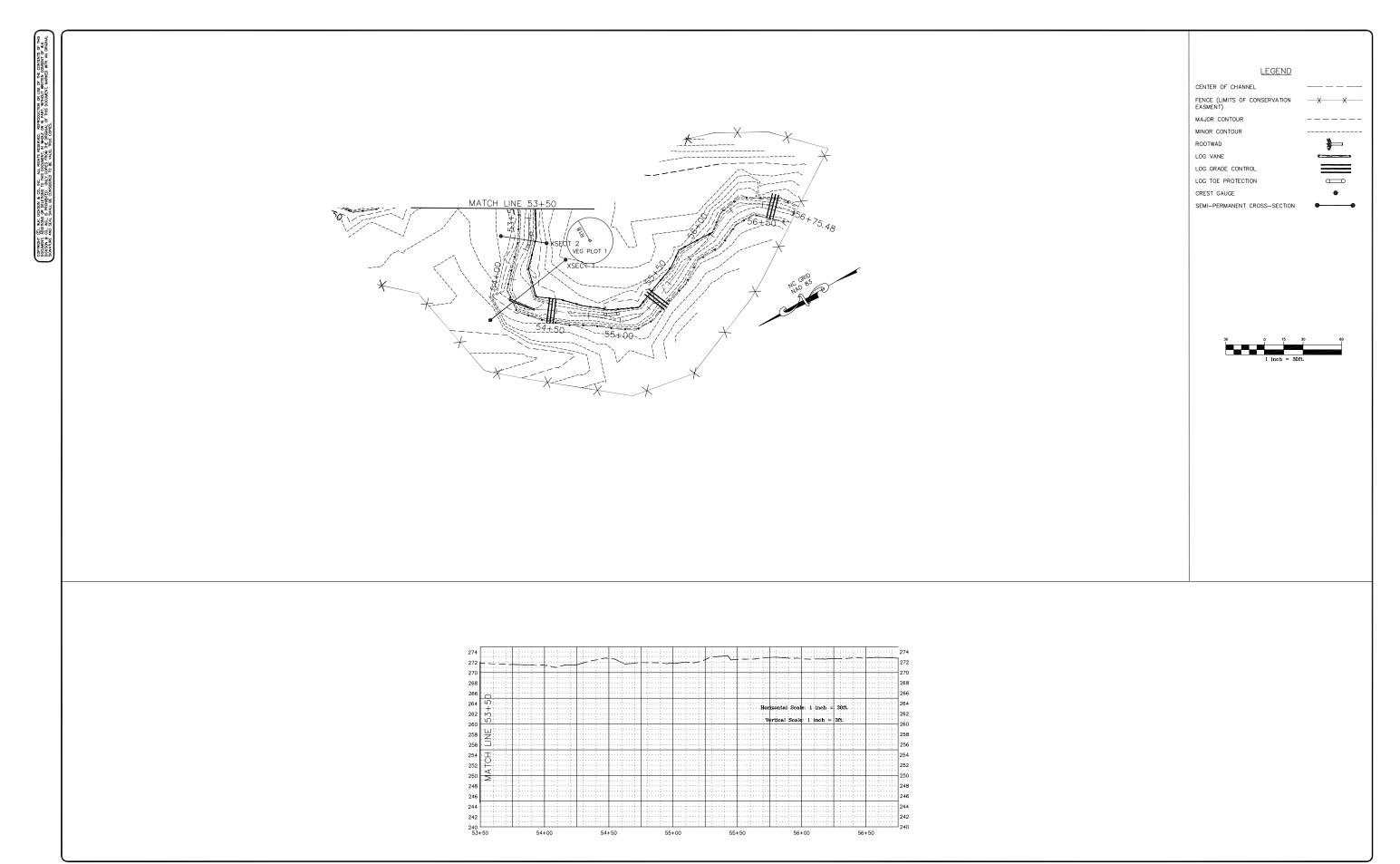


Georgia Florida RECORD DWG.



CARTHAGE, NORTH CAROLINA

UT-1 STA. 44+00 TO 53+50



		•
REV. NO.	DESCRIPTION	DATE
	DEMICIONIC	

ME DRAWN BY TRS APPROVED BY ME FILE NAME as-built.dwg	1" = 30' PROJECT DATE 03/30/2004 PROJECT NUMBER . PLOT DATE 10/24/06	DICKSOI community infrastructure consulto
---	--	---

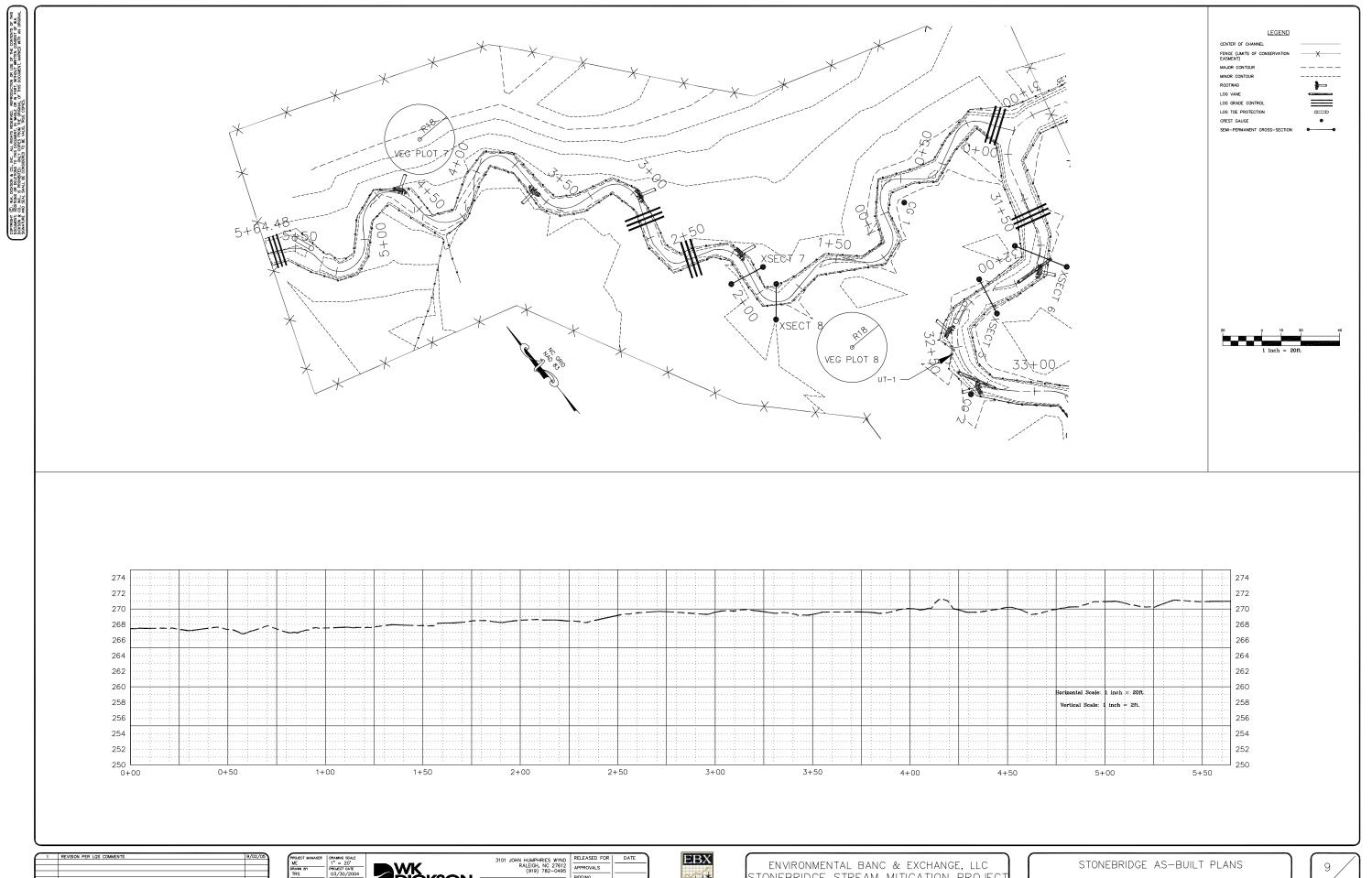






ENVIRONMENTAL BANC & EXCHANGE, LLC STONEBRIDGE STREAM MITIGATION PROJECT CARTHAGE, NORTH CAROLINA

STONEBRIDGE AS-BUILT PLANS UT-1 STA. 53+50 TO 56+75



	REVISION PER LQS COMMENTS	9/02/05
		_
REV. NO.	DESCRIPTION	DATE
	REVISIONS	

ME DRAWN BY TRS APPROVED BY ME FILE NAME as-built.dwg	1" = 20' PROJECT DATE 03/30/2004 PROJECT NUMBER 3024600RA PLOT DATE 10/24/06	Community infrastructure consultan
---	--	------------------------------------







STONEBRIDGE STREAM MITIGATION PROJECT CARTHAGE, NORTH CAROLINA

STONEBRIDGE AS-BUILT PLANS UT-2 STA. 0+00 TO 5+64