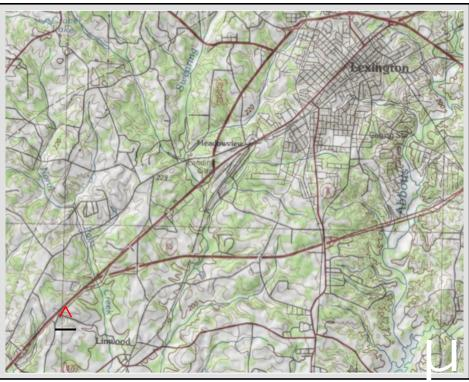
# SUMMIT SEEP NONRIPARIAN WETLAND RESTORATION PROJECT PLAN SHEETS

## DAVIDSON COUNTY, NORTH CAROLINA



Vicinity Map

#### **PROJECT DISCRIPTION:**

THE SUMMIT SEEP NONRIPARIAN WETLAND RESTORATION SITE ENCOMPASSES 6.4 ACRES INCLUDING 3.914 ACRES OF WETLAND RESTORATION AND 0.186 ACRES OF WETLAND ENHANCEMENT WITHIN FORMER FARM PASTURE LAND. THE SITE HAS BEEN CLEARED OF NATIVE FOREST VEGETATION, DITCHED, AND DRAINED TO REMOVE GROUNDWATER HYDROLOGY FROM AN EXISTING SPRING AND HILLSIDE SEEPS. THE SITE IS LOCATED UPSLOPE FROM AN UNNAMED TRIBUTARY TO NORTH POTTS CREEK, WHICH HAS BEEN ASSIGNED A BEST USAGE CLASSIFICATION OF C AND IS FULLY SUPPORTING ITS INTENDED USES. THE SITE IS LOCATED WITHIN TARGETED LOCAL WATERSHED 03040103020010.

CONSTRUCTION ACTIVITIES AT THE SITE WILL RE-ELEVATE THE GROUNDWATER TABLE TO HISTORIC CONDITION THAT EXISTED PRIOR TO DITCHING OF THE SITE. CONSTRUCTION METHODS WERE BASED PRIMARILY UPON CARBON COPY METHOD FOR WETLAND RESTORATION, MIMICKING REFERENCE (RELATIVELY UNDISTURBED) WETLANDS IN THE REGION. THE PROJECT IS DESIGNED TO MAXIMIZE GROUNDWATER RECHARGE AND WATER QUALITY BENEFITS IN THE YADKIN RIVER BASIN.



Site Map

PROJECT LOCATION:

THE SITE IS LOCATED WITH 14-DIGIT CATALOGING UNIT 03040103020010 APPROXIMATELY 5 MILES SOUTHWEST OF LEXINGTON, IN WESTERN DAVIDSON COUNTY.


### TYPE OF WORK: WETLAND RESTORATION & ENHANCEMENT

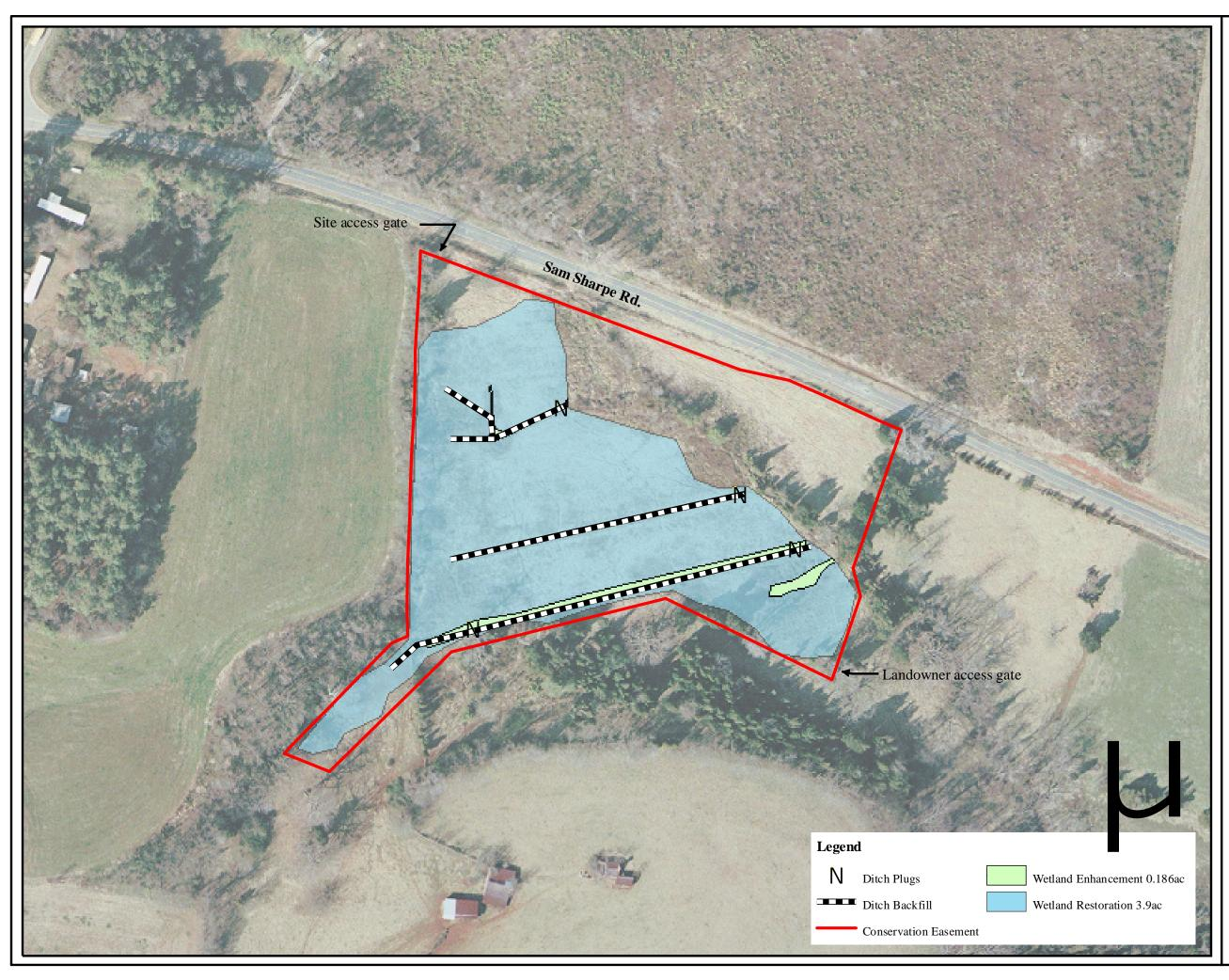
- DITCH CLEARING
- DITCH FILLING
- SITE GRADING
- SITE PLANTING

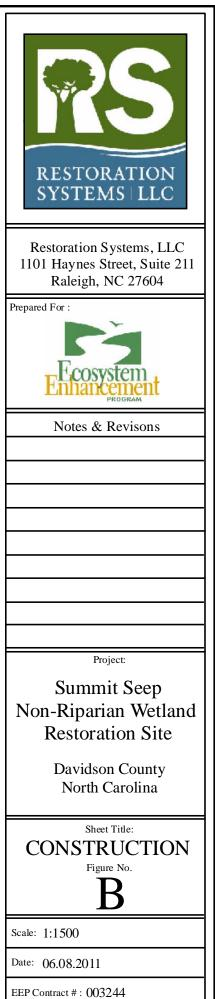
INDEX OF SHEETS A: TITLE PAGE B: CONSTRUCTION C: PLANTING D: MONITORING FIRM NAME & POC WORTH CREECH - 919.334.9101 RESTORATION SYSTEMS, LCC 1101 HAYNES STREET, SUITE 211 RALEIGH, NC 27604

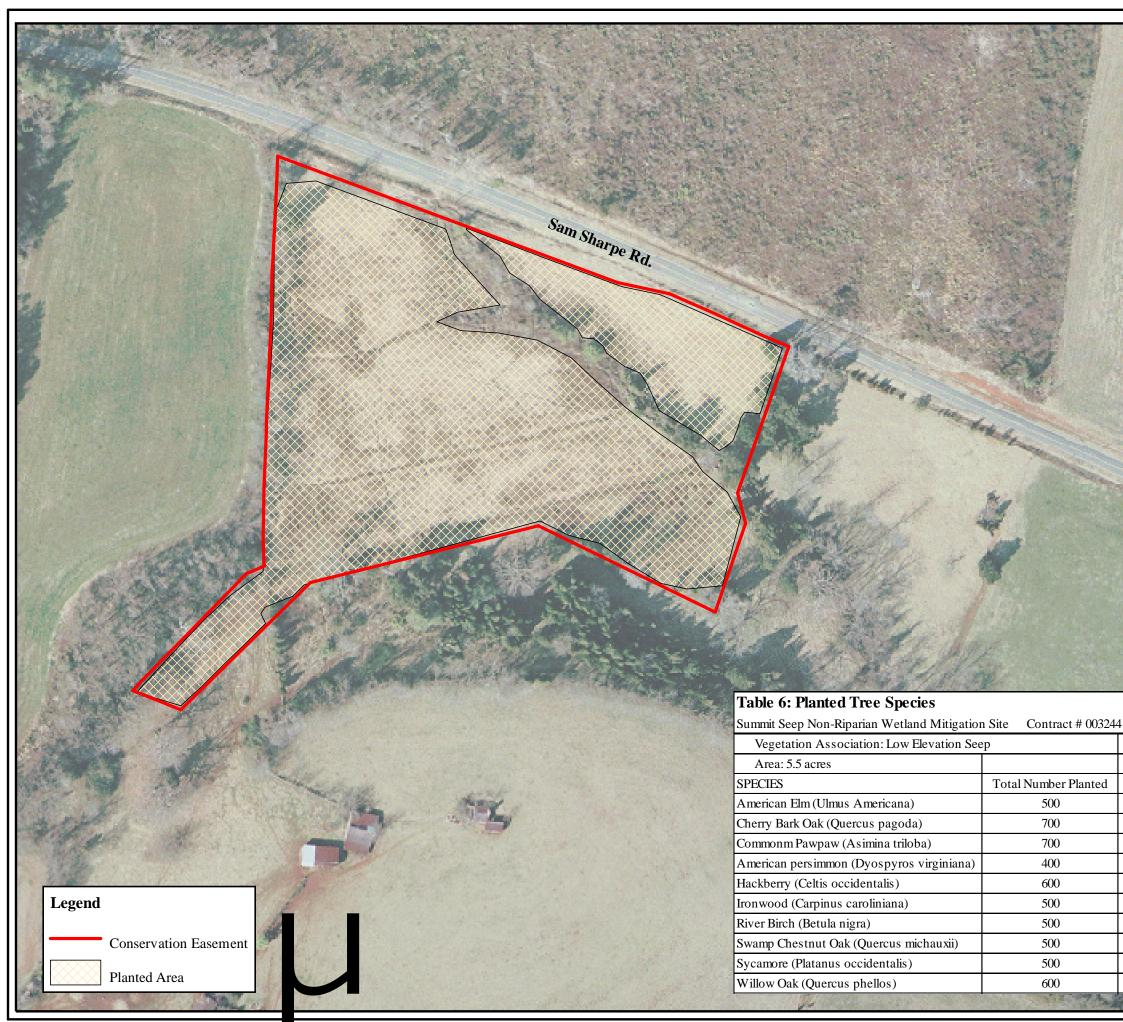


### LATITUDE: 35.761264 LONGITUDE: -80.334264 (NAD 83/WGS 84)

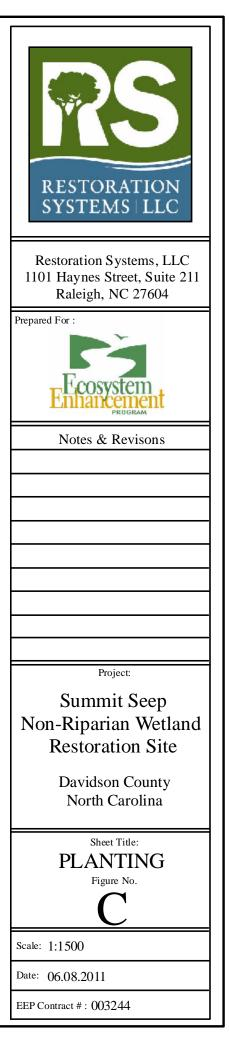


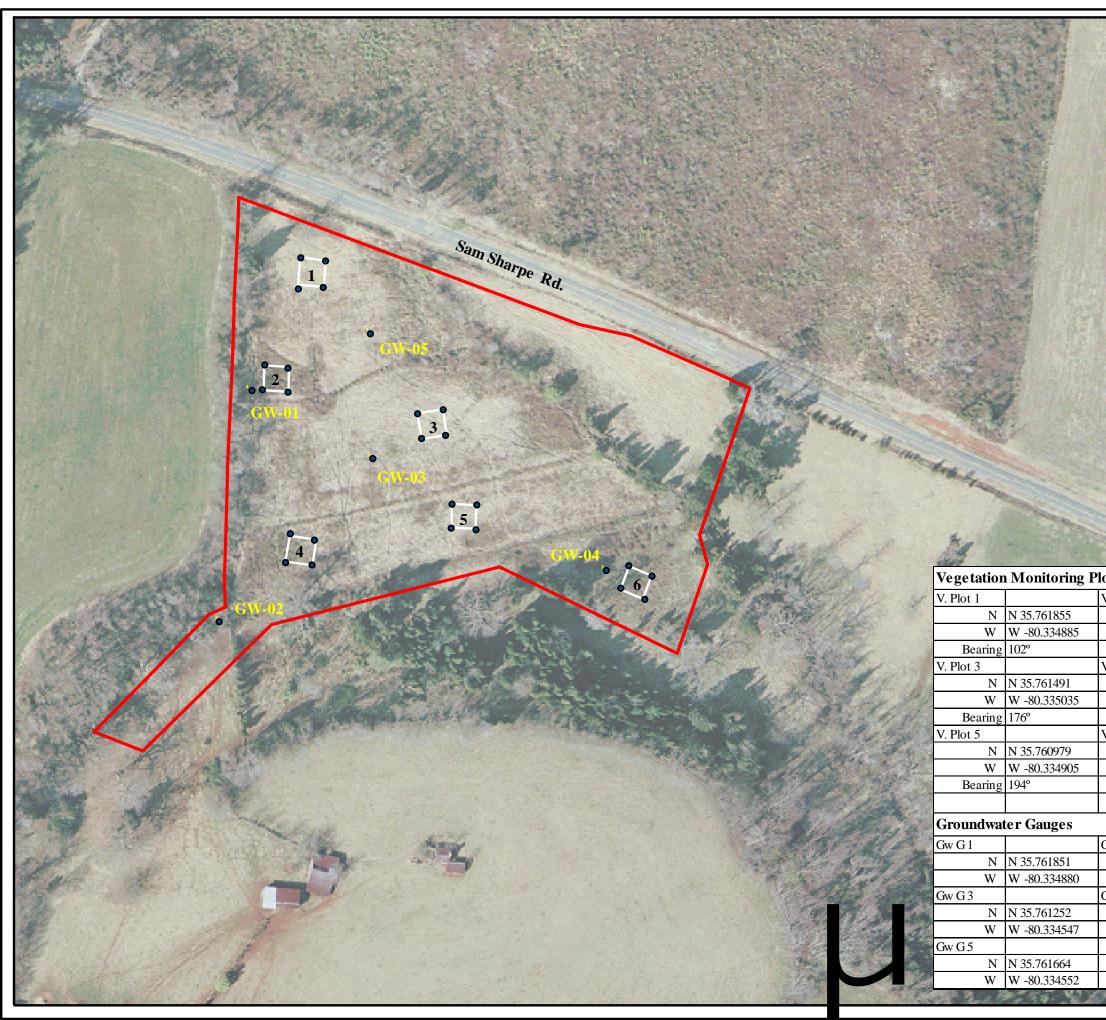




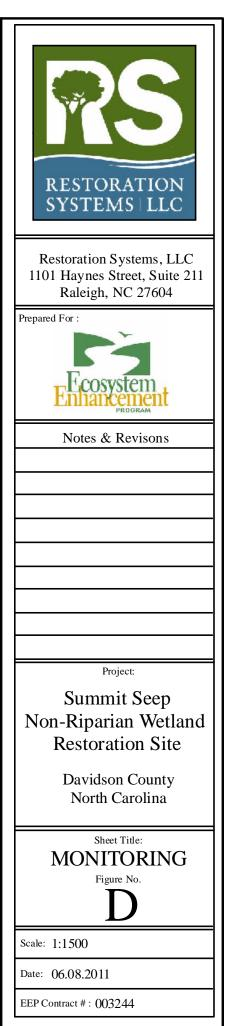








		1
S. T. LAND		
		1
		25
		1
	<b>新国建筑</b> 建筑的代	1
		19
		1
		100
		12
		1
		34
		1
		1
		1
		1
		-
1		10
1947 5 60	And the second second	
the second second second second		
1	S. C. C.	
	A CONTRACT	
		a state of the
		and the second
		and the second se
ots		III and a second
		IIII and
V. Plot 2	N 35 761491	THE AND A
V. Plot 2 N	N 35.761491	THE ALL
V. Plot 2 N W	W -80.335035	and a second second
V. Plot 2 N		and a million
V. Plot 2 N W Bearing	W -80.335035	and the state of the second
V. Plot 2 N W Bearing V. Plot 4	W -80.335035 98°	and the state of the second
V. Plot 2 N W Bearing V. Plot 4 N	W -80.335035 98° N 35.761092	and the A MIT of the
V. Plot 2 N W Bearing V. Plot 4	W -80.335035 98°	and the second
7. Plot 2 N W Bearing 7. Plot 4 N W	W -80.335035 98° N 35.761092 W -80.334198	and a state of the second s
V. Plot 2 N W Bearing V. Plot 4 N W Bearing	W -80.335035 98° N 35.761092	and the second of the second s
7. Plot 2 N W Bearing 7. Plot 4 N W Bearing 7. Plot 6	W -80.335035 98° N 35.761092 W -80.334198 186°	a second s
V. Plot 2 N W Bearing V. Plot 4 N W Bearing	W -80.335035 98° N 35.761092 W -80.334198	and the second se
7. Plot 2 N W Bearing 7. Plot 4 N W Bearing 7. Plot 6 N	W -80.335035 98° N 35.761092 W -80.334198 186° N 35.760801	and the second se
7. Plot 2 N W Bearing 7. Plot 4 N W Bearing 7. Plot 6 N W	W -80.335035 98° N 35.761092 W -80.334198 186° N 35.760801 W -80.333452'	
7. Plot 2 N W Bearing 7. Plot 4 N W Bearing 7. Plot 6 N	W -80.335035 98° N 35.761092 W -80.334198 186° N 35.760801	and the second
7. Plot 2 N W Bearing 7. Plot 4 N W Bearing 7. Plot 6 N W	W -80.335035 98° N 35.761092 W -80.334198 186° N 35.760801 W -80.333452'	and the second
7. Plot 2 N W Bearing 7. Plot 4 N W Bearing 7. Plot 6 N W	W -80.335035 98° N 35.761092 W -80.334198 186° N 35.760801 W -80.333452'	
7. Plot 2 N W Bearing 7. Plot 4 N W Bearing 7. Plot 6 N W	W -80.335035 98° N 35.761092 W -80.334198 186° N 35.760801 W -80.333452'	
7. Plot 2 N W Bearing 7. Plot 4 N W Bearing 7. Plot 6 N W Bearing	W -80.335035 98° N 35.761092 W -80.334198 186° N 35.760801 W -80.333452'	
7. Plot 2 N W Bearing 7. Plot 4 N W Bearing 7. Plot 6 N W Bearing	W -80.335035 98° N 35.761092 W -80.334198 186° N 35.760801 W -80.333452' 116°	
7. Plot 2 N W Bearing 7. Plot 4 N W Bearing 7. Plot 6 N W Bearing	W -80.335035 98° N 35.761092 W -80.334198 186° N 35.760801 W -80.333452' 116° N 35.760659	
7. Plot 2 N W Bearing 7. Plot 4 N W Bearing 7. Plot 6 N W Bearing	W -80.335035 98° N 35.761092 W -80.334198 186° N 35.760801 W -80.333452' 116°	
7. Plot 2 N W Bearing 7. Plot 4 N W Bearing 7. Plot 6 N W Bearing Gw G 2 N W	W -80.335035 98° N 35.761092 W -80.334198 186° N 35.760801 W -80.333452' 116° N 35.760659	
7. Plot 2 N W Bearing 7. Plot 4 N W Bearing 7. Plot 6 N W Bearing	W -80.335035 98° N 35.761092 W -80.334198 186° N 35.760801 W -80.333452' 116° N 35.760659 W -80.335212	
7. Plot 2 N W Bearing 7. Plot 4 N W Bearing 7. Plot 6 N W Bearing Gw G 2 N W Gw G 4 N	W -80.335035 98° N 35.761092 W -80.334198 186° N 35.760801 W -80.333452' 116° N 35.760659 W -80.335212 N 35.760862	
7. Plot 2 N W Bearing 7. Plot 4 N W Bearing 7. Plot 6 N W Bearing	W -80.335035 98° N 35.761092 W -80.334198 186° N 35.760801 W -80.333452' 116° N 35.760659 W -80.335212	
7. Plot 2 N W Bearing 7. Plot 4 N W Bearing 7. Plot 6 N W Bearing Gw G 2 N W Gw G 4 N	W -80.335035 98° N 35.761092 W -80.334198 186° N 35.760801 W -80.333452' 116° N 35.760659 W -80.335212 N 35.760862	
7. Plot 2 N W Bearing 7. Plot 4 N W Bearing 7. Plot 6 N W Bearing Gw G 2 N W Gw G 4 N	W -80.335035 98° N 35.761092 W -80.334198 186° N 35.760801 W -80.333452' 116° N 35.760659 W -80.335212 N 35.760862	
7. Plot 2 N W Bearing 7. Plot 4 N W Bearing 7. Plot 6 N W Bearing Gw G 2 N W Gw G 4 N	W -80.335035 98° N 35.761092 W -80.334198 186° N 35.760801 W -80.333452' 116° N 35.760659 W -80.335212 N 35.760862	
7. Plot 2 N W Bearing 7. Plot 4 N W Bearing 7. Plot 6 N W Bearing 6. Source of the second secon	W -80.335035 98° N 35.761092 W -80.334198 186° N 35.760801 W -80.333452' 116° N 35.760659 W -80.335212 N 35.760862	
7. Plot 2 N W Bearing 7. Plot 4 N W Bearing 7. Plot 6 N W Bearing Gw G 2 N W Gw G 4 N	W -80.335035 98° N 35.761092 W -80.334198 186° N 35.760801 W -80.333452' 116° N 35.760659 W -80.335212 N 35.760862	



**Construction Photos** Summit Seep Non-Riparian Wetland Mitigation Site

Contract # 003244 Photos Taken: 4.13.2011 - 4.15.2011













**Construction Photos** Summit Seep Non-Riparian Wetland Mitigation Site

Contract # 003244 Photos Taken: 4.13.2011 - 4.15.2011











