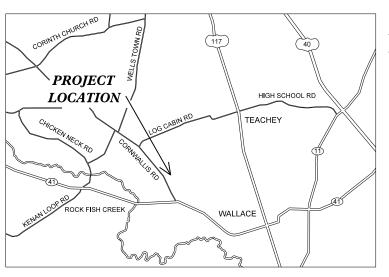
3



VICINITY MAP NOT TO SCALE

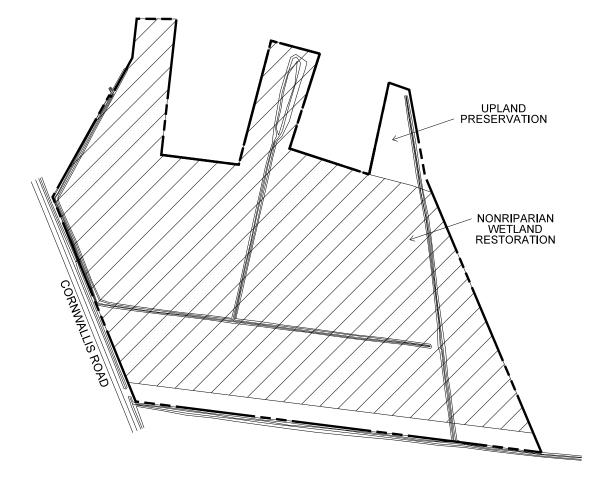
DIRECTIONS FROM RALEIGH:
PROCEED EAST ON I-40 FOR APPROXIMATELY 70 MILES. TAKE EXIT 369,
US-117 S. TAKE A LEFT ONTO US-117 S. TRAVEL APPROXIMATELY 15 MILES
AND THEN TAKE A RIGHT ONTO E MAIN ST IN WALLACE, NC. TRAVEL 2 MILES
AND TURN RIGHT ONTO CORNWALLIS RD. THE SITE WILL BE ON THE RIGHT
APPROXIMATELY 0.4 MILES AHEAD.

STATE OF NORTH CAROLINA ECOSYSTEM ENHANCEMENT PROGRAM

TWIN BAYS WETLAND RESTORATION SITE

DUPLIN COUNTY, NORTH CAROLINA CAPE FEAR RIVER BASIN

ROCK FISH CREEK WATERSHED 03030007090040







AS-BUILT PLAN

INDEX OF SHEETS

- AS-BUILT: TITLE SHEET
- 2 AS-BUILT: SITE PLAN 3 AS-BUILT: PLANTING PLAN

GRAPHIC SCALES

-50 -25 0 50 100 SITE PLAN & PLANTING PLAN

PROJECT DATA

NONRIPARIAN WETLAND RESTORATION = 10.6 ACRES

UPLAND PRESERVATION = 0.4 ACRE

KCI Associates of North Carolina, P.A. SUITE 220 LANDMARK CENTER II, 4601 SIX FORKS RD., RALEIGH, NC 27609 ENGINEERS • PLANNERS • ECOLOGISTS


Prepared in the Office of:

GARY M. MRYNCZA, P.E.

PROJECT ENGINEER

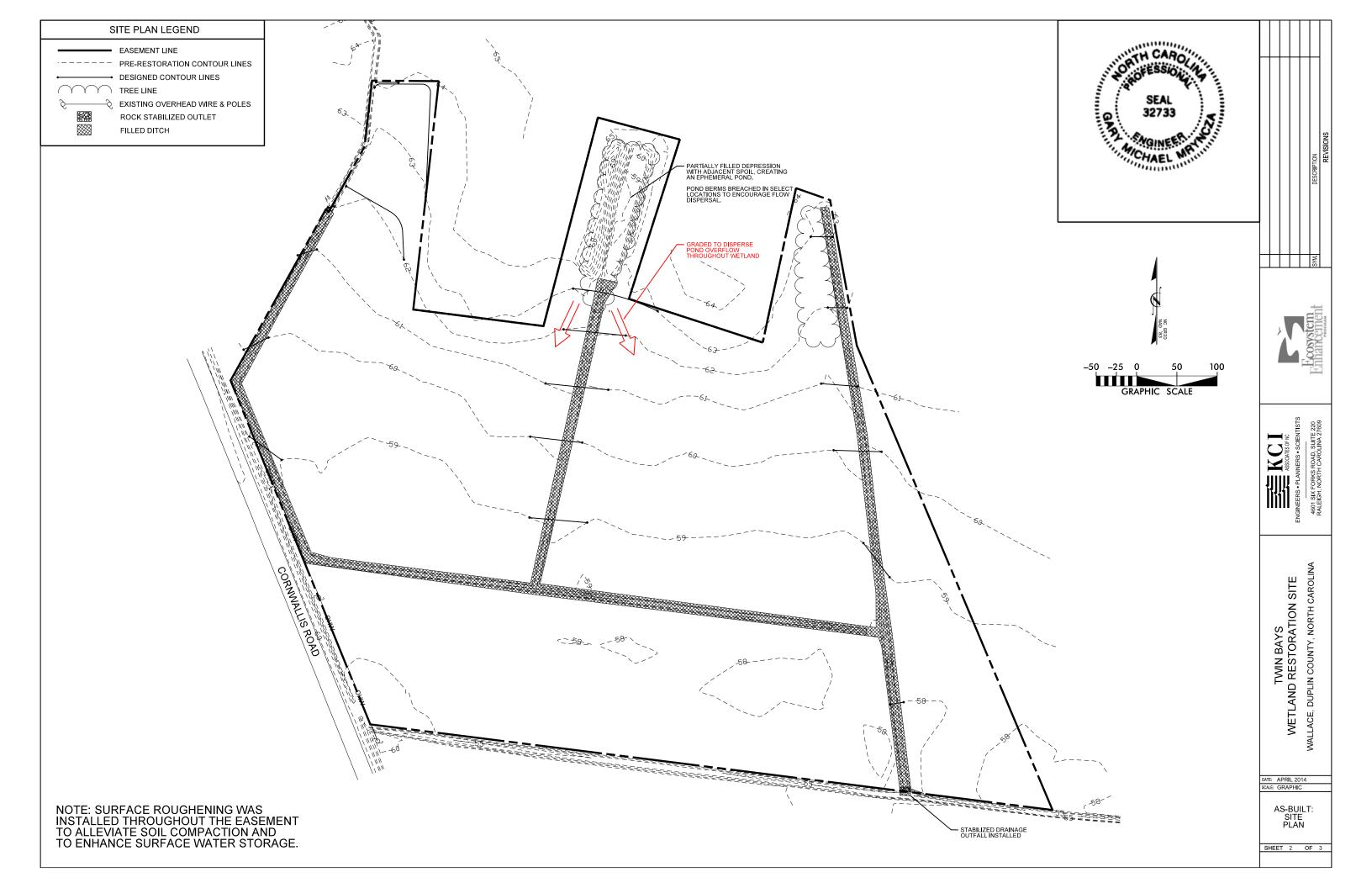
JOE PFEIFFER

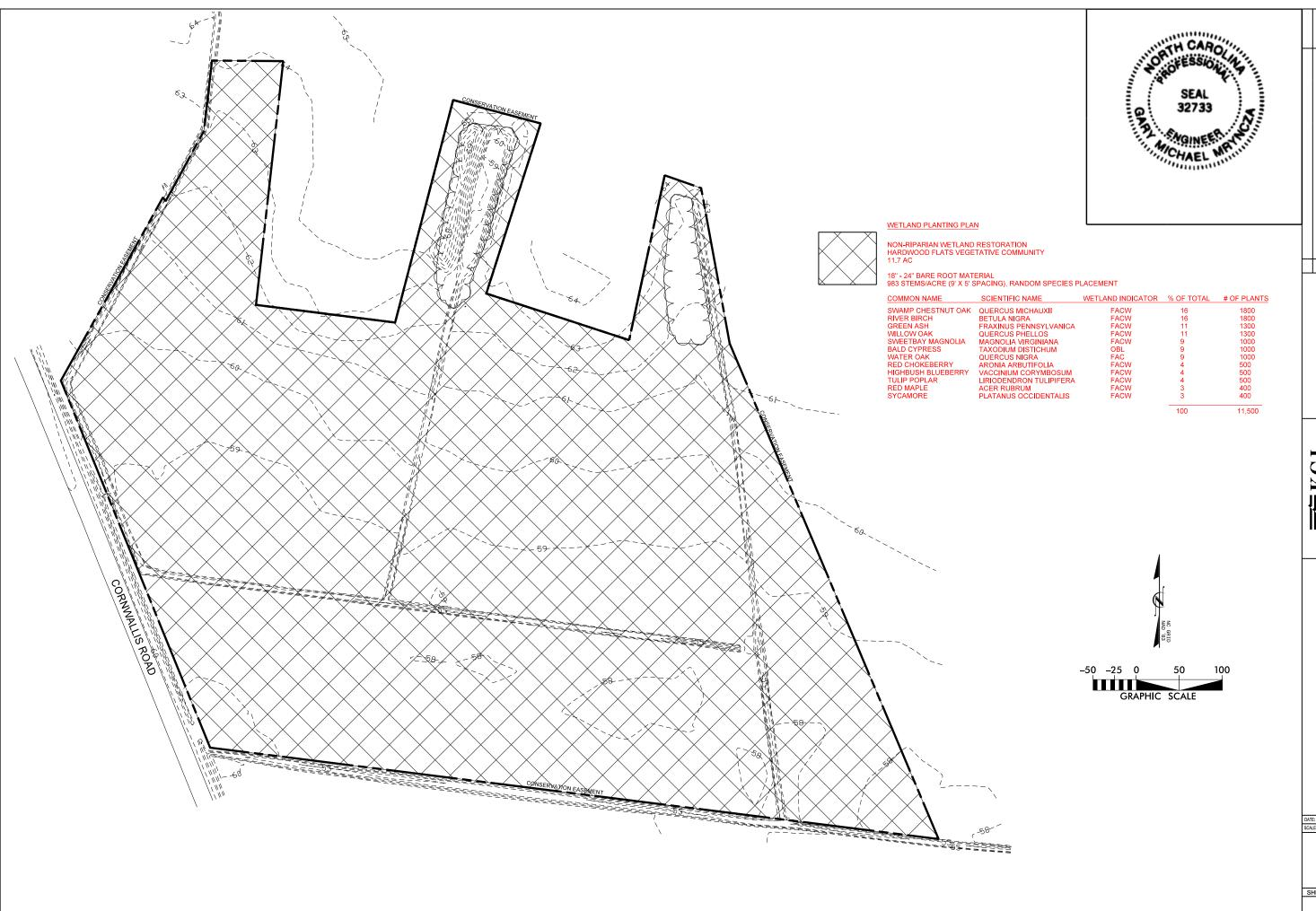
WETLAND DESIGN





CONTRACT ADMINISTRATOR







ASSOCIATES OF NC
NGINEERS - PLANNERS - SCIENTISTS
4601 SIX FORKS ROAD, SUITE 220
RALEIGH, NORTH CAROLINA 27609

TWIN BAYS
WETLAND RESTORATION SITE
WALLACE, DUPLIN COUNTY, NORTH CAROLINA

DATE: APRIL 2014 SCALE: GRAPHIC

> AS-BUILT: PLANTING PLAN

SHEET 3 OF 3