WELLS CREEK #2 -- NCEEP Project #92688 2013 Monitoring Report: MY-3 Alamance County NC – CAPE FEAR 03030002

Conducted for the NC Department of Environment and Natural Resources, North Carolina Ecosytem Enhancement Program (NC-EEP)



Final Report Submitted November 18, 2013 to:



North Carolina Department of Environment and Natural Resources Ecosystem Enhancement Program 1652 Mail Service Center Raleigh, NC 27699-1652

Robert J Goldstein & Associates, Inc.

--- RJG&A Environmental Consultants

WELLS CREEK #2 -- NCEEP Project #92688

2013 MONITORING REPORT – YEAR 3

CONDUCTED FOR THE NC DEPARTMENT OF ENVIRONMENT AND NATURAL RESOURCES, ECOSYTEM ENHANCEMENT PROGRAM

Table of Contents

1.0	Executive Summary	1
1.1.	Project Description	1
	Goals & Objectives	
1.3.	Vegetation Condition	1
1.4.	Stream Channel Condition	2
1.5.	Easement Integrity	2
1.6.	Summary Data	3
	Methodology	
	Stream Methodology	
2.2.	Vegetation Methodology	4
3.0	References	4

APPENDICES

Appendix A. Figure 1 Table 1A-B Table 2 Table 3 Table 4	Project Vicinity Map and Background Tables Project Vicinity Map and Directions Project Restoration Components Project Activity and Reporting History Project Contacts Table Project Attribute Table
Appendix B. Figure 2.1-2.2 Table 5 Figures 3.1-3.8 Figure 4.	Visual Assessment Data Current Conditions Plan View Vegetation Condition Assessment Table Permanent Photopoints Vegetation Monitoring Plot Photos
Appendix C. Table 6. Table 7. e-Tables	Vegetation Plot Data Vegetation Plot Mitigation Success Summary Table Stem Count Total and Planted by Plot and Species Raw CVS vegetation data sheets

1.0 Executive Summary

1.1. Project Description

Wells Creek #2 (NC Ecosystem Enhancement Program # 92688) is a stream mitigation project located near Snow Camp in southwestern Alamance County, North Carolina (Figure 1.0). Wells Creek is a tributary to Cane Creek which flows east into the Haw River in Cape Fear River Basin 14-digit HUC #03030002-050050. NCEEP identified this HUC as a Targeted Local Watershed in the 2009 Cape Fear River Basin Restoration Priority report.

Wells Creek #2 consists of two separate parcels: 1) The Northern (Enhancement) Reach is located along Wells Creek upstream and downstream of Carl Noah Road and along tributary UT3. The Southern (Preservation) Reach is located along Wells Creek tributaries UT1 and UT2 downstream of Longest Acres Road, 4000 feet southwest of the Enhancement Reach. The stream segments immediately downstream of each project reach along Wells Creek and UT1 were previously restored (NCEEP project #414, Wells Creek). Tributary UT1 flows into Wells Creek approximately 2,000 feet downstream of the Preservation Reach, just north of Beale Road.

Fencing was installed along both the Enhancement Reach and Preservation Reach to exclude hogs and cattle, and both reaches received herbicide treatments between August 2010 and May 2011 to control invasive exotic plants. The Enhancement Reach also received tree and shrub plantings in non-forested (former pasture) areas along Wells Creek south of Carl Noah Rd, and understory shrubs were planted beneath the forest canopy along UT3 where livestock had destroyed the understory. Planting was done between November 2010 and April 2011. This project does not include any direct stream channel improvement work.

1.2. Goals & Objectives

The goals of the Wells Creek #2 project are to improve water quality and restore riparian habitat. To achieve these goals, the project has the following objectives:

- Reduce direct nutrient loading and fecal coliform inputs into the streams by fencing out cattle and hogs and providing an alternative livestock water system;
- Reduce excess sedimentation into the streams by eliminating livestock impacts from hoof shear to forest floor and stream banks;
- Reestablish and enhance native forested buffers by planting native plants, removing invasive exotic vegetation, and preventing future negative impacts within the buffer;
- Increase surface runoff infiltration and non-point pollutant removal through the buffer;
- Preserve existing natural, well-established riparian plant communities.

1.3. Vegetation Condition

CVS Plots: Two vegetation monitoring plots (20m x 5m) were established in April 2011 and resampled in September 2011, September 2012 and October 2013. The two plots contained 15

Page

and 12 live planted woody stems in 2013, with an average density of 546 planted stems per acre, a decrease of 7% from 2012. Both plots exceed the MY3 planted stem density success criterion of 320 stems per acre for stream enhancement. Native volunteer woody seedlings are abundant in both plots, and average density of planted plus native volunteer stems was 1760 stems per acre in 2013.

Enhancement Areas Beyond CVS Plots: Based on visual assessment of the former pasture areas along Wells Creek outside of the CVS plots, planted woody stem survival and native volunteer recruitment appears to be good throughout the easement area, despite dense growth of tall grasses and herbaceous weeds, including both native and exotic species. Visual assessment of the understory enhancement area along UT3 revealed good to fair survival and slow growth of the planted shrubs. Some of the shrubs reported as having stunted leaves in 2012 have died, but the survivors (mainly buckeye, pawpaw, and spicebush) now appear to be growing normally, with normal-sized leaves. Some also appeared to have deer browsing damage. Invasive *Microstegium* grass is abundant along UT3 especially near the head and near the confluence with Wells Creek (photo-points 8 to 11 and 14). Numerous green ash and sweetgum volunteer seedlings are also becoming prominent in this area.

Invasive Species: The Enhancement Reach and Preservation Reach were treated in 2010-2011 for invasive species, including multiflora rose (*Rosa multiflora*), tree of heaven (*Ailanthus altissima*), Chinese privet (*Ligustrum sinense*), and Japanese honeysuckle (*Lonicera japonica*). Most appear to have been killed or substantially reduced, but some resprouting patches noted in 2012 and spring 2013 are growing and may need further treatment. Most are under forest canopy and pose minimal threat to established trees, but some patches of rose and privet at the southern end of the Preservation Reach (adjacent to the Wells Cr #1 restoration project) and along the powerline right-of-way north of Carl Noah Rd (Enhancement Reach) are overgrowing small trees. The more prominent patches are mapped in the CCPV figures.

1.4. Stream Channel Condition

Based on the permanent photopoints and overall visual assessment in 2013, there are no new areas of channel instability in the project area. The lower portion of UT3 near its confluence with Wells Creek (near photopoint 8) remains incised with steep and sparsely wooded banks, similar to its pre-project condition. The livestock exclusion fence is close to the north (left) bank of UT3, which limits the potential for woody vegetation recovery along this bank segment.

1.5. Easement Integrity

Wells Creek Main Stem: At the two cattle crossings on the Wells Creek Enhancement Reach, south of Carl Noah Rd, the fencing wire is disengaged from the fence posts in some areas, as noted in the 2012 and spring 2013 reports. Cattle were present in the adjacent pasture, but were excluded from the conservation easement by a temporary portable electric fence. No livestock encroachment or damage inside the conservation area along the main stem of Wells Creek was evident. The segment north of Carl Noah Rd has no fencing and no adjacent pasture.

Page

Wells Creek UT3: The September 2011 monitoring report noted livestock encroachment (hog wallows and paths) in areas along tributary UT3 (Enhancement Reach) that hogs had used prior to fencing, and which were still accessible to small hogs that could get under the fence. The hogs were subsequently removed from the adjacent pastures, which are now used for cattle only. During the spring 2013 assessment we noted cattle hoof prints and dung (apparently a few months old) just inside the fence south of UT3, but no detectable cattle damage to trees or shrubs within the easement. No break in the fence or obvious point of entry was found. Three dead calves had been left inside the fence to decay, near the lower end of UT3 about 50 feet from the stream bank. In October 2013 there was no further evidence of livestock encroachment, no new carcasses placed in the easement, and the easement fence remains intact.

Wells Creek UT1 & UT2 (Preservation Reach): Livestock exclusion fencing along the northeast and southeast boundaries of the Preservation Reach appears to be intact in October 2013, and no livestock encroachment or damage inside the conservation area was evident. A gap under the fence is present where it crosses UT-2, but the existing fence appears adequate to exclude cattle. The fence segment previously broken by a fallen tree (noted in the spring 2013 assessment) has been repaired. There is no fence along the roadside (Longest Acres Rd) or along the southwest easement boundary, which is bordered by forest.

1.6. Summary Data

Summary information, data and statistics related to performance of various project and monitoring elements can be found in the tables and figures in the report appendices. Narrative background and supporting information formerly found in these reports can be found in the mitigation and restoration plan documents available on EEP's website. All raw data supporting the tables and figures in the appendices is available from EEP upon request.

2.0 Methodology

Monitoring methodologies follow the current EEP-provided templates and guidelines (Lee *et al* 2008) including Level 2 Protocol sampling in the CVS vegetation plots. Photographs were taken digitally. A Trimble Geo XT handheld mapping-grade unit was used to collect vegetation corner, photopoint, and problem area locations. Problem areas identified in the 2012 and spring 2013 assessments were re-evaluated.

2.1. Stream Methodology

As outlined in the 2010 Existing Conditions Report, the Preservation Reach (southern reach) consists of two unnamed tributaries to Wells Creek. UT1 is a perennial stream with a rocky substrate. Channel width ranges from eight to 12 feet; overall channel morphology is stable. UT2 is a five-foot wide intermittent stream that is slightly incised. At the Enhancement Reach (northern reach), Wells Creek is an eight to 15 foot-wide perennial stream with a rocky substrate and some areas of channel instability. UT3 is an intermittent stream with eroding banks due to livestock damage. Photos in the Existing Conditions Report and Figures 3.0-3.7 in this report depict typical channel morphology.

This project does not include direct stream channel improvement work or stream geomorphology data collection. Success of stream enhancement level II reaches will rely on using fixed photopoints to evaluate stream stability and the absence of further channel degradation. Photos taken during data collection for the Existing Conditions Report will serve as baseline photos. Based on available data, no new areas of channel instability were identified during the spring or fall 2013 site visits.

2.2. Vegetation Methodology

Two representative vegetation survey plots were selected and installed along Wells Creek in April 2011. Each plots measures five meters by 20 meters and is 100 square meters in area. Pursuant to the guidelines, the four corners of each plot are marked with metal pipe.

Level 1 (planted woody stems) and Level 2 (volunteer woody stems) data collection was performed in all plots, pursuant to the most recent CVS/EEP protocol (Lee *et al* 2008). Within each plot, each planted woody stem location (x and y) was recorded, and height and live stem diameter were recorded for each stem location. All planted stems were marked with pink flagging. Vegetation was identified using Radford (1968) and Weakley (2011). Photos were taken of each vegetation plot from the 0,0 corner.

3.0 References

Lee, Michael T., Peet, Robert K., Roberts, Steven D., Wentworth, Thomas R. (2008). *CVS-EEP Protocol for Recording Vegetation Version 4.2*. Retrieved September 2011, from: http://www.nceep.net/business/monitoring/veg/datasheets.htm.

Radford, A.E., H.E. Ahles, and C.R. Bell (1968). *Manual of the Vascular Flora of the Carolinas*. University of North Carolina Press. Chapel Hill, NC.

Weakley, Alan (2011). Flora of the Carolinas, Virginia, Georgia, and Surrounding Areas. Downloaded in December 2011 from: http://www.herbarium.unc.edu/flora.htm.

Appendix A. Project Vicinity Map and Background Tables

Figure 1.	Project Vicinity Map and Directions
Table 1A-B	Project Restoration Components
Table 2.	Project Activity and Reporting History
T 11 0	D 1 . G

Table 3. Project Contacts Table Table 4. Project Attributes Table

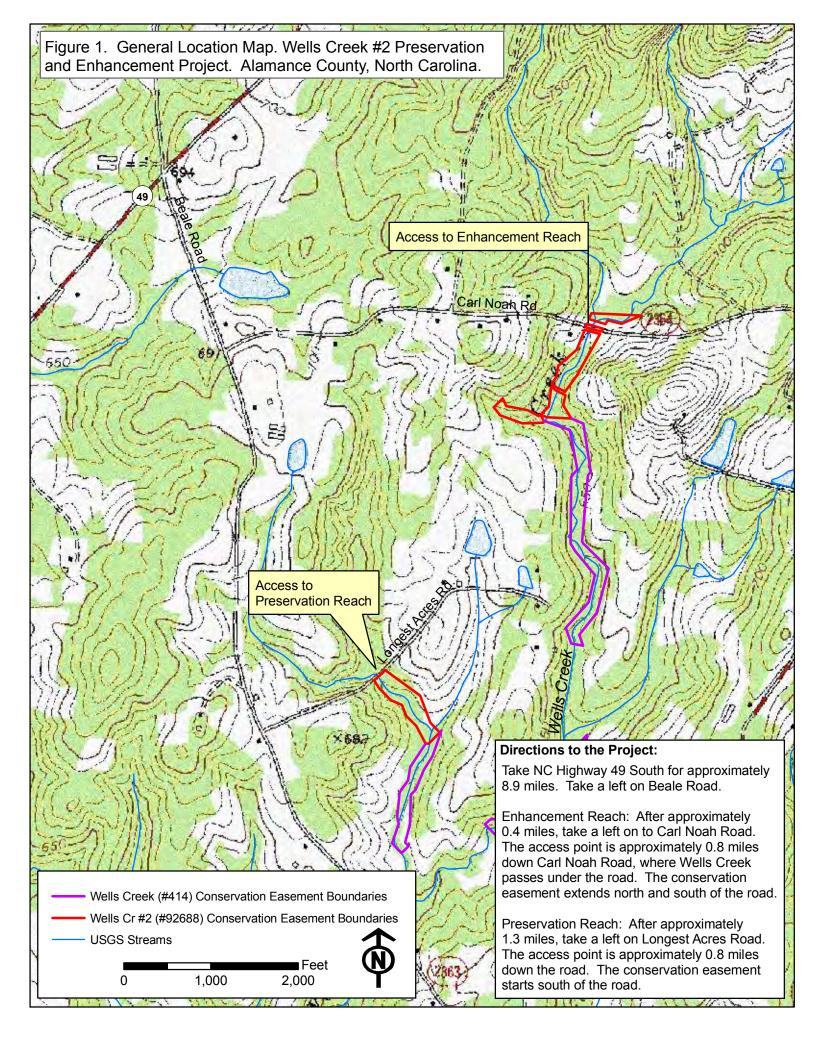


Table 1A. Project Components Wells Creek #2 (EEP #92688)

Project Component or Reach ID	Existing Length (ft)	Restoration Level	Approach	Mitigation Length (ft)	Stationing ⁺	Mitigation Ratio	Stream Mitigation Units	BMP Elements ¹	Comment
Wells Creek - Preservation	438	Р	n/a	438	00+00 to 04+38	5:1	87	Cattle fencing & watering	Invasive vegetation treatment, riparian buffer plantings
Wells Creek - Enhancement	1321	E2	n/a	1253*	04+98 to 18+19	2.5:1	501	& watering	Invasive vegetation treatment, riparian buffer plantings
UT 3 - Enhancement	644	E2	n/a	644	00+00 to 06+44	2.5:1	258	& watering	Invasive vegetation treatment, riparian buffer plantings
UT1 - Preservation	1130	Р	n/a	1130	00+00 to 11+30	5:1	226	Cattle fencing	Invasive vegetation treatment
UT2 - Preservation	48	Р	n/a	48	00+00 to 00+48	5:1	10	Came Jencino	Invasive vegetation treatment

¹ = BR = Bioretention Cell; SF = Sand Filter; SW = Stormwater Wetland; WDP = Wet Detention Pond; DDP = Dry Detention Pond;

FS = Filter Strip; Grassed Swale = S; LS = Level Spreader; NI = Natural Infiltration Area, O = Other

CF = Cattle Fencing; WS = Watering System; CH = Livestock Housing

⁺ Stationing is estimated based on stream length measurements in ArcGIS. Measured upstream to downstream for each reach.

^{*} Wells Creek enhancement reach mitigation length does not include two cattle crossings or road crossing at Carl Noah Road.

Table 1B. Component Summations

Wells Creek #2 (EEP #92688)

						Γ	
Destaration	Ctroons	Dina		Mitigation	Otatianin n [†]	Dffor	
Restoration	Stream	Ripar		Length (ft)	Stationing [†]	Buffer	
Level	(lf)	Wetland	d (Ac)	(Ac)	(Ac)	(Ac)	BMP
			Non-				
		Riverine	Riverine				
Restoration							
Enhancement							
Enhancement I							
Enhancement II	1897						
Creation							
Preservation	1616						
HQ Preservation							
	3513						
MU Totals	1082						

Non-
Applicable

Table 2. Project Activity and Reporting History Wells Creek #2 (#92688) - Monitoring Year 3 (2013)

Elapsed Time Since Grading Complete: n/a

Elapsed Time Since Planting Complete: 35 months

Number of Reporting Years¹: 3

Activity or Deliverable	Data Collection Complete	Completion or Delivery
Conservation Easement Option Signed	n/a	May 12, 2008
Conservation Easement Survey Plat Recorded	n/a	October 8, 2008
Permanent Conservation Easement Executed & Recorded	n/a	December 31, 2008
Cattle Exclusion Fencing & Livestock Watering System	n/a	December 2009
Existing Conditions Report	January 2010	March 2010
Final Design – Construction Plans	January 2010	April 2010
Containerized plant installations*	n/a	November 2010
Invasive Exotic Vegetation Treatments	January 2010	December 2010
Baseline Monitoring/As-built Baseline Report (Year 0 - baseline)	May 2011	June 2011
Monitoring Year 1 Report	September 2011	September 2011
Monitoring Year 2 Report	September 2012	March 2013
Monitoring Year 3 Report	October 2013	November 2013

^{*} Saururus cernuus and Lobelia cardinalis planted within UT3 wetland seep in May 2011.

Table 3. Project Contacts

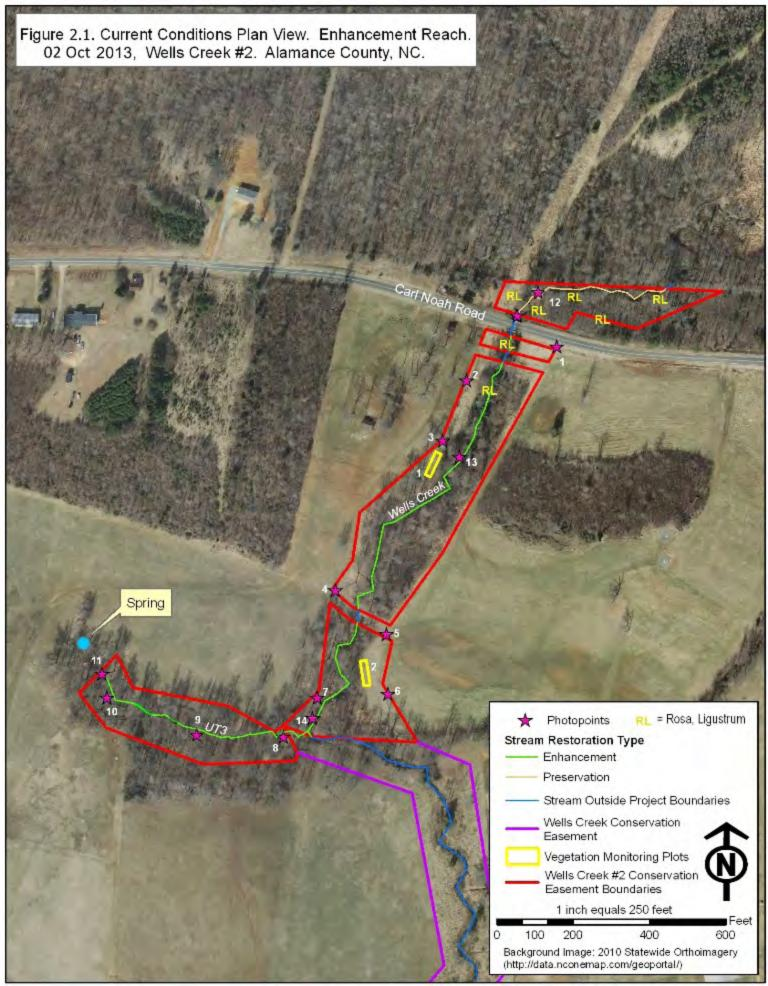
Wells Creek #2 (#92688) - Monitoring Year 3 (2013)

Designer	Robert J. Goldstein & Associates		
	1221 Corporation Parkway, suite 100		
	Raleigh, NC 27610		
Design POC	- Gerald Pottern, Sean Doig, (919) 872-1174		
5 - DMD D - :	AL OLIVOR		
Farm BMPs Design	Alamance County SWCD		
	Burlington NC		
POC	- Phil Ross, (336) 228-1753		
Planting / Invasives Contractor	Habitat Assessment and Restoration Program		
	301 McCullough Drive, 4 th Floor		
	Charlotte, NC 28262		
POC	- Karri Blackmon, (704) 841-2841		
Nursery Stock Suppliers	Cure Nursery, 919-542-6186		
	Parks Seed, 800-845-3369		
	Coastal Plain Conservation Nursery, 252-482-5707		
	Habitat And Restoration Plants (HARP), 704-841-2841		
Monitoring Firm	Robert J. Goldstein & Associates		
	1221 Corporation Parkway, suite 100		
	Raleigh, NC 27610		
Monitoring POC	- Gerald Pottern, (919) 872-1174		

	4. Project Attributes Freek #2 EEP#92688							
Wells C	Freek #2 EEP#92688							
Project County	Alamance							
Physiographic Region	Piedmont							
Ecoregion Carolina Slate Belt								
Project River Basin	Cape Fear							
USGS HUC for Project (14 digit)	3030002-050050							
NCDWQ Sub-basin for Project	Cape Fear 03-06-04							
Within extent of EEP Watershed Plan?								
WRC Hab Class (Warm, Cool, Cold)	Warm							
% of project easement fenced or demarcated	100%							
Beaver activity observed during design phase?	No							
oarer dearn, excerred daming deergripmace.	1							
Restoration (Component Attribute Table							
	Preservation	Enhancement						
Orainage area	377 acres	958 acres						
Stream order	1	1						
Restored length (feet)	n/a	n/a						
Perennial or Intermittent	Perennial	Intermittent/Perennial						
Watershed type (Rural, Urban, Developing etc.)	Rural	Rural						
Watershed LULC Distribution (e.g.)								
Residential	4	4						
Ag-Row Crop	2	0						
Ag-Livestock	57	21						
Forested	28	73						
Etc.	9	2						
Watershed impervious cover (%)	2	2						
NCDWQ AU/Index number	16-28-1	16-28-1						
NCDWQ classification	C-NSW	C-NSW						
303d listed?	No	No						
Jpstream of a 303d listed segment?	No	No						
Reasons for 303d listing or stressor	n'a	n/a						
	4.62							
Total acreage of easement		7.52						
Total vegetated acreage within the easement	4.62	6.07						
Total plantad acrosses as part of the restaration	0	2.99 (including areas with						
Total planted acreage as part of the restoration		existing overstory)						
Rosgen classification of pre-existing	n/a	n/a						
Rosgen classification of As-built	n/a	n/a						
/alley type	n/a	n/a						
Valley slope	n/a	n'a						
Valley side slope range (e.g. 2-3.%)	n/a	n/a						
/alley toe slope range (e.g. 2-3.%)	n/a	n/a						
Cowardin classification	n/a	n/a						
Frout waters designation	n/a	n/a						
Species of concern, endangered etc.? (Y/N)	N	N						
Dominant soil series and characteristics								
Series	Colfax	Colfax						
Depth	65	65						
Clay%	19	19						
Κ	0.17	0.17						
Ī	4	4						

Appendix B. Visual Assessment Data

Figure 2.12.2	Current Conditions Plan View
Table 5.	Vegetation Condition Assessment
Figure 3.1-3.8	Permanent Stream Photopoints
Figure 4.	Vegetation Monitoring Plot Photos



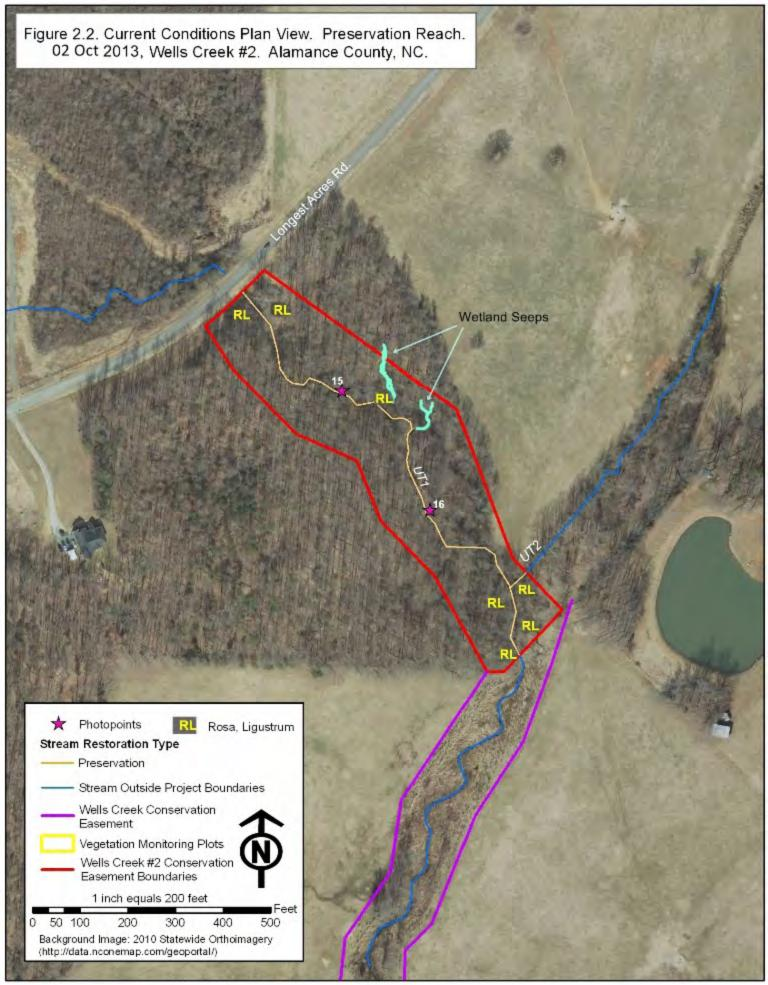


Table 5. Vegetation Assessment - Wells Creek #2 (#92688) - Monitoring Year 3 (2013)

Planted Acreage¹ 3.04

Vegetation Category	Definitions	Mapping Threshold	CCPV Depiction	Number of Polygons	Combined Acreage	% of Planted Acreage
1. Bare Areas	Very limited cover of both woody and herbaceous material.	0.1 acres	Pattern and Color	0	0.00	0.0%
2. Low Stem Density Areas	Woody stem densities clearly below target levels based on MY3, 4, or 5 stem count criteria.	0.1 acres	Pattern and Color	0	0.00	0.0%
			Total	0	0.00	0.0%
3. Areas of Poor Growth Rates or Vigor	Areas with woody stems of a size class that are obviously small given the monitoring year.	0.25 acres	Pattern and Color	0	0.00	0.0%
Cumulative Total				0	0.00	0.0%

Easement Acreage² 12.14

Vegetation Category	Definitions	Mapping Threshold	CCPV Depiction	Number of Polygons	Combined Acreage	% of Easement Acreage
4. Invasive Areas of Concern ⁴	Areas or <u>points</u> (if too small to render as polygons at map scale). "RL" on ccpv	1000 SF	Pattern and Color	~30 clumps	0.02	0.2%
5. Easement Encroachment Areas ³	Areas or points (if too small to render as polygons at map scale).	none	Pattern and Color	0	0.00	0.0%

^{1 =} Enter the planted acreage within the easement. This number is calculated as the easement acreage minus any existing mature tree stands that were not subject to supplemental planting of the understory, the channel acreage, crossings or any other elements not directly planted as part of the project effort.

^{2 =} The acreage within the easement boundaries.

^{3 =} Encroachment may occur within or outside of planted areas and will therefore be calculated against the overall easement ac reage. In the event a polygon is cataloged into items 1, 2 or 3 in the table and is the result of encroachment, the associated acreage should be tallied in the relevant item (i.e., item 1,2 or 3) as well as a parallel tally in item 5.

^{4 =} Invasives may occur in or out of planted areas, but still within the easement and will therefore be calculated against the overall easement acreage. Invasives of concern/interest are listed below. The list of high concern spcies are those with the potential to directly outcompete native, young, woody stems in the short-term (e.g. monitoring period or shortly thereafter) or affect the community structure for existing, more established tree/shrub stands over timeframes that are slightly longer (e.g. 1-2 decades). The low/moderate concern group are those species that generally do not have this capacity over the timeframes disc ussed and therefore are not expected to be mapped with regularity, but can be mapped, if in the judgement of the observer their coverage, density or distribution is suppressing the viability, density, or growth of planted woody stems. Decisions as to whether remediation will be needed are based on the integration of risk factors by EEP such as species present, their coverage, distribution relative to native biom ass, and the practicality of treatment. For example, even modest amounts of Kudzu or Japanese Knotweed early in the projects history will warrant control, but potentially large coverages of Microstegium in the herb layer will not likley trigger control because of the limited capacities to impact tree/shrub layers within the timeframes discussed and the potential impacts of treating extensive amounts of ground cover. Those species with the "watch list" desig nator in gray shade are of interest as well, but have yet to be observed across the state with any frequency. Those in *red italics* are of particular interest given their extreme risk/threat level for mapping as points where isolated specimens are found, particularly ealry in a projects monitoring history. However, areas of discreet, dense patches will of course be mapped as polygons. The symbology scheme below was one that was found to be helpful for symb olzing invasives polygons, particularly for situations where the condi

Figure 3.1. Permanent Photo Points - Wells Creek #2 - Monitoring Year 3 (2013) - Project #92688



PP #1 - Looking S from Carl Noah Rd, E of Wells Cr (09/16/09)



PP #2 - Looking S along easement, W of Wells Cr (09/16/09)



PP #1 – Looking S from Carl Noah Rd, E of Wells Cr (10/02/13)



PP #2 - Looking S along easement, W of Wells Cr (10/02/13)

Figure 3.2. Permanent Photo Points - Wells Creek #2 - Monitoring Year 3 (2013) - Project #92688



PP #3 - Looking SW along easement, W of Wells Cr (09/16/09)



PP #4 - Looking East from easement toward Wells Cr (09/16/09)



PP #3 - Looking SW along easement, W of Wells Cr (10/02/13)



PP #4 - Looking East from easement toward Wells Cr (10/02/13)

Figure 3.3. Permanent Photo Points - Wells Creek #2 - Monitoring Year 3 (2013) - Project #92688



PP #5 – Looking south along easement, E of Wells Cr (09/16/09)



PP #6 - Looking south from easement toward Wells Cr (09/16/09)



PP #5 – Looking south along easement, E of Wells Cr (10/02/13)



PP #6 - Looking south from easement toward Wells Cr (10/12/13)

Figure 3.4. Permanent Photo Points - Wells Creek #2 - Monitoring Year 3 (2013) - Project #92688





PP #7 - Looking South beside RBK Wells Cr (10/12/13)



PP #8 – Looking up UT3 from lower end (09/16/09)

PP #8 – Looking up UT3 from lower end (10/02/13)

Figure 3.5. Permanent Photo Points - Wells Creek #2 - Monitoring Year 3 (2013) - Project #92688



PP #9 - Looking downstream (east) along UT3 (09/16/09)



PP #10 – Looking across trampled banks, upper UT3 (09/16/09)



PP #9 - Looking downstream (east) along UT3 (10/02/13)



PP #10 - Looking across trampled banks, upper UT3 (10/02/13)

Figure 3.6. Permanent Photo Points - Wells Creek #2 - Monitoring Year 3 (2013) - Project #92688



PP #11 - Looking downstream from UT3 Head (09/16/09)



PP #12 – Wells Cr north of Carl Noah Rd, looking upstr (01/03/10)



PP #11 – Looking downstream from UT3 Head (10/02/13)



PP #12 - Wells Cr north of Carl Noah Rd, looking upstr (10/02/13)

Figure 3.7. Permanent Photo Points - Wells Creek #2 - Monitoring Year 3 (2013) - Project #92688





PP #14 - Confluence of Wells Creek and UT3 (09/16/09)



PP #13 - Wells Creek South of Carl Noah Road (10/02/13)



PP #14 - Confluence of Wells Creek and UT3 (10/02/13)

Figure 3.8. Permanent Photo Points - Wells Creek #2 - Monitoring Year 3 (2013) - Project #92688



PP #15 – UT#1 Preservation Reach (01/03/10)



PP #16 - UT1 Preservation Reach (01/03/10)




PP #15 - UT#1 Preservation Reach (10/02/13)



PP #16 - UT1 Preservation Reach (10/02/13)

Figure 4. Vegetation Plot Photos - Wells Creek #2 - Monitoring Year 3 (2013) - Project #92688



Appendix C. Vegetation Plot Data

Table 6.

CVS Vegetation Plot Mitigation Success Summary CVS Stem Counts, Total and Planted by Species, Plot and Year Raw CVS Vegetation Data Sheets Table 7.

e-Tables

Table 6. Vegetation Plot Mitigation Success Summary

Wells Creek #2 (#92688)

Year 3 (2013)

Vegetation Plot Summary Information

	Riparian Buffer	Stream/ Wetland					Unknown Growth
Plot #	Stems ¹	Stems ²	Live Stakes	Invasives	Volunteers ³	Total ⁴	Form
0001	n/a	15	0	0	25	40	0
0002	n/a	12	0	0	35	47	0

Wetland/Stream Vegetation Totals

(per acre)

Plot #	Stream/ Wetland Stems ²	Volunteers ³	Total⁴	Success Criteria Met?
0001	607	1012	1619	Yes
0002	486	1416	1902	Yes
Project Avg	546	1214	1760	Yes

Riparian Buffer Vegetation Totals

(per acre)

Plot #	Riparian Buffer Stems ¹	Success Criteria Met?
0001	n/a	
0002	n/a	
Project Avg	n/a	

Stem Class characteristics

¹Buffer

Stems Native planted hardwood trees. Does NOT include shrubs. No pines. No vines.

²Stream/ Wetland

Stems Native planted woody stems. Includes shrubs, does NOT include live stakes. No vines

³Volunteers Native woody stems. Not planted. No vines.

⁴Total Planted + volunteer native woody stems. Includes live stakes. Excl. exotics. Excl. vines.

Color for Density

Exceeds requirements by 10%

Exceeds requirements, but by less than 10%

Fails to meet requirements, by less than 10%

Fails to meet requirements by more than 10%

Table 7. CVS Stem Counts, Total and Planted Stems by Plot and Species EEP Project Code 92688. Project Name: Wells Creek #2

Current Plot Data (MY3 2013)								3)	Annual Means											
		Species	E926	588-SD	-0001	E926	88-SD	-0002	М	Y3 (20	13)	M	Y2 (201	L2)	M	MY1 (2011)			MY0 (2011)	
Scientific Name	Common Name	Туре	PnoLS	P-all	Т	PnoLS	P-all	Т	PnoLS	P-all	Т	PnoLS	P-all	Т	PnoLS	P-all	Т	PnoLS	P-all	Т
Acer rubrum	red maple	Tree																		1.00
Alnus serrulata	hazel alder	Shrub	3.00	3.00	3.00				3.00	3.00	3.00	3.00	3.00	3.00	3.00	3.00	3.00	3.00	3.00	3.00
Baccharis halimifolia	eastern baccharis	Shrub			1.00			1.00			2.00			2.00			1.00			1.00
Carpinus caroliniana	American hornbeam	Tree	1.00	1.00	1.00			5.00	1.00	1.00	6.00	1.00	1.00	6.00						7.00
Carya alba	mockernut hickory	Tree						5.00			5.00			5.00						
Carya cordiformis	bitternut hickory	Tree															5.00			6.00
Celtis laevigata	sugarberry	Tree													1.00	1.00	1.00	1.00	1.00	1.00
Diospyros virginiana	common persimmon	Tree				1.00	1.00	1.00	1.00	1.00	1.00	1.00	1.00	1.00				1.00	1.00	1.00
Fraxinus	ash	Tree															2.00			2.00
Fraxinus pennsylvanica	green ash	Tree			3.00	1.00	1.00	5.00	1.00	1.00	8.00	1.00	1.00	8.00	1.00	1.00	1.00	2.00	2.00	2.00
Juglans nigra	black walnut	Tree			2.00						2.00			2.00			3.00			1.00
Lindera benzoin	northern spicebush	Shrub	2.00	2.00	2.00	3.00	3.00	3.00	5.00	5.00	5.00	6.00	6.00	6.00	6.00	6.00	6.00	6.00	6.00	6.00
Liquidambar styraciflua	sweetgum	Tree						12.00			12.00			12.00			4.00			2.00
Liriodendron tulipifera	tuliptree	Tree			16.00	3.00	3.00	9.00	3.00	3.00	25.00	3.00	3.00	25.00	3.00	3.00	15.00	3.00	3.00	3.00
Nyssa sylvatica	blackgum	Tree	3.00	3.00	3.00				3.00	3.00	3.00	3.00	3.00	3.00	4.00	4.00	4.00	3.00	3.00	3.00
Platanus occidentalis	American sycamore	Tree	1.00	1.00	1.00				1.00	1.00	1.00	1.00	1.00	1.00	1.00	1.00	1.00	1.00	1.00	1.00
Prunus serotina	black cherry	Tree			1.00						1.00			1.00						1.00
Quercus michauxii	swamp chestnut oak	Tree	1.00	1.00	1.00	2.00	2.00	2.00	3.00	3.00	3.00	3.00	3.00	3.00	5.00	5.00	5.00	5.00	5.00	5.00
Quercus rubra	northern red oak	Tree	1.00	1.00	1.00				1.00	1.00	1.00	2.00	2.00	2.00	1.00	1.00	1.00	2.00	2.00	3.00
Quercus stellata	post oak	Tree				1.00	1.00	1.00	1.00	1.00	1.00	1.00	1.00	1.00	1.00	1.00	1.00			
Quercus velutina	black oak	Tree				1.00	1.00	1.00	1.00	1.00	1.00	1.00	1.00	1.00						
Rhus copallinum	flameleaf sumac	shrub						2.00			2.00			2.00			1.00			
Ulmus	elm	Tree															1.00			
Ulmus americana	American elm	Tree			2.00						2.00			2.00						
Viburnum dentatum	southern arrowwood	Shrub	3.00	3.00	3.00				3.00	3.00	3.00	3.00	3.00	3.00	3.00	3.00	3.00	3.00	3.00	3.00
	St	em count	15	15	40	12	12	47	27	27	87	29	29	89	29	29	58	30	30	52
	s	ize (ares)		1			1			2		2		2			2			
	size	(ACRES)		0.02			0.02			0.05			0.05			0.05			0.05	
	Spec	ies count	8	8	14	7	7	12	13	13	20	13	13	20	11	11	18	11	11	19
	Stems	per ACRE	607	607	1618.7	485.6	486	1902	546.3	546	1760	586.8	587	1801	586.8	587	1174	607.03	607	1052

Plot	E92688-SD-0001					Pa	ty:		Ro			t plante		
VMD	Year (1-5): 3 Date:	02/00	T/ 20	013 -	1	/	S Potte	rn		N			ate m/yy? ox if plot	una not
Taxon	omic Standard:	02 04		75						N				eason below
Taxon	omic Standard DATE:													
Latitud	de or UTM-N:	791407.026	5	Da	tum:	NAD83/W								
Longit	(dec.deg. or m) ude or UTM-E:	1867889.85	53	TU	M Zor	ne: 17								
_	inate Accuracy (m):	>	K-Axis	bearing	g (deg)	: 30								
	Plot Dimensions: X:	20	Y:	5	☐ Plo	t has reverse of	orientation for	or X an	d Y axis	Y is 90	degre	es to the	right of 2	X
					-	Sep 2012		_				EAR'S I		
ID	Species Name	Map char	Sourc	e* X 0.1m	Y 0.1m	Heigh 1cm*	t DBH		20 Height 1cm*	DBH 1 cm	Re-	Vigor*	Damage*	Notes
1	Viburnum dentatum	a	P	1.4	4.0	46.	0 [56			2		
2	Alnus serrulata	1	P	4.1	3.3	53.			50		+	2		
3	Quercus rubra	(k)	P	3.4	0.1	60.		-	47		H	1	UNK	lead dead
4	Nyssa sylvatica	(k) (m)	P	7.1	1.9	99.		-17	100			2	OINC	leua aeua
5	Nyssa sylvatica	n	P	7.9	0.2	80.	_		7 3			2	UNK	lead dead
6	Platanus occidentalis	(II)	Р	9.8	1.1	143.	0.4	4	205	0.7	Ħ	3	MICIC	Tead ata
7	Viburnum dentatum	©	Р	9.9	4.3	48.		1	57		Ħ	2		
8	Lindera benzoin	(b)	P	12.0	2.0	82.			100			3		
9	Alnus serrulata	©	P	12.8	4.3	96.			95		H	3		
10	Quercus michauxii	(1)	P	14.4	2.0	135.		-	91		V	2	UNK	lead dead
11	Lindera benzoin	<u>(1)</u>	Р	15.6	0.5	77.	0 [94		Ħ	3	91012	Ir a dead
12	Quercus rubra	<u> </u>	P	15.3	4.2	110.	DBH?					0	UNK	DEAD
13	Alnus serrulata	@	P	17.1	4.0	103.	DBH?		45		V	2	UNK	leader broke
14	Nyssa sylvatica	h	P	18.0	0.2	96.	0 [98			3		
15	Viburnum dentatum	(j)	Р	18.9	2.8	41.	0 🗸		40			2		
16	Carpinus caroliniana	(j)	P	18.7	4.8	78.			81	1		2		
# stems:	16 New Stems,		ed last	year, bu	it are c	bviously plan	ted. If more	space i		se blan	k PWS	(Plante	d Woody	Stems) Form:
Speci	es Name	Source*	X	Y		Height DB	Vicane*		Damag	e*		Notes		
Speci	es ivanie		(m)	(m)		1 cm* 1 c		G .						
		\dashv												
*Notes	by ID: 3-top broken off 19-top broken off 15-top broken of													

p. 1

Plot (continued): E9268				Sep 2	2012 Data Height DBH	Not	20	10	S YEAR'S	S DATA	
) Species		ap so 1ar		Y ddh (m) (mm)	Height DBH (cm) (cm)		ddh Height mm) (cm)		Re- Vigo Fout	or* Dama	ge* Notes
						T _D		4 00			
Natural Wood						<u>& s</u>	lanation of cu ubsampling**	:			
Height Cut-Off (All stems shorte									m □ 13		DDII
		SEED		- HEIGHT		SA	PLINGS —	DRH		TREES	— DBH
Species Name		Sub- Seed	10 cm- 50 cm	50 cm- 100 cm	100 cm- 137 cm	Sub- Sap1	0-1 cm	1-2.5	2.5-	5-	=10 (write DBH)
Frax penh	-	_	1:	٠							
Lino tulip	-	_	MM:	t.		-					
Cerers coinad											
Lind benz		_									
Junians nigra		_									
Ulmus amor			,								
										TEG	
**Required if cut-off >10cm or subs	sample ? I	100%.		•1 •2	3 4	6-6 5	• • 6	7 98	23	10	Form WS2, ver 9
.Sin	-					_		_			0
a Vib				Vib	(D)		©	© Qrub	Œ)	Carp
				Alp			Aln	Qrub	A	iln	
(1)	Aln										(1) Vib
			Nys			(b)		(d)			VIII
			m		at	(b) Lind	Q	Mic			
			٨	lys "	(0)						
0			(n				(f)	Lind	(h)	Nys
(K)											
(0,0) Qrab	X:5m			>	K:10m			X:15m			
(0,0) Qrub	X:5m			>	K:10m			X:I5m			
(0,0) Qrub	X:5m			>	K:10m			X:15m			
				>		(reek		X:15m			
Dense Microstyju	(m ₁			>	K:10m Wells	(reek	~	X:15m	,		
	(m ₁			·		(reek		X:15m			

1=unlikely to survive year, 0=dead, M=missing.

*SOURCE: Tr=Transplant, L=Live stake, B=Ball and burlap, P=Potted, Tu=Tubling, R=bare Root, M=Mechanically, U=Unknown

*VIGOR: 4=excellent, 3=good, 2=fair, 1=unlikely to survive year, 0=dead,

*DAMAGE: REMoval, CUT, MOWing, BEAVer, DEER, RODents, INSects, GAME, LIVESTock, Other/Unknown

ANIMal, Human TRAMpled, Site Too WET, Site Too DRY, FLOOD, DROUght, STORM, HURRicane, DISeased, VINE p. 2 Strangulation, UNKNown, specify other

Vegetation Monitoring Data (VMD) Datashed	Vegetation	Monitoring	Data (VMD)	Datasheet
---	------------	------------	------------	-----------

Please fill in any missing data and correct any errors.

Plo	t E92688-SD-0002					Par	ty:	Ro			t plante		,
VMI	Year (1-5): 3 Date:	02/00	7/2	013-	/	/	= Potte	m	^	_	_	ate m/yy?	
Taxo	nomic Standard:	02	-	15								ox if plot	was not eason below
Taxo	nomic Standard DATE:									TOTOS:		, , ,	
Latit	ude or UTM-N:	790858.058		Da		NAD83/W							
Lone	(dec.deg. or m) (itude or UTM-E:	1867733.18	1	UT	M Zor	ne: 17							- 1
	dinate Accuracy (m):	X	-Axis	s bearin	g (deg)	345							
	Plot Dimensions: X:	20	/ :	5	☐ Plo	t has reverse o	rientation for	r X and Y axis	Y is 90	degre	es to the	right of λ	ζ
					Ī	Sep 2012 l	Data Z	20	13 T	HIS Y	EAR'S I	DATA	
ID	Species Name	Map char	Sourc	e* X 0.1m	Y 0.1m	Height 1cm*	Data Notes 1 cm	Height 1cm*	DBI·l 1 cm	Re- sprout	Vigor*	Damage*	Notes
18	Quercus michauxii	a	P	0.2	1.5	187.0	0.8	260	1.3		3	1	
20	Quercus velutina	①	P	7.2	4.2	110.0	DBH? ✓	153	0.4		3		
21	Lindera benzoin	(k)	Р	7.2	2.4	23.0	V	30	-		Ť		
22	Quercus michauxii	(m)	P	9.5	1.4	102.0	DBH? ✓	56		Ħ	1	UNK	lead dead
23	Liriodendron tulipifera	<u>(i)</u>	P	2.5	1.1	65.0		112		П	3		
24	Lindera benzoin	©	P	11.9	1.5	46.0	✓	57			2		
25	Liriodendron tulipifera	(d)	P	13.4	1.9	102.0	DBH?	142	0.5		3		
26	Liriodendron tulipifera	(g)	P	17.0	1.0	143.0	0.5	255	1.6		3	-	
27	Quercus stellata	h	P	18.6	1.9	160.0	0.8	230	1.8	Ħ	3		galls
28	Lindera benzoin	e	P	16.7	2.3	64.0	V	44			1		lead dead
29	Fraxinus pennsylvanica	\bigcirc f	P	16.9	4.7	51.0	✓	56			T		lead dead
30	Lindera benzoin	b	P	10.8	4.5	50.0	✓	_			-		Missing
119	Diospyros virginiana	(j)	P	6.7	3.9	62.0		70			2		
# stem	s: 13 New Stems,	not included	l last	ycar, b	ut are o			space needed, u	se blant	PWS	(Plante	d Woody	Stems) Form:
Spec	ies Name	Source*	(m)	(m)	1	Height DBI	1/:00**	Damag	e*	_	Notes		
*Note	s by ID: 20-confirm species 121-yr0: confirm 22-top dead 24-yr0: confirm 28-yr0: confirm 29-leader died 130-leader died	yr2: resprout yr2: resprout	us are	outcom	peting p	lant yr2: leader	died						

p. 3

Plot (continued): E926	88.ST	7-000	12		Sep 2012	Data	z	201	<u>∌</u> THS	S YEAR'	S DATA	
D Species			ource X	Y dd	h Heig	hi DBH		dh Height im) (cm)	DBH 1	Re- Vig prout	or* Dama	ige* Notes
Natural Woo							A ST	anation of cu bsumpling**	.:		257	
Height Cut-Off (All stems shor	ter than t		ignored. If >1 DLINGS —					m 🗆 50er		cm □ 1	DBH	
Species Name	√	Sub- Seed	10 cm- 50 cm	50 cm	n- 10	() cm-	Sub- Supl	()-1 cm	1-2.5	2.5-	5-	=1() (write DBH)
Rus copel			er er									
Carya alba			it d	\$ p	v							
carpinus aerolia	4		ų ^c	<i>J</i> ^p								
Buce halin								c [‡]				
Flax Roy			d Le 62	J\$s								
Lig itry				10 et	62.						***************************************	
Livio tulip			1 8	o					÷			
**Required if cut-off \$10cm or sul	sample '	? 100%.		•	2 • 3	♦ • 4	•• •5	1 6	7 98	131 9	1 10	Form WS2, ver
Tap of stems on plot <u>E</u>	02688	⊵gn.	.0002			100 1		,0,	X-axis:	345°		# stems: 13
⊗ large Voluntærs	22000		0002	42	4	Treek		ম				map size: LARGE N
S)) of Carp	nezonia en	j	(i) (i) 20j.	516.	engeniste university percentain	Muq D	en e		C C	iy O	Frax	
amic Diri .			(R) Lind	G	(m) Įmič). }_	© ind	(d) Lirio	G Ba	eliv c Li		© 2461
(0,0)	iemenenenen 12:51)')		ysigesfees (vystoley) philosoph (vestoley)	X:10)1	i)	ance) nace projector	ista seriye di kerisiya di pansina ya carama isaa iyidaya in	X:1511	BOOKEN SOLUM NOOM	**************************************	nata antico-energi un curialismo casarinis E
					Part							

1 asture