Annual Report to the North Carolina General Assembly



Division of Waste Management Division of Environmental Assistance & Customer Service

April 15, 2023

N.C. Department of Environmental Quality

Division of Waste Management

Division of Environmental Assistance & Customer Service

https://deq.nc.gov/

Roy Cooper, Governor

Elizabeth Biser, Secretary

N.C. Department of Environmental Quality

Michael E. Scott, Director

Division of Waste Management

Jamie Ragan, Director

Division of Environmental Assistance & Customer Service

DEQ

1646 Mail Service Center Raleigh, NC 27699-1646 (919) 707-8200

Executive Summary:

In accordance with General Statute 130A-309.06(c), the Department of Environmental Quality's Divisions of Waste Management and Division of Environment Assistance and Customer Service shall provide a report on the status of solid waste management efforts in the State. Session law 2017-10 (**SECTION 4.14 (a**)) added additional programs to the report.

This report is to include:

- An analysis of solid waste generation and disposal.
- Total amounts of waste recycled and disposed during the previous calendar year.
- An evaluation of the development and implementation of local solid waste management programs and county and municipal recycling programs.
- A look at the successes of each county in meeting municipal solid waste reduction goals
- Recommendations concerning existing and potential programs for solid waste reduction and recycling that would be appropriate for units of local government and State agencies.
- Evaluation of the recycling industry, the markets for recycled materials, the recycling of polystyrene, and the success of State, local, and private industry efforts to enhance the markets for these materials.
- Recommendations to the Governor and the Environmental Review Commission to improve the management and recycling of solid waste in the State.
- A description of the review and revision of bid procedures and the purchase and use of reusable, refillable, repairable, more durable, and less toxic supplies and products by both the Department of Administration and the Department of Transportation.
- Review of North Carolina Scrap Tire Disposal Act implementation.
- A description of the management of white goods in the State.
- A summary of the report by the Department of Transportation on the amounts and types of recycled materials that
 were specified or used in contracts that were entered into by the Department of Transportation during the previous
 fiscal year.
- A description of the activities related to the management of abandoned manufactured homes in the State.
- A report on the recycling of discarded computer equipment and televisions.
- An evaluation of the Brownfields Property Reuse Act.
- A report on the Inactive Hazardous Waste Response Act.
- A report on the Dry-Cleaning Solvent Cleanup Act.
- A report on the implementation and cost of the hazardous waste management program.

These requirements are fulfilled in the following report.

Table of Contents

Chapter 1: Brownfields	10
A. Executive Summary	10
B. Program Output	10
C. Program Background	10
D. Program Status and 2 New Grants Awarded	11
E. Program Inventory	12
1. Recorded Brownfields Agreements	
2. Active Eligible Projects	
F. Improving Effectiveness	13
G. Outreach to Local Governments	14
H. Meeting Technical Challenges in Vapor Intrusion	15
I. Evolution of Future Work	15
J. Fund Status	15
K. Further Information	16
Chapter II: Dry-Cleaning Solvent Cleanup Act	17
A. Executive Summary	17
B. Program Activity	18
1. Assessing Health Risk at Sites and Conducting Site Cleanups	
2. Sites in the Program	
3. Site Prioritization System 4. Vapor Intrusion	
5. Investigation of Potential New Sites.	
6. Identified Contamination Sites	
7. DSCA Contracts	22
8. Customer Service Initiatives	22
C Facility Compliance	23
D. Program Financial Status and Projections	25
1. Fund Receipts and Disbursements	
2. Estimated Future Assessment and Remediation Expenditures	26
E. DSCA Administrative Costs	28
F. Actions to Ensure Fund Solvency	
Chapter III: Hazardous Waste Program	
A. Executive Summary	30
B. Hazardous Waste Management Program	
1. Hazardous Waste Generation, Management, and Remediation	
2. Compliance and Enforcement.	
Information Management	
5. Hazardous Waste Reduction Initiatives	
C. Resident Inspector Program	
1. Executive Summary	
2. Program Description	35

3. Program Funding	
4. Program Results	36
D. Mercury Switch Removal Program	37
1. Executive Summary	37
2. Program Description	37
3. Program Funding	38
4. Program Results	
Chapter IV: Inactive Hazardous Sites	41
A. Executive Summary	41
B. The Inactive Hazardous Sites Inventory and the Inactive Hazardous Waste Sites Priority List	43
C. Sites Using the Inactive Hazardous Sites Cleanup Fund	44
D. Pre-Regulatory Landfills	47
E. Federal National Priorities List Sites Requiring a State Cost Share	50
F. Responsible Party Voluntary Site Remedial Action	57
G. Imminent Hazard Sites	62
H. Summary of the Inactive Hazardous Sites Cleanup Fund (Funds 6372 and 6379) and the National Price	
Cost Share Fund (Fund 6375) for FY 2021-22.	
Chapter V: Solid Waste and Materials Management	70
A. Executive Summary	70
B. Solid Waste Management	71
1. Municipal Solid Waste (MSW) and Construction and Demolition (C&D) Landfill Disposal	
2. Coal Combustion Residual (CCR) and Product (CCP) Generation, Disposal, and Reuse	73
3. Solid Waste Tax	74
4. Per Capita Disposal Rate	75
C. Municipal Solid Waste Landfill Capacity	75
1. Industrial Landfill Disposal	
2. Composting and Mulching	76
3. Land Application	77
4. Medical Waste	77
5. Household Hazardous Waste	78
6. Facility Inspections	80
7. Non-Facility Inspections and Evaluations	80
8. Facility Operator Training and Public Outreach	83
D. Local Government Waste Reduction Activities and Recycling Markets	83
1. Source Reduction and Reuse Programs	83
2. Local Government Recovery	84
3. Recovery of Particular Materials	85
4. Recovery of Traditional Materials	86
5. Recovery of Construction and Demolition Materials	
6. Plastic Recycling in North Carolina	
7. Collection of Commingled Recyclables	
8. Public Electronics Recycling	
9. Types of Public Recycling Efforts	
10. Public Curbside Recycling Programs in North Carolina	
11. Specialty Waste Management	
12. Yard Waste Management	97

13. Recycling Markets and Prices	98
14. Recycling Market Developments in FY 2021-22	. 101
E. Scrap Tire Management Program	. 102
1. Scrap Tire Management	
2. County Tire Disposal	. 103
3. Tire Disposal and Recycling	. 104
F. White Goods Management	. 108
1. White Goods Tax Collections and Distributions	. 108
G. Abandoned Manufactured Homes (AMH) Program	.110
1. AMH Grants Awarded by Fiscal Year	
2. AMH Program Statistics	
3. Program Participant Highlights, FY 2021-22	
4. Additional Information on the AMH Program	
H. Electronics Management Program	
1. Manufacturers' Responsibilities	
2. Retailer's Responsibilities	
3. State Agencies and Governmental Entities Responsibilities	
4. Registration of Facilities Recovering or Recycling Electronics	
5. Recycling Rates Within North Carolina	
6. Compliance and Enforcement of Electronics Laws	
7. Electronics Management Fund	
I. Additional Documentation from the N.C. Department of Administration and Department of Transportation	
Tables	
Chapter I: Brownfields Table I-1 Brownfields Property Reuse Act Implementation Account Balances	16
Chapter II: Dry-Cleaning Solvent Cleanup Act	
Table II-1 DSCA Certified Site Status (through June 30, 2022)	
Table II-2. Classifications of DSCA Certified Sites (June 30, 2022)	19
Table II-3. DSCA Site Cleanup Statistics	19 20
Table II-4. DSCA Fund through Fiscal Year 2021-22	20
	20 20
Table II-5. Historic DSCA Fund Statistics	20 20 26
Table II-5. Historic DSCA Fund Statistics	20 20 26 27
Table II-6. DSCA Fund Trends	20 20 26 27
Table II-6. DSCA Fund Trends Chapter III: Hazardous Waste Program	20 20 26 27
Table II-6. DSCA Fund Trends	20 20 26 27 27
Table II-6. DSCA Fund Trends	20 20 26 27 27
Table II-6. DSCA Fund Trends	20 26 27 27 32 35
Table II-6. DSCA Fund Trends	20 26 27 27 32 35
Table II-6. DSCA Fund Trends	20 20 26 27 27 32 35 37
Table II-6. DSCA Fund Trends	20 20 26 27 27 32 35 37
Chapter III: Hazardous Waste Program Table III-1 Corrective Action at RCRA facilities	20 26 27 27 32 35 37 39
Chapter III: Hazardous Waste Program Table III-1 Corrective Action at RCRA facilities	20 26 27 27 32 35 37 39

Table IV-5 Voluntary Party Remedial Actions Under Administrative Agreements During FY 2021-22	57
Table IV-6. 66 Ongoing Division-Directed Responsible Party Assessments/Cleanups not Under Agreement	ents 60
Table IV-7 Summary of Imminent Hazard Sites	62
Chapter V: Solid Waste Materials and Management	
Table V-1 Coal Combustion By-Products and Impoundment Excavation	73
TableV-2 N.C. Dept. of Revenue Solid Waste Tax Distribution	74
Table V-3 North Carolina's Per Capita Disposal Rate	75
Table V-4 Permanent HHW Facility Collections FY 2021-2022	79
Table V-5 Local Source Reduction / Reuse Programs in FY 2021-22	84
Table V-6 Local Government Recovery (Tons) FY 2017-18 through FY 2021-22	85
Table V-7 Types of Local Government Electronics Recycling Programs in FY 2021-22	91
Table V-8 Local Government Specialty Waste Management FY 2021-22	
Table V-9 Local Government Yard Waste Management FY 2020-21 and FY 2021-22	97
Table V-10 Calculation of MRF Blended Material Value, Summer 2022	
Table V-11 Distributions of Scrap Tire Tax Revenue	
Table V-12 Scrap Tire Management Account	103
Table V-13 Final Disposal/Recycling of Tires (tons)	
Table V-14 Scrap Tire Cost Over-Run Grant October 2020-March 2021 Grants Awarded July 2021	105
Table V-15 County Scrap Tire Cost Over-Run April 2021-September 2021 Grants Awarded January	
2022Applicant County	107
Table V-16 Illegal Tire Dump Clean-Up Costs	
Table V-17 White Goods Tax Collections/Distributions	108
Table V-18 Counties Ineligible to Receive Tax Proceeds Distributions	109
Table V-19 Counties Ineligible to Receive Tax Proceeds Distributions	
Table V-20 AMH Grants Awarded by Year	
Table V-21 AMH Units Deconstructed in FY 2021-22	
Table V-22 Active AMH Grant Program Participants During FY 2021-22	112
Table V-23 Electronics Collection by Weight	
Table V-24 Electronics Collected (Tons) by County and Municipal Collection Programs by Fiscal Year	
Table V-25 Overall Recycling of Electronics	
Table V-26 Electronics Management Fund	
Table V-27 Electronics Management Distribution FY 2021-22	117

List of Figures

Chapter 1: Brownheids	
Figure I-1Cumulative Brownfields Projects in North Carolina Cumulative Brownfields Projects in NC	
Figure II-1. Known dry-cleaning solvent-contaminated sites in North Carolina	19
Chapter II: Dry-Cleaning Solvent Cleanup Act	
Figure II-2. DSCA Fund Trends	
Figure II-3 DSCA Administrative Expenses	28
Chapter IV: Inactive Hazardous Waste	
Figure IV-1 Pre-Regulatory Landfill Program Funds	69
Chapter V: Solid Waste and Materials Management	
Figure V-1 MSW and C&D 20-Year Disposal Forecast	71
Figure V-2 Feedstocks Composted / Mulched	
Figure V-3 Gallons of Septage Pumped Per Year	77
Figure V-4 Tons of Medical Waste Processed by Fiscal Year	78
Figure V-5 Household Hazardous Waste in Tons by Fiscal Year	
Figure V-6 Hurricane Incident GIS Tracking Tool	
Figure V-7 Tax Certification Applications Received and Approved	82
Figure V-8 Estimated Value of Business Equipment Certified as Tax Exempt	
Figure V-9 Characterization of Local Government Recovery	85
Figure V-10 20-Year Local Government Traditional Recyclable Material Recovery (Tons)	87
Figure V-11 Public C&D Recycling (Tons) FY 2006-07 to FY 2021-22	88
Figure V-12 20-Year Plastics Recovery (Tons)	89
Figure V-13 20 Year Reporting of Commingled vs. Separated Recycling Tonnage	90
Figure V-14 Constituents per Average Ton of Commingled Recyclables in NC FY 2021-22	91
Figure V-15 Public Electronics Recovery FY 2008-09 to FY 2021-22	
Figure V-16 Local Government Curbside Recycling Programs & Households Served FY 02-03 – FY 21-2	22 94
Figure V-17 Local Government Specialty Waste Tons Collected FY 2017-18 through FY 2021-22	
Figure V-18 Local Government Diversion of Yard Waste from Disposal FY 1995-96 to FY 2021-22	
Figure V-19 Quarterly MRF Blended Material Values,	
Figure V-20 Market Prices Received for Fiber Materials by Major North Carolina Processors Since 200	
Figure V-21 Market Prices Received for Select Container Materials by Majo NC Processors Since 2002	101
Figure V-22 Final Disposal of Scrap Tires in NC	104

Appendices

Chapter I: Brownfields	
A. Brownfields Agreements Finalized Between January 1, 2022 through December 31, 2022	119
Chapter II: Dry-Cleaning Solvent Cleanup Act	
B. Sites with Dry-Cleaning Solvent Contamination by County and City and Sites Certified into the DSCA	
Program by County and City	120
Chapter IV: Inactive Hazardous Waste	
C. Inactive Hazardous Waste Sites Priority List	132
D. Inactive Hazardous Sites Inventory - Site Status	
E. Inactive Hazardous Sites Inventory – Pre-Regulatory Landfills	
Chapter V: Solid Waste and Materials Management	
F. Landfill Capacity Report FY 2021-2022	229
G. Public and Private Construction and Demolition Disposal, FY 2021-2022	
H. County Population, Waste Disposal, Per Capita Rate and Percent Reduction FY 2021-2022	
I. NC Waste Disposal Report FY 2021-2022	253
J. Municipal Solid Waste and construction and Demolition Waste – Exports and Imports FY 2021-2022	352
K Industrial Waste Disposal FY 2021-2022	353
L. Public and Private Municipal Solid Waste and Construction and Demolition Disposal FY 2021-2022	
M. Public and Private Municipal Solid Waste FY 2021-2022	
N. Public and Private Tipping Fees FY 2021-2022	361
O. Transfer and Mixed Waste Processing Facilities FY 2021-2022	
P. Recycling and Solid Waste Management Report for Highway Construction, Maintenance Projects and O	
Products	
Q. Department of Administration Environmentally Preferred Purchasing	380

Chapter I: Brownfields

A. Executive Summary

This report to the General Assembly is required by the Brownfields Property Reuse Act of 1997 (G.S. 130A-310.40 *et seq.*) and describes the activities and status of the N.C. Department of Environmental Quality's (DEQ) Division of Waste Management Brownfields Program (program) for the period of January 1, 2022, through December 31, 2022. The program is pleased to report continued success in the state's efforts to revitalize and safely reuse brownfields properties.

B. Program Output

The Brownfields Program produced 48 finalized brownfields agreements during the reporting period, bringing the total number of finalized agreements since its inception to 705. For the current reporting period, totals for the measures tracked by the Program are:

- Applications received: 94
- Brownfields agreements finalized: 31
- Acres of Brownfields revitalized to safe, productive reuse: 986
- Estimated committed capital investment for projects completed during 2022: \$1.70 billion

All these economic development benefits are produced without any state-appropriated funds. The Program operates on fees from the prospective developers and cooperative agreement funding from the U.S. Environmental Protection Agency. Since the Program began, it has created thousands of jobs and facilitated nearly \$27 billion in private investment in the redevelopment of brownfields properties across North Carolina, without cost to state taxpayers.

C. Program Background

Brownfields are abandoned, idle or underused properties where environmental contamination hinders redevelopment due to concerns about environmental liability. Redevelopment of brownfields properties has become increasingly popular as developers and local governments realize that these properties offer viable opportunities to bring economic growth, public health protection, jobs, and quality-of-life benefits to cities and rural areas. The Brownfields Property Reuse Act of 1997 (BPRA) gives DEQ the authority to enter into brownfields agreements with prospective developers who did not cause or contribute to site contamination. The BPRA modifies the environmental liability barrier for prospective developers, motivating them to bring these properties and their hindrances to the DEQ's attention. Under this authorization, the Program works in partnership with the prospective developer to evaluate the potential environmental risks associated with site contamination and then negotiates a brownfields agreement stipulating the steps necessary to make the site safe for a specific intended reuse or suite of uses. The result is a redevelopment project that fuels economic growth while protecting public health and the environment. Redevelopment projects that are undertaken via the Program's brownfields agreement process, and the developers who advance these projects, enjoy several benefits. Developers work with the Program to define the actions they must complete to make the property safe for the intended reuse. Lenders are more willing to make loans on these projects because the cost to complete these actions is not an open-ended proposition. Additionally, if developers make and maintain the site safe for the intended reuse, they receive liability protection against future state enforcement for existing contamination. The same liability protection extends by statute to lenders, tenants, occupants, and future owners as long as these entities did not cause or contribute to site contamination. Finally, owners of property with a brownfields agreement have access to a special property tax exclusion whereby property tax is phased in over five years, resulting

in a property tax savings of approximately 50 percent over those first five years. These tax savings can be

used to offset the costs to complete the actions required by the Program that make the property safe for reuse.

The BPRA allows DWM to distinguish between prospective developers of brownfields properties and the polluters of those properties. Instead of mandating that the site be remediated to unrestricted use standards, the BPRA requires developers make the site safe for a specifically identified reuse. The Program evaluates site contamination and identifies the potential risks that residual contamination may pose to public health and the environment. DEQ then determines what actions the prospective developer must take to ensure safe redevelopment. These actions can range from land-use restrictions to cleanup, or a mixture of both. In addition to holding prospective developers accountable to their agreements, DEQ reserves the right to enforce against those parties responsible for the original contamination.

The overall result is a winning scenario for both the environment and economic development. Risk reductions and cleanups are achieved at sites that could have harmed the public or environment, and prospective developers capitalize on opportunities to redevelop abandoned properties that once had little hope for productive reuse. The public benefits are job creation, improved quality of life in the surrounding neighborhoods, local tax base expansion and contribution to the general fund. From program inception through the end of calendar 2022, an estimated \$27 billion in capital investment will have been committed to redevelop these abandoned, idled, or underused brownfields properties that afflict both urban and rural landscapes.

The program also supports smart growth and sustainability and motivates the real estate market to recycle these sites back into safe, productive reuse, while preserving or reducing the use of pristine or undeveloped "greenfields" properties. Every project that reuses property – whether it is in an urban center or a rural area – preserves green space, reduces suburban sprawl, and supports sustainable urban development. The 705 properties that have received completed agreements (or major amendments to agreements that facilitate higher uses in some cases) represent more than 13,000 acres of recycled land and, wherever possible, buildings that have historic or aesthetic value. This is acreage that is being recycled into reuse, sparing more pristine lands from development and risk for future contamination.

D. Program Status and 2 New Grants Awarded

The program experienced significant staff attrition in 2022. This, along with difficulties in the hiring of new staff and a banner year for new sites applying for agreements caused a major backlog in assigning projects to the program's remaining project managers. The program took steps to alleviate this by developing self-implementable guidance for brownfields assessments for prospective developers and assigning two experienced project managers to give initial assessment guidance to those sites in the backlog.

In further response to this human resource issue, the program applied for two separate U.S. EPA grant funding opportunities and was successfully awarded the full requested amounts for both.

The first, known as the MARC grant, was for \$2 million over five years. This will allow the program to work with local government partners in disadvantaged areas of the state to conduct environmental assessments at brownfields properties to lay a foundation for their redevelopment. More details on this grant are provided in Section G below.

The second grant was the Bipartisan Infrastructure Law (BIL) Brownfields Grant. The Brownfields Program was one of twenty states awarded this grant in January 2023 and was the only one funded for its

full application amount. The grant total is for \$5.8 million over 5 years, with funding for 2023 at \$1.19 million. North Carolina's grant application was for the development of site stewardship processes that include land use restriction monitoring through the program's Property Management Unit. With more than 700 agreements and amendments, compliance stewardship tasks are ever-growing. This grant will help the program provide the needed resources for this stewardship and provide a potential model for the U.S. EPA to build upon.

During the reporting period covering January 1, 2022 through December 31, 2022, the program completed 31 brownfields agreements. Additionally, the program received 94 applications for projects seeking entry into the program. This is the second highest number next to the previous reporting period, when 101 applications were received. These numbers reflect the continued strong demand for brownfields services as real estate developers invest in North Carolina as the economy grows beyond the Covid-19 pandemic.

E. Program Inventory

A map of the Program's cumulative inventory can be found in *Figure I-2* below and shows the following categories of sites:

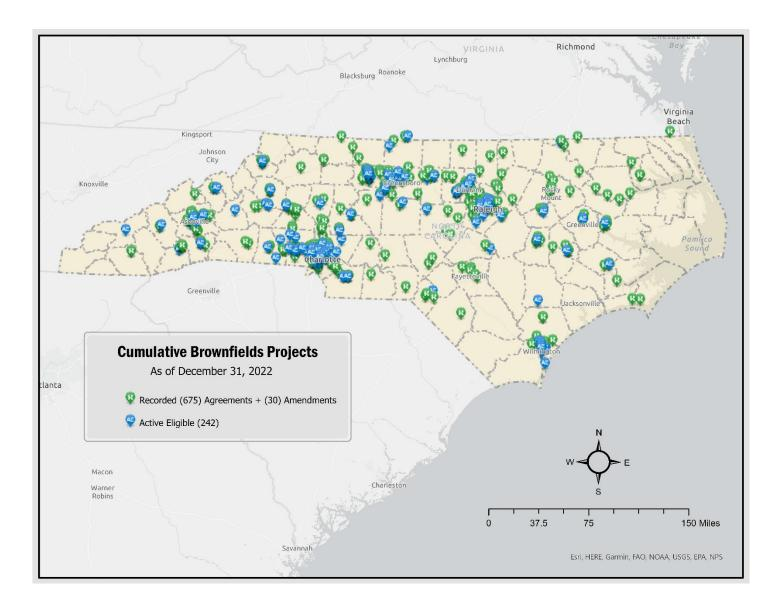
1. Recorded Brownfields Agreements

Recorded brownfields agreements are projects with brownfields agreements or major amendments to previous agreements that have been completed, signed, and recorded at their county register of deeds. Since its inception in October 1997, the program has finalized 705 brownfields agreements across the state and 31 were completed during this reporting period. A list of those brownfields agreements finalized during this reporting period is provided in Appendix I-A.

2. Active Eligible Projects

Active eligible projects have been deemed eligible for a brownfields agreement under BPRA statutory criteria. Developers are working with staff in some stage of data gathering, analysis, or agreement negotiation. As of December 31, 2022, there were 248 active-eligible projects. Projects at this stage receive guidance from DWM as the developers gather the additional data needed to ensure the protection of public health and the environment. Once site assessment is complete, the Division analyzes the data, evaluates risks, determines what actions must be taken to adequately address the risks, drafts and negotiates the terms of the brownfields agreement with the prospective developer, and then approves initiation of the statutory 30-day public comment period.

Figure I-1Cumulative Brownfields Projects in North Carolina Cumulative Brownfields Projects in North Carolina



F. Improving Effectiveness

Leveraging Resources into Private Sector Investment

Another measure the program tracks is committed private investment facilitated by brownfields agreements. Developers provide the estimated investment figure in their application for entry into the Program. The total private investment facilitated by the program from its inception is approximately \$27 billion. Of that total \$1.70 billion is attributed to work during this reporting period. Generally, investments in the redevelopment of these properties would not have happened without the liability relief provided by a brownfields agreement.

Throughout its existence, the program has provided a very high economic development value for North Carolina through a federal grant and not state appropriation. The high ratio to which the funds have been successfully leveraged into private development dollars for brownfields redevelopment is just one measure of the effectiveness of the BPRA. The economic activity and increased tax base generated by the construction and subsequent use of these brownfields projects substantially exceed the use of public funds.

The program was designated the first DWM program to develop a data management system through DEQ's permit transformation process. The program worked with the Division of Information Technology to map its processes and lay the foundation for developers to develop a comprehensive data management and tracking system, including both internal and public-facing components.

Work on this data management system will continue through 2023, with estimated completion in 2024. When complete it will provide efficient data management, data transfer, and project tracking for further improvements in program effectiveness and efficiency.

G. Outreach to Local Governments

The Brownfields Program has worked in partnership with many local governments to educate, encourage and support their applications for an EPA Brownfields Grant. These are nationally competitive grants provided directly to local governments for activities related to brownfields properties, including an environmental assessment and/or cleanup. The program has provided letters of support for 19 local governments, councils of government, or nonprofits who applied for these EPA Brownfields Grants for the 2022 grant cycle. Twelve grants of \$500,000 were awarded EPA grants in May 2022. Recipients include Duplin County, City of Laurinburg, City of Lenoir, City of Lumberton, City of Morganton, City of New Bern, Piedmont Triad Regional Council, City of Statesville, Triangle J Council of Governments, Warren County, Town of Wendell, and the City of Wilson. The program will continue to work with grant recipients on their brownfields efforts.

However, this is not the only outreach effort for the program. This year, states were offered the opportunity to apply for Brownfields Assessment Grants for the first time. North Carolina applied and was one of 20 states nationwide to be awarded an assessment grant. This grant is for \$2 million for 5 years. This grant will allow the state to work with local government partners in three disadvantaged areas of the state to conduct environmental site assessments at brownfields properties in order to lay a foundation for their redevelopment. These areas include the Appalachian region, the Lumber River Valley, and Northeastern Coastal Plan. These partners include Beaufort County, Belhaven, Eastern Band of Cherokee Indians, Mainspring Conservation Trust, Mid-East Commission Council of Governments, North Wilkesboro, Rocky Mount, and the Town of Pembroke The state was awarded these funds in September 2022 and plans on identifying sites and starting environmental assessments with its this first set of local government partners in 2023. This work will expand to other local governments throughout the five years of the grant.

As part of public outreach efforts, DEQ Brownfields staff routinely attend EPA states and tribes meetings, EPA grantee kick-off and progress meetings. Additionally, staff review assessment work plans in cooperation with EPA Brownfields staff and conduct informational sessions with interested parties including municipalities and non-profits.

In the summer of 2022, the Program hosted 2 interns through the Department of Administration Council for Women and Youth Involvement Program. The interns conducted internal technical data mining and also conducted various community engagement tasks that assisted the program in locating and engaging partners for its assessment grant. Due to their excellent work, the program hired one of these interns full-time after their graduation in Summer 2022.

H. Meeting Technical Challenges in Vapor Intrusion

Over the last decade, contaminant vapor intrusion has become a focal point for numerous cleanup programs at commercial/industrial sites of all kinds. Facilities are often over or near groundwater contamination that can act as a source of contaminant vapors that enter buildings, much like radon. However, contaminant vapor detection and mitigation are more complex than radon. Contaminant vapor intrusion is a dynamic technical issue with new knowledge continuously arising for assessment, mitigation, toxicology, and risk assessment. Because site reuse is inherent in brownfields redevelopment projects, the program must be technically sound regarding vapor intrusion to protect the users of these properties. Because there are more than 600 completed brownfields agreements, the North Carolina program has more varied experience with vapor intrusion than any other in the south or mid-Atlantic states. The program is meeting this challenge through its Property Management Unit to ensure mitigation systems are properly designed and installed. The program is also at the national forefront of technical assessment and mitigation of sites for contaminant vapor intrusion.

I. Evolution of Future Work

Because the Program has completed 705 agreements since 1998, the need for more post-agreement work continues to rise. This includes work on compliance assistance for all completed agreements as well as work that arises from new owners seeking land-use changes on existing agreements or new information regarding contaminants on properties that may affect public health.

When public health protections rely on land-use restrictions, a robust compliance monitoring and assistance program is an absolute must. With the substantial and sustained increase in the numbers of existing brownfields agreements, the program saw a growing need to rebalance some of its expenditures toward compliance monitoring and assistance. As such, the program created the Property Management Unit in 2018 to address all post-agreement activities to manage the continued effectiveness of the land-use restrictions at brownfields properties without compromising the production of new agreements. The program soon realized that additional funding would be needed for this and made this site stewardship effort its centerpiece for the BIL Grant it applied for from the U.S. EPA. The grant application was successful, and the program was awarded BIL grant funds for this public health stewardship effort in January 2023. Through these funds, the property management unit will expand to meet this challenge.

The emerging short-term risk of trichloroethene (TCE) and the subsequent Immediate Action Level guidance from the Secretaries' Science Advisory Board has affected the resource requirements on brownfields agreements and their monitoring. Because TCE is a common vapor intrusion contaminant with potential short-term impacts on human development as well as longer-term impacts on human health, sites with TCE in groundwater or soil vapor are requiring more assessment, more mitigation, and a higher level of effort from the program and prospective developers than ever before to ensure risk mitigation. Through the BIL grant the program has received, it will be able to purchase portable VOC monitoring equipment which can detect TCE at the necessary levels at or below the SAB Immediate Action level in real-time. This will allow a significant technical advance in public health protection for sites with TCE vapor Intrusion issues.

J. Fund Status

The Program receives no state appropriation and exists through two funding sources: federal cooperative agreement funds and program fee receipts. All of the brownfields fees charged by the program are deposited into the Brownfields Property Reuse Act Implementation Account and used to fund the program's operating costs as required under the statute.

15 | P a g e

For the state fiscal reporting year from July 1, 2021, through June 30, 2022, the Brownfields Property Reuse Act Implementation Account had a beginning balance of \$2,320,586, fee receipts of \$2,217,793, and disbursements of \$1,653,501. This yields the state fiscal year 2022 ending fund balance of \$2,884,878. From July 1, 2022, through December 31, 2022 (first half of Fiscal 2023), there has been revenue of \$1,025,500 and disbursements of \$1,070,395. Therefore, as of December 31. 2022, the fund has a balance of \$2,839,983. *Table I-1* below shows the fund status for the last eight years.

Table I-1 Brownfields Property Reuse Act Implementation Account Balances

Date	Fund Balance
June 30, 2015	\$1,756,737
June 30, 2016	\$2,246,664
June 30, 2017	\$2,252,333
June 30, 2018	\$2,528,388
June 30, 2019	\$2,674,401
June 30, 2020	\$2,433,134
June 30, 2021	\$2,320,586
June 30, 2022	\$2,884,878
Dec. 31, 2022	\$2,839,983

The statute authorizes fees equivalent to the cost to the state. The fund balance serves not only to generate brownfields agreements but also implementation and monitoring, per the statute. For the long-term health of the fund, the program is developing an appropriate fee increase that represents the cost to the state, as there has not been an increase since 2008. Regardless, the program plans to continue to fully use its brownfields implementation account to increase its staff capacity as demand for brownfields agreements and their long-term stewardship continue to increase.

K. Further Information

For additional information on the Brownfields Program, please visit the Program's website at: www.ncbrownfields.org. The website contains a map of all completed and active sites in the program, which also serves as a portal to the electronic records for each site within the program. The program also posts information about properties being redeveloped or other relevant programmatic news items via DEQ's Facebook and Twitter channels.

Chapter II: Dry-Cleaning Solvent Cleanup Act

A. Executive Summary

As required by the Dry-Cleaning Solvent Cleanup Act (DSCA) of 1997 and amendments (G.S. 143-215.104A *et seq.*), this report provides an annual update on activities conducted in the DSCA program in fiscal year (FY) 2021-22. The DSCA of 1997 and its amendments created a fund for the assessment and cleanup of dry-cleaning solvent environmental contamination at dry-cleaning and wholesale distribution facilities. It also authorized the program to develop and enforce rules relating to the prevention of dry-cleaning solvent releases at operating facilities.

Since the start of the DSCA Program began, 549 sites with known or suspected dry-cleaning solvent contamination have been reported to DEQ's Division of Waste Management (DWM). Of these, 496 have been certified into the DSCA Program. During FY 2021-22, the DSCA Program continued to make significant progress in all aspects of program implementation. Highlights of DSCA's accomplishments in remediating sites, protecting human health and preventing future releases, include:

- Issuing No Further Action (NFA) notices for 12 remediated sites, with 13 additional sites identified as ready for NFA status
- Deploying air purification units at three businesses and one residence to address vapor intrusion
- Installing subslab depressurization systems at five businesses and two residences to address vapor intrusion
- Reactivating soil vapor extraction systems at two businesses to address vapor intrusion
- Monitoring vapor mitigation systems and control measures at 18 residences and 36 businesses
- Maintaining well water filtration systems for four residences
- Issuing a total of 234 work authorizations to the program's independent contractors for work at certified sites
- Issuing work authorizations for contamination assessment activities at 123 DSCA sites
- Issuing work authorizations for groundwater monitoring at 45 DSCA sites
- Conducting 257 compliance inspections at 242 active dry cleaners
- Performing outreach visits to educate and assist new business owners/operators with environmental compliance
- Distributing 223 perchloroethylene compliance calendars to assist dry cleaners with record-keeping requirements
- Developing and implementing a self-inspection checklist and process for dry cleaners using regulated petroleum solvents. Distributing 236 self-inspection packets to hydrocarbon dry cleaners.

The DSCA Fund continues to be solvent with an end-of-fiscal year fund balance of approximately \$13.7 million and encumbered funds totaling \$11.3 million. The increase in the fund balance over last year is attributed to a decrease in expenditures resulting from effective cost-control measures. Due to the impact of the COVID-19 pandemic on the dry-cleaning industry, receipts to the DSCA Fund have decreased over the past few fiscal years and are anticipated to remain at that level in the next fiscal year. The program is using its resources efficiently, and expenditures are closely monitored to ensure adequate funding is maintained.

Based on data regarding site cleanup costs in North Carolina and the nation, cleaning up the 496 sites that have been certified in DSCA will cost an estimated \$248 million. DEQ estimates there may be as many as 1,500 contaminated dry-cleaning sites in North Carolina. Projected costs to clean up 50 percent of those sites are expected to exceed \$350 million. To ensure that the program and funding remain viable to adequately address sites certified and new sites yet to be discovered, House Bill 399 was signed on Nov. 1, 2019 which extended the DSCA Program and funding for an additional 10 years.

B. Program Activity

The General Assembly enacted DSCA to 1) clean up contamination from dry-cleaning solvents at both retail dry cleaners and wholesale solvent distribution sites, and 2) protect human health and the environment by preventing future dry-cleaning solvent contamination. The department made significant progress during FY 2021-22 in implementing the cleanup and compliance components of DSCA.

1. Assessing Health Risk at Sites and Conducting Site Cleanups

During the past fiscal year, DWM directed significant energy toward the assessment and remediation of sites with contamination from dry-cleaning solvents. DWM continued to implement initiatives to ensure the protection of human health by assessing and mitigating vapor intrusion (indoor air pollution from solvent contamination in the soil or groundwater) and providing clean water supplies to affected residents. During FY 2021-22, DWM staff and the program's three independent contractors performed the following activities:

- screened sites for imminent hazards, such as threatened water supply wells and vapor intrusion into buildings
- abated indoor vapor hazards from contaminated soils and groundwater
- continued testing and maintenance of vapor mitigation systems installed at businesses and residences
- investigated active and abandoned dry-cleaning sites with potential dry-cleaning solvent contamination
- provided temporary clean water supplies
- conducted comprehensive site assessments delineating the extent of contamination
- remediated contaminated soil
- remediated contaminated groundwater
- performed operation and maintenance of remediation systems
- evaluated site risks and prepared sites for closure

2. Sites in the Program

Twenty-three new sites were certified into DSCA during FY 2021-22 as compared to 12 sites in FY2020-21. The increase in sites applying to the DSCA Program may be attributed to increased property transactions as COVID issues resolve. Table II--1 provides current and cumulative statistics for sites certified into the DSCA Program. A site becomes certified when a petitioner enters into an assessment and remediation agreement with DWM. Figure 1 depicts the number of contaminated dry-cleaning sites participating in the DSCA Program. A list of certified sites, along with current site status, is provided in Appendix A. Table II--2 provides the distribution of certified sites by classification and operating facility size.

Following certification, the risk to human health, safety, and the environment are assessed, with specific emphasis on the risk posed by contaminated well water and vapor intrusion into buildings. During FY 2021-22, the DSCA Program issued 234 authorizations and/or change orders to the program's independent contractors for work at certified sites, 123 of those were for assessment of impacted groundwater and/or vapor intrusion risk and 45 were for groundwater monitoring. Another 66 work authorizations issued were for interim actions such as soil excavation or installation of indoor air filtration units to mitigate vapor intrusion, operation and maintenance of remedial systems or water filtration systems, risk assessments, and closure activities.

Rules that establish a risk-based approach to assessing and cleaning up certified sites in the DSCA Program became effective on Oct. 1, 2007. These rules and associated guidance allow program staff to determine the risk posed to human health and the environment at each site and, if necessary, to calculate the appropriate cleanup levels for soil and groundwater.

During FY 2021-22, DWM issued No Further Action (NFA) notices for 12 contaminated drycleaning sites in the program, bringing the total to 128 DSCA sites that have been given NFA status since the risk-based rules became effective in October 2007. DWM is recommending no further action at an additional 13 DSCA sites ("Sites Pending Closure" in Table II--1). The program anticipates issuing between 6 and 8 NFA notices in the coming fiscal year. Preparing a site for No Further Action involves completing an assessment of the extent and magnitude of contamination, evaluating the risks posed by the contaminants, mitigating any unacceptable risks, remediating contamination as needed, ensuring the stability of the groundwater contaminant plume, preparing a risk management plan, soliciting public input, and recording notices to ensure that site conditions remain protective. In accordance with DSCA statutes, the program provides the proposed risk management plan and associated notices to the appropriate local governments (counties and municipalities) and announces the availability of the plan to the public through local newspapers, direct mailings to property owners on or adjacent to the contamination site, and by posting a notice at the site.

Table II-1 DSCA Certified Site Status (through June 30, 2022)

Certification Status	FY 2021-22	Cumulative
Contaminated Sites	23	549
Certified	24	496
Determined Ineligible	-	5
Not Certified	-	48
Certified Sites Pending Closure	13	-
Certified Sites Closed	12	128

Figure II-1. Known dry-cleaning solvent-contaminated sites in North Carolina

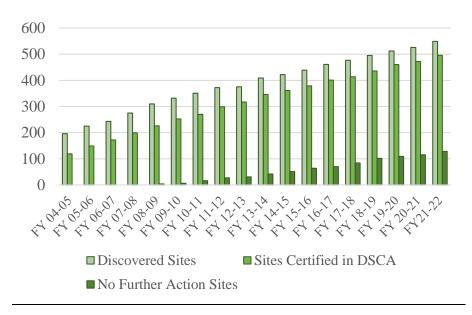


Table II-2. Classifications of DSCA Certified Sites (June 30, 2022)

Classifications	Number of Sites	Percentage
Abandoned	337	68 %
Wholesale Distribution	3	1 %
Operating	156	31 %
Small Size (1-4 employees)	88	56 %
Medium Size (5 - 9 employees)	39	25 %
Large Size (> 10 employees)	29	19 %

Table II--3 provides a summary of the actions undertaken to address direct threats to human health and the environment. During FY 2021-22, the DWM continued to supply clean water to four residences where municipal water is not available. In total, the division has provided municipal water to 68 residences and 12 businesses that have had their water supply wells impacted or threatened by dry-cleaning solvent contamination from 20 DSCA sites.

Table II-3. DSCA Site Cleanup Statistics

Accomplishments	FY 2021-22	Cumulative
Water Supply Provided		
Municipal Water Connection - residences	-	68
Municipal Water Connection - businesses	-	12
Temporary Water Supplied - residences	-	32
Temporary Water Supplied - businesses	-	6
Number of DSCA sites involved	-	20
Vapor Intrusion (VI) Mitigate	d	
VI Control System Installed - residences	2	21
VI Control System Installed - businesses	5	90
Number of DSCA sites involved	7	68
Active Remediation Implement	ed	
Number of DSCA Soil Remediations Implemented	-	109
Number of DSCA sites involved	-	97
Number of DSCA Groundwater Remediations Implemented	-	76
Number of DSCA sites involved	-	55

Addressing indoor air pollution from tetrachloroethylene (PERC) releases and breakdown contaminants continue to be a high priority since many DSCA sites have occupied structures on or adjacent to PERC contamination. During FY 2021-22, the program:

- Deployed air purification units at three businesses and one residence to address immediate action vapor intrusion concerns
- Installed subslab depressurization systems at five businesses and two residences to address vapor intrusion;
- Reactivated soil vapor extraction systems at two businesses to address vapor intrusion.

Since 2006, DWM has installed vapor control measures at 90 businesses and 21 residences because of dry-cleaning solvent contamination from 68 DSCA sites.

During FY 2021-22, the program monitored the effectiveness of groundwater remedies at 29 DSCA sites and maintained active groundwater remediation systems at three sites. During the life of the DSCA Program, DWM has implemented 109 soil cleanup actions at 97 DSCA sites and conducted 76 groundwater cleanup actions at 55 DSCA sites.

3. Site Prioritization System

The DSCA Program requires that site cleanup disbursements be made on higher-priority sites first. Data from the program's vapor intrusion investigations indicate that this type of direct human exposure is a threat at several DSCA sites. To ensure that this health concern receives appropriate attention, the program has revised its prioritization method to include potential indoor air threats. Due to the growing number of DSCA sites and the complex nature of assessing and remediating PERC contamination, the DSCA Program continues to evaluate and implement cost-efficient measures to ensure the fund's solvency.

4. Vapor Intrusion

Among states with dry-cleaning programs, the North Carolina DSCA Program continues to work at the forefront in addressing vapor intrusion issues at dry-cleaning solvent-contaminated sites. Due to the volatility of PERC – one of the most common dry-cleaning solvents – the potential for vapor intrusion exists at many dry-cleaning sites. The DSCA Program has shared its large library of North Carolina vapor intrusion data with the EPA to supplement data it uses to establish attenuation factors and screening levels. The EPA welcomed North Carolina's data from commercial structures in the southeastern United States.

An issue that continues to affect some contaminated dry-cleaning sites involves the presence of trichloroethylene (TCE) in indoor air. Not only is TCE a chemical produced by the breakdown of PERC in the environment, but TCE is also a spotting agent in the dry-cleaning industry as well as a common solvent in many industrial settings. At contaminated sites, health threats from volatile contaminants in indoor air are often associated with long-term (chronic) exposure to chemicals migrating from the subsurface into indoor air. Recent studies along with other toxicological information suggest that short-term (acute) exposure to TCE in indoor air may raise the risk for fetal heart malformation during the first trimester of pregnancy. Staff from the division's cleanup programs, including DSCA, worked with the department to develop protocols to promptly address acute exposure situations. When site data suggest that there is a potential for exposure to unacceptable levels of TCE in indoor air, staff provide immediate notification and educational resources to affected parties. The DSCA Program promptly mitigates risks to indoor air quality when dry-cleaning solvent contamination in the environment is causing unacceptable risks in indoor air. Since 2006, DWM has installed vapor control measures at 90 businesses and 21 residences because of dry-cleaning solvent contamination from 68 DSCA sites. DSCA is currently performing monitoring and maintenance of vapor mitigation systems and control measures at 18 residences and 36 businesses.

5. Investigation of Potential New Sites

In 2007, DSCA was amended to allow the program to spend up to 1 percent of the DSCA fund balance each year to investigate active and abandoned dry-cleaning sites that the program believes may be contaminated. If dry-cleaning solvent contamination is found, the potentially responsible party is given the choice of entering the program as a petitioner or allowing the site to be addressed under the Inactive Hazardous Sites Branch. If they choose the latter, the responsible party may be required to reimburse DSCA for the investigation costs. Under this provision, the program conducted a limited investigation at two potential dry-cleaning contaminated sites during FY 2021-22. Since 2007, DSCA has investigated 123 sites for potential dry-cleaning solvent contamination, with 89 becoming certified into the program.

There has been an increase each year in the number of sites with potential dry-cleaning solvent contamination identified or referred for investigation. A number of these do not get investigated due to the spending limit for investigations. The DSCA Program and stakeholders recommend that the money allotted for these investigations be increased to 3 percent of the DSCA fund and will seek this change in future legislation.

The DSCA Program continues to partner with other agencies to identify new sites and coordinate assessment and cleanup efforts to ensure the effective use of state resources. Data provided by DEQ's Underground Storage Tank Section, Brownfields Program, Inactive Hazardous Sites Branch, Public Water Supply Section, and municipal environmental programs reveal monitoring wells and supply wells with contaminants that may be from dry-cleaning operations. DSCA staff compare contaminated well locations to known locations of more than 2,000 active and abandoned dry-cleaning facility sites to help identify potential dry-cleaning contaminant sources. The program also shares data and coordinates assessment and cleanup activities with other DWM programs, such as the Brownfields Program and Underground Storage Tanks Section, to ensure that remedial strategies are protective and implemented effectively.

6. Identified Contamination Sites

A total of 549 sites known or suspected to be contaminated by dry-cleaning solvents have been reported to the department. The DSCA Program has certified 496 of these sites into the cleanup program, as noted in Table II-1. Appendix A lists, by county, the sites with known or suspected dry-cleaning solvent contamination reported to the department and sites certified in the program. During FY 2021-22, the DSCA Program certified 23 new sites into the program. The program's 1 percent investigation allowance was used to identify contamination at two of the sites certified during the fiscal year. As noted above, the program anticipates that additional dry-cleaning solvent contamination sites will be discovered using the investigative allowance in FY 2022-23.

7. DSCA Contracts

The program currently manages three contracts with state-led environmental engineering firms, with a total end-of-fiscal year encumbrance of approximately \$11.3 million. The contracts establish terms and conditions under which qualified environmental engineering firms assess and remediate contaminated dry-cleaning sites in the DSCA Program.

8. Customer Service Initiatives

During FY 2021-22, the program continued to promote the DEQ mission of excellent customer service by making public records more accessible, providing easy access to DSCA site locations, engaging communities affected by dry-cleaning solvent contamination, assisting property owners, lenders and interested parties with property transactions, and sharing program updates with interested stakeholders regularly. The program uses its website to provide a variety of information including, but not limited to maps, public records access, forms, rules and statutes, updates on sites of interest, stakeholder meeting information, and staff contact information.

a. Public Records

Improving the accessibility to public records has been a high priority for all DWM programs. To date, all of the DSCA Program's current and legacy records have been digitized, and the frequently requested document types have been uploaded to the Laserfiche document management system. Laserfiche is available through DEQ's and DWM's websites and allows users the ability to search and download public records.

b. Site Location Information

The availability of site location information is important to the public and many decision-makers, including property buyers and sellers, lenders, municipalities, and state and local

environmental programs. The program continues to maintain location data on a web-based map viewer on the DWM website. In addition, the program has consistently supported and been involved in the development of DWM's well-permitting support system, which is an online site locator tool based on the ARC-GIS Online platform.

c. Meetings and Presentations

The division continues to encourage stakeholder involvement in the DSCA Program. The existing stakeholder group is comprised of representatives from the dry-cleaning industry, environmental organizations, attorneys, environmental consultants, and the public. Program representatives hold semi-annual meetings to report on accomplishments and initiatives, solicit feedback on topics that affect the program, and present remediation projects of interest to the attendees. Virtual stakeholder meetings were held in October 2021 and April 2022 due to COVID-19 safety concerns. In the upcoming FY 2022-23, it is anticipated that stakeholder meetings will continue to be held virtually or will be a hybrid of in-person and virtual meetings. The virtual stakeholder meetings have increased participation since stakeholders, particularly dry cleaner owners/operators can participate from their hometowns and do not have to leave their businesses to travel to Raleigh to attend.

The DSCA Program continues to participate as one of the original members of the State Coalition for the Remediation of Drycleaners (SCRD). The coalition was established in 1998, with support from the EPA's Office of Superfund Remediation and Technology Innovation. It is comprised of representatives from 13 states with established dry-cleaning remediation programs, and 12 additional states with representatives who are considering developing a dry-cleaning remediation program or are managing dry-cleaner remediation under other authorities. The coalition conducts regular conference calls throughout the year to provide a forum to share and discuss program information, remediation technologies, case studies, state initiatives, or state and federal hot topics.

d. Property Assistance

The DSCA Program provides continuous assistance to property owners, prospective buyers/developers, lenders, and interested parties to facilitate transactions that provide for the reuse of the contaminated property. Correspondence and phone calls are frequently provided to explain the DSCA Program or the status of a site already in the program. This allows a comfort level for interested parties to move forward with property transactions.

C. Facility Compliance

The Environmental Management Commission has been authorized under the Dry-Cleaning Solvent Cleanup Act to develop rules that operating dry-cleaning facilities must follow to prevent environmental contamination by dry-cleaning solvents. During FY 2021-22, the DSCA Program had three inspectors performing outreach visits, inspections, and enforcement at dry-cleaning facilities and wholesale distribution facilities statewide.

In addition to the program's Minimum Management Practices (MMP) regulations, enforcement authority is delegated to the DWM for violations of applicable air quality rules. The division's Hazardous Waste Section has granted authority to the DSCA Compliance Program to inspect dry cleaners for compliance with the Resource Conservation and Recovery Act (RCRA) Hazardous Waste regulations. This allows one program in DEQ to ensure compliance with all environmental regulatory requirements and gives dry-cleaners and the public a single DEQ point of contact for compliance questions or concerns.

Educational Assistance Visits

During FY 2021-22, DWM inspectors conducted two educational assistance visits at active dry-cleaning facilities. To date, DSCA inspectors performed 818 educational outreach visits at active dry-cleaners – many of which had not previously been inspected by a DEQ program. This outreach educates owners and operators regarding the MMPs, hazardous waste and air quality regulations. Inspectors also use these visits to thoroughly document all observed compliance issues.

Inspections and Enforcement

The DSCA Program conducts unannounced, full compliance inspections at regulated dry-cleaning facilities and wholesale distribution facilities to ensure that dry-cleaning facilities are compliant with all applicable regulations. In setting inspection priorities, the program considers multiple factors including facility-specific compliance history, business owner/operator changes, emerging solvents or equipment, and regulatory changes at the federal, state, or municipal level.

During FY 2021-22, there were 393 dry-cleaning facilities subject to inspection by the DSCA Program. The goal of the compliance program is to inspect facilities at a minimum of once every 2 years. In May 2022, a self-inspection checklist and process were developed for dry-cleaning facilities using hydrocarbon solvents. These facilities pose less of a threat to the environment than facilities using perchloroethylene solvent and compliance can be managed in a more efficient manner. This allows inspectors to concentrate on perchloroethylene cleaners. Due to the implementation of this self-inspection process for hydrocarbon dry-cleaning facilities, the goal will be to inspect all perchloroethylene dry-cleaning facilities at a minimum of once a year.

During FY2021-2022, the DSCA Program staff conducted 257 inspections at 242 facilities. Some facilities require repeat visits accounting for the difference of 15 inspections/facilities. This inspection rate represents a 125% increase in the number of inspections compared to FY2020-2021. The rate of increase in inspections is attributed to returning to regular inspections post-Covid. Common violations identified were the failure to install spill containment under dry-cleaning machines and waste solvent storage areas, failure to seal waste solvent containers, failure to inspect dry-cleaning equipment, and failure to record and maintain National Emission Standards for Hazardous Air Pollutants recordkeeping logs.

To be eligible to participate in the DSCA Program, all operating dry-cleaning facilities and wholesale distribution facilities must be compliant with the DSCA MMPs. During FY 2021-22, DSCA staff inspected 4 active facilities seeking entry into the cleanup program and 17 certified active facilities to ensure that cleanup funds are being used at facilities where owners and operators are diligent about preventing future dry-cleaning solvent releases.

Additional Compliance Outreach

The DSCA Compliance Unit continues to evaluate and implement enhancements to improve compliance rates among the regulated community.

Since 2007, the DSCA Program has produced a PERC compliance calendar that provides all applicable rules, recordkeeping, guidance, and reference information in one document for the convenience of facility owners and operators. The calendar has received positive reviews from North Carolina dry-cleaners and industry officials in other states, where it has been praised for its comprehensive scope and functionality. In

December 2021, the program mailed or hand-delivered approximately 223 PERC calendars to dry-cleaning facilities statewide for the 2022 calendar year. The calendars include instructions in Spanish and Korean.

Since the 2016 calendar year, the program had also produced a petroleum solvent compliance calendar for cleaners who operate dry-cleaning machines that use regulated petroleum solvent. Through collaboration with stakeholders and DEQ small business assistance personnel, it was determined that a self-inspection checklist required to be submitted annually by dry-cleaning facilities using regulated petroleum solvent could be an efficient way to manage compliance at these facilities that pose less of a threat to the environment regarding contamination. The self-inspection checklist will be used by the compliance inspectors to prioritize inspections at these facilities. Submission of the checklist does not exclude any facility from inspection by the DSCA Program and it is still the goal of the program to inspect these facilities at a minimum once every two years. In FY2021-2022, the program mailed or hand-delivered approximately 236 self-inspection checklist packets to dry-cleaning facilities statewide to be returned January 2023. The packets also included informational materials, such as an emergency information form, facility change status form, regional inspector map, etc., to assist dry-cleaning facilities with compliance. The packets are also available in Spanish and Korean.

The DSCA Program has access to a hazardous waste inspector who speaks Korean fluently and translates outreach materials and regulations to better serve North Carolina's regulated community. Reducing language and cultural barriers helps improve communication and compliance among Korean-speaking dry-cleaning owners and operators. The Korean-speaking members of the dry-cleaning community have responded very positively to DSCA's efforts to improve communication. The program continues to evaluate ways to better enable compliance among all North Carolina dry-cleaners and wholesale distribution facilities.

D. Program Financial Status and Projections

1. Fund Receipts and Disbursements

The primary funding sources for the dry-cleaning solvent cleanup fund are a tax on dry-cleaning solvents, the state portion of the current sales tax on dry-cleaning, and co-payments from petitioners participating in the cleanup program. Disbursements consist primarily of payments to the program's independent contractors for site assessment and remediation and program administration costs. DSCA Fund receipts and disbursements for the FY 2021-22 and for the life of the DSCA Program are shown in Table II--4.

Table II-4. DSCA Fund through Fiscal Year 2021-22

Receipts	FY 2	2021-22	Dur	ation of Program
Solvent Tax Revenue	\$	62,489.56	\$	12,482,991.89
Sales Tax Revenue	\$	7,766,731.11	\$	153,768,350.28
Petitioner Payments	\$	116,916.32	\$	2,160,803.86
Miscellaneous	\$	23,386.96	\$	195,051.93
Rebate	\$	0	\$	28,870.11
Interest	\$	0	\$	7,522,262.17
TOTAL	\$	7,969,523.95	\$	176,158,330.24
<u>Disbursements</u>				
Dept. of Revenue ¹	\$	0	\$	57,272.02
Petitioner Reimbursements	\$	0	\$	1,963,993.23
Contracts	\$	5,835,117.02	\$	126,091,046.97
Well Permit Fees	\$	80,500.00	\$	731,590.00
Hazardous Waste Fees	\$	86,975.00	\$	1,886,828.41
Transfer to Inactive Hazardous Sites	\$	0	\$	400,000.00
Transfer to Green Square Project	\$	0	\$	1,291,035.00
Transfer – Budget Shortfall	\$	0	\$	6,475,812.93
DEQ Administration	\$	1,511,656.44	\$	23,539,040.05
TOTAL	\$	7,514,248.46	\$	162,436,618.61
Fund Balance			\$	13,721,711.63
Funds Encumbered in Con	tracts		\$	11,280,615.78

¹ Represents the actual amount charged by the N.C. Department of Revenue for its expenses. The Department of Revenue is authorized by DSCA to charge no more than \$125,000 per year.

2. Estimated Future Assessment and Remediation Expenditures

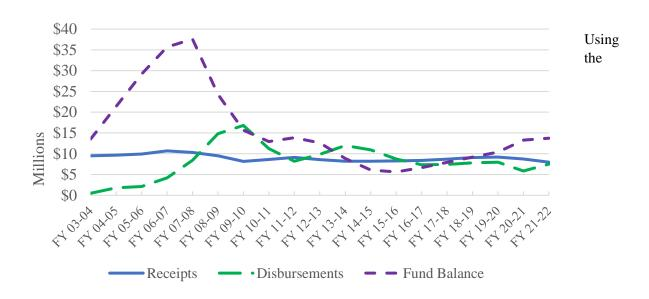
During FY 2021-22, fund expenditures directly related to the implementation of DSCA increased slightly from the previous fiscal year (see DSCA-Related Disbursements in Table II--5 and Figure 2). As the fund balance continues to decrease, the program continues to implement control measures to ensure that funds are available to address sites that pose greater potential risks. The DSCA Program closely monitors expenditures to ensure adequate funding is maintained to assess all sites, perform mitigation and remediation activities when needed, and move sites toward closure. Site work expenditures have reduced the fund balance from its peak of \$37.6 million in 2008 to a low of \$5.6 million in 2016. DSCA Fund receipts for the past thirteen years have been relatively stable, ranging between approximately \$8 million and \$9 million per year. The total FY 2021-22 receipts from the solvent tax, sales and use tax, and petitioner payments dropped 9.6% from the FY2020-21 receipts, compared with 5% the previous fiscal year. The drop in receipts is attributed to the decline of the dry-cleaning industry during the pandemic. Due to the ongoing impacts of the pandemic on the dry-cleaning industry, including business closures, the DSCA Fund receipts for FY 2022-23 are expected to be significantly lower than FY 2021-22.

Table II-5. Historic DSCA Fund Statistics

Fiscal Year	Receipts	Total Disbursements	DSCA-Related Disbursements	Fund Balance
FY 03-04	9,487,233.94	489,024.96	489,024.96	13,547,987.50
FY 04-05	9,660,612.84	1,806,911.93	1,806,911.93	21,401,688.41
FY 05-06	9,913,615.29	2,126,835.62	2,126,835.62	29,188,468.08
FY 06-07	10,687,669.06	4,184,051.63	4,184,051.63	35,692,085.50
FY 07-08	10,307,477.83	8,413,240.75	8,413,240.75	37,586,322.59
FY 08-09*	9,513,473.12	22,818,089.84	14,803,890.84	24,281,705.87
FY 09-10*	8,147,167.40	16,812,337.01	16,808,702.01	15,658,644.76
FY 10-11*	8,627,803.92	11,371,154.52	11,222,140.59	12,915,294.16
FY 11-12	9,124,256.44	8,208,478.47	8,208,478.47	13,859,866.72
FY 12-13	8,580,621.94	9,835,705.15	9,835,705.15	12,604,783.26
FY 13-14	8,190,699.90	11,958,967.35	11,958,967.35	8,836,516.06
FY 14-15	8,181,706.31	10,939,433.40	10,939,433.40	6,078,788.97
FY 15-16	8,284,815.52	8,741,519.44	8,741,519.44	5,622,085.05
FY 16-17	8,393,644.71	7,349,688.20	7,349,688.20	6,666,041.56
FY 17-18	8,681,394.03	7,429,454.53	7,429,454.53	7,917,981.06
FY 18-19	9,063,204.11	7,801,661.38	7,801,661.38	9,179,523.79
FY 19-20	9,180,783.26	7,970,265.54	7,970,265.54	10,390,041.51
FY 20-21	8,717,494.34	5,841,099.71	5,841,099.71	13,266,436.14
FY 21-22	7,969,523.95	7,514,248.46	7,514,248.46	13,721,711.63

^{*} Difference in total disbursements and DSCA-related disbursements due to non- DSCA-related fund transfers.

Table II-6. DSCA Fund Trends



DSCA Program's state-lead cleanup costs and national estimates of total average costs to clean up contaminated dry-cleaning sites, the program can project the estimated costs to address the sites currently certified in the DSCA Program. Using an estimated average total cleanup cost of \$500,000 per site, it will take more than \$248 million (not including DEQ's administrative costs) to address the 496 sites that have been certified in the program. Based on data from the N.C. Department of Labor, there are at least 2,000 active and abandoned dry-cleaning facilities in the state. Investigations performed across the nation indicate that contamination is present in at least 75 percent of all dry-cleaning operations. Applying this percentage to the number of current and former facilities in North Carolina, a total of 1,500 contaminated sites may be present, equaling an estimated \$750 million in cleanup costs. If only 50 percent of these contaminated sites are accepted into the DSCA Program, the projected total cleanup cost (adjusted for inflation) would be approximately \$350 million.

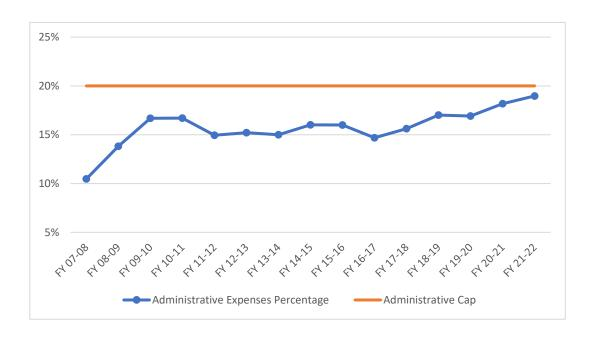
E. DSCA Administrative Costs

According to DSCA, up to 20 percent of annual revenues deposited into the fund may be used by DEQ and the North Carolina Attorney General's Office to administer the program. The administrative costs-to-B.revenue ratio has been relatively steady, fluctuating between 17 and 19 percent since FY 2018-19, and is shown in Figure II--3. The current administrative cost-to-revenue ratio is at 18.9 percent and is expected to slightly increase in the coming fiscal year. The dry-cleaning industry is declining in general and is accelerated with the pandemic. As the DSCA fund revenues decrease because of a decrease in receipts, the administrative costs-to-revenue ratio may continue to increase as it has in FY 21-22. If the 20 percent of annual revenues to administer the program is not adequate in the future, a legislative change to increase the administrative percentage may be necessary.

Figure II-2 DSCA Administrative Expenses

Hazardous Waste Legislative Report Financials

July 1, 2021 to June 30, 2022



F. Actions to Ensure Fund Solvency

Between 2008 and 2011, the increased expenditures on-site cleanups substantially reduced the fund balance (Figure 2). The program continues to experience an increase in the number of sites petitioning into the cleanup program, along with an increase in vapor intrusion-related assessment and mitigation. As demonstrated during previous years, the program continues to closely monitor and adjust expenditures to ensure that funds are available to address certified sites. The DSCA Program's prioritization strategy ensures that sites requiring remediation are addressed in priority order while maintaining fund solvency.

As noted above, total collections for FY 2021-22 were approximately \$7.8 million. The fund has a balance of approximately \$13.7 million, with contract monies encumbered or pending encumbrance totaling \$11.37 million. The DSCA Fund is solvent.

Due to the impact of the COVID-19 pandemic on the dry-cleaning industry, receipts to the DSCA Fund are anticipated to be significantly reduced in FY 2022-23. The DSCA Program implements measures to closely monitor expenditures and prioritize spending at identified dry-cleaning contaminated sites to ensure that potentially reduced funds are sufficient to address risk to human health and safety.

The DSCA Program is entirely receipt funded by taxes on dry-cleaning solvents and the dry-cleaning related sales and use tax. These taxes are appropriately used to assess and remediate dry-cleaning solvent contamination. Given the DSCA Program's broad support by the dry-cleaning industry and its success in cleaning up contaminated dry-cleaning sites, mitigating risks and preventing future releases, legislation was signed Nov. 1, 2019, to extend the program and the funding for an additional 10 years. The sunset date for the DSCA Program is now Jan.1, 2032. The dry-cleaning solvent tax was extended to Jan. 1, 2030, and the sales and use tax transfer was extended to July 1, 2030.

The DSCA Program provides a cost-effective means of protecting the public and the environment from risks posed by dry-cleaning solvent contamination and provides property owners and dry cleaners the opportunity to allow site contamination to be remediated at costs that they can afford.

Chapter III: Hazardous Waste Program

A. Executive Summary

This annual report describes the activities of North Carolina's Hazardous Waste Management Program, Resident Inspector Program, and Mercury Switch Removal Program from July 1, 2021, through June 30, 2022. It is prepared pursuant to N.C.G.S. 130A-294(i) and is presented to the General Assembly and its Fiscal Research Division.

North Carolina's Hazardous Waste Management Program protects human health and the environment from the risks presented by the potential mismanagement of hazardous waste.

- Hazardous waste received by the nine commercial hazardous waste facilities in North Carolina in state FY 2021-22 amounted to 29,746.31 tons. The hazardous waste received data is from the Resident Inspector Program.
- Hazardous waste generated by businesses and industries in North Carolina in state FY 2021-22 totaled approximately 137,694 tons. Hazardous waste generated data is from the EPA's RCRAInfo database system.
- The number of small-quantity generators decreased while the number of very small-quantity generators increased in FY 2021-22. The quantity of hazardous waste generated by these facilities is not available since there is no regulatory requirement for these facilities to report hazardous waste generated.
- Inspection, compliance assistance, and enforcement activities at hazardous waste facilities resulted in the safe management of an estimated 628 gallons and 66,910 pounds of hazardous waste, 215 gallons and 737,100 pounds of non-hazardous waste, 1,139 gallons of used oil and 1 pound of universal waste.

In addition, the program continues to make significant progress in cleaning up contamination at permitted hazardous waste management facilities. The national goal is for final remedies to be constructed and fully operational at 95 percent of these facilities nationally; although, this does not necessarily mean remediation will have been completed. Currently, in North Carolina, 71 percent of facilities have had a remedy constructed. It is important to note that three (3) additional facilities have been added to the Resource Conservation and Recovery Act (RCRA) universe in FY21-22.

B. Hazardous Waste Management Program

North Carolina was authorized to implement the federal hazardous waste regulatory program in lieu of the EPA in 1980. Federal authorization is the process through which EPA delegates primary program implementation and enforcement responsibility to states while maintaining an oversight role to ensure national consistency.

The federal program, established under the Resource Conservation and Recovery Act Subtitle C, regulates the generation, transport, treatment, storage, disposal, and recycling of hazardous waste. The program also governs the environmental remediation of hazardous waste treatment, storage, and disposal facilities that have been contaminated by prior waste management activities. The North Carolina hazardous waste program is administered and enforced by DEQ's Division of Waste Management's Hazardous Waste Section.

1. Hazardous Waste Generation, Management, and Remediation

Generation

Hazardous waste is defined as industrial material destined for disposal or recycling that may be ignitable, corrosive, reactive, and/or toxic and, as such, poses a risk to human health and the

environment if improperly managed. The comprehensive hazardous waste generation data is available biennially through RCRA Info (see Information Management Section).

In state FY 2021-22, there were approximately 403 (as of January 9, 2023, source RCRAInfo) North Carolina large quantity generators¹. The amount of waste generated in FY 2021-22 was approximately 137,694 tons.

In state FY 2021-22, there were approximately 1,740 (as of January 9, 2023) small quantity generators² in North Carolina and 5,722 (as of January 9, 2023) very small quantity generators³. These generators are subject to reduced reporting and regulatory requirements because they are often small businesses for whom periodic reporting could be overly burdensome. They are also subject to reduced reporting because the amounts of waste generated at each site are less likely to present significant risks to human health and the environment. However, these facilities collectively generate a significant amount of hazardous waste that must be managed properly and in compliance with applicable rules. Significant resources are devoted to technical assistance, outreach, and compliance activities at these facilities. Staff conducts compliance assistance visits or other types of inspections as a way of outreach to help facilities with the RCRA hazardous waste regulations.

Management

Comprehensive hazardous waste generation data is available biennially. In state FY 2021-22, North Carolina's nine commercial hazardous waste facilities⁴ received and processed 29,746.31 tons of hazardous waste from offsite generators.

Remediation

There are 71 active hazardous waste treatment, storage, disposal, and corrective action facilities in North Carolina. They are permitted RCRA facilities. Each facility is governed by a permit, an enforceable order, or another operational control mechanism for the management and/or remediation of hazardous waste.

There are 86 facilities (3 new facilities added this year) subject to the RCRA Corrective Action Program, which addresses the remediation of environmental contamination at permitted hazardous waste facilities. These 85 facilities are sites with waste releases that must be remediated and include Federal Hazardous and Solid Waste Amendments-only sites that are no longer active facilities but have permits to remedy past releases. The Hazardous Waste Program tracks the remediation progress at these sites using five environmental indicators:

- Human exposure controlled
- Groundwater contamination controlled
- Cleanup remedy constructed
- Ready for Anticipated Use
- Remedy completed

¹Large quantity generators generate any of the following amounts in a calendar month: greater than or equal to 1,000 kg of non-acute hazardous waste, or greater than 1 kg of acute hazardous waste, or greater than 100 kg of any residue from a cleanup of acute hazardous waste.

² Small quantity generators generate any of the following amounts in a calendar month: greater than 100 kg but less than 1,000 kg of non-acute hazardous waste, and less than or equal to 1 kg of acute hazardous waste, and less than or equal to 100 kg of any residue from a cleanup of acute hazardous waste.

³ Very small quantity generators generate less than or equal to the following amounts in a calendar month: 100 kg or non-acute hazardous waste, and 1 kg of acute hazardous waste, and 100 kg of any residue from a cleanup of acute hazardous waste.

⁴ Commercial hazardous waste facilities are permitted facilities that receive hazardous waste from off- site generators and store, treat, and dispose of hazardous waste.

The program continues to make significant progress in overseeing the remediation of contamination at permitted hazardous waste management facilities. The national goal is for 95 percent of these facilities to meet three EPA environmental indicator priorities. Currently, in North Carolina, 97 percent of facilities have human exposure controlled, 92 percent have groundwater contamination controlled and 71 percent have a remedy constructed. It is important to note that beginning this fiscal year EPA has granted states the ability to add sites to the RCRA Corrective Action Universe, which reflects lower completion percentages in comparison with previous years. In addition, EPA set goals of 32 percent of the facilities completing all remediation and identifying facilities that are Ready for Anticipated Use (RAU CA800). Currently, 28 percent of North Carolina facilities have all hazardous waste remediation completed.

The Hazardous Waste Section summary of corrective action at RCRA facilities is summarized in the below table.

Table III-1 Corrective Action at RCRA facilities

RCRA Corrective Action Universe Tracking	CA050 Assessments	CA725 Human Exposures Controlled	CA750 Groundwater Releases Controlled	CA550 Remedy Construction	CA800 Ready for Reuse**	CA900/999 Performance Standards Attained	
FY 21-22 Accomplishments	1	0	0	0	2	4	
Total Accomplishments through FY21-22	84	83	79	61	14	24	
State % Final (Cumulative / Baseline)	98%	97%	92%	71%	16%	28%	
*The universe of current Corrective Action facilities is 86. Three added in FY-21-22 **this code is not equivalent to a no further action decision or final cleanup of a facility							

Strategy to achieve the goals listed above:

The Facility Management Branch (FMB) evaluates and projects these goals for the FY 2021-22 multiple times per year: during the EPA Work Plan development stage, at the EPA End-of-Year Reporting stage, at each review, and during the regular supervisor/employee meetings. Facilities that have not met the Human Exposures Controlled and Groundwater Contamination Controlled projections have been evaluated and have been notified concerning information needed to meet the goals, including the newly permitted facilities.

The Remedy Constructed indicator is very dependent on the facility, not necessarily the Hazardous Waste Project Manager. The facility team needs to have done a sufficient job assessing the contamination before they can propose and implement what could be considered a final remedy. One needs to remember that fully assessing groundwater contamination and remediating groundwater contamination is not an easy or inexpensive proposition. The Remedy Constructed goal required extensive discussions between the FMB and facilities to identify and approve remedies that are

protective of human health and the environment and meet the appropriate media standards. The selection of the proper remedy and implementation of the remedy may require a large investment of time and money at each facility. For the FMB to meet the goal of 95 percent, no more than four facilities can miss the goal. EPA is aware that it is unlikely that the branch will meet the 95 percent Construction Complete goal. However, the FMB continues working to meet these goals.

The FMB continues to evaluate facilities that appear to have the necessary elements required for the RAU CA800. Once evaluated and a positive RAU CA800 is determined, the proper forms will be completed.

To meet the All RCRA Remediation Complete goal, a facility must meet the appropriate clean-up standards for all media: soil, groundwater, surface water, and air. Typically, groundwater cleanup is a multi-decade process, depending on the constituents and concentrations that need to be remediated. However, the Risk-Based Remediation of Industrial Sites legislation enacted through Session Law 2011-186 and revised by Session Law 2015-286 allows for a risk-based approach to the soil, groundwater, and air standards as long as the remedy still provides for the protection of human health and the environment.

2. Compliance and Enforcement

The Hazardous Waste Program is responsible for implementing inspection, compliance, and enforcement activities. The environmental benefits achieved through compliance and enforcement activities are identified each year to measure the overall success of the program in meeting environmental goals. During FY 2021-22, the Section's actions ensured the safe management of an estimated 628 gallons and 66,910 pounds of hazardous waste, 215 gallons and 737,100 pounds of non-hazardous waste, 1,139 gallons of used oil and 1 pound of universal waste, which otherwise may have been mismanaged. These actions also ensured the protection of staff at affected facilities, emergency responders, nearby general public, and environmental receptors who could have been adversely affected by mismanaged waste.

3. Information Management

Comprehensive information about North Carolina's hazardous waste facilities is entered and stored in the national hazardous waste database known as Resource Conservation and Recovery Act Information (RCRAInfo) a system that gives EPA and state environmental staff access to RCRA and Biennial Report information. The RCRAInfo database was developed by the EPA and the states, and it is managed by the EPA. RCRAInfo contains comprehensive information on facilities that generate and/or manage hazardous waste in the state as well as all the Hazardous Waste Section's activities affecting these facilities. RCRARep is an EPA computer system developed by EPA Region 1 and designed for read-only programmatic use. To view environmental information for specific hazardous waste sites in North Carolina, visit https://enviro.epa.gov/. For details about the DEQ Division of Waste Management and its Hazardous Waste Section, visit the division's website: https://deq.nc.gov/about/divisions/waste-management/hw.

4. Hazardous Waste Program Development

The Hazardous Waste Program will continue to ensure safe hazardous waste management in North Carolina by:

• Supporting opportunities for waste minimization, including source reduction and recycling, as well as supporting annual generator workshops that educate hazardous waste generators about hazardous waste regulations to help these generators achieve and maintain compliance.

- Maintaining a variety of easily accessible online guidance documents to educate all generators about hazardous waste regulations that help them achieve and maintain compliance. Visit the Section's Guidance Documents website: https://deq.nc.gov/about/divisions/waste-management/hw/technical-assistance-education-guidance/documents.
- Continuing to seek EPA authorization to maintain the Section's authority to implement the federal program.
- Maintaining high-quality hazardous waste data for hazardous waste trend analysis and sound
 decision-making. Utilizing the EPA's RCRA Integrated Targeted Assistant online dashboard that
 incorporates the Section's data to identify potential at-risk facilities.
- Participating in the EPA rulemaking process. Examples include the automatic incorporation of the Modernizing Ignitable Liquids Determination rule (effective on the federal level and in North Carolina on September 8, 2020.

5. Hazardous Waste Reduction Initiatives

The Hazardous Waste Section promotes waste minimization, including source reduction and recycling in all its programs. Some of these activities include:

- Incorporating pollution prevention and sustainable materials management training into annual generator workshops, industry meetings, and enforcement settlement negotiations.
- Reviewing facility requests for alternative management practices for hazardous waste (use/reuse, reclamation, substitution, reclassification, and delisting).
- Ensuring that generators continue to develop programs to minimize or reduce the volume and quantity or toxicity of hazardous waste when staff conducts compliance assistance visits and during facility inspections.

6. Cost of Hazardous Waste Management Program

Table III-2 Hazardous Waste Legislative Report Financials

July 1, 2021 to June 30, 2022

	Receipts	Appropriations	Federal	TOTALS
Salary and Fringe	\$2,627,638.43	0.00	\$1,816,848.85	\$4,444,487.28
Purchased Services	\$161,454.27	0.00	\$199,559.21	\$361,013.48
Supplies	\$8,289.34	0.00	\$4,434.23	\$12,723.57
Property Plant and Equipment	\$5,262.08	0.00	\$67.85	\$5,329.93
Other Expenses and Adjustments	\$45,463.88	0.00	\$185,876.58	\$231,340.46
Intragovernmental Transfers	\$0.00	0.00	\$0.00	\$0.00
TOTALS	\$2,848,108.00	0.00	\$2,206,786.72	\$5,054,894.72

C. Resident Inspector Program

1. Executive Summary

The Resident Inspector Program has been operating for more than 25 years and is administered by the DEQ, Division of Waste Management, Hazardous Waste Section. The program uses a multimedia approach during required regulatory inspections involving hazardous waste management and treatment requirements, workplace safety, air emissions requirements, and wastewater treatment and discharge requirements. Resident inspectors also evaluate commercial hazardous waste facilities for potential violations in other regulatory areas, such as the North Carolina Department of Labor's Occupational Safety and Health Act and the North Carolina Department of Transportation's hazardous materials transportation regulations. The program inspected the state's nine permitted commercial hazardous waste treatment, storage, and disposal facilities during this period. For FY 2021-22, the Resident Inspector Program operated with a staff of 3.5 positions paid from the fund. The program's operating fee-based budget collected \$421,570.40 and program expenses totaled \$469,345.59 Program staff conducted 435 multi-media inspections with three notices of violation.

2. Program Description

The Resident Inspector Program was established "... to enhance the ability of the department to protect public health and the environment by providing the department with the authority and resources necessary to maintain a rigorous inspection and enforcement program at commercial hazardous waste facilities" [G.S. 130A-295.02(f)]. The program monitors all aspects of commercial hazardous waste facilities in North Carolina, provides facility support through assistance and education, assures compliance with laws and rules administered by NCDEQ, and may include enforcement of laws or rules administered by any other state agency through a memorandum of agreement.

The Resident Inspector Program is part of the Hazardous Waste Section's Compliance Branch. For FY 2021-22, the program was comprised of three resident inspector positions, one administrative

assistant, and one (half-time) program supervisor.

During FY 2021-22, Resident Inspector Program staff conducted 435 multimedia inspections at North Carolina's nine commercial hazardous waste treatment and storage and disposal facilities. This performance exceeded the statute-mandated minimum of 432 inspections. [See Table III--1 for details.]

3. Program Funding

The Resident Inspector Program is intended to be funded solely by fees collected from commercial hazardous waste facilities [G.S. 130A-295.02(h)]. These fees are based on each facility's category ranking and the volume (tons) of hazardous waste received. For FY 2021-22, facility ranking fees totaled \$287,712same and tonnage fees (\$4.50 per ton) equaled \$133,858.40. [See Table III--1.] The program's expenses totaled \$469,345.59.

4. Program Results

Resident inspectors offer compliance assistance routinely – often in the form of education, technical assistance, and recommendations or comments during the site visits. Since the inspectors visit these facilities at least twice a month, they become familiar with facility management, operations, and site conditions. Inspection rates are based on facility ranking, which is based on the facility's size, what type of treatment they do, what type of waste they manage and how much, their enforcement history, their locations, and what reclamation they may conduct.

Resident inspectors visit these sites two to eight times per month, depending on the facility's ranking. Resident inspectors can easily identify potential problem areas and work with the facility toward a permanent solution. If a facility begins to have operational or compliance problems, the inspector reviews these problem areas during each visit to provide assistance and keep the facility's compliance awareness high. Inspectors communicate frequently with facility management and front-line workers to address conditions or behaviors before they become a compliance issue.

The inspectors also communicate to clarify permit conditions and current regulatory requirements and explain the reasons for the requirements as well as the potential risks and costs of noncompliance. During the past fiscal year, resident inspectors issued three notices of violation. [See Table III--1 for details.]

The Resident Inspector Program staff members continue to provide rigorous oversight of commercial hazardous waste facilities in the state. The staff constantly seeks new approaches and initiatives to ensure that commercial hazardous waste facilities can protect public health and the environment. The Resident Inspector Program staff has also worked with the commercial facilities to maintain compliance during times of economic challenge. Economic pressures can cause hazardous waste facilities to operate with fewer staff members and provide employees with less training. All of these factors can lead to non-compliance. The Resident Inspector Program continues to work toward a high level of compliance at the commercial hazardous waste facilities in North Carolina through facility education, technical assistance, and regulatory oversight activities.

Table III-3. Resident Inspector Program Commercial Hazardous Waste Facilities' Data FY 2021-22

COMMERCIAL TREATMENT/ STORAGE/ DISPOSAL FACILITY	Facility Ranking	Minimum Number of Inspections	Actual Number Inspections Conducted	HW Tons Received FY2020- 21	HW Tons Received FY 2021 22	Notices of Deficiency Issued	Notices of Violation Issued	Compliance Orders Issued
CLEAN HARBORS	3	72	72	3711.98	3855.83	0	0	0
Clean Earth/DART	4	96	97	9912	4705	0	2	0
Republic/ECOFLO	3	72	74	8773.15	9348.51	0	0	0
Univar/NEXEO SOLUTIONS	2	48	49	12117	9308	0	0	0
SK-ARCHDALE	1	24	24	56.6	44.43	0	0	0
SK- CHARLOTTE	1	24	24	4.2	5.26	0	1	0
SK-RALEIGH	1	24	24	17.14	17.6	0	0	0
SK-ST. PAULS	1	24	24	23.5	24.87	0	0	0
VEOLIA E. S.	2	48	48	1796.77	2436.81	0	0	0
TOTAL		432	435	36,412.34	29,746.31	0	3	0

D. Mercury Switch Removal Program

1. Executive Summary

The Mercury Switch Removal Program (MSR Program) has been operating for 17 years and is administered by the NCDEQ's Division of Waste Management's Hazardous Waste Section. The program continues to inspect the end-of-life vehicle dismantling, crushing, and shredding facilities. For FY 2021-22, the Mercury Switch Removal Program operated with a staff equivalent to approximately 3.5 positions supplied by the Hazardous Waste Section's Compliance Branch. The program's operating budget is funded by fees collected as part of the N.C. Department of Transportation's application for a certificate of vehicle title fee.

The program's total operating costs this year were \$521,415.21. Those costs include switch reimbursements of \$5 for every mercury switch removed and recycled or disposed of as RCRA "Universal Waste." A total of \$33,685 was disbursed to the dismantlers, crushers, and shredders for mercury switch reimbursements. Program staff conducted 82 inspections during FY 2021-22 to determine compliance with state and federal RCRA regulations. One notice of violation or notices of deficiency was issued.

2. Program Description

Through S.L. 2005-384, as amended by S.L. 2007-142, the General Assembly acted to reduce the amount of mercury entering the state's environment. As stated in G.S. 130A-310.51, the purpose of the program is to reduce the quantity of mercury released into the environment by removing mercury switches from end-of-life vehicles and creating a removal, collection, and recovery program for those switches. The mercury switches control convenience lighting in the trunk and under the hood. Specifically, the law requires all vehicle dismantlers, vehicle recyclers, vehicle crushers and/or

vehicle scrap processors to remove, collect and recover mercury switches contained in end-of-life vehicles prior to crushing, shredding, or smelting the vehicles.

To ensure compliance with requirements established in G.S. 130A-310.50 through 310.55, NCDEQ's DWM's Hazardous Waste Section created the MSR Program, which is coordinated through the Section's Compliance Branch.

During FY 2021-22, the MSR Program inspectors conducted 82 inspections in North Carolina. The site visits are used to evaluate whether the facility was subject to the law and acquaint those regulated facility operators with the legislative requirements. Additional compliance assistance was provided by the inspectors, as needed, regarding the MSR Program and other RCRA and Clean Water Act regulated requirements.

In accordance with the National Vehicle Mercury Switch Removal Program (NVMSRP), North Carolina's MSR Program receives support from a corporation, End-of-Life Vehicle Solutions (ELVS), which was formed by and represents the major automobile manufacturers. ELVS provides the following support to North Carolina's vehicle dismantlers/recyclers, vehicle crushers, and scrap processing facilities:

- Educational materials regarding mercury switch removal, guidance on which vehicles contain mercury switches, and instructions on how to locate, identify and remove mercury switches.
- U.S. Department of Transportation (DOT) appropriate storage/shipping containers, including. applicable labeling and shipping documents necessary for the shipment of the mercury switches
- Transportation of the mercury switches in a timely fashion to an RCRA-permitted mercury recycling/disposal facility.
- Recycling of the mercury switches by a qualified mercury retort facility or, when recycling is not feasible, for the proper disposal of the mercury switches at an RCRA-permitted disposal facility.
- Indemnification from liability for participating vehicle dismantlers, scrap processing facilities, vehicle crushers, and others once mercury switches are collected by the ELVS contractor.

With this level of support from automobile manufacturers, dismantlers/recyclers, vehicle crushers, and scrap processing facilities can effectively remove the mercury switches from end-of-life vehicles before crushing, shredding, or smelting them.

When the switches are removed from the vehicles, they are placed in the supplied DOT container, which is labeled with the date the first switch was placed in the container and with the words "Universal Waste – Mercury-Containing Equipment." When the container is full, with a maximum of 454 switches per container, or the date on the container approaches one year, the container is shipped to the ELVS-contracted receiving facility (shipping is paid for by ELVS). ELVS continues to provide new containers and supplies as needed.

3. Program Funding

The MSR Program was funded by fees collected as part of the DOT fee for the application of a vehicle title certificate. Twenty cents of each \$40-per-vehicle certificate of title fee is now given to the Division of Waste Management for this program. (Formerly, fifty cents of each fee went to the now-defunct Mercury Pollution Prevention Trust Fund). Under G.S. 130A-310.54(b)(1) and (b1), the Mercury Pollution Prevention Fund, in part, reimburses the MSR Program with

• \$5 for each mercury switch removed and properly recycled or disposed of via the NVMSRP,

paid to a vehicle crusher, vehicle dismantler, vehicle recycler, or scrap vehicle processing facility; and costs incurred by the department to administer the program.

Operationally, the funding provided for approximately 3.5 full-time equivalent positions, travel, and equipment expenses plus mercury switch removal reimbursement payments. Program duties are, on a part-time basis, spread among these staff and others, including a chemist and supervisor. FY 2021-22 revenues were approximately \$483,194.90. Reimbursement paid to the vehicle dismantlers/recyclers, vehicle crushers, or scrap processing facilities, for removal of the mercury switches with proper recovery and disposal (\$5 per switch) totaled \$33,685 and total administrative costs totaled \$487,730.21. The fund balance did not see a net increase due to changes in legislation for the fiscal year.

4. Program Results

As directed by ELVS, the contracted facility receiving the collected mercury switches supplies data to the MSR Program detailing the number of switches received, the date the switches were received, and the name and location of the facility that shipped the switches (dismantler, crusher, shredder, etc.).

For FY 2021-22, 6,724 mercury switches were removed from vehicles and received by the ELVS contractor from North Carolina vehicle dismantlers/recyclers, vehicle crushers, and scrap processing facilities. This waste is managed as a universal waste. A total of 14.79 pounds of mercury (from the 6,724 switches) was prevented from being released into the environment in North Carolina as a result of mercury switches being removed from vehicles this year.

Table III-4 Mercury Switch Removal Program Summary of Data 2012-2022

Calendar Year	Switches Collected	Pounds Collected	North Carolina National Rank
2022	6,724	14.79	
2021	7,192	15.82	
2020	9,417	20.72	3 rd
2019	8,927	19.64	5 th
2018	12,020	26.45	4 th
2017	12,180	26.80	4 th
2016	12,470	27.44	4 th
2015	30,381	66.84	2 nd
2014	38,479	84.66	2 nd
2013	39,195	86.24	2 nd
2012	49,561	109.05	2 nd
2006-11	289,636	637.26	
TOTAL (2006-22)	516,182	1135.71 lbs.	

In the 17 years, this program has been in place, a total of 1135.71 pounds of mercury has been prevented from being released into North Carolina's environment from metal processing and smelting of scrap vehicles. North Carolina's national rank is calculated based on the mercury recovery performance ratio. This is calculated by dividing the number of mercury switches received by the ELVS Federal program contractor from North Carolina for the fiscal year, by the number of mercury switches available for removal in North Carolina for that same period. The same calculations are made using the total national switch collection and availability, allowing ELVS to rank the state programs.

S.L. 2017-57 was rewritten to change the sunset date of the Mercury Switch program from June 30, 2017, to June 30, 2031, by repealing Part 6 of Article 9 of Chapter 130A of the General Statutes. The law also ended the transfer of funds into the Mercury Pollution Prevention Fund from the N.C. Highway Fund, removed most of the dollars from the fund and transferred all remaining funds to the NCDEQ, Division of Waste Management. All activities of the program in North Carolina, including education, assistance, inspections, and switch reimbursements, will cease as of June 30, 2031.

Chapter IV: Inactive Hazardous Sites

A. Executive Summary

The N.C. General Assembly created the Inactive Hazardous Sites Program in the Department of Environmental Quality's (DEQ) Division of Waste Management (the division) to identify, investigate and clean up properties contaminated with hazardous substances. The program also manages the assessment and cleanup of old pre-regulatory landfill sites that have environmental contamination and predate modern hazardous and solid waste landfill standards designed to prevent contamination. This report satisfies the requirements, set out in G.S. 130A-310.10, for an annual report to the General Assembly.

To date, a total of 3293 chemical spill or disposal sites and old, unlined dumps or landfills (pre-regulatory) have been cataloged in North Carolina. Of this number, 2605 still require work to address public health or environmental hazards.

Of the 2605 remaining open cases, 631 are old, unlined landfills that predate solid and hazardous waste permitting laws. By state law, approximately 45 percent of the proceeds of a statewide solid waste disposal tax is directed to address contamination at these pre-regulatory landfills. The division contracts with private firms to assess and remedy the contamination at pre-regulatory landfill sites.

The Inactive Hazardous Sites Cleanup Fund (Fund) receives an annual \$400,000 appropriation to address the non-landfill inactive hazardous waste sites. At the end of FY 2021-22, the uncommitted cash balance of the fund was \$4,869.03.

The following provides the status of sites cataloged by the Inactive Hazardous Sites Program.

Catalog of Contaminated Sites:

Total Number of Inactive Hazardous Sites Cataloged	3293
Chemical Spill or Disposal Sites	2630
Pre-Regulatory Landfills	663
Total Number of Sites Requiring No Further Action	688
Chemical Spill or Disposal Sites	656
Pre-Regulatory Landfill Sites	32
Remaining Open Sites	2605
Chemical Spill or Disposal Sites	1974
Pre-Regulatory Landfills	631

Program Activities Completed or Ongoing During FY 2021-22:

Chemical Spill or Disposal Sites:	
Oversight of Responsible Party Cleanup Actions - Total	268
Registered Environmental Consultant (REC)-Supervised Remedial Actions	105
Staff-Supervised Remedial Actions under Administrative Agreements	69
Additional Staff-Supervised Owner/Responsible Party Actions	66
Spill Response Actions	28
Inactive Hazardous Sites Cleanup Fund Actions	
Contaminated Site Assessments or Abatement Actions Completed or Ongoing	13
Sites With Homes Provided Alternate Water or Treatment Systems Maintained	5
Testing Conducted by Staff	
Water Supply Wells Sampled at Non-Landfill Sites	0
Sites with Other Testing (soils, surface water)	3
New Site Screenings	
Sites Screened	57
Sites Added to Inventory	43
Sites Reopened	0
Sites Evaluated for No Further Action (NFA) Status	
Sites Evaluated	20
NFAs Granted for Entire Site	11
Pre-Regulatory Landfill Sites:	
Remedial Investigation Ongoing	30
Remedial Investigation Completed	3
Local Government Assessments Ongoing	10
Remedial Design Ongoing	37
Remedial Design Completed	3
Remedial Action Ongoing	3 5 3 3
Remedial Action Completed	3
No Further Action Assignments	3
New Site Evaluations	0
Homes Provided Alternate Water or Treatment Systems Maintained	9
Number of Water Supply Wells Sampled	73

B. The Inactive Hazardous Sites Inventory and the Inactive Hazardous Waste Sites Priority List

The Division of Waste Management's Inactive Hazardous Sites Branch implements the Inactive Hazardous Sites Response Act of 1987 (IHSRA). The IHSRA requires the division to maintain a catalog of inactive hazardous substance or waste disposal sites. The program has cataloged 2630 chemical spill sites and 663 old unlined landfills. provides a list of sites added to the inventory. A total of 43 new chemical spill sites were added to the inventory of sites in FY 2021-22 (Table IV-1). No chemical spill sites were reopened based on additional evidence of contamination. A total of 688 sites now has all work completed and are assigned "No Further Action" status. Of those, 14 have completed all work and were assigned "No Further Action" status in FY 2021-22. Table IV-2 provides a list of the "No Further Action" sites.

N.C.G.S. 130A-310.2 requires the division to prioritize sites cataloged in the Inactive Hazardous Sites Inventory based on the threat to public health and the environment. Sites are first cataloged in the "Evaluations Pending" category of the Inventory until the division ranks the site based on rules found in 15A NCAC 13C .0200. Once ranked, sites are transferred to the Inactive Hazardous Waste Sites Priority List. The priority list is provided in Appendix B to this report organized in order of the threat to public health and the environment. The purpose of this list is to prioritize full-scale (complete) contaminant remedial actions at sites without responsible parties. The rank or absence of a site on the priority list does not limit the division in conducting abatement actions at sites with immediate hazards.

N.C.G.S. 130A-310.10 requires reporting of the location of each inactive hazardous waste disposal site, the type and number of hazardous substances or waste known or believed to be located at each of these sites, last action taken at each of these sites, and date of the last action. Due to the large number of contaminated sites, most of the sites have not undergone complete assessments needed to provide complete information. Appendix C provides the required supplemental information to the extent available.

Table IV-1 Inactive Hazardous Sites Inventory List of New Sites During FY 2021-22

Chemical Spill/Disposal Sites:

ID Number	Site Name	City	County
NONCD0003197	3M MINERAL - MONCURE	MONCURE	CHATHAM
NONCD0003164	ARDMORE COMMONS	WINSTON-SALEM	FORSYTH
NONCD0003190	ATLANTIC AVE METALS	ROCKY MOUNT	EDGECOMBE
NONCD0003185	AUTO TOP MANUFACTURING	CHARLOTTE	MECKLENBURG
NONCD0003191	BAILEY PROPERTY	RALEIGH	WAKE
NONCD0003184	BANK ST TCE	CHARLOTTE	MECKLENBURG
NONCD0003199	BLYTHE BLVD HOSPITAL PROPERTY	CHARLOTTE	MECKLENBURG
NONCD0001429	CAPE FEAR AUTO	WILMINGTON	NEW HANOVER
NONCD0003195	CENTRAL AVE PESTICIDES AND VOCS	CHARLOTTE	MECKLENBURG
NCD080892441	CHAMPION PRODUCTS INC	CLAYTON	JOHNSTON
NONCD0003192	CHINA GROVE INDUSTRIAL COMPLEX	CHINA GROVE	ROWAN
NONCD0003167	CORMETECH, INC.	KINGS MOUNTAIN	CLEVELAND
NONCD0003179	CRAYTON PRINTING	CHARLOTTE	MECKLENBURG
NONCD0003194	DURHAM MAIN SUBSTATION	DURHAM	DURHAM
NONCD0003183	ELIZABETH AVE PCE	CHARLOTTE	MECKLENBURG
NONCD0003193	FARM CHEMICALS RAEFORD	RAEFORD	HOKE
NONCD0003196	FAULKNER'S GULF GREENSBORO	GREENSBORO	GUILFORD
NONCD0003168	FORMER UNION 76 STATION	RALEIGH	WAKE
NONCD0003174	GRAHAM WWTP DISPOSAL AREA	GRAHAM	ALAMANCE
NONCD0003175	GUARDSMAN CHEMICALS INC	HIGH POINT	GUILFORD
NONCD0003201	HENDERSON LAUNDRY	HENDERSON	VANCE
NONCD0003173	HOOPERS CREEK ROAD VOCS	FLETCHER	HENDERSON
NONCD0003200	INDUSTRIAL DRIVE TCE	WENDELL	WAKE
NONCD0003187	KOURY ENTERPRISES COMPANY LLC	GREENSBORO	GUILFORD
NONCD0003169	LAKEFILL ROAD CONTAMINATION	CHARLOTTE	MECKLENBURG

NONCD0003182	LIBERTY ST METALS	WINSTON SALEM	FORSYTH
NONCD0003178	LUDWIG MUSSER FACILITY	MONROE	UNION
NONCD0003177	MT GILEAD COTTON OIL CO	MOUNT GILEAD	MONTGOMERY
NONCD0003202	N ROXBORO ST PCE	DURHAM	DURHAM
NCR000179606	N&B CO TERMINIX	JAMES CITY	CRAVEN
NONCD0003176	OCEAN HILL COMMERCIAL SITE	COROLLA	CURRITUCK
NCD000613273	PRAXAIR SURFACE TECHNOLOGIES	CHARLOTTE	MECKLENBURG
NONCD0003188	RENFRO CORPORATION	MOUNT AIRY	SURRY
NONCD0003166	ROBB PROPERTIES	RALEIGH	WAKE
NONCD0003170	ROZZELLES FERRY RD PCE	CHARLOTTE	MECKLENBURG
NONCD0003171	SANITARY LAUNDRY	RALEIGH	WAKE
NONCD0003172	SHOWROOM PROPERTIES	HIGH POINT	GUILFORD
NONCD0003163	SOUTH TRYON STREET PCE	CHARLOTTE	MECKLENBURG
NCD986205953	SOUTHWOOD CORPORATION	CHARLOTTE	MECKLENBURG
NONCD0003181	THOMASVILLE PLANT B	THOMASVILLE	DAVIDSON
NONCD0003198	W MARTIN STREET TCE	RALEIGH	WAKE
NONCD0003186	W SOUTH ST TCE	RALEIGH	WAKE
NONCD0003180	WEBB METALS	DALLAS	GASTON

Table IV-2 Inactive Hazardous Sites Inventory List of Sites Assigned No Further Action Status During FY 2021-22

Chemical Spill/Disposal Sites:

ID Number	Site Name	City	County
NONCD0002776	CSX-ROSINDALE	CLARKTON	BLADEN
NONCD0001621	DIXIE YARNS PIEDMONT	BELMONT	GASTON
NONCD0001680	EMERSON LEATHER (FORMER)	HICKORY	CATAWBA
NCD095118212	GENERAL FOAM PLASTICS CORPORATION	TARBORO	EDGECOMBE
NONCD0002718	HWY 98 DIELDRIN CONTAMINATION	BUNN	FRANKLIN
NCD000770487	JOHNSON CONTROLS GLOBE BATTERY	KERNERSVILLE	FORSYTH
NONCD0002848	LOXCREEN	ROXBORO	PERSON
NONCD0002404	RITTER MILLWORKS SHOP	CASTLE HAYNE	NEW HANOVER
NONCD0002451	SCHOONMAKERS-DECORATIVE TIN BUSIN.	WATHA	PENDER
NONCD0003061	URETHANE INNOVATORS INC	NEW BERN	CRAVEN
NONCD0002908	WILMINGTON MATERIALS PLANT #1	WILMINGTON	NEW HANOVER

Pre-Regulatory Landfill Sites:

ID Number	Site Name	City	County
NONCD0000307	AIRPORT LF	WINSTON-SALEM	FORSYTH
NONCD0000311	J.H. WINSTON DUMP	YOUNGSVILLE	FRANKLIN
NONCD0000339	LITTLETON DUMP	LITTLETON	HALIFAX

C. Sites Using the Inactive Hazardous Sites Cleanup Fund

An annual appropriation of \$400,000 is used to address the highest-risk chemical spill sites without responsible parties that can pay for the cleanup. More than 400 sites are confirmed to have no financially viable responsible party available to pay for contaminant testing and cleanup. Of these, almost 90% are identified as higher risk because they are used for residential purposes, have contaminated water supply wells, or have a drinking water source within one-quarter mile of the site. The total number of orphan sites in the entire inventory of sites is unknown and is expected to be a high percentage of the remaining open cases. It is difficult to prove who caused the contaminant releases at these sites. When it is known, those responsible parties are often no longer in business or are financially unsound. Determining whether a responsible party exists (and thus, whether state funds will be needed for assessment and cleanup) most often requires research, inquiry, and sampling. Due to the level of effort required, the division performs responsible party research for sites that are next in priority for action.

The Inactive Hazardous Waste Sites Priority List helps determine priorities for cleanup. Responsible parties

for top-priority sites are encouraged to voluntarily clean up their sites. When a responsible party does not comply with a request and subsequent order to clean up a site, the state must perform the cleanup using the Fund. The demand for state funds to conduct site cleanups depends on two factors: (1) how often responsible parties refuse to comply with orders to conduct cleanup and (2) the risks associated with sites that lack financially viable responsible parties, also known as "orphan" sites.

The Fund is used to (1) address imminent hazard sites; (2) pay for assessment and cleanup when responsible parties do not comply with orders to clean up sites; (3) pay for assessment and cleanup of orphan sites; and (4) pay for preparation of a notice of Inactive Hazardous Substance or Waste Disposal Site if the owner does not comply with orders to record a notice. When a financially viable responsible party exists, the state must attempt to recover its expenditures from the responsible party.

The Inactive Hazardous Sites Cleanup Fund was used to address several sites this year. A summary of the work is provided in Table IV-3.

Table IV-3 Summary of Inactive Hazardous Sites Cleanup Fund Expenditures FY 2021-22.

Site Name	City/ County	Activity	FY 2021-22 Fund Expenditures*
Allen Lane Contaminated Wells	Hillsborough/ Orange	Maintenance of treatment system installed on contaminated residential well.	\$ 3,624.11
Averette Road Solvents	Wake Forest/ Wake	Soil gas testing on residential property to assess potential vapor intrusion risks.	\$ 7,145.48
Bendix Corporation	Salisbury/ Rowan	Soil gas testing on source property to assess potential vapor intrusion risks and downgradient groundwater sampling to assess contamination migration.	\$ 17,398.89
Brekenwood Subdivision	Pleasant Garden/ Guilford	Maintenance of treatment system installed on contaminated residential well.	\$ 2,547.59
Busick Road TCE	Reidsville/ Rockingham	Maintenance of treatment system installed on contaminated residential well.	\$ 2,834.80
Chemical and Solvents	Greensboro/ Guilford	Soil and groundwater teting to assess contaminant levels.	\$ 19,693.01
Cinderella Knitting Mills	Kings Mountain/ Cleveland	Indoor air and groundwater sampling on the source property to monitor contaminant levels. Groundwater, surface water, and sediment sampling to assess environmental conditions on an adjacent municipal park.	\$ 24,664.73

Eastern Car Care (FRMR)			\$ 27,347.15
Kaiser Fluid Technologies	Charlotte/ Mecklenburg	Soil gas testing on residential property to assess potential vapor intrusion risks.	\$ 20,524.13
Kinston Shirt Factory	Kinston/ Lenoir	Soil gas on properties (residences) downgradient of the source property to assess potential vapor intrusion risks and groundwater water testing on a downgradient school to assess contaminant migration.	\$ 10,509.49
Mullinex Grocery	Troy/ Montgomery	Abandon contaminated water supply wells.	\$ 7,851.56
Pantry #219	Sanford/Lee	Soil gas testing on residential property to assess potential vapor intrusion risks and groundwater testing to assess potential contaminant migration.	\$ 26,699.40
Pilot Mills	Raleigh/Wake	Soil gas testing on residential property to assess potential vapor intrusion risks and groundwater testing to assess potential contaminant migration.	\$ 8,362.48
Priddy Property, Winifred	Lawsonville/ Stokes	Maintenance of treatment system installed on contaminated residential well.	\$ 2,508.71
South Tunnel Road Solvents	Asheville/ Buncombe	Groundwater testing to monitor contaminant concentrations.	\$ 6,828.96
Southern Resources Scrap Metal	Charlotte/ Mecklenburg	Soil gas testing to assess potential vapor intrusion risks and surface water testing to assess potential impacts.	\$ 26,740.56
W.E. Garrison Co	Raleigh/Wake	Maintenance of treatment system installed on contaminated residential well.	\$ 2,541.38
Walgreens/Former Glam-O-Rama	New Bern/ Craven	Groundwater testing to assess potential contaminant migration from source property.	\$ 23,886.71
		Alternate (bottled) water provision	\$ 214.45
	<u>'</u>	TOTAL EXPENDITURES	\$241,923.59

^{*}Authorized expenses that were not yet invoiced in FY21-22 = \$256,380.22

D. Pre-Regulatory Landfills

Session Law 2007- 550 established a statewide tax on solid waste disposal, half of which goes to address the hazards posed by landfills that predate federal and state rules on solid waste disposal. The portion of the solid waste disposal tax received by the program may be used only for addressing the pre-regulatory landfill threats. The division received \$11,959,297 in tax revenue in FY 2021-22. Nineteen percent of the tax revenue may be used for administrative expenses. Included in the administrative expense allowance is \$390,670 for administration of the non-pre-regulatory landfill portion of the Inactive Hazardous Sites Program and \$500,000 for programs in the Division's Solid and Hazardous Waste Sections, leaving approximately \$869,556 for administration of the Pre-Regulatory Landfill Program.

The division has cataloged 663 unpermitted, unlined landfills. Initial work at each site involved confirming the location, determining the current use of the property, and identifying the use of surrounding property to help prioritize the sites for action. The list of sites by county are in Appendix D. Based on inspections conducted as part of that work, 80 percent of the sites have been determined to have a water supply source, residence, school, church, day care or park on or within 1,000 feet of the landfill. The division established contracts for contaminant assessment and mitigation of the sites. Using these contracts, the nature and extent of the contamination was defined through testing. A remedy is then designed and implemented to address the exposure risks. The division also provides review and approval of contaminant assessment work being conducted by local governments at these sites and reimburses the cost of that work from the tax proceeds. In FY 2021-22 ten contaminant assessments were being conducted by local governments with division oversight and reimbursement.

FY 2021-22 actions:

- 40 Ongoing remedial investigations, including both PRLF contractors and Local Governments
- 3 Remedial investigations completed
- 37 Ongoing remedial design/actions
- 3 Remedial designs completed
- 5 Ongoing remedial action
- 3 Completed remedial actions
- 3 NFAs issued
- 73 Private water supply wells on or near unpermitted landfills sampled
- 9 Homes provided alternate water supplies or maintenance of treatment systems for wells with unsafe levels of contamination.
- 0 New sites were screened for program qualification and added to inventory.

The assessment and cleanup process is complex. Exposure caused by contaminated water supplies, contaminated vapors entering buildings, methane gas posing explosion risks and exposed wastes on residential property must be addressed. Difficulties can arise in attempting to gain access to affected properties at each site and with illegal dumping during investigation and remedial action activities. PRLF staff coordinate with current property owners to determine the acceptable safe usage of each impacted parcel based on current and planned activities.

In January 2017, the division executed two pilot study contracts with professional engineering firms to implement independent environmental investigations and risk-based cleanup of four sites. The firms were

required to develop effective and stable risk-based remedies in a manner consistent with applicable statues. Work was conducted independently, and the engineering firms under contract certified the quality of work. The division verified compliance before authorizing payment on associated invoices. A final report was drafted, outlining the findings and conclusion of the pilot study.

Pilot Study Sites:

Bostic Refuse Disposal

Bunn Dump

Bostic, Rutherford County
Bunn, Franklin County

Burnt Mill Creek Landfill

Wilmington, New Hanover County
Sims Legion Park Landfill

Gaston, Gaston County

Remedial Investigation Ongoing during FY 21-22:

Burgaw Dump Burgaw, Pender County
Cary Dump Cary, Wake County

City of Fayetteville Landfill Fayetteville, Cumberland County

*Dare County Dump

Denver Landfill

Fishburne Landfill

Greenville City Landfill

Arden, Buncombe County

Greenville, Pitt County

Greenville, Pitt County

Grifton Dump Grifton, Pitt County

*Hillsborough Dump Hillsborough, Orange County Hurley's Dump Biscoe, Montgomery County

Jackson Lake Road LandfillHigh Point, Guilford CountyKnightdale DumpKnightdale, Wake County

*Les Myers Park Landfill Concord, Cabarrus County
Manteo Dump Manteo, Dare County

Miller Street Landfill

Mooresville Dump

Mooresville Landfill

Gastonia, Gaston County

Mooresville, Iredell County

Mooresville, Iredell County

*Mud Creek Dump Henderson ville, Henderson County

N Davidson County Landfill Midway, Davidson County
Old Allegheny County Landfill Sparta, Alleghany County

*Old City of Burlington SW Disposal Burlington, Alamance County
Old Durham County Landfill Durham, Durham County

Old Hickory Landfill
Old Raleigh #9 Landfill
Old Raleigh #5 Landfill
Old Raleigh #8 Landfill
Raleigh, Wake County
Raleigh, Wake County
Raleigh, Wake County

Old Richmond County Landfill Rockingham, Richmond County

*Oxford Dump Oxford, Granville County

*Pilot Mt. Refuse Dump

*Plymouth Refuse Dump

Pond Road Landfill #2

Princeville Dump

*Reidsville Landfill

Pilot Mountain, Surry County
Plymouth, Washington County
Ashville, Buncombe County
Tarboro, Edgecombe County
Reidsville, Rockingham County

*Reidsville Landfill Reidsville, Rockingham County
Rowan County Landfill Salisbury, Rowan County
Southern Pines Dump Southern Pine, Moore County
Swannanoa Landfill Swannanoa, Buncombe County

Waxhaw Dump Waxhaw, Union County
Westgate Park Landfill Cherryville, Gaston County
Winnabow Landfill Winnabow, Brunswick County

*Yadkinville Refuse Disposal Yadkinville, Yadkin County

*Local government sites

Remedial Investigations Completed in FY 2021-22:

Angier Refuse Dump Angier, Harnett County Fishertown Dump Kannapolis, Cabarrus County

Trenton Refuse Disposal Trenton, Jones County

Remedial Design Ongoing during FY 2021-22:

Albemarle Dump Albemarle, Stanley County Beaufort Refuse Dump Beaufort, Carteret, County Belltown Road Dump Belltown, Craven County Bingham Park Landfill Greensboro, Guilford County

Greensboro, Guilford County **Bud Holding Company Landfill** Burnt Mill Creek Landfill Wilmington, New Hanover, County

Concord, Cabarrus County Charlotte Motor Speedway Landfill #1

China Gove Dump China Grove, Rowan County City of Wilson Landfill - 1 Wilson, Wilson County Winston-Salem, Forsyth County City of Winston-Salem Landfill

Clayton Ball Field Landfill Clayton, Johnston County

Danbury Dump Danbury, Stokes County

Durham County Landfill Durham, Durham County E. H. Glass Landfill Greensboro, Guilford County East Wake Landfill Knightdale, Wake County

Edgecombe County Landfill Tarboro, Edgecombe County Elon College Landfill Elon College, Alamance County Fishertown Dump Kannapolis, Cabarrus County Gaston County Landfill Mount Holly, Gaston County Greensboro City Landfill Greensboro, Guilford County

Henderson County Landfill Hendersonville, Henderson County Hickory Grove Road Landfill McAdenville, Gaston County

Hominy Creek Landfill Asheville, Buncombe County

Jacksonville WWTP at Sturgeon City Jacksonville, Onslow County Kinston Demolition Kinston, Lenoir County Monroe Landfill Monroe, Union County

Nash County Landfill Red Oak, Nash County

Old Charlotte/Vanguard Center Charlotte, Mecklenburg County

Old Raleigh #11 – Dorothea Dix Raleigh, Wake County Old Raleigh #4 Landfill Raleigh, Wake County Rocky Knoll School Site Durham, Durham County Sims Legion Park Landfill Gastonia, Gaston County

Stanley Refuse Dump Stanley, Gaston County Statesville Road Landfill Charlotte, Mecklenburg County

Tarboro Landfill Tarboro, Nash County Lincolnton, Lincoln County Tin Mine Landfill

UNC Old Sanitary Landfill Chapel Hill, Orange County

Remedial Design Completed in FY 2021-22:

Franklinton Dump Franklinton, Franklin County Gibsonville Properties Landfill Gibsonville, Alamance County

Stedman Landfill Stedman, Cumberland County

Remedial Action Ongoing During FY 2021-22:

Buncombe Co. Landfill Enka, Buncombe County City of Lumberton Landfill

Gibsonville Properties Landfill

NC Dept of Agriculture Landfill

Reynold's School Road Landfill

Lumberton, Robeson County

Gibsonville, Alamance County

Raleigh, Wake County

Canton, Haywood County

Remedial Action (Construction) Completed in FY 2021-22:

Buncombe Co. Landfill

City of Lumberton Landfill

NC Dept of Agriculture Landfill

Enka, Buncombe County

Lumberton, Robeson County

Raleigh, Wake County

Remedial Action Completed (No Further Action Status) in FY 2021-22:

Cannon Mills Landfill

Hookerton Dump

NC Dept of Agriculture Landfill

Kannapolis, Rowan County

Hookerton, Greene County

Raleigh, Wake County

E. Federal National Priorities List Sites Requiring a State Cost Share

Establishment of a Federal and State Superfund Program

Thousands of contaminated sites exist nationally due to hazardous waste being dumped, left out in the open, or otherwise improperly managed. These sites include manufacturing facilities, processing plants, landfills, and mining sites.

In the late 1970s, toxic waste dumps such as Love Canal and Valley of the Drums received national attention when the public learned about the risks to human health and the environment posed by contaminated sites.

In response, Congress established the Comprehensive Environmental Response, Compensation, and Liability Act (CERCLA) in 1980. Hazard Ranking System (HRS) is established as the principal mechanism for evaluating the environmental hazards of a site.

In 1982, the EPA published the Hazard Ranking System (HRS) as the principal mechanism for evaluating the environmental hazards of a site. HRS is a numerically based screening system that uses information from preliminary investigations to assess the potential threats that sites pose to human health or the environment.

CERCLA, or the "Superfund," allows EPA, working with NCDEQ Division of Waste Management Superfund Section staff, to clean up contaminated sites. It also forces the parties responsible for the contamination to either perform cleanups or reimburse the state government for EPA-led cleanup work. When there is no viable responsible party, Superfund gives EPA and the State of North Carolina 90 percent of the funds needed to clean up contaminated sites. CERCLA makes states responsible for the remaining 10 percent of the cleanup funds needed at these sites.

Goals of the EPA and state Superfund program are to:

- Protect human health and the environment by cleaning up contaminated sites
- Make responsible parties pay for cleanup work
- Involve communities in the Superfund process
- Return Superfund sites to productive use

State Superfund Cost Share Fund (SSCSF)

Session Law 1999-237 Section 15.6 established that the NCDEQ may use available funds, with the approval of the Office of State Budget and Management (OSBM), to provide the 10 percent cost share required for Superfund cleanups on the National Priority List (NPL) sites having no viable responsible party to pay the operating and maintenance costs associated with these Superfund cleanups. These funds may be in addition to those appropriated for this purpose.

The Session Law also required NCDEQ to report to the Environmental Review Commission and the Joint Legislative Commission on Governmental Operations the amount and the source of the funds used.

North Carolina currently has 40 hazardous waste sites out of a nationwide total of 1329 sites on the EPA NPL. Two of them, Reasor Chemical and New Hanover County Airport, were delisted. The 38 active sites ranked as the nation's priority to clean up actions. There are no viable responsible parties for 18 NPL sites in the State of North Carolina, and a combination of federal and state public funds are used to conduct remediation at these sites. The Hazardous Response Trust Fund (the federal Superfund) contributes 90 percent of the money for the remedial action, and the state contributes the remaining 10 percent. The state also is obligated to conduct operation and maintenance (O&M) at NPL sites after the EPA completes its remedial action.

Summary of North Carolina Superfund Cost-Share Fund Status as of June 30, 2022

•	Amount of cost share funds distributed in FY 2021-22:	\$211,992
•	North Carolina's 10 percent cost share for past, ongoing,	
	and pending cleanups (based on signed contracts):	\$12,391,630
•	Fund balance as of June 30, 2022:	\$3,925,026
•	Amount currently committed in contracts for future cost	
	share payments and operation and maintenance of remedies:	\$1,712,324 *
•	Remaining Amount Encumbered on Cape Fear Wood Contract	<u>\$56,746</u>
•	Unobligated Fund balance as of June 30, 2022:	\$2,155,956

*In the future, this obligated amount will increase. Cleanup cost estimates are not available for sites that are currently in various stages of Remedial Investigation, and for which contracts are not yet signed. New sites may be added to the National Priorities List; some of which will require a state cost-share. Also, increases in remedial costs that differ from the original state/EPA contract amounts can occur.

Notably, Record of Decision documents for six federal trust fund lead/state cost share NPL sites were signed in recent years waiting for funding to start remedial actions. Four of these sites will be funded by Federal Infrastructure Bill Fund. Sites funded under this bill will not require the state to pay a 10% cost share. The State Superfund Contracts (SSC) were signed for these four sites: Ram Leather (\$17,221,300); ABC Cleaner (\$5,446,900); Hemphill Road TCE (\$7,939,772); Holcomb Creosote (\$7,209,778). An SSC amendment was signed for GMH to switch the remaining amount of \$3,057,630 to the Infrastructure Bill funding and deobligate 10% of the state share from the original SSC. The SSCs for Cristex Drum Site (\$10,159,863) and Cape Fear Wood Preserving (\$20,549,537) will be signed after the 30% Remedial Designs are completed and approved. The funding for these two sites may still be provided by the Federal Infrastructure Bill funding if the fund is still available when the Remedial Designs are completed and approved by the end of March 2024. The Record of Decision for Ore Knob site has not been finalized; the draft Proposed Plan is still in review, and the first phase of remediation will cost more than \$40 million. The cost of phase II and III remediation will also be substantial. The state cost share for the site, especially for phase II and III remedial actions will be required.

Operation and Maintenance for the following sites are being managed by North Carolina and paid for using the SCSF at this time:

- FCX Statesville in Iredell County
- Cape Fear Wood Preserving in Cumberland County
- Davis Park Road TCE in Gaston County
- Potter's Septic Tank Service Pits in Brunswick County

Anticipated site O&M transferring to the State in 2023 and 2024:

- Barber Orchard in Haywood County
- Blue Ridge Plating in Buncombe County
- Ore Knob in Ashe County
- Carolina Transformer

O&M obligation at these 8 sites involves sampling wells and preparing reports, site/well maintenance, sampling impacted 17 water-supplying wells at Ore Knob site, and maintenance of the filtration systems at the water supplying wells. The estimated O&M cost for all these sites is about \$350,000 per year.

Table IV-4 provides a list of the North Carolina NPL sites and the following information for each site: location, investigation/cleanup status, estimated costs and projected start dates for cleanup. Part I of Table IV-4 includes those sites where the federal trust fund/North Carolina cost share is required. Part II of Table IV-4 includes the status of responsible party-funded cleanups.

IV-4 North Carolina National Priorities List Sites
Part I: Sites Where Federal Trust Fund/North Carolina Cost Share is Required

NPL Site	City/County	Operable Unit Clea	anup Status	Cleanup Cost	Work Phase Start
ABC One Hour Cleaners	Jacksonville, Onslow OU2-Soil	OU1-Groundwater OU-3 Soil and Groundwater	RA RA RA	\$4,481,077 \$1,675,548 \$5,556,900*	In Progress In Progress In Progress
Barber Orchard	Waynesville, Haywood	OU1-Soil OU2-Groundwater	Complete O&M	\$24,300,000	Complete Pending
Benfield Industries	Waynesville, Haywood	Entire Site Soil Groundwater	Complete	\$6,729,200	Complete In Progress
Blue Ridge Plating	Arden, Buncombe	Entire Site Soil Groundwater	Complete O&M	\$2,275,200	Complete Pending
Cape Fear Wood Preserving	Fayetteville, Cumberland	Entire Site Soil Groundwater Soil & Groundwater	Complete O&M RD	\$24,407,574 \$56,746 (\$20,549,537)*	Complete In Progress
Carolina Transformer	Fayetteville, Cumberland	Soil/Sediment Groundwater	Complete O&M	\$22,328,300	Complete Pending
Cristex Drum	Oxford, Granville	All	RD	(\$10,159,863)*	In Progress
Davis Park Road TCE	Gastonia, Gaston	Entire Site Groundwater	RA Complete O&M	\$3,873,299	Complete In Progress
FCX, IncStatesville	Statesville, Iredell	OU1-Groundwater OU2-Soil	O&M Complete	\$1,460,315 \$5,787,620	In Progress Complete
FCX, IncWashington	Washington, Beaufort	OU1-Groundwater OU2-Soil/Surface	O&M	40	
		Water/Sediment	Complete	\$255,791	Complete
GMH Electronics	Roxboro, Person	OU1-Public Water Supply OU2-Entire Site	Complete RA	\$2,158,550 \$4,724,626 \$3,057,630*	Complete Complete In Progress
Hemphill Road TCE	Gastonia, Gaston	All	RD	\$7,939,772*	In Progress

NPL Site	City/County	Operable Unit	Cleanup Status	Cleanup Cost	Work Phase Start
Holcombe Creosote Company	Yadkinville, Yadkin	Soil and Groundwater	RD	\$7,209,778*	In Progress
North Belmont PCE	Belmont, Gaston	Groundwater	RA	\$7,535,000	In Progress
Ore Knob	West Jefferson, Ashe	Entire Site Groundwater	Phase I PP O&M	Not Determined	In Progress Pending
Potter's Septic Tank Service	Maco, Brunswick	Entire Site Soil Groundwater	Complete O&M	\$8,350,000	Complete In Progress
Ram Leather	Mint Hill, Mecklenburg	Entire Site	Interim RA RD	\$2,244,800 \$17,220,000*	On Hold In Progress
Sigmon's Septic Tank	Statesville, Iredell	Entire Site Soil	Complete	\$1,329,400	Complete

Cleanup Status Legend

O&M - Remedy Operation and Maintenance RD - Remedial Design RI - Remedial Investigation

OU - Operable Unit RA - Remedial Action RI/FS- Remedial Investigation/Feasibility Study

PP - Proposed Plan

^{*}Indicates the Funding will be provided by Federal Infrastructure Bill

^{*()} Indicates sites in the process of finishing of RD; these sites are anticipated to be funded by Federal Infrastructure Bill after the RDs are complete and approved.

Part II – Responsible Party-Funded Cleanups

NPL Site	City/County	Operable Unit	Cleanup Status
Aberdeen Pesticides	Aberdeen, Moore	OU1 and OU4 - Soils-All Sites OU3-Groundwater for FC, TS, F6 OU5-Groundwater for Rt 211 and McIver	Complete O&M O&M
Aberdeen Contaminated GW	Aberdeen, Moore	OU 1- Town Well Replacement OU 2- Groundwater	Complete RI
Bypass 601/Martin Scrap	Concord, Cabarrus	OU1-Soil/Sediment at Martin Scrap OU2-Off-Site Soil/Sediment OU3-Groundwater	O&M Complete O&M
Celanese Corporation	Shelby, Cleveland	OU1-Groundwater OU2-Soil Surface Water	O&M Complete Complete
Charles Macon Lagoon and Drum	Cordova, Richmond	Soil Groundwater	Complete O&M
Chemtronics Inc.	Swannanoa, Buncombe	Soil Groundwater	RD RD
CTS of Asheville	Asheville, Buncombe	All	RA
FCX Inc.	Statesville, Iredell	OU3-Burlington Industries Site	RA
Geigy Chemical	Aberdeen, Moore	Soil Groundwater	Complete O&M
General Electric/Shepherd Farm	East Flat Rock, Henderson	Soil Groundwater Surface Water/Sediment	O&M O&M Complete
Horton Iron and Metal	Wilmington, New Hanover	All	RD
Jadco-Hughes	Belmont, Gaston	Soil/Sediment Groundwater	O&M O&M

NPL Site	City/County	Operable Unit	Cleanup Status
JFD Electronics/Channel Master	Oxford, Granville	Soil Groundwater	Complete O&M
Kerr-McGee Chemical	Navassa, Brunswick	OU 1 Soil Only OU 2 Soil Only RD OU 3 Marsh RI OU 4 Operation Area RI OU 5 Groundwater RI	Complete Delisted In Progress In Progress In Progress In Progress
Koppers Company Inc.	Morrisville, Wake	Soil Groundwater Surface Water	Complete O&M Complete
National Starch and Chemical	Salisbury, Rowan	OU1-Groundwater in Western Part of Site OU2-Trench Area Soil/Surface Water OU3-Area 2 Groundwater/Wastewater Treatment Area/Surface Water/	O&M/RI Complete
		Sediments in NE Tributary OU4-Area 2 Soil/Wastewater Treatment Lagoon Area	O&M
New Hanover County Airport	Wilmington, New Hanover	Groundwater	Complete/Delisted
NCSU Lot 86	Raleigh, Wake	Soil Groundwater	O&M O&M
Reasor Chemical	Castle Hayne, New Hanover	Soil Groundwater	Complete/Delisted Complete/Delisted
USMC Camp LeJeune	Jacksonville, Onslow	Multiple Units	Various Stages
USMC Cherry Point	Cherry Point, Craven	Multiple Units	Various Stages
Ward Transformer	Raleigh, Wake	OU1-Downgradient Reaches RA OU2-Plant Area and Groundwater Time Critical Removal	Complete FS Complete
Wright Chemical Corporation	Riegelwood, Columbus	Not Determined	RI

F. Responsible Party Voluntary Site Remedial Action

When the Inactive Hazardous Sites Branch requests that a person responsible for contamination at a priority site take action to address the risks, some parties agree to voluntarily conduct a cleanup. Some responsible parties and owners also initiate an approved assessment and/or remedial action on their own. Due to the number of voluntary remediation projects and limited staff resources, the General Assembly authorized the division to privatize oversight of voluntary remediation activities at lower-priority sites. The division continues to provide oversight for assessment and remediation at sites that present more severe public health threats or other concerns.

The privatized portion of the voluntary cleanup program is called the Registered Environmental Consultant (REC) Program. Under this program, a responsible party hires a private consultant to conduct the site assessment and cleanup and to certify that those activities comply with regulations. The REC's certification replaces division oversight of the assessment and cleanup. Firms must meet certain requirements to qualify as an REC. Division staff conduct REC certification, training and performance audits each year to ensure program integrity. The division has the authority to sanction an REC where necessary. These staff are funded through fees collected from the voluntary program participants.

A current list of the 174 sites where assessments and cleanups are underway in accordance with an administrative agreement with the state is provided in Table IV-5. There are 105 REC-directed and 69 division-directed actions. Table IV-6 is a list of an additional 66 division-directed responsible party assessment and cleanup actions pending administrative agreements.

Table IV-5 Voluntary Party Remedial Actions Under Administrative Agreements During FY 2021-22
(105 REC and 69 Division Directed)

ID Number	Site Name	City	County
NONCD0000040	ABBOTT LABORATORIES	LAURINBURG	SCOTLAND
NCD045924339	ACME UNITED CORPORATION	FREMONT	WAYNE
NONCD0001226	ADAMS-MILLIS PLANT 2/33 - NONUST	MOUNT AIRY	SURRY
NONCD0001245	ALLEN-BECK NON-PETROLEUM	GRANITE FALLS	CALDWELL
NCD002464691	ALLIANCE CAROLINA TOOL AND MOLD	ARDEN	BUNCOMBE
NONCD0001257	AMERICAN TRUETZSCHLER	CHARLOTTE	MECKLENBURG
NONCD0001273	ANSELL HEALTHCARE	TARBORO	EDGECOMBE
NONCD0001275	AO SMITH ELECTRIC MOTOR	MEBANE	ALAMANCE
NONCD0002881	ARDEE/TRANSLITE	SHELBY	CLEVELAND
NCD986188787	ASHEVILLE COAL GAS PLANT #1	ASHEVILLE	BUNCOMBE
NONCD0000032	ASHEVILLE COAL GAS PLANT #2	ASHEVILLE	BUNCOMBE
NCD003193588	BARBOUR BOAT WORKS, INC.	NEW BERN	CRAVEN
NONCD0003099	BASF	HOLLY SPRINGS	WAKE
NCD003149705	BASF WAYNDOTTE CORPORATION	CHARLOTTE	MECKLENBURG
NCD083673590	BENDIX CORPORATION*	CHARLOTTE	MECKLENBURG
NCD054412283	BLACK & DECKER PLANT (FORMER)	TARBORO	EDGECOMBE
NCD003189024	BORDEN CHEMICAL FAYETTEVILLE PLANT	FAYETTEVILLE	CUMBERLAND
NONCD0000002	BURLINGTON COAL GAS PLANT	BURLINGTON	ALAMANCE
NONCD0001400	BURLINGTON HOUSE REIDSVILLE PLANT	REIDSVILLE	ROCKINGHAM
NCD986171965	CARO-KNIT	WILMINGTON	NEW HANOVER
NONCD0001186	CARR MILL MALL	CARRBORO	ORANGE
NCD000608117	CELANESE CORPORATION/FIBERS TECH	CHARLOTTE	MECKLENBURG
NCD986188803	CHARLOTTE COAL GAS PLANT NO. 2	CHARLOTTE	MECKLENBURG

NCD981861214	CHARLOTTE TRANSPORTATION TERMINAL	CHARLOTTE	MECKLENBURG
NONCD0000041	CIBA-GEIGY	CHARLOTTE	MECKLENBURG
NCD061801361	CIBA-GEIGY CORPORATION	GREENSBORO	GUILFORD
NONCD0001509	CLAIRE MANUFACTURING	CHARLOTTE	MECKLENBURG
NCD986230688	COMMERCIAL VEHICLE GROUP, INC	STATESVILLE	IREDELL
NCD982116477	CONAGRA FOODS, INC	GARNER	WAKE
NCD986197333	CONCORD COAL GAS PLANT	CONCORD	CABARRUS
NONCD0002304	CONOVER CHAIR COMPANY	CONOVER	CATAWBA
NONCD0001544	COOKSON FIBERS	ANSONVILLE	ANSON
NONCD0001097	COPES-VULCAN, INC	CHARLOTTE	MECKLENBURG
NCD003195161			
NONCD0001551	COTTON MILL COLLARS COL VENTS	RALEIGH	WAKE
	COTTON MILL SQUARE - SOLVENTS	GREENSBORO	GUILFORD
NONCD0001061	CP&L NORTHERN DIVISION COMPLEX	GARNER	WAKE
NONCD0002990	CROWN ACURA	GREENSBORO	GUILFORD
NONCD0002216	CROWN AUTO DEALERSHIP	GREENSBORO	GUILFORD
NONCD0001901	CROWN FORD FAYETTEVILLE	FAYETTEVILLE	CUMBERLAND
NONCD0001569	CROWN HONDA & CAMCO	GREENSBORO	GUILFORD
NONCD0001262	CROWN PONTIAC-SOLVENT	GREENSBORO	GUILFORD
NONCD0001420	CSX HAMLET DIESEL SHOP	HAMLET	RICHMOND
NONCD0001182	CUMMINS ATLANTIC-GENERAL OFFICE BLDG	CHARLOTTE	MECKLENBURG
NCD057454670	DIAMOND SHAMROCK CORP/OCCIDENTAL	CASTLE HAYNE	NEW HANOVER
NCD981861743	DUKE POWER/GREENSBORO GAS PLANT	GREENSBORO	GUILFORD
NCD000813519	DUKE UNIVERSITY	DURHAM	DURHAM
NONCD0002818	DUPONT-KENTEC	GRIFTON	LENOIR
NCD986173938	DURHAM GAS PLANT	DURHAM	DURHAM
NONCD0001661	EATON CORPORATION	LAURINBURG	SCOTLAND
NCD004520136	EATON CORPORATION	ROXBORO	PERSON
NONCD0001662	EATON CORPORATION - SANFORD	SANFORD	LEE
NONCD0002853	EATON MANUFACTURING	SELMA	JOHNSTON
NCD986197267	ELIZABETH CITY COAL GAS	ELIZABETH CITY	PASQUOTANK
NONCD0001681	EMPIRE BRUSH FACILITY	GREENVILLE	PITT
NCD003201837	ENCEE CHEMICAL SALES, INC.	BRIDGETON	CRAVEN
NONCD0001683	ENERGY CONVERSION SYSTEMS	DUNN	HARNETT
NONCD0002903	ENGINEERED CONTROLS INTERNATIONAL	WHITSETT	GUILFORD
NONCD0002904	ENGINEERED CONTROLS INTERNATIONAL	ELON	ALAMANCE
NONCD0001137	FABCO FASTENING SYSTEMS/DIXIE YARNS	STANFIELD	STANLY
NONCD0001700	FAIRCHILD INDUSTRIAL PRODUCTS CO.	WINSTON-SALEM	FORSYTH
NCD062566047	FASCO CONTROLS CORPORATION	SHELBY	CLEVELAND
NCD986197341	FAYETTEVILLE COAL GAS/RAY AVE	FAYETTEVILLE	CUMBERLAND
NONCD0002854	FIBER DYNAMICS	HIGH POINT	GUILFORD
NONCD0000017	FLAKT PRODUCTS	WINSTON-SALEM	FORSYTH
NONCD0001726	FLOWLINE CORP.	WHITEVILLE	COLUMBUS
NONCD0000092	FUNDER AMERICA	MOCKSVILLE	DAVIE
NCD986188829	GASTONIA COAL GAS PLANT	GASTONIA	GASTON
NONCD0001757	GB LABELS, INC.	BURLINGTON	ALAMANCE
NCD051322980	GENERAL ELECTRIC CO.	CHARLOTTE	MECKLENBURG
NCD003163730	GENERAL INSTRUMENT CORP.	FAIRVIEW	BUNCOMBE
NONCD0001779	GLENN MANUFACTURING/DECORATIVE HOME ACCE		ANSON
NCD986197309	GOLDSBORO COAL GAS PLANT #1	GOLDSBORO	WAYNE
NONCD0002891	GOLDSBORO MILLING-MILL #1 & #2	GOLDSBORO	WAYNE
NONCD0002891 NONCD0002822	GRAY & CREECH (FRMR)	RALEIGH	WAKE
NONCD0002822 NONCD0001089	GREENSBORO COAL GAS PLANT #1	GREENSBORO	GUILFORD
NCD986188886	GREENVILLE COAL GAS PLANT	GREENVILLE	PITT
		BLADENBORO	
NCD981922362	GREIF, INC		BLADEN
NONCD0001064	GUILFORD MILLS PLANT	FUQUAY-VARINA	WAKE
NCD051739209	HARRELSON RUBBER COMPANY	ASHEBORO	RANDOLPH

NONCD0001084	HENDERSON COAL GAS PLANT	HENDERSON	VANCE
NONCD0001085	HICKORY COAL GAS PLANT	HICKORY	CATAWBA
NCD986188837	HIGH POINT COAL GAS PLANT	HIGH POINT	GUILFORD
NONCD0002602	HONEYWELL INTERNATIONAL	MAIDEN	CATAWBA
NCD048401087	HOOKER FURNITURE	PLEASANT GARDEN	GUILFORD
NCD054283189	HOOVER MACHINE SHOP	GASTONIA	GASTON
NCD003215696	HUNT MANUFACTURING	STATESVILLE	IREDELL
NONCD0001888	HYDROLABS, INC. (ALLIED COLLOIDS)	ALBEMARLE	STANLY
NONCD0001902	INGERSOLL RAND	DAVIDSON	IREDELL
NONCD0001907	INTERNATIONAL RESISTIVE CORP.	BOONE	WATAUGA
NCD986215465	JMC USA INC	RTP	DURHAM
NONCD0001948	KAYSER-ROTH - ASHEBORO	ASHEBORO	RANDOLPH
NONCD0001951	KERN POLYMERIC	SALISBURY	ROWAN
NCD000653576	KERN RUBBER CO. URETHANE PLANT	SALISBURY	ROWAN
NONCD0001953	KEYSTONE POWDERED METAL COMPANY	CHERRYVILLE	GASTON
NONCD0001118	KIDDE TECHNOLOGIES	WILSON	WILSON
NCD097361018	KIN PROPERTIES ABANDONED DRUMS	CHARLOTTE	MECKLENBURG
NCD986197366	KINSTON COAL GAS PLANT	KINSTON	LENOIR
NCD980729677	KNOB CREEK FLYASH DISPOSAL	BREVARD	TRANSYLVANIA
NONCD0001173	LEBANON CHEMICAL	HERTFORD	PERQUIMANS
NCD986197358	LEXINGTON COAL GAS PLANT	LEXINGTON	DAVIDSON
NCD982084113	LINAMAR FORGINGS/CAROLINA FORGE	WILSON	WILSON
NCD062552989	MALLARD CREEK RD/UNION OIL CO OF CA	CHARLOTTE	MECKLENBURG
NCD055359079	MASONITE CORP. FIBERBOARD DIV.	SPRING HOPE	NASH
NONCD0002992	MCCULLERS WALK PROPERTY	RALEIGH	WAKE
NONCD0002068	MICROMATIC/TEXTRON FACILITY*	SWANNANOA	BUNCOMBE
NONCD0002085	MITSUBISHI ELECTRONICS	DURHAM	DURHAM
NONCD0003047	MOUNT HOLLY STEAM STATION (FRMR)	MOUNT HOLLY	GASTON
NONCD0002030	MYERS BROTHERS RECYCLING (FORMER)	GREENSBORO	GUILFORD
NCD986197259	NEW BERN COAL GAS PLANT	NEW BERN	CRAVEN
NONCD0002802	NEWLAND PESTICIDES SITE	NEWLAND	AVERY
NONCD0002236	OLYMPIC PRODUCTS	GREENSBORO	GUILFORD
NCD057248759	PATCH RUBBER POND*	ROANOKE RAPIDS	HALIFAX
NCD055162069	PELTON & CRANE PLANT (FORMER)	CHARLOTTE	MECKLENBURG
NONCD0001425	PETERBILT OF DUNN "A" PARCEL	DUNN	HARNETT
NONCD0001939	PETRO EXPRESS NO. 56	KINGS MOUNTAIN	CLEVELAND
NONCD0003150	POWERSECURE MANUFACTURING INC	RANDELMAN	RANDOLPH
NONCD0001020	PRECISION FABRICS GROUP, INC	GREENSBORO	GUILFORD
NCD040047425	PRILLAMAN CHEMICALS	FAYETTEVILLE	CUMBERLAND
NONCD0002128	PURINA MILLS	WILSON	WILSON
NONCD0002345	PUROLATOR PRODUCTS, INC.	FAYETTEVILLE	CUMBERLAND
NONCD0002350	QUALITY FOREST PRODUCTS	ENFIELD	HALIFAX
NCD062548995	OUORUM KNITTING	WEAVERVILLE	BUNCOMBE
NCD986188894	RALEIGH COAL GAS PLANT NO. 1	RALEIGH	WAKE
NCD986188902	RALEIGH COAL GAS PLANT NO. 2	RALEIGH	WAKE
NONCD0001087	REIDSVILLE COAL GAS PLANT	REIDSVILLE	ROCKINGHAM
NONCD0001108	RENTAL UNIFORM SERVICE	ASHEVILLE	BUNCOMBE
NONCD0001171	RENTAL UNIFORM SERVICES	CLINTON	SAMPSON
NONCD0002391	REXAM CORPORATION - B	GREENSBORO	GUILFORD
NCD986182582	RHONE-POULENC (RHODIA)	GASTONIA	GASTON
NONCD0002404	RITTER MILLWORKS SHOP	CASTLE HAYNE	NEW HANOVER
NONCD0001154	ROBERT BOSCH TOOL CORP	LINCOLNTON	LINCOLN
NONCD0001157	ROBERT BOSCH TOOL CORP	GREENVILLE	PITT
NCD986197325	ROCKY MOUNT COAL GAS PLANT NO. 1	ROCKY MOUNT	NASH
NCD986197317	ROCKY MOUNT COAL GAS PLANT NO. 2	ROCKY MOUNT	NASH
NCD041466525	ROCKY MOUNT FIBER DUMP*	ROCKY MOUNT	EDGECOMBE
	<u> </u>		

NONCD0002431	RUS	WINSTON-SALEM	FORSYTH
NONCD0002438	SALEM UNIFORM SERVICES FACILITY	WINSTON-SALEM	FORSYTH
NCD986197283	SALISBURY COAL GAS PLANT #1	SALISBURY	ROWAN
NCD003234549	SCM PROCTOR SILEX/WEAREVER	SOUTHERN PINES	MOORE
NCN000407206	SHULIMSON BROTHERS SCRAP YARD	ASHEVILLE	BUNCOMBE
NONCD0002511	SOUTH BRUNSWICK MIDDLE SCHOOL	SOUTHPORT	BRUNSWICK
NONCD0002491	SOUTH SEA RATTAN	GREENSBORO	GUILFORD
NCD058517467	SOUTHERN WOOD PIEDMONT COMPANY	WILMINGTON	NEW HANOVER
NCD053488557	SOUTHERN WOOD PIEDMONT COMPANY	GULF	CHATHAM
NONCD0002531	STANLEY FASTENING*	SANFORD	LEE
NCD986197291	STATESVILLE COAL GAS PLANT	STATESVILLE	IREDELL
NCD024895864	STEWART-WARNER CORP/BASSICK-SACK	WINSTON-SALEM	FORSYTH
NCD083669952	STORY BURIAL AREAS/UNION CHEMICAL	CHARLOTTE	MECKLENBURG
NONCD0001101	STRONGHAVEN WAREHOUSE	MATTHEWS	MECKLENBURG
NONCD0002575	TAKEDA - BASF	WILMINGTON	NEW HANOVER
NONCD0002985	TOTAL AUTO REPAIR & SERVICE	BREVARD	TRANSYLVANIA
NONCD0002787	TRAVIS KNITS, INC (AKA MOHICAN MILLS)	CHERRYVILLE	GASTON
NONCD0002633	TRINITY AMERICAN CORP.	GLENOLA	RANDOLPH
NONCD0002843	TRION, INC	SANFORD	LEE
NCD082362989	TUNGSTEN QUEEN MINE/ATLAS MINE	TOWNSVILLE	VANCE
NONCD0002833	UMICORE CSM NA	MAXTON	SCOTLAND
NCR000010272	UNC-COGENERATION FACILITY	CHAPEL HILL	ORANGE
NONCD0002645	UNIFIRST	WILMINGTON	NEW HANOVER
NONCD0002646	UNIFIRST CORPORATION (FRMR TEXTILEASE)	GOLDSBORO	WAYNE
NCD000822957	UNION CARBIDE CORP/EVEREADY BATTERY	ASHEBORO	RANDOLPH
NONCD0002871	UNITED METAL FINISHING	GREENSBORO	GUILFORD
NCD980557623	UNIVERSITY OF NC/ARPT WASTE DISP	CHAPEL HILL	ORANGE
NCD053485991	VARCO-PRUDEN BUILDINGS	KERNERSVILLE	FORSYTH
NONCD0001139	VERMONT AMERICAN	BOONE	WATAUGA
NONCD0002676	VITAFOAM, INC.	HIGH POINT	RANDOLPH
NONCD0001103	WALTER KIDDE PORTABLE EQUIPMENT	MEBANE	ALAMANCE
NCD986197275	WASHINGTON COAL GAS PLANT	WASHINGTON	BEAUFORT
NCD001493931	WECK, EDWARD INC.	RTP	DURHAM
NCN000407582	WEST PHARMACEUTICAL SERVCES	KINSTON	LENOIR
NCD986188910	WILMINGTON COAL GAS PLANT	WILMINGTON	NEW HANOVER
NCD093334209	WILSON, RALPH PLASTICS	FLETCHER	HENDERSON
NCD986188845	WINSTON-SALEM COAL GAS PLANT NO. 1	WINSTON-SALEM	FORSYTH
NCD986188852	WINSTON-SALEM COAL GAS PLANT NO. 2	WINSTON-SALEM	FORSYTH
NCD982156812	WYSONG & MILES	GREENSBORO	GUILFORD

^{* -} Remediating party conducting cleanup of a portion of the site only.

Table IV-6. 66 Ongoing Division-Directed Responsible Party Assessments/Cleanups not Under Agreements

ID Number	Site Name	City	County
NONCD0001263	AMP, INC BUILDING 54	CLEMMONS	FORSYTH
NCD980844518	AMP BUILDING 68	CLEMMONS	FORSYTH
NONCD0002205	AMP, INC-BLDG 090	KERNERSVILLE	FORSYTH
NCD047257472	APPLIED RESEARCH GROUP, INC.	CHARLOTTE	MECKLENBURG
NONCD0001862	BETA FLUID SYSTEMS	REIDVILLE	ROCKINGHAM
NONCD0001133	BOWMAN GRAY-FRIEDBURG CAMPUS	WINSTON-SALEM	FORSYTH
NONCD0001434	CAPRI INDUSTRIES, INC.	MORGANTON	BURKE
NONCD0003035	CAROLINA ASBESTOS COR	DAVIDSON	MECKLENBURG

NONCD0001408	CARTER WOODSON CHARTER SCHOOL	WINSTON SALEM	FORSYTH
NCD046148540	CENTRAL TRANSPORT	CHARLOTTE	MECKLENBURG
NCD003221868	CENTURY FURNITURE	HICKORY	CATAWBA
NONCD0001162	CHAMPION FINISHING CO	ASHEVILLE	BUNCOMBE
NONCD0001473	CHAMPION-PIGEON RIVER SEEP	CANTON	HAYWOOD
NONCD0001486	CHAPEL HILL POLICE DEPARTMENT	CHAPEL HILL	ORANGE
NCD991278680	CHEMCRAFT/SADOLIN PAINT PRODCUTS	WINSTON-SALEM	FORSYTH
NONCD0001206	CITY OF CHARLOTTE	CHARLOTTE	MECKLENBURG
NCD006556963	CR INDUSTRIES	GASTONIA	GASTON
NCN000410174	DALY-HERRING COMPANY/PRILLAMAN	KINSTON	LENOIR
NONCD0001141	DIAZIT COMPANY	YOUNGSVILLE	FRANKLIN
NONCD0001141	DICEY MILLS	SHELBY	CLEVELAND
NONCD0002624	DODSON EXTERMINATIORS/US CELL	JACKSONVILLE	ONSLOW
NONCD0001625	DOMINION TEXTILES (USA)	HICKORY	CATAWBA
NONCD0001663	EATON FACILITY (FORMER)	FLETCHER	HENDERSON
NONCD0001679	ELOX CORPORATION FACILITY	DAVIDSON	MECKLENBURG
NONCD0003196	FAULKNERS GULF GREENSBORO	GREENSBORO	GUILFORD
NCD067178707	FAWN PLASTICS	MIDDLESEX	NASH
NONCD0002956	FIE TOP ROAD SALT PILE	MAGGIE VALLEY	HAYWOOD
NONCD0001720	FLEET SUPPLY COMPANY – NONUST	WINSTON-SALEM	FORSYTH
NCD003154960	FLEMING LABORATORIES	CHARLOTTE	MECKLENBURG
NONCD0003119	FORWARD HIGH POINT PROPERTY	HIGH POINT	GUILFORD
NCD050409150	GENERAL ELECTRIC	WILMINGTON	NEW HANOVER
NCD043679349	GENERAL TIRE & RUBBER CO	CHARLOTTE	MECKLENBURG
NONCD0001219	HARLEE AVENUE CONTAMINATION	CHARLOTTE	MECKLENBURG
NCD062571658	HONEYWELL MICRO SWITCH DIV.	MARS HILL	MADISON
NCD000770487	JOHNSON CONTROLS GLOBE BATTERY	KERNERSVILLE	FORSYTH
NCD986194579	LAWRENCE INDUSTRIES	HAW RIVER	ALAMANCE
NCD055167324	MITCHELL-BISSELL PLANT	ROSMAN	TRANSYLVANIA
NCD091572073	NATIONAL STARCH & CHEMICAL CO	LELAND	BRUNSWICK
NONCD0002873	NELLO TEER QUARRY-DENFIELD	DURHAM	DURHAM
NONCD0001655	RENTAL TOWEL AND UNIFORM	GRAHAM	ALAMANCE
NONCD0002427	ROYSTER-CLARK FERTILIZER FACILITY	STATESVILLE	IREDELL
NONCD0003105	SAAB BARRACUDA FACILITY	LILLINGTON	HARNETT
NCD095458709	SCHRADER AUTOMOTIVE PRODUCTS DIV.	MONROE	UNION
NCD093338119	SCM CORP. GLIDDEN CINGS & RESINS	CHARLOTTE	MECKLENBURG
NCD000616516	SCOVILL INC/SECURITY PRODUCTS	MONROE	UNION
NONCD0003172	SHOWROOM PROPERTIES	HIGH POINT	GUILFORD
NCD986180917	SPANN PROPERTY	HENDERSONVILLE	HENDERSON
NCD003951878	SQUARE D COMPANY	ASHEVILLE	BUNCOMBE
NCD091567065	STANADYNE, INC/DIESEL SYSTEMS	WASHINGTON	BEAUFORT
NONCD0002579	TALON ZIPPER FACILITY (FORMER)	STANLEY	GASTON
NONCD0002583	TAYLOR SALT & CHEMICAL	CHARLOTTE	MECKLENBURG
NONCD0002238	TERMINEX PEST CONTROL	WINSTON-SALEM	FORSYTH
NONCD0002587	TEXTILE PIECE DYEING	LINCOLNTON	LINCOLN
NONCD0002595	THOMSON CROWN WOOD PRODUCTS	MOCKSVILLE	DAVIE
NONCD0002599	TICAR CHEMICAL	ASHEVILLE	BUNCOMBE
NONCD0002600	TILLETT CHEMICAL, INC	PINEVILLE	MECKLENBURG
NONCD0002611	TOWN CENTER PROJECT	CORNELIUS	MECKLENBURG
NONCD0000088	TRANS TECHNOLOGY (LUNDY)	CHARLOTTE	MECKLENBURG
NONCD0002972	TRIUMPH ACTUATION SYSTEMS	CLEMMONS	FORSYTH
NCD003184249	UNION CARBIDE CORP/EVEREADY	GREENVILLE	PITT
NONCD0002648	UNITED CHEM-CON-NONUST	LANSING	ASHE
NCD089903983	UNIVAR USA, INC	GREENSBORO	GUILFORD
NONCD0000003	VAN WATERS & ROGERS	CHARLOTTE	MECKLENBURG
NCD003195963	WESTINGHOUSE ELEC METER & LIGHT	RALEIGH	WAKE

NCD003183571 WINTERVILLE MACHINE WORKS, INC. WINTERVILLE PITT

NONCD0002760 WORTH CHEMICAL CHARLOTTE MECKLENBURG

Note: Inactive Hazardous Sites Branch staff are conducting work at many other sites not listed in Tables IV-5 and IV-6. Such work includes (1) assessing and abating risk from contaminated drinking water wells and indoor air where there are no identifiable responsible parties, (2) investigating responsible parties at higher priority sites, (3) preparing bankruptcy claims and overseeing contractor work conducted with receipts, (4) responding to requests for "No Further Action Status" reviews, (5) responding to spills, (6) screening of newly discovered sites and (7) responding to public inquiries on sites.

G. Imminent Hazard Sites

The division and the EPA are committed to addressing imminent hazard sites when identified. Table IV-7 provides a list of 17 sites where potential imminent hazards were reported, or where abatement activities continued in FY 2021-22. Their location, a site description, status and funding source are also provided.

Table IV-7 Summary of Imminent Hazard Sites

Site	City/ County	Site Description	Status	Funding Source
210 Nottingham Drive - paint spill	Cary/ Wake	During unloading/loading of paint, 50 gallons of paint were spilled onto an asphalt parking area that drained toward nearby stream.	The spilled paint was contained using spill booms, and the parking area was cleaned up. A Remedial Action Completion report was submitted August 2021. No further action is required.	Responsible party
Brenntag-SouthChem	Durham/ Durham	An unknown amount of sulfuric acid vapor/mist was released from a faulty valve on a rail car. The mist migrated off property killing several trees and damaging grass in the median of NC 147.	Soil sampling was performed to determine extent of off-property impacts. Dead trees were removed, damaged grass was removed, soil was amended to adjust pH and the median re-seeded. No further action is required.	Responsible Party
Carolina Biological York Rd Residence	Elon/ Alamance	Trichloroethylene from an unknown source has contaminated groundwater and drinking water wells in the area.	An initial groundwater and soil vapor investigation indicated additional assessment activities are needed at nearby apartment complexes to determine if there is a risk of structural vapor intrusion. Access delays and funding issues required the work to continue in the next fiscal year.	DWM/ Owner
Davidson Asbestos and Carolina Asbestos	Davidson/ Mecklenburg	There are two operable units for this asbestos-contaminated site. The breaching by erosion and wildlife of an earthen cap resulted in the release of asbestos containing material (ACM) from a former manufacturing facility onto a public road. This portion of the site is known as the Carolina Asbestos Corp. ACM was also identified on nearby residential properties. This portion of the	On October 2021, IHSB staff worked with EPA on the final fact sheet for the assessment and removal event. This fact sheet along with letters to owners were distributed in 2022. Staff continued to provide guidance to pending projects within the site boundaries including a major NCDOT Road project in December 2021.	Responsible Party

		site is known as Davidson Asbestos.		
Geltman Corporation	Conover/ Catawba	In 1992, concentrations of trichloroethylene (TCE) (18,000 µg/L) and perchloroethylene (PCE) (1,000 µg/L) were detected in groundwater. Consequently, orphan contract work was initiated in May 2022, for the sampling of five (5) monitoring wells onsite and for the installation of four (4) soil gas points.	The results of the soil-gas sampling indicated TCE, PCE, and cis-1,2-DCE levels that required indoor air sampling. In June 2022, indoor air sampling indicated TCE and cis-1,2-DCE were detected in all samples and at concentrations that required immediate mitigation. Staff deployed six (6) air purification units and conducted confirmation indoor air sampling. Additional air sampling was performed to ensure indoor air levels were within acceptable risk thresholds. IHSB staff helped coordinate a meeting with site facility officials, North Carolina DWM staff and toxicologists from the North Carolina Department of Health and Human Services (DHHS) for risk communication.	DWM
Industrial Drive TCE	Wendell/ Wake	A March 2022 Phase II ESA prepared for the UST Section indicated that high concentrations TCE were detected in a monitoring well located near an occupied building at concentrations exceeding vapor intrusion screening levels. The TCE was never fully investigated.	Property owner is conducting vapor intrusion assessment activities at the Site	Responsible Party
Kayser-Roth – Graham-C	Graham/ Alamance	During routine groundwater monitoring, unexpectedly high solvent concentrations were detected in a groundwater monitoring well near DSCA & IHSB sites. The concentrations detected were much higher than previous results in that well.	Soil gas and groundwater sampling was conducted in area to confirm results and plan future work. Awaiting analytical results from laboratory.	DWM
Kinston Shirt Factory	Kinston/ Lenoir	Groundwater is contaminated with petroleum compounds and chlorinated solvents, including trichloroethylene.	DWM conducted confirmation sampling after finding chlorinated solvents in soil vapor and groundwater at an adjacent residence and elementary school. The results of the confirmation sampling did not indicate a risk of vapor intrusion at either property and no further work is planned at this time.	DWM
Mallard Creek Polymers Styrene Release	Charlotte/ Mecklenburg	On February 18, 2022, the IHSB was notified of a release of styrene due to a product line gasket failure at a 150-acre facility. The total calculated discharge was 8,253 gallons, most of which was observed to have been released into the	The valve to the pond was closed which prevented styrene from leaving the facility and allowed for the chemical to be recovered. IHSB staff issued an abatement request letter on February 18, 2022. Between February and April 2022, staff received frequent updates and provided guidance on	Responsible Party

	_			
		secondary containment area. However, a crack in the secondary containment, resulted in a discharge of styrene to the surface and into a nearby sump. The sump contained a pump that discharged to the facility's wastewater treatment center which overfilled, causing additional styrene runoff to flow to the on-site sediment pond.	abatement actions. IHSB staff received the final abatement report, on April 5, 2022, and approved the abatement actions. The IHSB closed the spill incident and sent a no-further action letter to the responsible party on May 25, 2022.	
Martin Street TCE Site	Raleigh/ Wake	Prior to purchase of several buildings on Martin St, TCE was detected in soil gas and indoor air samples. Indoor air results in two apartments exceeded TCE action levels.	The HVAC system was adjusted and VOCARB units were placed in the impacted apartments. Site is in process of obtaining a Brownfields Agreement and additional investigation and remedial measures will be implemented.	Owner/ Developer
Mullinex Grocery	Troy/ Montgomery	Chlorinated solvents discovered in drinking water wells during a UST investigation.	DWM sampled three wells on an adjacent property where chlorinated solvents had previously been detected. The property is connected to public water Two of the three wells were abandoned following sampling due to elevated contaminant concentrations, DWM plans to abandon the third contaminated well on that property. Owners of other properties in the area that may be affected by the groundwater contamination will not grant DWM access to sample their wells.	DWM
Pantry #219	Sanford/ Lee	Chlorinated solvents were detected at UST site. Concentrations pose potential vapor intrusion threat at an adjacent apartment complex.	Groundwater and soil gas sampling were collected at the apartment complex. Results showed low concentrations of volatile contaminants in both groundwater and soil gas. However, soil gas risk was not exceeded. No further work planned.	DWM
Pilot Mills	Raleigh/ Wake	The site is a former mill that had been redeveloped through the NC Brownfields Program. Groundwater was found to be contaminated with chlorinated solvents, but no off-site assessment had been conducted to determine if nearby properties were affected.	DWM sampled soil gas at a preschool located on an adjacent property. Results indicated that soil gas is not contaminated at levels that indicate an indoor-air risk on that property. No further sampling is planned at this time.	DWM
Red Wolves Fertilizer Discharge	Clyde/ Haywood	On July 14, 2022, a truck hauling liquid fertilizer overturned on the side of the I-40 eastbound lane. 2,700 gallons of liquid fertilizer was discharged onto the shoulder of the road. The discharge was loacted approximately 350 feet from Walters Lake.	Abatement measures were hampered by frequent rain and the need to close one lane of Interstate 40. Consequently, abatement was not initiated until August 23, 2022. Top soil was excavated at the discharge site. Stream and sediment sampling indicated the contamination had not impacted Walters Lake. The discharge	Responsible Party

			incident was entered into the IHSB inventory as an open site because an undetermined volume of contaminated soil could not be removed without impacting the interstate roadway.	
Rosemary Complex	Roanoke Rapids/ Halifax	A former textile facility has chlorinated solvent contamination in groundwater, including PCE and TCE. The source property is entering the Brownfields Program, but there is a concern that groundwater contamination may move offsite and pose a vapor intrusion concern at the residential and commercial structures.	Future work will include groundwater, soil vapor, and surface water sampling on site, along the site boundary, and down-gradient of the site in order to characterize offsite contamination.	USEPA
Saddler Road – Turpentine Release	Charlotte/ Mecklenburg	On June 10, 2022, IHSB received information that a landlord applied turpentine to the perimeter and crawlspace of a home at 4818 Sadler Road as a pest control. Due to the vapors entering home,the tenant contacted the local fire department and IHSB.	IHSB communication with the owner/landlord to confirm the application and request that a water sample be collected from the water supply well at property. A sample was collected by Mecklenburg County Groundwater Services on August 4, 2022 and received on August 24, 2022. No analytes were detected and the incident was closed.	Responsible Party
Southern Road & Bridget Latex Spill	Swannanoa/ Buncombe	A release of latex occurred as a result of vandalism of a tanker truck at a tandem lot. IHSB coordinated response to the spill with EPA and NCDEQ-DWR and provided guidance to the RP. The discharge traveled to an unnamed tributary to the Swannanoa River.	IHSB provided the responsible party oversight in conducting containment and abatement of the surface media impacted. IHSB received a final abatement report in July 2021. Following review of this report, the IHSB closed the incident and sent an no further action letter to the responsible party on August 21, 2021.	Responsible Party
TMI Services Inc Paint Release	Charlotte/ Mecklenburg	A spill of approximately 350 gallons of "Water Born Paint" occurred in April 2022 at an exit ramp. The contaminant of concern was methanol with the media affected being soil.	Staff provided an abatement notice of regulatory requirements. Staff also worked with the RP as they conducted the cleanup and sampling. Various delays, due to the need for traffic controls, slowed the progress of cleanup work. Final abatement actions were completed on September 20, 2022.	Responsible Party
Trans Technology Corporation (Lundy Financial Systems)	Charlotte/ Mecklenburg	The property owner submitted indoor air monitoring data with elevated chlorinated volatile organic compounds.	Indoor air was re-sampled in August 2021. In late September 2021, a copy of the sampling data was provided to the IHSB. All results were below acceptable risk thresholds. A final report of the data was submitted to the IHSB January 2022. A Remedial investigation (RI) of the source of contamination is continuing.in a phased approach with phase II of the RI report having been submitted in first quarter of 2022	Owner

Walgreens-Glam-O- Rama	New Bern/ Craven	Groundwater is contaminated with PCE and TCE from an unknown source.	Groundwater was sampled on property formerly occupied by a drycleaning facility to determine if this property was the source of contamination detected on adjacent property. Results showed former drycleaner was source property. Based on this data, property owner decided to perform remedial activities under DSCA Program	DWM
Weaver Fertilizer Fire	Winston-Salem/ Forsyth	Historical operations at this facility included the blending and storage of fertilizers used in agriculture applications. On January 31, 2022, a fire occurred at the facility. Consequently, several NCDEQ agencies were involved in managing the environmental risks. Following the extinguishment of the fire, the IHSB was tasked with overseeing the assessment of the site.	As part of the IHSB's initial involvement with this site, a meeting was held with the RP and their consultant on March 22, 2022. Based on this meeting, it was determined that a phase I environmental site assessment (ESA) was warranted to identify recognized environmental concerns. On May 6, 2022, the phase I ESA report was received and subsequently approved. On June 1, 2022, a phase II ESA report was received. On July 18, 2022, a remedial investigation work plan was received and approved. Field activities in support of this remedial investigation are anticipated to be completed by the end of January 2023.	Owner

H. Summary of the Inactive Hazardous Sites Cleanup Fund (Funds 6372 and 6379) and the National Priorities List Cost Share Fund (Fund 6375) for FY 2021-22

Inactive Hazardous Sites Cleanup Fund (6372) FY 2021-22

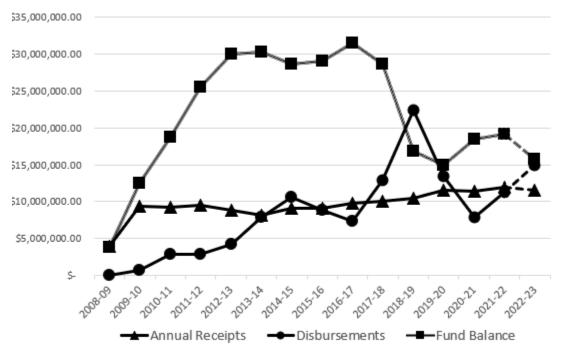
Beginning Cash Balance	\$92,673			
Deposits (FY 2021-22)	¢400,000			
Appropriations No Further Action review fees	\$400,000 \$10,500			
Bankruptcy income	\$0			
Total Deposits	\$410,500			
Expenditures (FY 2021-22)				
Orphan priority site sampling/remediation/alternate water supplies	\$241,924			
Total Expenditures	\$241,924			
Ending Cash Balance	\$261,249			
Obligations				
Remediation, laboratory and bottled water contract obligations*	\$256,380			
Total Current Obligations *-Encumbered under contracts.	\$256,380			
Available Untasked Funds at End of FY 2021-22	\$4,869			
Revenue Dedicated to the Pre-Regulatory Landfills (Fund 6379) FY 2021-22				
Beginning Cash Balance	\$18,516,482			
Deposits (FY 2021-22)				
Tax (actual total income)	\$11,959,297			
Administrative expense overcharge refund	\$0			
Total Deposits	\$11,959,297			
Expenditures (FY 2021-22)				
Contracts	\$9,443,068			
Local government reimbursement	\$59,825			
Transfer to DWM Solid & Hazardous Waste Programs Operating budget:	\$500,000			
PRLF operating budget	\$869,556			
Inactive Hazardous Sites operating budget	\$390,670			
Combined operating budget	\$1,260,226			
Total Expenditures	\$11,263,119			
Ending Cash Balance	\$19,212,660			
Total Current Contract and Local Government Obligations				
(Encumbrances not yet Paid)	\$10,445,065			
Current Effective Cash Balance	\$8,767,595			

A portion of a solid waste disposal tax established by the legislature is dedicated toward contracting assessment and remediation at uncontrolled pre-regulatory landfills and to fund staff to implement the program. These funds are also used to fund a portion of the staff overseeing work at other Inactive Hazardous Waste Sites and other positions in the Division of Waste Management. A table and graph depicting the fund income and expenditures by years follows.

Fiscal Year	Annual Receipts	Disbursements	Fund Balance
2008-09	\$ 3,904,260.91	\$ 46,846.21	\$ 3,857,414.70
2009-10	\$ 9,338,017.99	\$ 749,888.22	\$ 12,445,544.47
2010-11	\$ 9,175,887.91	\$ 2,846,727.53	\$ 18,774,704.85
2011-12	\$ 9,521,021.27	\$ 2,824,888.81	\$ 25,470,837.31
2012-13	\$ 8,850,589.92	\$ 4,273,171.09	\$ 30,048,256.14
2013-14	\$ 8,097,660.71	\$ 7,834,699.76	\$ 30,311,217.09
2014-15	\$ 9,094,712.92	\$ 10,629,385.28	\$ 28,712,428.51
2015-16	\$ 9,173,960.00	\$ 8,832,144.00	\$ 29,054,245.00
2016-17	\$ 9,816,029.45	\$ 7,378,389.70	\$ 31,491,884.47
2017-18	\$ 10,113,745.73	\$ 12,918,429.82	\$ 28,687,200.38
2018-19	\$ 10,509,092.00	\$ 22,422,020.00	\$ 16,774,272.38
2019-20	\$ 11,560,035.01	\$ 13,447,047.00	\$ 14,887,260.39
2020-21	\$ 11,464,201.14	\$ 7,834,580.96	\$ 18,516,880.57
2021-22	\$ 11,959,297.00	\$ 11,263,119.00	\$ 19,212,660.18
2022-23*	\$ 11,500,000.00	\$ 15,000,000.00	\$ 15,712,660.18

^{*}Projections for fiscal year 2021-22 were estimated using current project activities.

Figure IV-1 Pre-Regulatory Landfill Program Funds



- Historic data provided from fiscal years 2008-09 through 2021-22.
- Projections for fiscal year 2022-23 were estimated using current project activities.
- · Work activities may not be completed and invoiced in the same fiscal year.

National Priorities List Cost-Share Fund (Fund 6375)

FY 2021-22

Estimated cost of federal trust fund/North Carolina cost-share cleanups	\$123,916,300
North Carolina's 10 percent cost-share for pending/ongoing cleanups	\$12,391,630*
Total fund disbursements for cost-share payments	\$9,640,974
Balance as of June 30, 2022	\$3,925,026
Encumbered amount of the fund balance for cost-share payments	\$1,712,324
Encumbered amount for Cape Fear Wood contract	\$56,746
Effective Cash Balance	\$2,155,956

^{*}Cleanup cost estimates are not yet available for all sites. The cost-share figure will increase as cost estimates become available. Other sites may be added to the National Priorities List that will require a state cost-share. This account is also used to pay for the state's operation and maintenance obligations at these sites. The fund has no continuing source of income.

(

Chapter V: Solid Waste and Materials Management

A. Executive Summary

North Carolina General Statute 130A-309.06 (c) requires the NCDEQ to annually report the status of solid waste management efforts in the state to the North Carolina General Assembly's Environmental Review Commission and Fiscal Research Division.

The Demographer's Office in the N.C. Office of State Budget and Management reported that North Carolina's population increased by 0.89 percent between FY 2020-21 and FY 2021-22, while the amount of waste disposed of in municipal solid waste landfills and construction and demolition landfills increased by 0.54 percent from an adjusted disposal amount of 13,949,017 tons in FY 2020-21. A total of 14,024,453 tons of solid waste was disposed of at in-state and out-of-state facilities – an increase in disposal of 75,436 tons from the previous fiscal year.

During FY 2020-21, the rule review and readoption process required by G.S. 150B-21.3A and initiated in 2013 was completed for the solid waste management rules in Title 15A, Subchapter 13B of the Administrative Code. As a part of the readoption process, the rules in Section .1700 of Subchapter 13B pertaining to coal combustion byproducts were updated to be consistent with changes made to the General Statutes in the Coal Ash Management Act of 2014 (CAMA), including changes made to the annual reporting requirements. CAMA required in G.S. 130A-309.204(c) that annual reporting on the generation of coal combustion residuals (CCR) and coal combustion products (CCP) was required for public utilities only, and not for other generators of CCR or CCP.

Two current North Carolina public utilities generating CCR and CCP reported that they disposed of 110,460 tons of CCR in municipal solid waste (MSW) landfills and did not dispose of any CCP in structural fills in FY2021-22. CCP was instead sent for beneficial use within STAR® Units located at Duke Energy's Buck, Cape Fear, and H.F. Lee facilities. Disposal of produced and excavated ash material in coal ash monofills, which are special landfills that contain only coal ash waste, has increased as excavation of ash basins continues across North Carolina in accordance with the Consent Order signed in February of 2020 directing Duke Energy to excavate more than 80 million tons of coal ash from open, unlined impoundments at several locations and place the excavated coal ash in onsite lined landfills. During FY 2021-22, 5,054,836 tons of CCR were placed in coal ash monofills.

Data used in this report, along with other subsidiary reports, is available online at: https://deq.nc.gov/about/divisions/waste-management/solid-waste-section/solid-waste-facility-lists-presentations-and-annual-reports/solid-waste-management-annual-reports.

Key Findings FY 2021-22

- The in-state and out-of-state Municipal Solid Waste (MSW) and Construction and Demolition Debris (C&D) disposed of in North Carolina plus the waste that was generated in North Carolina and disposed of in out-of-state facilities amounted to 14,024,453 tons in FY 2020-21.
- The 73 sanitary landfills permitted and operating in North Carolina reported disposing of a total of 13,113,226 tons of MSW and C&D solid waste, including waste imported from out-of-state.
- Municipal and C&D solid waste reported as disposed of in North Carolina originating from South Carolina was 243,986 tons and Virginia was 44,251 tons for a total of 288,237 tons from out-of-state sources.
- Waste exported to Georgia, South Carolina, Tennessee, and Virginia amounted to 644,024 tons.

- The remaining capacity for the 41 active MSW landfills in North Carolina calculates to approximately 20 years of municipal solid waste at the FY 2021-22 rate of disposal.
- Industrial waste disposal amounted to 679,501 tons for FY 2021-22.
 - North Carolina industrial waste is now predominantly from producers of paper products (pulp and paper sludges) with contributions from the electric energy industry (CCR).
- The per capita rate of North Carolina waste disposed into in-state and out-of-state MSW and C&D landfills has remained steady at 1.33 tons per person for the last 2 fiscal years.
- Coal ash disposal in a MSW landfill did not affect the per capita disposal rate in FY 2021-22 as shown in Table V-1 below.
- Excavated Coal Combustion Residuals (CCR) from Duke Energy coal ash impoundments totaling 4,168,852 tons were reported as disposed of in onsite landfills in FY 2021-22.
- Flue gas desulfurization (FGD) waste produced from Duke Energy coal-fueled plants totaled 708,526 tons; however, 802,929 tons of produced and excavated FGD waste were credited as beneficially used.
- Local government recycling programs diverted 430,212 tons of household recyclables (glass bottles and jars, plastic containers, metal cans, paper, cartons, and cardboard), which resulted in greenhouse gas savings of 1,136,754 metric tons of carbon dioxide equivalent.
- Additional recyclables recovered by local government programs totaled 1,067,310 tons which include yard waste, food waste, scrap metal, tires, electronics, textiles, construction and demolition debris, and other hard-to-recycle materials such as batteries, paint, automotive fluids, and chemicals.
- DEQ recycling grants continued to support important market investments, including material recovery facility (MRF) upgrades, plastic recycling expansions, glass recycling improvements, and food waste diversion.

Departmental Considerations and Recommendations

- The General Assembly is encouraged to consider ways to support the increased recovery and recycling
 of wastes and food waste which is estimated to make up nearly one-quarter of residential landfilled
 waste.
- The General Assembly is encouraged to consider the new tire advanced disposal fee to better support local recycling programs.

B. Solid Waste Management

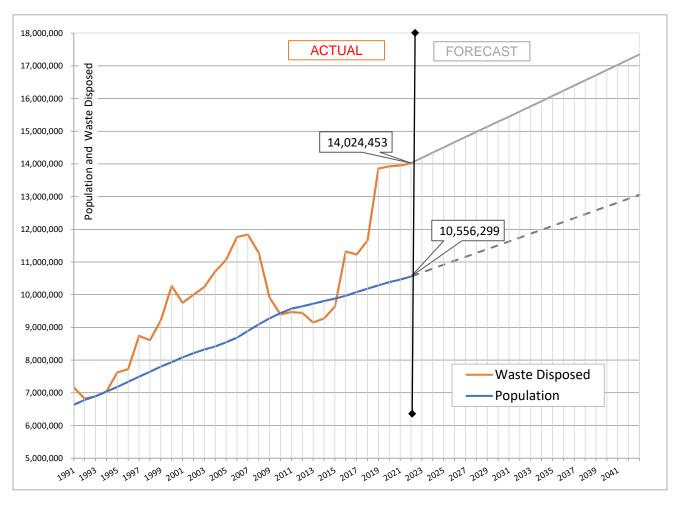
Waste types handled at North Carolina facilities include municipal solid waste, industrial waste, construction and demolition waste, land-clearing waste, scrap tires, medical waste, compost, and septage.

Coal combustion residuals, or CCR, classified as industrial waste generated at North Carolina's six electric power plants, have received much study and attention because of the Coal Ash Management Act of 2014, which requires that the surface water disposal impoundments are removed and the ash be placed into lined landfills or recovered. In recent years, CCR has primarily been disposed of in onsite industrial landfills at power plants or recovered for beneficial use.

1. Municipal Solid Waste (MSW) and Construction and Demolition (C&D) Landfill Disposal

North Carolina generated and disposed of a total of 10,556,299 tons of waste (generated during the fiscal year) into MSW and C&D landfills within the state and out-of-state. This represents an increase of 75,436 tons of waste from the previous fiscal year. displays the history of disposal of waste since 1991. For each fiscal year, the tonnage figure represents the material that was generated during that year that entered disposal facilities.

Figure V-1 MSW and C&D 20-Year Disposal Forecast



Note: Population data is from the North Carolina Office of State Budget and Management (OSBM) State Demographer website [https://www.osbm.nc.gov/demog/county-projections] for Annual County Populations using the July 2021 data available at the following web link:

https://www.osbm.nc.gov/population-projections-age-group-data/download?attachment

Solid waste exported from North Carolina generators to out-of-state landfills located in Georgia, South Carolina, Tennessee, and Virginia totaled approximately 644,024 tons in FY 2021-22. During that period, North Carolina landfills received and disposed of approximately 288,237 tons of waste that originated from South Carolina and Virginia.

In addition to normal MSW and C&D wastes, other post-industrial or business cleanups that are safely disposed of in lined MSW landfills include petroleum-contaminated soils from leaking storage tanks under the Division of Waste Management's Underground Storage Tank Section and wastes from development at industrial facilities under the Division of Waste Management's Brownfields Program. In past years, the cleanup from tropical storms created noticeable spikes in waste generation and disposal.

Tables related to waste disposal per county, facility, and per capita can be found at: https://deq.nc.gov/about/divisions/waste-management/solid-waste-section/solid-waste-facility-lists-presentations-and-annual-reports/solid-waste-management-annual-reports.

2. Coal Combustion Residual (CCR) and Product (CCP) Generation, Disposal, and Reuse

Current North Carolina public utility generators of CCR and CCP, during FY 2021-22, recorded 110,460 tons of generated coal ash disposed of in MSW or non-coal ash industrial landfills.

Produced and excavated ash material removed from coal-fueled plants and coal ash impoundments were reported as not used in structural fill projects. The reporting of zero placement of CCR and CCP within structural fills is a result of being governed by the Coal Ash Management Act of 2014, beneficial use within STAR® Units located at Duke Energy's Buck, Cape Fear, and H.F. Lee facilities, as well as better recovery systems. Disposal of produced and excavated ash material in coal ash monofills has increased as excavation of ash basins continues across North Carolina. Within FY 2021-22, 5,054,836 tons of CCR were placed in coal ash monofills.

Table V-1 shares information on the disposition of coal combustion wastes that intersected with landfill disposal. The information is derived from reporting of the two public utility companies that generate ash at their facilities across North Carolina.

Generator Annual Reporting	Coal Combustion By- products (tons) generated FY 2021-22		Ash (tons) excavated from
	Ash	Gypsum	impoundment
Total produced	628,190	708,526	4,168,852
Used as Structural Fill	-	-	-
Other Beneficial Uses	1,020,014	802,929	284,108
Disposed in MSW and Industrial Landfills [not Coal Ash monofills]	110,460	-	-

Table V-1 Coal Combustion By-Products and Impoundment Excavation

- Recycling efforts continue to increase at industrial facilities statewide.
- Management of CCR, which consists of bottom and fly ash, is produced from coal-fired electric power plants and disposed of in onsite CCR landfills. Coal combustion products (CCP) in the form of ash are predominantly reused as an ingredient in cement.
- Flue gas desulphurization (FGD) residuals, or synthetic gypsum, is the primary ingredient in drywall.
- Fly ash, slag, and bottom ash can be used as construction material such as gravel or fill.
- Session Law 2016-95 revising the Coal Ash Management Act of 2014, required that Duke Energy provide ash beneficiation projects capable of processing 300,000 tons of ash, reclaimed from surface impoundments, for cementitious products. The STAR® Units have been placed in service. Duke Energy has been addressing production challenges and will continue to take measures to improve feed ash quality as well as pursue equipment modifications to increase production.
- Duke Energy has three recycling sites in North Carolina located at the Buck Station (Spencer, N.C.), HF Lee Station (Goldsboro, N.C.) and Cape Fear (Moncure, N.C.).
- Duke Energy reported in FY 2021-22 that 802,929 tons of gypsum were sent to the drywall or wallboard industry for reuse.

3. Solid Waste Tax

The N.C. Department of Revenue reported solid waste tax distribution of \$23,661,520.28, which equates to 11,830,760 tons of taxable solid waste going into landfills within North Carolina and through transfer stations to landfills in neighboring states. The gap between reported disposed tonnage and tax-paid tonnage was due to waste at federally owned landfills on military bases and some specific waste streams received at MSW facilities (for example, biosolids) that are exempt from the solid waste tax. In addition, the large amount of excavated CCR impoundment wastes was not taxed because they were not transferred through a permitted solid waste facility.

Revenue from the solid waste tax was distributed to:

- Inactive Hazardous Sites Cleanup Fund 50 percent is used to fund the assessment and remediation of pre-1983 landfills
- Local governments 18.75 percent to counties and 18.75 percent to municipalities to assist with their waste and materials management programs
- General Fund 12.5 percent

The Solid Waste Tax proceeds and distribution are summarized in TableV-2 below.

TableV-2 N.C. Dept. of Revenue Solid Waste Tax Distribution

PROCEEDS		1st Quarter		2nd Quarter		3rd Quarter		4th Quarter		Totals
PROCEEDS AVAILABLE FOR										
DISTRIBUTION BEFORE COST	\$	6,061,915.00	\$	6,231,426.19	\$	5,943,597.15	\$	5,506,671.87	\$	23,743,610.21
LESS: REIMBURSEMENT UNDER										
SESSION LAW 2007-543	\$	-	\$		\$	-	\$	-	\$	-
					_		_			
LESS: COST OF COLLECTING	\$	19,681.25	\$	21,267.09	\$	20,215.92	\$	20,925.67	\$	82,089.93
PROCEEDS AVAILABLE FOR										
DISTRIBUTION	\$	6,042,233.75	\$	6,210,159.10	\$	5,923,381.23	\$	5,485,746.20	\$	23,661,520.28
		, ,								· · ·
DISTRIBUTION OF PROCEEDS										
INACTIVE HAZARDOUS SITES										
CLEANUP FUND (50%)	\$	3,021,116.88	\$	3,105,079.55	\$	2,961,690.62	\$	2,742,873.10	\$	11,830,760.15
AMOUNT AVAILABLE TO DISTRIBUTE										
TO CITIES (18.75%)	\$	1,132,918.83	\$	1,164,404.83	\$	1,110,633.99	\$	1,028,577.41	\$	4,436,535.06
AMOUNT AVAILABLE TO DISTRIBUTE	_		_		_		_		_	
TO COUNTIES (18.75%)	\$	1,132,918.83	\$	1,164,404.83	\$	1,110,633.99	\$	1,028,577.41	\$	4,436,535.06
GENERAL FUND (12.5%)	\$	755,279.21	\$	776,269.89	\$	740,422.63	\$	685,718.28	\$	2,957,690.01
TOTALS	\$	6,042,233.75	\$	6,210,159.10	\$	5,923,381.23	\$	5,485,746.20	\$	23,661,520.28
COMMENTS:										

^{1.} Solid waste disposal taxes are levied pursuant to Article 5G of Chapter 105 which provide for a per capita distribution of the proceeds.

Note: totals do not match DEQ budget reports for FY21-22 due to the timing of distributions from N.C. Department of Revenue (NCDOR). The table above was compiled using the following NCDOR data:

- 1st Quarter FY20-21: https://www.ncdor.gov/solid-waste-disposal-tax-distribution-quarter-ending-9-30-2021
- 2nd Quarter FY20-21: https://www.ncdor.gov/solid-waste-disposal-tax-distribution-quarter-ending-12-31-2021
- 3rd Quarter FY20-21: https://www.ncdor.gov/solid-waste-disposal-tax-distribution-quarter-ending-3-31-2022
- 4th Quarter FY20-21: https://www.ncdor.gov/solid-waste-disposal-tax-distribution-quarter-ending-6-30-2022

^{2.} A city or county is excluded from the distribution under Article 5G if it does not provide solid waste management programs and is not responsible by contract for payment for these programs and services, unless it is served by a regional solid waste management authority established under Article 22 of Chapter 153A of the General Statutes.

4. Per Capita Disposal Rate

Table V-3 below shows the history of North Carolina's per capita disposal rate, including the impact of including excavated CCR on that rate. The table shows the baseline measurement of solid waste disposal in the benchmark years of FY 1990-91 and 1991-92 as well as the most recent 15 fiscal years. Two calculations were performed to determine per capita waste this fiscal year – one showing disposal per capita for wastes generated during the fiscal year and the other including both generated waste plus excavated CCR.

Table V-3 North Carolina's Per Capita Disposal Rate

Fiscal Year	NC Population	MSW and C&D Disposed [tons]	MSW per Capita [tons]	Coal Ash Disposed [tons]	MSW minus Coal Ash Disposed [tons]	MSW minus Coal Ash Disposed per Capita [tons]
2021-22	10,556,299	14,024,453	1.33	0	14,024,453	1.33
2020-21	10,587,440	13,949,017	1.32	0	13,949,017	1.32
2019-20	10,508,254	13,916,869	1.32	127,005	13,789,864	1.31
2018-19	10,401,960	13,846,258	1.33	32,809	13,813,449	1.35
2017-18	10,283,255	11,651,999	1.13	643,808	11,008,191	1.07
2016-17	10,155,942	11,385,939	1.12	1,678,882	9,707,057	0.96
2015-16	10,056,683	11,323,734	1.13	743,822	10,579,912	1.05
2014-15	9,953,687	9,635,874	0.97	Not Measured	9,635,874	0.97
2013-14	9,861,952	9,273,571	0.94	Prior to	9,273,571	0.94
2012-13	9,765,229	9,149,130	0.94	FY15-16	9,149,130	0.94
2011-12	9,669,244	9,443,380	0.98		9,443,380	0.98
2010-11	9,586,227	9,467,045	0.99		9,467,045	0.99
2009-10	9,382,609	9,395,457	1.00		9,395,457	1
2008-09	9,227,016	9,910,031	1.07		9,910,031	1.07
2007-08	9,069,398	11,284,712	1.24		11,284,712	1.24
2006-07	8,860,341	11,837,104	1.34		11,837,104	1.34
2005-06	8,682,066	11,765,183	1.36		11,765,183	1.36
1991-92 [Benchmark]	6,781,321	7,257,428	1.07		7,257,428	1.07
1990-91	6,632,448	7,161,455	1.08		7,161,455	1.08

Note: MSW disposal data were updated based on additional report submittals.

C. Municipal Solid Waste Landfill Capacity

The total remaining capacity of North Carolina's 41 active permitted MSW landfills measures approximately 377 million cubic yards, equating to approximately 221 million tons based on a calculated average compaction rate of 0.59 tons of waste per cubic yard of air space. The capacity does not account for imported or exported waste. The state capacity calculates to 20 years of waste disposal should the rate of landfill use remain steady at last fiscal year's rate of approximately 11.1 million tons per year for all active MSW landfills. Continued efforts to increase recycling and material diversion will help maximize landfill capacity.

Overall, current and future landfill capacity in the state is sufficient, and all regions have access to adequate disposal capacity. However, the state's landfill capacity is not uniformly available statewide due to permit conditions, franchise arrangements, service areas, population densities, and distances. Some regions have limited disposal options and may be subject to higher disposal costs and possible disruptions in service should facilities close or fuel costs become prohibitive due to transport to distant facilities.

As shown in Table V-3 above, the disposal of coal ash in MSW landfills did not occur in FY 2021-22. The downward trend for the past several years has favorably affected MSW landfill capacity in the State.

Tabulation of MSW and C&D landfill capacity can be found in the FY 2021-22 Landfill Capacity Report contained on the following website: https://deq.nc.gov/about/divisions/waste-management/solid-waste-section/solid-waste-facility-lists-presentations-and-annual-reports/solid-waste-management-annual-reports.

1. Industrial Landfill Disposal

In North Carolina, 11 out of 13 active permitted industrial landfills disposed of various types of industrial waste originating from internal operations. The majority of industrial landfills are located where the waste is produced. The largest volume of waste disposed into industrial landfills is at electric power plants and from the paper product industry, which disposes of sludge and wood ash. Tabulation of landfilled industrial waste can be found in the FY 2021-22 Solid Waste Management Annual Report folder, located online at: https://deq.nc.gov/about/divisions/waste-management/solid-waste-section/solid-waste-facility-lists-presentations-and-annual-reports/solid-waste-management-annual-reports.

2. Composting and Mulching

A total of 58 composting and an additional 16 permitted mulching operations continued to divert organics from the municipal solid waste stream.

Composting operations diverted 18,469 tons of food residuals produced from industrial food processors with an additional 34,263 tons of yard waste, wood waste, biosolids, and other wastes.

The combined composting and mulching operations managed more than 480,000 tons of feedstocks in FY 2020-21. Waste diversion through these operations continues to grow in importance. Currently, food waste diversion accounts for only 11 percent of feedstocks processed – an increase of two percent more than last year. These facilities have the available capacity to increase food waste diversion in North Carolina. Figure V-2 shows the fractions of materials used as feedstocks.

Feedstocks Composted / Mulched Other, 5% Food Waste & Food Processing Residuals, 11% **Grease Trap** Waste, 8% Yard Waste, 45% Wooden Pallets. 2% Sludge & Biosolids, 13% Animal Wastes, Clean Wood, 6% 10% Sawdust, 1%

Figure V-2 Feedstocks Composted / Mulched

3. Land Application

Septage waste land application is accomplished through staff permitting and compliance activities for more than 600 septage haulers, 187 septage detention or treatment (dewatering) facilities, and 115 land application sites (representing 1,768 acres).

While most of the land-applied waste is septic tank, portable toilet, and restaurant grease trap waste, the program also assists waste generators with other wastes and by-products to determine if they are suitable for beneficial use through land application. Examples of beneficially reused waste include wood ash and tobacco dust. Best management practices are followed for each by-product to assure the protection of public health and the environment after evaluation by staff and are included in the site operational plans.

Since septage haulers are permitted on a calendar year basis, the volumes of septic tank (domestic septage), portable toilet, and grease trap wastes pumped are reported for the previous calendar year. Approximately 234,498,657 gallons total of domestic septage, grease septage, and portable toilet waste was pumped in the calendar year 2021 compared to 245,963,533 pumped in the calendar year 2020. The decrease in total septage pumped from 2020 to 2021 was primarily due to a reported decrease in the amount of domestic septage pumped. The reported decrease in domestic septage pumped may reflect a start in the return of the workforce back from being home-based to a workplace during the pandemic. Figure V-3 below shows the gallons of septage pumped per year.

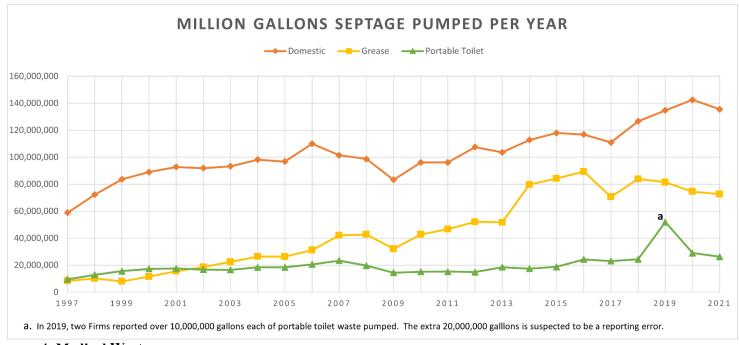


Figure V-3 Gallons of Septage Pumped Per Year

4. Medical Waste

During FY 2021-2022, four permitted medical waste treatment facilities that receive waste from off-site operated in the state. There are also nineteen alternative medical waste treatment technologies approved for use in the state that operate using a combination of waste shredding and steam sterilization, chemical, infrared, ozone, and heat to treat medical waste at individual generator locations.

Figure V-4 below shows the tonnage of medical waste treated at North Carolina's permitted medical waste treatment facilities during FY 2021-22. A total of 17,117.15 tons of medical waste generated in North Carolina and 9,682.33 tons generated from other states, totaling 26,799.48 tons, were treated. A total of 19,448.55 tons of treated medical waste was disposed of in landfills with a waste tonnage reduction to (incinerator) ash of 7,229.85 and 121.07 tons of cardboard recycled. Figure V-4 does not include medical waste treated from healthcare facilities that treat waste on-site.

These healthcare facilities are regulated by the N.C. Department of Health and Human Services; although, DEQ may address specific concerns regarding medical waste treatment such as packaged stored medical waste awaiting shipment and treatment device operation.

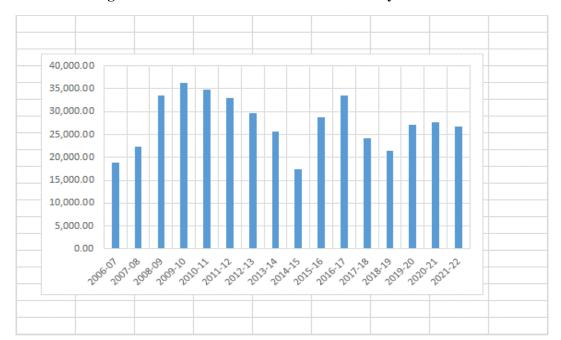


Figure V-4 Tons of Medical Waste Processed by Fiscal Year

5. Household Hazardous Waste

Household hazardous waste (HHW) is household items that are toxic, ignitable, corrosive or reactive. Household hazardous waste includes items such as household cleaners, pesticides, herbicides, fertilizers, pool chemicals, paints, automotive fluids, and batteries. These waste types are dangerous to human health and the environment. The Solid Waste Section recommends that citizens properly dispose of HHW at an approved collection site. Units of local government HHW collection sites may be temporary one-day events, commonly conducted in a physical structure, or permanent ongoing collection sites at bricks and mortar locations.

Twenty-three counties in North Carolina have permanent HHW collection sites (30 sites total). These 30 permanent sites are permitted facilities and collected 7,274,717.00 pounds or 3,637.36 tons of household hazardous wastes as shown in Table V-4 below.

Table V-4 Permanent HHW Facility Collections FY 2021-2022

Household Hazardous Waste	Pounds
Various paints	4,992,387.00
Flammable liquids and solids	710,617.00
Automotive oil, filters, and antifreeze	597,029.00
Lead-acid, cadmium, lithium and alkaline batteries	116,007.00
Mercury containing fluorescent light bulbs and other mercury-containing	118,647.00
materials	
Compressed gases	114,508.00
Poisonous materials such as insecticides, herbicides, fungicides and pool	170,761.00
chemicals	
Corrosive materials	183,882.00
Oxidizing substances	104,975.00
Aerosols	103,075.00
Smoke Alarms	0.00
PCB/Ballasts	500.00
Propane tanks	3,646.00
Fire extinguishers	23,914.00

Thirty-five counties, eleven municipalities, and two businesses held 48 one-day temporary HHW collection events during FY 2021-2022. The 48 events collected a total of 728,082.00 pounds or 364.04 tons of household hazardous wastes.

Figure V-5 below illustrates the amounts of HHW collected annually since FY 2010-11. A complete listing of locations of permanent HHW sites as well as current one-day events can be found at: https://deq.nc.gov/about/divisions/waste-management/hhw.

Although the collection of HHW is a costly endeavor, increasing numbers of units of local government as well as civic organizations, and private industries are arranging for this valuable service for North Carolina communities. The fiscal year total collected is 4,001.40 tons and the collection cost reported by units of local government for temporary and permanent collection events is \$6,627,937.47.

6,000.00

4,000.00

3,000.00

1,000.00

1,000.00

2,001.12 201.13

Figure V-5 Household Hazardous Waste in Tons by Fiscal Year

6. Facility Inspections

The Division of Waste Management's Solid Waste Section is responsible for conducting inspections/site visits at the following variety of solid waste management facility types:

- C&D Landfills over pre-regulatory MSW Landfills
- Closed Post-Closure Landfills
- Compost Facilities
- Construction & Demolition Landfills (C&DLF)
- Industrial Landfills
- Land Application Sites
- Land Clearing and Inert Debris Landfills (LCID)
- LCID Notification Landfills (open and closed)
- MSW Landfills
- Transfer Stations

- Coal Combustion Product Landfills and Structural Fills
- Household Hazardous Waste Collection Sites
- Material Recovery Facilities
- Medical Waste Treatment Facilities and Incinerators
- Septage Detention and Treatment Facilities
- Septage (hauler) Firms
- Tire Monofills
- Tire Processing / Collection Facilities
- Treatment and Processing Facilities
- White Goods Collection
- Yard Waste Notifications

7. Non-Facility Inspections and Evaluations

In addition to the facility types listed above, the Solid Waste Section also provides inspections and evaluations for the following:

<u>Illegal Dumping:</u> The Solid Waste Section provides technical assistance to residents and businesses on the proper management, recycling, or disposal of solid wastes. It investigates complaints of solid waste illegal dumping, working to have the sites cleaned up and taking enforcement action when necessary for the protection of human health and the environment. The Solid Waste Section also works with local governments to establish and maintain ordinances and programs that address littering and indiscriminate dumping in their communities, and to avoid illegal dumping by communicating disposal procedures and locations to residents, especially following a storm or other disaster.

<u>Disaster Response and Preparation</u>: The Solid Waste Section collaborates with federal partners, N.C. Department of Public Safety's Division of Emergency Management, and local governments to support the Federal Emergency Management Agency's National Response Framework Emergency Support Functions related to solid waste debris removal (ESF-3), oil and hazardous materials response (ESF-10), and animal mortality (ESF-11). DEQ staff assisted with preparation and response for Hurricane Ian in 2022 by continuing to develop and improve GIS (Geographical Information System mapping) tools for reporting, sharing, and summarizing information about the environmental incidents that DEQ handles during an emergency response. DEQ also worked to develop GIS tools for locating waste management facilities to assist with preparation in the storm's projected path and for disposal.

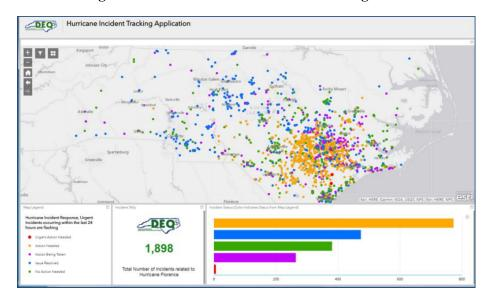


Figure V-6 Hurricane Incident GIS Tracking Tool

The Solid Waste Section continues to work with local governments to foster the message that disaster preparedness is essential, given the history of storm destruction in North Carolina, and encourages communities to establish pre-approved temporary debris storage and reduction (TDSR) sites for vegetative and demolition debris prior to an emergency or disaster. The department maintains a record of more than 650 of these pre-approved TDSR sites.

The Solid Waste Section assisted with response and clean-up following Hurricane Ian; evaluated and coordinated the review of five new TDSR sites with the State Historic Preservation Office and Natural Heritage Program; and coordinated with local governments and FEMA for the activation and subsequent clean-up of six TDSR sites. It also provided technical assistance with the proper disposal of storm debris. Because DEQ already had systems in place to communicate and conduct debris site reviews using virtual means and GIS tools like the one depicted above, it was able to continue activities remotely, with minimal interruption of the normal procedures.

<u>Tax Certifications</u>: The Solid Waste Section processes certification applications (see Figure V-7 below) for special tax treatment of facilities and equipment used in recycling of a solid waste or resource recovery from a solid waste. The Solid Waste Section has been processing these applications since the mid-1970s at no cost to the applicant. Recently the Solid Waste Section has launched a new online application tool that allows for a more efficient application process and helps the Department track applications as they go through the process.

In the past seven years, the Solid Waste Section has processed approximately 1,200 certification applications. Figure V-7 below shows applications received and approved for the past seven years, while Figure V-8 shows that these approximately 1,200 applications resulted in an estimated value (as reported by the applicant) of \$950 million in business equipment being exempted from local government property tax assessment. This amount does not include the value of the land and facility areas also exempted from local government tax assessment in that time frame since this data is not available. The department estimates that Solid Waste Section staff collectively spend time equivalent to two staff positions reviewing and processing tax certification applications, providing technical assistance, and conducting site visits for these facilities to determine whether the requested items comply with the general statutes and administrative code regarding special tax treatment. The estimated staff time does not include time spent by the department's Division of Environmental Assistance and Customer Service staff providing additional technical assistance for these applications.

North Carolina's Tax Certification program is very robust and provides property tax benefits to numerous companies and business types. Solid Waste Section personnel have reached out to environmental regulatory authorities with other Southeastern States (Arkansas, Florida, Georgia, Louisiana, and Virginia) to ascertain how their Tax Certification programs are similar (or differ from) North Carolina's. North Carolina receives far more applications to its program than any of the other states contacted, with 160 to 200 applications being received in a typical year. Of the States contacted, Arkansas was the next closest with 60 to 70 applications in a typical year. Tax Certification programs in other states appear to place more restrictions on the type of business that can apply. For example, in Louisiana and Arkansas, a company must be a commercial recycling business and in Florida, an applicant must be either a local/municipal government, or a private entity under contract with a local/municipal government.

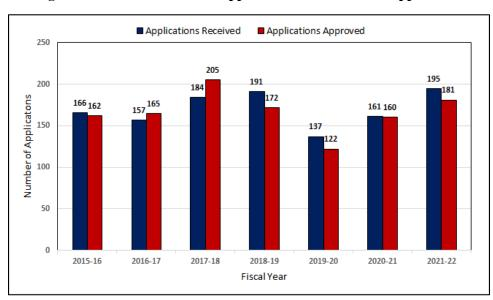
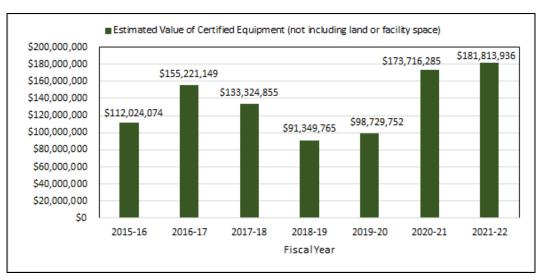


Figure V-7 Tax Certification Applications Received and Approved





8. Facility Operator Training and Public Outreach

The Solid Waste Section is committed to the protection of public health and the environment through education, inspections and compliance, and environmental monitoring. The section has a long-standing history of promoting training for the regulated community and public as required by statute as well as through technical assistance, collaboration, outreach activities, and customer service.

D. Local Government Waste Reduction Activities and Recycling Markets

Each unit of local government is required to report to DEQ annually about their solid waste management programs and waste reduction activities per G.S. 130A-309.09A. The <u>Solid Waste and Materials Management Reports</u> help produce a picture of waste reduction, recycling, and materials management efforts in North Carolina. This data offers information that helps gauge the breadth and relative effectiveness of local government programs in diverting materials from disposal and delivering them to industry for reprocessing. Data from these annual reports also helps document the trends in recycling and reuse program implementation, and the evolving nature of public materials recovery efforts in North Carolina.

The reporting process was modernized in FY2021-22 to allow local governments to complete the report online, consistent with annual reports for permitted solid waste facilities. The new reporting process improved the efficiency of local governments to complete reports and for DEQ staff to receive and review reports.

1. Source Reduction and Reuse Programs

Operating a source reduction or local reuse program can be a cost-effective way to help citizens reduce the amount of solid waste that is discarded. These programs are typically popular with residents and have the potential to be a low-cost opportunity to engage the community, creating awareness about strategies that can be used to reduce the cost of disposal. Despite these benefits, only 45 of North Carolina's counties and 42 out of 452 municipalities reported operating these programs. The number of total programs in the state has remained steady over the past five years, ranging from 87 to 92 local governments reporting source reduction and reuse programs each year. In general, waste prevention through source reduction and reuse does not seem to be a high priority for most communities.

Table V-5 below examines the types of source reduction and reuse programs operated by local governments during FY 2021-22.

Table V-5 Local Source Reduction / Reuse Programs in FY 2021-22

Number of Programs	Program Type	
	Backyard Composting	
39	33 Education Programs	
	18 Compost Bins Sales (2,505 total bins sold)	
	Public Reuse	
	17 Swap Shop Programs (67 swap shop locations)	
29	12 Paint Exchange Programs (25,134 gallons paint reused)	
	2 Reusable Dish/Utensil Loan Programs	
	7 Others (e.g., book swaps, pallet exchange, swap events)	
	Source Reduction	
	23 Promoting Food Waste Reduction	
(2)	32 Promoting Single-Use Plastic Reduction	
62	36 Promoting Junk Mail Reduction	
	43 Promoting Reuse and Donation	
	5 Promoting Other Source Reduction Activities	
87 Total Local Governments with Source Reduction or Reu		
07	Programs	

2. Local Government Recovery

Table V-6 below compiles local government materials recovery operations over the past five years. Local government recovery showed a small decrease in FY 2021-22 when compared to the previous fiscal year. Recovery of most materials was steady with a slight decrease in all material types collected except for construction and demolition debris. Factoring in the annual population growth results in a decrease in the amount recovered per capita.

Recovery totals for the past three years are lower than previous years due to a change in the methodology used to calculate the breakout of paper, plastic, metal, and glass from commingled recycling collection programs. Beginning in FY 2019-20, a portion of the commingled recycling tonnage is assumed to be contamination, or non-recyclable material, that gets removed and sent to the landfill for disposal. This results in a lower total recovery reflected in Table V-6 Local Government Recovery (Tons) FY 2017-18 through FY 2021- but is a more accurate estimation of true landfill diversion.

Decreases were also seen in the recovery of electronics and tires. Collection of these materials may continue to be impacted by the COVID-19 pandemic, which affected local government waste management programs beginning in FY 2019-20. Some local governments temporarily suspended special collection programs or reduced operational hours to maintain safe working conditions for staff, and services in these areas may not have returned to pre-pandemic levels.

Total recovery results from the past five years reflect a mature public recycling system that has maintained resiliency despite recycling market challenges beginning in 2018 and through the COVID-19 pandemic. Local governments operate a base level of programs and have maintained public participation in terms of material capture, even as the "evolving ton" of traditional recyclables generated in households becomes lighter over time. Highlights from Table V-6 will be examined in greater detail throughout this chapter.

Table V-6 Local Government Recovery (Tons) FY 2017-18 through FY 2021-22

Material	FY 2017-18	FY 2018-19	FY 2019-20	FY 2020-21	FY 2021-22
Total Paper	356,202	322,959	285,848	311,703	291,418
Total Glass	130,511	124,632	104,659	91,164	85,865
Total Plastics	38,388	40,611	39,444	38,185	36,993
Total Metal ¹	75,889	76,140	87,167	91,515	82,153
Total Organics ²	756,951	925,289	817,307	828,155	786,205
Special Wastes	9,010	9,400	8,720	9,693	8,839
Electronics	13,353	13,444	11,736	10,624	8,908
Construction and Demolition Debris	104,654	102,240	86,973	90,586	98,165
Tires ³	147,694	153,645	139,104	118,165	97,899
Other	4,034	2,004	2,118	961	1,078
Totals	1,636,686	1,770,364	1,583,076	1,590,751	1,497,522
Per Capita Recovery (lbs.)	318.32	340.39	301.30	300.50	283.72
Recovery Ratio (Recycling: Disposal)	0.15	0.13	0.11	0.11	0.11

¹ Includes white goods, aluminum cans, steel cans and other metals.

3. Recovery of Particular Materials

Public recycling programs play an important role in providing recovered materials to the supply chain for private manufacturing. Figure V-9 below provides a material-specific look at those materials diverted from disposal to economic use by local government recovery operations in FY 2021-22.

Glass, 5.7% Plastic, 2.5%

Metals, 5.5%

Fiber, 19.5%

Other, 0.1%

Electronics, 0.6%

Specialty

Wastes, 0.6%

C&D, 6.6%

Figure V-9 Characterization of Local Government Recovery

² Includes yard waste, pallets, wood waste and food waste.

³ Tons of tires listed as recovered includes only those tires originating from within North Carolina that were processed in North Carolina. Data on the recovery of North Carolina-originated tires that were exported outside of the state is not available.

The single largest category of material recovered by local governments continues to be organics. This category includes vegetative debris, clean wood (unpainted and untreated dimensional lumber), pallets, food waste, and oyster shells. The recovery of vegetative debris or yard waste is accomplished through public and private mulching and composting, though boiler fuel and other energy markets are also an important destination for yard waste collected by local governments. For a detailed look at the management of yard waste in FY 2021-22, please see the section titled Yard Waste Management.

The annual recovery of organic materials can be erratic because yard waste recovery can vary widely from one year to the next due to weather conditions and storm events. During FY 2021-22, organics constituted more than 52 percent of the total local government recovery. As in past years, fiber, or paper products, constituted the next largest category of recovered materials at 19.5 percent. However, construction and demolition debris contributed the third-largest percentage of recovered materials, surpassing tires due to the decrease in tire recovery and increase in construction and demolition debris recycled.

4. Recovery of Traditional Materials

Traditional recyclable materials are the items or materials that most citizens think of when reflecting on recycling. These materials include fiber or paper (corrugated cardboard, magazines, newspapers, office paper, and residential mixed paper) and containers (aluminum beverage cans, glass bottles, and jars, plastic bottles and containers, and steel food containers). These materials are common in households, though they are also found in the workplace, bars, restaurants, and away-from-home settings such as parks and other public venues.

In FY 2021-22, North Carolina's local government recycling programs reported recycling 430,212 tons of traditional materials (glass bottles and jars, plastic containers, metal cans, paper, cartons, and cardboard). The EPA has provided the Waste Reduction Model to help estimate the carbon dioxide equivalent emissions avoided from recycling instead of landfilling discarded materials. In most cases, manufacturing products from recycled material use less energy than manufacturing products from raw materials, which translates to fewer fossil fuels burned and reduced emissions of greenhouse gases that contribute to climate change. Recycling instead of landfilling these traditional materials resulted in greenhouse gas emissions savings of 1,136,754 metric tons of carbon dioxide equivalent, which is equivalent to removing the annual emissions of 241,349 passenger vehicles.

The total amount of traditional materials recovered by weight by public recycling programs in FY 2021-22 decreased 6.1 percent compared to the previous fiscal year. While this represents a small decline, the recovery of fiber and containers for the past three years is lower than in previous years due to a change in methodology beginning in FY 2019-20. In previous years, all materials collected through commingled recycling programs were allocated as recycled fiber or container materials. However, a portion of the collected commingled mix is known to be contamination, or non-recyclable material, that gets removed for landfill disposal. Beginning in FY 2019-20, a percentage of the commingled mix is subtracted as contamination to provide a more accurate estimate of the true recycling resulting from commingled programs. In FY 2021-22, nearly 20 percent of commingled tons were removed as contamination, as discussed in Collection of Commingled Recyclables below.

Fiber recovery during FY 2021-22 decreased by 6.5 percent compared to FY 2020-21. This decrease follows a 9 percent increase from the previous fiscal year, which resulted from a spike in cardboard and mixed paper recapture influenced by market prices and an increase in shipping boxes from e-commerce during the COVID-19 pandemic. This year's decrease likely indicates a return to typical rates of fiber recovery.

Container recovery during FY 2021-22 decreased by 5.3 percent compared to the previous year. This follows the overall trend of decreased tonnage for traditional materials, which is partially due to the expanded practice of "lightweighting," in which product manufacturers and distributors reduce packaging and use lighter materials to increase energy efficiency in shipping and processing. The decreased weight of materials entering the recycling stream can lead to a decrease in overall tonnage despite similar levels of participation and collection. Furthermore, the collection of glass for recycling has declined in recent years as some communities have removed glass from the mix of commingled materials accepted in curbside recycling. Efforts to counteract this trend are discussed in Recycling Market Developments in FY 2021-22 below.

The overall changing make-up of traditional materials recovery is known in the recycling industry as the "evolving ton," and this phenomenon is not unique to North Carolina. Figure V-10 below documents the trend in the recovery of traditional materials over the past 20 years. As discussed previously, FY 2019-20 was the first year calculating and removing a portion of the commingled recycling tons as contamination.

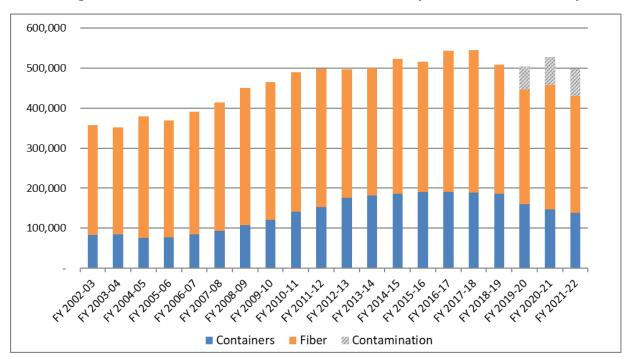


Figure V-10 20-Year Local Government Traditional Recyclable Material Recovery (Tons)

5. Recovery of Construction and Demolition Materials

Local government recovery of C&D debris includes the capture of materials generated by construction and/or demolition activities. Materials in this waste stream include shingles, vinyl siding, sheetrock, carpet, and aggregate (brick, block, and other rubble).

Clean lumber and wooden pallets, corrugated cardboard, and scrap metal may also be generated as a result of construction and demolition activities, though for the sake of this report when these materials are recycled by local governments they are included in categories for organics, metal, and paper.

Local governments have increasingly looked to the C&D waste stream for recycling success, and this has increased as new construction remains strong across the state. Recycling efforts focused on the C&D waste stream can yield impressive tonnage results. A large makeup of C&D recycling tonnage can be attributed to the recovery of aggregate such as concrete and brick. This material is relatively easy to recover at disposal facilities such as C&D landfills, and it can be processed into a gravel substitute that can provide substantial cost avoidance through a decreased need to purchase new gravel. Construction and demolition recycling in FY 2021-22 increased slightly from the previous year, with 98,165 tons reported. Figure V-11 below illustrates the change in the amount of C&D materials captured by public programs since FY 2006-07.

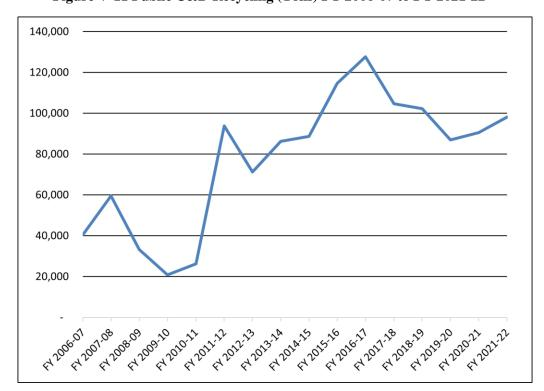


Figure V-11 Public C&D Recycling (Tons) FY 2006-07 to FY 2021-22

6. Plastic Recycling in North Carolina

Total plastic recycling by local governments in North Carolina decreased from 38,185 tons in FY 2020-21 to 36,993 tons during FY 2021-22. This continues a general trend of declining plastic recovery since FY 2015-16. This decrease may be explained in part by the continued light-weighting of consumer bottles, occurring because plastics manufacturers are advancing packaging designs to use less plastic to create containers that are the same size. This means that more plastic bottles need to be collected to achieve consistent recycling tonnage. A national 2020 Post-Consumer Plastic Recycling Data Report also shows a general declining plastic bottle recovery trend following a peak in 2014. The report estimates a 27.2% recycling rate for plastic bottles nationally in 2020. In North Carolina, FY 2018-19 has been the only year since FY 2015-16 that plastic recovery by local governments increased. Figure V-12 below illustrates the public recovery of plastic over the past 20 fiscal years.

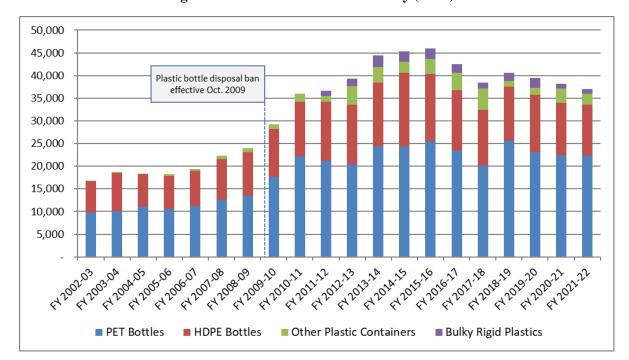


Figure V-12 20-Year Plastics Recovery (Tons)

Plastic bottles made of PET and HDPE combine to represent 91 percent of all plastic materials recovered by local governments in FY 2020-2. They have strong markets in North Carolina and the southeastern U.S. non-bottle plastic containers such as cups, tubs, and 'clam-shell' style plastic containers (collectively known as Other Plastic Containers) along with larger bulky rigid plastic durable items such as buckets, totes, and carts had been a growing sector of total plastics recovery but has slowed in the past few years due to weaker markets for those materials. However, recycling processors are putting more emphasis on capturing polypropylene so recovery may grow in the coming years.

7. Collection of Commingled Recyclables

The nature of public recycling collection has changed substantially during the past two decades, with the public recycling system moving from the collection of source-separated (sorted) materials to the collection of commingled or mixed recyclables. The recycling industry uses the term commingled to describe when commodities of different types are mixed for collection and processing. The collection of mixed recyclables is commonly known as single-stream recycling. The benefits of single-stream recycling include increased collection efficiency and public participation due to the ease of use. The transition to a single-stream collection system has been enabled by the establishment of mechanized Materials Recovery Facilities (MRFs) where mixed recyclables are processed, sorted, and prepared for sale in the recovered materials marketplace. North Carolina is home to 17 MRFs that process the recyclables collected by public recycling programs.

As communities across the state moved to the collection of mixed recyclables, they have become less connected to or aware of the constituents in the mixed or commingled materials that their programs collect. Those constituents are the traditional recyclable materials, or cans, bottles, and paper that are discussed in the earlier section, titled Recovery of Traditional Materials. When local governments submit their Local Government Solid Waste and Materials Management Reports to the state, they are asked to provide data on the amounts and types of recyclable materials that they have collected. Increasingly, the

materials are not reported by individual commodities but instead as "commingled" tons. Figure V-13 below examines the reporting of commingled versus source-separated tonnage by communities over the last 20 years.

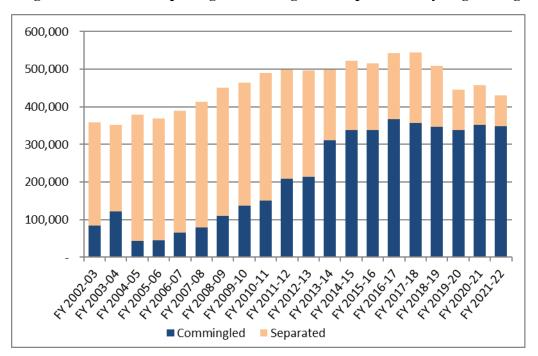


Figure V-13 20 Year Reporting of Commingled vs. Separated Recycling Tonnage

When communities report commingled recycling tonnage, it becomes necessary to make assumptions about the constituents of those commingled materials to project recycling by individual commodities. As explored earlier in the Recovery of Traditional Materials section, the changing makeup of the traditional material stream is known as the evolving ton. There are a variety of forces acting on the mix of materials in the commingled ton from the adoption of paperless news consumption to changes in the types of packaging used in consumer goods.

Each year, the MRFs processing the commingled materials in North Carolina are asked to voluntarily provide data on the composition of the commingled materials they process. This information is used to produce an average materials composition that is then used to project the recycling of individual materials – from paper and plastic to aluminum and steel cans to glass bottles and jars. The influence of the determination of the make-up of the commingled ton has become increasingly important as more recyclables are reported as commingled.

The fiscal year 2019-20 marked an important change in the calculation of commingled tons to project the recovery of individual materials. Beginning in FY 2019-20, contamination is factored in as a percentage of the commingled mix. Contamination is defined as non-recyclable items that are placed in the recycling bin and cannot be recovered for recycling. Common examples include plastic bags, takeout containers, food waste, rubber hoses, wires, and textiles. While contamination has always been a part of the commingled mix of recyclables, more attention and focus have been placed on efforts to reduce levels of contamination in the past few years and better information is being collected to measure the amount of contamination. In FY 2021-22, MRFs reported an average contamination level of 19.7 percent. This proportion (68,694.03 tons of contamination) of the total commingled recycling tonnage (349,029 tons) is assumed to be removed by the MRFs and sent for landfill disposal, decreasing the actual recycling tons to

280,335. Figure V-14 below shows the constituents of the average ton of commingled recyclables collected in North Carolina in FY 2021-22.

Contamination 20% Mixed Plastics_ Mixed Paper 1% 30% HDPE Natural_ 1% HDPE Colored. 1% PET#1 4% Steel Cans Cardboard 2% Glass 18% Aluminum Cans 21% 1%

Figure V-14 Constituents per Average Ton of Commingled Recyclables in NC FY 2021-22

8. Public Electronics Recycling

North Carolina residents continue to have wide access to recycling programs collecting electronics and televisions. Local governments operate electronics recycling programs in response to citizen demand for responsible e-waste management options as well as to help the public comply with the state disposal ban on computer equipment and televisions that went into effect July 1, 2011. During FY 2021-22, 161 local governments indicated that they operated an electronics recycling program – many in partnership with another community. For example, in FY 2021-22, 33 municipalities indicated cooperating with their respective county to provide electronics recycling services, with the municipality collecting electronics from residents within their jurisdiction and then delivering the material to the county for further management. Table V-7 below describes the different types of electronics recycling services that communities offered in FY 2021-22.

Table V-7 Types of Local Government Electronics Recycling Programs in FY 2021-22

Number of Programs	Electronics Recycling Collection Method
108	Drop-off Program 392 Total Drop-off Sites Operated
33	Curbside Pickup
30	One-Day Event(s)
10	HHW Program
161	Total Local Governments Operating a Public Electronics Recycling Program

As indicated above, the most common strategy used to collect electronics is to accept them at staffed recycling sites or convenience centers. During FY 2021-22, 108 communities operated a combined 392 individual recycling sites statewide for electronics collection.

Data on the amount of material collected by public electronics recycling efforts measures the collection of televisions, computer equipment, and other electronics, including printers, scanners, cell phones, stereos, video players, and other low-grade electronic devices. The combined total tonnage of electronics recovered by local governments during FY 2021-22 decreased by 16.2 percent from FY 2020-21.

Although this decrease may demonstrate continuing impacts from the COVID-19 pandemic, during which many local governments suspended or limited special collection services, it also reflects the general national trend of declining electronics recycling tonnage, due in part to advancing technology and lighter material content of computerized electronics.

Figure V-15 below examines public electronics recycling efforts since FY 2008-09 and shows the relative amounts of televisions and other electronics recovered each year, with computer equipment broken out separately from other electronics beginning in FY 2019-20.

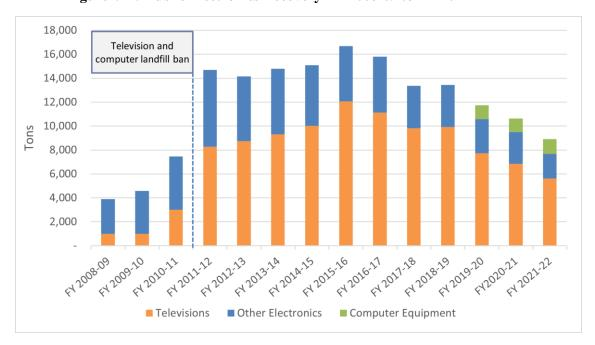


Figure V-15 Public Electronics Recovery FY 2008-09 to FY 2021-22

The collection of computer equipment increased by 10.2 percent from the previous year, with other electronics collections decreasing by 22.5 percent. The collection of televisions decreased 18 percent, from 6,848 tons last year to 5,614 tons this year. Television recycling has been tracked separately since FY 2008-09. Each year from 2008-09 through 2015-16, televisions constituted a proportionally larger amount of the total electronics collected and managed by public programs. The proportion of televisions remained relatively steady between 70 to 74 percent of total electronics recovery between FY 2015-16 through FY 2018-19. In the past three years, that proportion declined and now makes up 63 percent of total electronics recovery. It is likely that FY 2015-16 marked the peak in the recycling of Cathode Ray Tube (CRT) televisions in North Carolina. Compared to more modern Flat Panel Display (FPD) televisions, CRT televisions are substantially heavier and more difficult to handle for public recycling programs.

9. Types of Public Recycling Efforts

Public recycling programs employ different strategies to recover a range of materials, including the operation of curbside recycling programs, drop-off recycling programs, and other recycling programs that collect traditional recyclable materials from parks, schools, businesses, and multi-family properties. Public recycling programs also manage specialty wastes to divert potentially toxic materials from disposal. In addition, public recycling programs offer services that target specific waste streams such as construction and demolition debris, scrap metal, yard waste, and other organic materials such as food waste and oyster shells. Finally, North Carolina counties are statutorily responsible for providing services to collect and manage white goods and scrap tires, though in some cases these services may also be operated by municipalities on behalf of a county.

In addition to providing the types of services listed above, local governments can also implement policies and employ strategies that encourage or facilitate private-sector recycling activities without necessitating that public recycling programs directly or contractually provide a recycling service. Examples of these strategies include local disposal bans on materials, such as corrugated cardboard, mandatory recycling ordinances, and licensed hauler systems where service providers are required to offer recycling collection as a condition of doing business in a jurisdiction. These types of strategies encourage the growth of private sector recovery activities and infrastructure. In FY 2021-22, local governments reported the recycling of 1,503 tons of recyclables through these types of strategies.

10. Public Curbside Recycling Programs in North Carolina

Curbside recycling programs are facing challenges from increased processing and contamination charges from recycling processors following the transition to domestic recycling markets and cost models.

North Carolina local governments reported 311 publicly operated curbside recycling programs during FY 2021-22, as shown in Figure V-16 below. This represents a net decrease of one compared to the 312 curbside programs reported in FY 2020-21. A summary of changes is provided below.

- Two municipalities began new curbside recycling programs:
 - Marvin began providing curbside trash and recycling services to its 1,950 households in April 2022.
 - Reidsville launched a voluntary subscription curbside recycling service during FY 2021-22 after the city-wide recycling program was ended in 2019. By the end of the fiscal year, approximately 400 of the City's 5,600 households have subscribed.
- Eight municipalities ended curbside recycling programs, including:
 - East Laurinburg dissolved as a Town at the end of FY 2021-22, thereby ending municipal recycling services for its 124 residences.
 - Gastonia ended its curbside program for 24,513 households due to contamination problems and increased costs.
 - o La Grange ended its curbside program for 1,250 households to avoid increased costs.
 - o Leland ended its curbside program for 10,744 households to avoid increased costs.
 - o Manteo ended its curbside program for 502 households to avoid increased costs.
 - o Pine Level ended its curbside program, which served 895 households.
 - o Ruth ended its curbside program for 159 households due to low participation and contamination.
 - o Saint James ended its curbside program for 3,992 households to avoid increased costs.
- Two local governments (Dover and Stokesdale) mistakenly did not report curbside programs in years past and were corrected in the FY 2021-22 data.
- Three municipalities now report curbside programs in Davie County due to a change in the recycling contract. Before this fiscal year, residents in Davie County and all of its municipalities received curbside

recycling service through the County. Recycling contracts were renegotiated at the beginning of FY 2021-22 and each municipality (Bermuda Run, Cooleemee, and Mocksville) now contracts for its curbside recycling program for residents. This results in three additional curbside programs being reported, even though they are not new programs.

With the cancellation of eight curbside recycling programs, residents in the affected communities must take recyclables to a drop-off collection site or independently subscribe to recycling collection service with a private company, if available in their area. The NCDEQ's Recycling and Materials Management Section in the Division of Environmental Assistance and Customer Service continues to work with municipalities that are interested to identify recycling solutions.

In addition to the canceled curbside recycling programs described above, the City of High Shoals suspended its curbside recycling program after operating for most of FY 2021-22. It will be counted as discontinued if not reinstated during FY 2022-23.

Despite the issues described above, curbside recycling continues to be the most popular way for citizens to access public recycling services in North Carolina. Through the 311 active programs, it is estimated that 2.21 million North Carolina households have access to publicly operated curbside recycling services. Excluding yard waste, just under half of all public recycling tonnage, or 48.5 percent, was collected by curbside recycling programs in FY 2021-22.

350 2,500,000 300 2.000.000 250 # Curbside Programs 1,500,000 200 150 1,000,000 100 500,000 50 FY209.10 F42004.05 F42005.06 F1200607 F42001.08 F42008.09 KY2010:11 FY2011.12 FY2012:13 FY2014.15 FY2017.18 FY2013-1A FY2015:16 K42016:17 FY2018-19 Fx2019:20 FY2020-22 Local Government Curbside Recycling Programs Households Served

Figure V-16 Local Government Curbside Recycling Programs and Households Served FY 2002-03 – FY 2021-22

11. Specialty Waste Management

Many counties and municipalities in North Carolina offer their residents the opportunity to recycle a wide range of additional materials beyond the traditional paper, bottles, and cans commonly collected in curbside and drop-off programs. These 'specialty wastes' include automotive-related materials such as oil, oil filters, and antifreeze as well as other ubiquitous household items such as cooking oil, dry cell batteries, and fluorescent lamps as shown in Table V-8 below. Recycling services for specialty wastes are typically provided at staffed collection locations such as county solid waste convenience centers or municipal public

works departments. Some communities only collect specialty wastes at temporary HHW collection events or programs, while others collect specialty wastes year-round.

Specialty waste tonnages can be affected by a range of factors, including a program's implementation or discontinuance, scheduling of special waste removal in relation to market price, and changes in local record-keeping and reporting. The scrap or reclamation value of a particular special waste can also impact its collection rate. For example, when the scrap value of lead is down, communities generally collect more lead acid batteries; whereas, when the scrap value of lead is high, residents are more likely to bring used lead acid batteries to private scrap yards where the batteries can be sold.

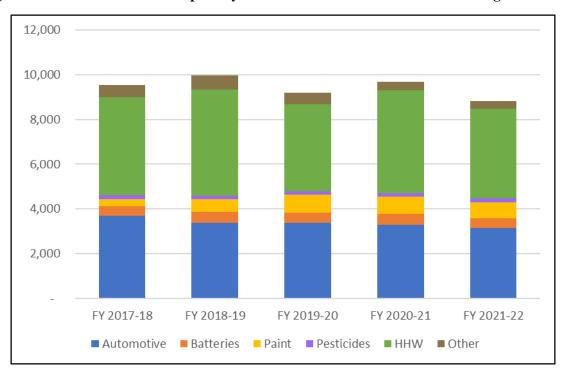
Two types of HHW programs are operated by local governments: temporary and permanent. Temporary HHW programs, also known as one-day events, are designed to collect HHW at a temporary location approved to be used for a single specific date or specified date range if concerning disaster debris cleanup. Permanent HHW programs are for the collection of materials year-round at a facility permitted by the Division of Waste Management. Some local governments accept materials from Very Small Quantity Generators (VSQGs), or businesses that generate small amounts of HHW and are not required to report to the Solid Waste Management section. Five local governments collected HHW from VSQGs in FY 2021-22, totaling 11,202 pounds of material. Information about HHW collection programs is available in the Household Hazardous Waste section above.

Table V-8 below shows the recovery of specialty wastes by local governments during FY 2021-22 and Figure V-17 shows a trend over the past five years. The most notable change in FY 2021-22 from the previous year is a reduction in the amount of HHW collected, although it is comparable to the amount collected in FY 2019-20. Some local governments described unusually high turnout to HHW events during FY 2020-21, resulting in an increase in HHW tons collected. This spike could be a result of more residents cleaning out houses and garages during COVID-19, in addition to catching up after some HHW collections and events were canceled early in the pandemic at the end of FY 2019-20. The overall amount of specialty wastes diverted through local government programs, including HHW programs, decreased by 9 percent from FY 2020-21.

Table V-8 Local Government Specialty Waste Management FY 2021-22

Specialty Waste Type	Number of	Tons
	Programs	Collected
Automotive		
Used Motor Oil	112	2,975.24
Oil Filters	88	86.19
Antifreeze	64	95.49
Batteries		
Lead Acid Batteries	69	385.46
Dry Cell Batteries	27	23.34
Paint		
Paint Recycling	14	594.29
Paint Reuse (Exchange Program)	11	144.52
Pesticides		
Pesticides	18	42.75
Pesticide Containers	45	122.65
HHW		
Permanent HHW Programs	22	3,637.36
Temporary HHW Events	28	364.04
Other		
Lights Containing Mercury	49	60.47
Propane Tanks	32	96.96
Used Cooking Oil	61	194.62
Other	11	15.36
Total		
Total Specialty Waste Recovery	147	8,838.75

Figure V-17 Local Government Specialty Waste Tons Collected FY 2017-18 through FY 2021-22



12. Yard Waste Management

The overall amount of yard waste managed by local programs in FY 2021-22 decreased by 5 percent from FY 2020-21. Of the 890,211 tons managed by municipalities and counties during FY 2021-22, 768,404 tons of yard waste were diverted from disposal in four main ways: delivery of materials like leaves to gardeners and farmers (end-users); processing by local government mulching and composting operations; mulching and composting of locally collected materials at private facilities; and sale of yard waste materials to boiler fuel and other energy markets. Table V-9 below examines the use of these strategies in FY 2021-22 and compares that to FY 2020-21.

A portion of locally managed yard waste is disposed of in LCID landfills, which is allowed under the disposal ban. However, as in past years, not all the material delivered to LCID facilities may be disposed of. Some of it may be converted by LCID operators to mulch, compost, or biomass fuels, undercounting actual total diversion.

Table V-9 Local Government Yard Waste Management FY 2020-21 and FY 2021-22

Destination of Materials	FY 2020-21 Tons Managed	FY 2021-22 Tons Managed
End Users (direct delivery)	46,976	34,823
Local Mulch/Compost Facility	589,553	595,178
Local Government Yard Waste Diverted to Private Mulch and Compost Facilities	138,345	108,771
Wood/Yard Waste Fuel Markets	33,966	29,632
TOTAL DISPOSAL DIVERSION*	808,839	768,404
LCID Landfill*	146,437	121,807
YARD WASTE TOTALS	955,276	890,211

^{*} Yard waste tons delivered to LCID landfills are not included in diversion calculations.

The total amount of yard waste diverted from disposal since the implementation of the state's yard waste disposal ban in January 1993 is now at 16.9 million tons of material, which is equivalent to 27.3 million cubic yards of landfill space. This is shown in Figure V-18 below.

1,000,000 Hurricane Matthew 900,000 Hurricane 2003 Ice Hurricane Fran Storms Hurricane Floyd 800,000 Irene 700,000 600,000 Hurricane 500.000 Florence 400,000 Ice/Coastal Storms & Data 300,000 Changes 200,000 100,000 FY 2000.01 W. 2001.02 TY 2002.03 7 2003.0A FY 2004.05 FY 2005-06 FY 2007.08 F4 2008-08 TH 200.10 H1991.98 17 1999.00 FY 2006-01 FY 2010:11 FY 2011-12 FY 2018-19 FY 2019-20 K11998-99 FY 2013-14 FY 2014.15 NY 2012-13

Figure V-18 Local Government Diversion of Yard Waste from Disposal FY 1995-96 to FY 2021-22

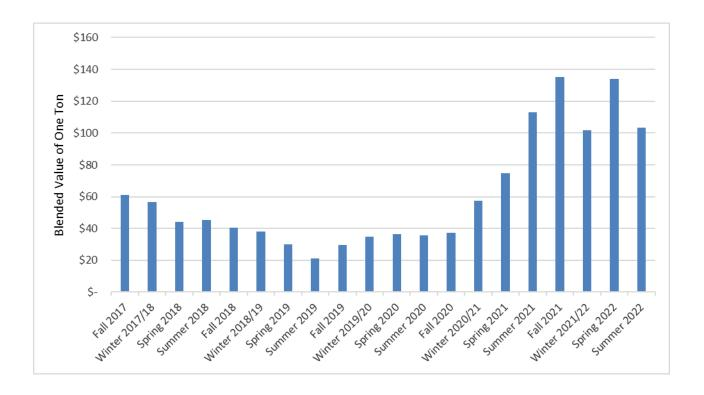
13. Recycling Markets and Prices

Recycling commodity prices fluctuated throughout FY 2021-22 but remained well above previous years' values following a substantial increase in FY 2020-21. After a year of skyrocketing fiber values, FY 2021-22 saw a slight decrease overall in fiber prices, with corrugated cardboard falling from \$171 to \$163 per ton. Aluminum cans and PET plastic saw the greatest increase in value this year, rising by approximately 14 percent and 22 percent, respectively. However, HDPE prices for both colored and natural materials were cut nearly in half, showing market variability between different plastic materials.

Figure V-19 shows a five-year history of the quarterly blended value, or weighted average price, of a ton of single-stream material at MRFs and Table V-10 below shows the calculation of the MRF blended value.

Figure V-19 Quarterly MRF Blended Material Values,

FY 2017-18 to FY 2021-22



Although market values of most commodities improved or stayed relatively steady during the course of the year, it is important to consider the makeup of the traditional recycling mix, as provided in Table V-10 below. Glass and contamination make up 40.8 percent of the weight of the commingled mix, both of which have a cost to manage. Although the blended value of a commingled ton remained higher than in previous years and ended the fiscal year at \$103.35, it still does not exceed the cost for MRFs to process the materials meaning that most local governments are charged a tipping fee to drop off recyclables.

In addition to the cost, contamination continues to be an operational challenge for MRFs. To meet the expectations of domestic markets and the stricter standards of international markets, these facilities have added labor, slowed production lines, and invested in equipment to remove contaminants and produce higher-quality outgoing commodity bales. While the improved quality of recycling is favorable, these adjustments require increased per-ton processing costs which are directly passed on to customers, including local governments.

Table V-10 Calculation of MRF Blended Material Value, Summer 2022

Material	Percent of a MRF Ton	Market Price Per Ton	Proportional Value in a MRF Ton
Aluminum Cans	1.4%	\$1,720.00	\$24.86
Steel Cans	2.2%	\$174.00	\$3.91
PET	4.2%	\$660.00	\$27.56
HDPE Natural	0.8%	\$1,040.00	\$8.35
HDPE Colored	1.3%	\$580.00	\$7.45
Corrugated Cardboard	18.3%	\$163.33	\$29.90
Mixed paper	30.0%	\$78.33	\$23.52
Glass	21.1%	-\$39.87	-\$8.42
Contamination	19.7%	-\$70.00	-\$13.79
Total			\$103.35

Figure V-20 below shows the history of paper pricing throughout the past 20 years, demonstrating the fluctuating aspects of commodity markets. The value of cardboard and mixed paper remained high after improvements during FY 2020-21, maintaining prices experienced before global market fluctuations caused by China's National Sword policy in 2018.

Figure V-20 Market Prices Received for Fiber Materials by Major North Carolina Processors Since 2002

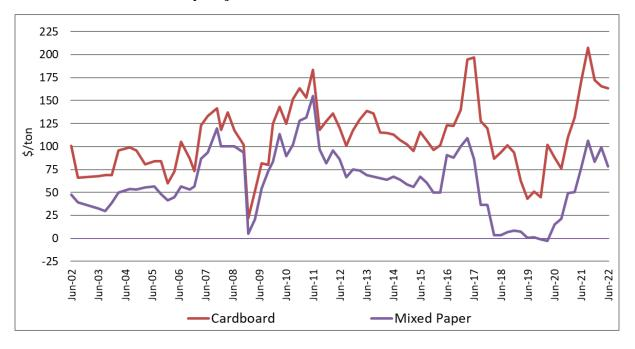


Figure V-21 shows 20-year pricing for three key container materials: aluminum, PET, and HDPE. Aluminum and PET values increased while HDPE colored and natural values decreased by nearly half after hitting record-high values in the fourth quarter of FY 2020-21.

2500

2000

1500

500

1500

1500

Aluminum PET HDPE - Natural HDPE - Color

Figure V-21 Market Prices Received for Select Container Materials by Major North Carolina Processors Since 2002

14. Recycling Market Developments in FY 2021-22

North Carolina's private-sector recycling economy continued its strong momentum during FY 2021-22. The state's longstanding recycling grant programs supported key infrastructure investments, including several MRF facility upgrades. American Recycling (now Sonoco Recycling) in Candler received grant funding to purchase an optical sorter to capture polypropylene bottles and containers that were previously going to landfill. North Davidson Garbage Service in Lexington received grant funding to purchase a wheel loader to manage incoming recycling loads more efficiently, allowing the company to grow the business and handle more recycling volume. Sonoco Recycling in Raleigh received grant funding to purchase an optical sorter to remove contaminants from the fiber stream to produce higher quality and more marketable products. Improved efficiency and automation will allow the state's MRFs to stay competitive, handle increasing recycling volumes as the population continues to grow, and adapt to the evolving ton.

Another focus area of the state's recycling grant programs during FY 2021-22 was the diversion of food waste, which makes up 24 percent of landfill disposal according to national data from the Environmental Protection Agency. With support from state recycling grants, seven local governments and three private businesses made investments to recover more food waste for composting. Henderson County and New Hanover County made upgrades to their permitted compost facilities. Durham is expanding a curbside compost pilot, and Chapel Hill, Cary, Davidson, and Asheville/Buncombe County launched compost dropoff sites. Crown Town compost expanded its compost collection service in the Charlotte region and McGill Environmental and Gallins Family Farm made upgrades to their permitted compost facilities in Sampson and Davie Counties. Efforts to continue reducing food waste will be bolstered in FY 2022-23 with the launch of the statewide Use the Food NC campaign which promotes eating, donating, composting, or anaerobically digesting food before landfilling.

Beyond MRF upgrades and composting, the state's Recycling Business Development Grant program continued to build more domestic markets for materials affected by international import bans, specifically mixed paper and non-bottle plastics. Twelve of the 15 business grants awarded in the calendar year 2022 qualified as priority projects and will expand recycling markets for target materials. Seven of those project

support equipment and infrastructure purchases to increase the quantities and types of recyclable plastic the companies process, including styrofoam, plastic films, large rigid plastics, and other manufacturing and industrial plastic scrap.

Grant funds in FY 2021-22 also supported equipment purchases for a start-up copper smelting facility in Shelby. With the buildout of the new facility, AMES Copper Group will invest \$70 million and create 130 jobs to support the smelter plant which will recycle and purify more than 50,000 tons of scrap copper annually.

Another major facility investment was completed during FY2021-22 by Liberty Tire who opened a new state-of-the-art rubber mulch manufacturing facility in Sanford. The facility employs 27 staff with plans to grow and produces 70 million pounds of rubber mulch annually using recycled tires.

An important part of supporting North Carolina's recycling infrastructure is connecting generators of recyclable materials with markets. G.S. 130A-309-06 directs DEQ to maintain a directory of recycling and resource recovery systems in the state. In May 2022, DEQ staff updated the longstanding North Carolina Recycling Markets Directory to include an interactive mapping feature and improve overall user experience and functionality. The directory complements the work of staff allowing generators to discover nearby recyclers to keep materials out of the landfill and advance the state's circular economy.

As referenced in Table V-6 above, recovery of glass bottles and jars through local government recycling programs has declined over the past five years. To slow and potentially reverse the downward trend, staff from DEQ's Recycling and Materials Management Section engaged industry stakeholders beginning in the Spring of 2021 to develop strategies for increasing the amount of glass recycled. DEQ held a series of meetings during the first quarter of FY 2021-22 with industry partners including Anheuser-Busch, Ardagh, the Glass Recycling Foundation, the Glass Packaging Institute, Owens-Illinois, Sierra Nevada, the Southeast Recycling Market Development Council, and Strategic Materials. The group agreed that investment was needed to improve the process for sorting glass at MRFs and to bring glass recycling back to communities that had removed it. As a result, DEQ launched a new Glass Equipment and Infrastructure recycling grant opportunity in October 2021. With a set of five competitive applications received, DEQ leveraged partnership funding from the Glass Recycling Foundation which contributed \$35,000 in addition to the \$200,000 available from the state. All five applications were funded in May of 2022, including three grants to expand or establish community glass recycling programs and two grants to purchase glass cleaning equipment at MRFs. Combined grant funds and applicant matching funds will result in an investment of more than \$600,000 and positively impact recycling programs for nearly 2.6 million North Carolinians.

E. Scrap Tire Management Program

1. Scrap Tire Management

Whole scrap tires were banned from disposal in landfills by G.S. 130A-309.10 in 1990. The Solid Waste Section administers the Scrap Tire Management Program, part of which is the Scrap Tire Disposal Account Fund. The Account Fund was created to provide each qualifying county that incurred a Program deficit with additional funds for the disposal and recycling of scrap tires. To fund the 1993 statute, the General Assembly imposed a 1 percent tax on the sale of new large tires (bus, tractor-trailer, and construction equipment tires) and a 2 percent tax on the sale of new small tires (automobile tires). The statute requires that each county provide at least one collection site at no cost to the public and businesses for the disposal of qualifying scrap tires. Counties receive a quarterly tax distribution from the DOR to be used for scrap tire program operational

costs. In the past, some of the tax collected was allocated to the scrap tire disposal account fund. However, Session Law 2013-360, Senate Bill 402 eliminated the tax money allocated to the scrap tire disposal account fund. Currently, money is distributed to the Account Fund annually from the General Fund. Table V-11 shows the revenue and distribution of the taxes FY2021-2022.

Table V-11 Distributions of Scrap Tire Tax Revenue

Net Tax Collections by the N.C. Department of Revenue	\$24,556,442.88
Dept. of Revenue Cost of Collecting	\$325,343.56
Amount distributed to counties (70%)	\$16,961,769.50
Amount distributed to the General Fund (30%)	\$7,269,329.82

Money allocated to the Division of Waste Management from the General Fund is used to provide additional funding to counties in the form of a grant for the cleanup of illegal tire dumps and for county-incurred deficits in their scrap tire management programs. Scrap tire legislation requires the Division of Waste Management to consider county efforts to avoid free disposal of out-of-state tires and other ineligible tires and county program efficiency in using allocated funds when making decisions about grant awards. Table V-12 below provides an overview of the Scrap Tire Disposal Account Fund.

Table V-12 Scrap Tire Management Account

Balance of Funds as of July 1, 2021		\$231,100.06
Cost Overrun Grants to Counties July 2021	[\$229,033.14]	
Cost Overrun Grants to Counties January 2022	[\$201,897.50]	-
Clean Up Grants to Counties	[\$2,133.53]	-
Total Debits		[\$433,064.17]
Transfer from General Fund	\$420,000.00	
Total Credits	-	\$420,000.00
Ending Balance June 30, 2022	-	\$218,035.89

2. County Tire Disposal

Eighty-five county programs, including one regional program (the Coastal Regional Solid Waste Management Authority, which serves Carteret, Craven and Pamlico Counties), applied for the Scrap Tire Disposal Account Fund Grant during the fall and spring (a total of two grant cycles) of FY21-22. It was reported that they collected 107,523.46 tons of scrap tires and spent \$11,028,669.62 on disposal costs and received \$7,916,492.48 from the scrap tire disposal tax. The counties requested \$2,926,511.17 in grant requests and received \$430,930.64 in grants. The average contract disposal cost is \$93.64 per ton; however, that cost can vary based on tonnage, contract agreement, and distance from the disposal and recycling facility. The maximum contract disposal cost reported is \$197.87 per ton.

The FY 2021-2022 <u>Local Governmental Annual Report</u> (LGAR) submitted by each county shows that they collected a total of 208,171.72 tons of scrap tires and spent a total of \$19,713,033.65 for scrap tire management and disposal and recycling. County reports state that they received a total of \$16,460,400.19 in revenue to operate the scrap tire management programs The average contract disposal cost is \$197,130.34 however the cost can vary based on tonnage, contract agreement, and distance from the disposal and recycling facility. The maximum contract disposal cost reported is \$2,081,127.64.

3. Tire Disposal and Recycling

In FY 2021-2022, North Carolina tire processors reported they received 210,639.26 tons of scrap tires from North Carolina counties and 73,423.52 tons of scrap tires from other states. Some tire sellers bypass county scrap tire collection sites and have scrap tires taken directly to processors. Reuse or disposal is shown in Table V-13 and Figure V-22 below. Scrap Tire Cost Overrun Grants are summarized in Table V-14 below. As shown in those tables, each county that applied for a grant award was awarded a percentage of that amount. The tax proceeds distributions are a combination of two quarterly distributions dispersed by the N.C. Department of Revenue. Table V-16 below shows the Illegal Tire Dump Clean-Up Costs for the fiscal year.

Table V-13 Final Disposal/Recycling of Tires (tons)

Scrap tires disposed (landfill)	143,883.29
Scrap tires used as fuel	55,175.09
Scrap tires used as crumb rubber	43,813.35
Scrap tires re-used or re-capped	14,496.98
Scrap Tires used in civil engineering	0
Scrap tires used for other purposes	9,797.97
Scrap tires used as mulch	8,741.15
Scrap tires stockpiled	9,379.72
Scrap tire stockpiled after FY end	[1,224.77]
Total scrap tires received	284,062.78

Figure V-22 Final Disposal of Scrap Tires in NC

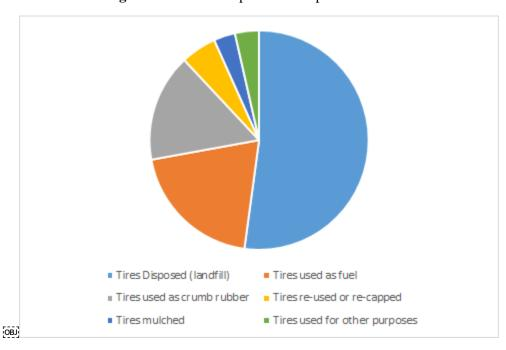


Table V-14 Scrap Tire Cost Over-Run Grant October 2020-March 2021 Grants Awarded July 2021

County	Requested Cost Over-run Amount	Two-Quarterly NCDOR Tax Distributions	Awarded Amoun
	Grant Period [six-	Disposal Account	Disposal
Applicant County	months] Tax Proceeds	Fund Grant Amount	Account Fund
. 11 1	from NCDOR	Requested	Grant Awarded
Alleghany	\$7,364.62	\$8,129.78	\$810.90
Ashe	\$17,810.56	\$22,755.96	\$2,252.50
Avery	\$11,615.28	\$7,719.72	\$593.60
Beaufort	\$30,393.97	\$24,931.51	\$2,252.50
Brunswick	\$91,733.60	\$5,278.75	\$540.60
Carteret, Craven, Pamlico	\$119,984.93	\$45,507.44	\$3,975.00
Catawba	\$102,274.99	\$90,580.93	\$15,407.10
Cherokee	\$18,832.53	\$8,502.49	\$810.90
Chowan	\$9,060.66	\$38,706.30	\$4,505.00
Clay	\$7,464.58	\$1,092.23	\$180.20
Cleveland	\$64,119.14	\$18,970.46	\$1,802.00
Columbus	\$36,039.51	\$6,211.47	\$630.70
Duplin	\$38,474.94	\$13,511.35	\$1,351.50
Forsyth	\$242,498.86	\$14,365.33	\$1,621.80
Gates	\$7,659.36	\$16,301.08	\$1,802.00
Graham	\$5,560.96	\$3,863.34	\$360.40
Guilford	\$343,496.24	\$31,074.82	\$4,869.38
Halifax	32,828.13	\$16,615.27	\$1,802.00
Haywood	\$40,425.35	\$32,249.50	\$3,941.88
Henderson	\$75,238.47	\$13,361.93	\$1,351.50
Hertford	\$15,286.05	\$25,846.84	\$2,703.00
Iredell	\$116,018.78	\$2,886.84	\$324.36
Jackson	\$28,193.68	\$6,531.98	\$630.70
Lenoir	\$36,505.32	\$43,014.41	\$5,068.13
Macon	\$23,415.06	\$25,499.75	\$2,703.00
Martin	\$14,756.81	\$11,513.93	\$1,351.50
McDowell	\$29,747.47	\$15,822.75	\$1,802.00
Mecklenburg	\$704,710.76	\$236,698.15	\$41,976.00
Mitchell	\$9,704.58	\$12,497.98	\$1,351.50
Nash	\$61,567.73	\$1,381.15	\$180.20
New Hanover	\$149,331.31	\$97,856.46	\$16,218.00
Onslow	\$132,793.91	\$93,825.10	\$15,407.10
Pasquotank	\$25,599.35	\$36,223.23	\$4,505.00
Perquimans	\$8,803.71	\$2,928.40	\$270.30
Pitt	\$116,166.15	\$86,915.24	\$9,730.80
Rockingham	\$58,862.37	\$32,808.95	\$2,782.50
Rutherford	\$44,111.51	\$30,717.72	\$3,941.88
Scotland	\$22,917.21	\$16,069.06	\$1,802.00

County	Requested Cost Over-run Amount	Two-Quarterly NCDOR Tax Distributions	Awarded Amount
Surry	\$47,087.09	\$25,531.46	\$2,703.00
Vance	\$29,084.30	\$19,794.14	\$1,802.00
Wake	\$695,389.31	\$275,514.15	\$47,636.40
Warren	\$12,732.06	\$2,062.00	\$270.30
Watauga	\$36,566.18	\$24,873.32	\$2,252.50
Wayne	\$80,597.58	\$13,755.76	\$1,378.53
Washington	\$7,761.23	\$15,006.77	\$1,272.00
Wilkes	\$44,884.86	\$27,544.06	\$2,703.00
Wilson	\$53,040.80	\$39,831.32	\$5,406.00
Totals:	\$3,908,511.85	\$1,642,680.58	\$229,033.14

Table V-15 County Scrap Tire Cost Over-Run April 2021- September 2021 Grants Awarded January 2022Applicant County	Grant Period [six-months] Tax Proceeds from NCDOR	Disposal Account Fund Grant Amount Requested	Disposal Account Fund Grant Awarded
Alleghany	\$9,247.45	\$10,583.40	\$1,275.00
Ashe	\$22,363.97	\$20,085.22	\$2,125.00
Beaufort	\$38,164.44	\$64,421.94	\$5,525.00
Carteret, Craven, Pamlico	\$150,660.09	\$26,730.79	\$3,300.00
Catawba	\$128,422.42	\$127,894.51	\$21,450.00
Cherokee	\$23,647.23	\$5,331.10	\$510.00
Chowan	\$11,377.09	\$57,301.47	\$6,375.00
Cleveland	\$80,511.73	\$10,714.08	\$1,275.00
Dare	\$30,250.13	\$16,902.87	\$1,700.00
Duplin	\$48,311.36	\$25,332.15	\$2,550.00
Gates	\$9,617.55	\$13,292.24	\$1,275.00
Graham	\$6,982.65	\$16,197.99	\$1,700.00
Guilford	\$431,313.85	\$10,746.78	\$1,950.00
Halifax	\$41,220.92	\$14,408.52	\$1,275.00
Haywood	\$50,760.41	\$34,567.00	\$3,718.75
Henderson	\$94,473.81	\$9,787.94	\$1,100.00
Hertford	\$19,194.06	\$19,948.60	\$1,700.00
Iredell	\$145,679.94	\$54,667.98	\$7,562.50
Jackson	\$35,401.63	\$1,025.98	\$170.00
Lenoir	\$45,838.21	\$54,501.60	\$7,562.50
Macon	\$29,401.33	\$24,298.76	\$2,125.00
Martin	\$18,529.49	\$15,904.22	\$1,700.00
McDowell	\$37,352.66	\$1,563.52	\$170.00
Mecklenburg	\$884,875.75	\$117,712.47	\$30,600.00
Mitchell	\$12,185.64	\$15,887.14	\$1,700.00
Onslow	\$166,743.75	\$28,008.02	\$3,300.00
Pasquotank	\$32,144.03	\$23,423.70	\$2,125.00
Perquimans	\$11,054.47	\$6,246.64	\$595.00
Pitt	\$145,864.97	\$110,403.67	\$18,975.00
Rockingham	\$73,912.04	\$34,394.68	\$3,718.75
Rutherford	\$55,388.96	\$3,795.54	\$340.00
Scotland	\$28,776.19	\$10,961.90	\$1,275.00
Vance	\$36,519.88	\$22,313.64	\$2,125.00
Wake	\$873,171.30	\$186,630.06	\$48,450.00
Watauga	\$45,914.63	\$12,037.12	\$1,275.00
Washington	\$9,745.46	\$12,364.28	\$1,275.00
Wilkes	\$56,360.03	\$27,952.26	\$2,550.00
Wilson	\$66,601.11	\$35,490.81	\$5,500.00
Totals:	\$4,007,980.63	\$1,283,830.5 9	\$201,897.5 0

Table V-16 Illegal Tire Dump Clean-Up Costs

County	Check Date	Amount
Iredell	8/21/2021	\$162.00
	-,,	\$163.00
Iredell	8/19/2021	\$24.00
Iredell	10/29/2021	\$232.00
Mecklenburg	5/19/2022	\$1,580.78
Iredell	3/23/2022	\$32.50
Iredell	6/11/2022	\$101.25
		\$2,133.53

F. White Goods Management

1. White Goods Tax Collections and Distributions

White goods are defined in G.S. 130A-290 as: "refrigerators, ranges, water heaters, freezers, unit air conditioners, washing machines, dishwashers, clothes dryers and other similar domestic and commercial large appliances." In 1993, the North Carolina General Assembly passed a white goods management law because white goods were difficult to dispose of and contained greenhouse gasses particularly chlorofluorocarbon refrigerants (CFCs). To fund this statute, the General Assembly imposed a \$3 tax on new white goods.

Counties are mandated to manage white goods by providing at least one disposal site, at no cost to residents, and to arrange for the removal of CFCs. The FY 2021-2022 <u>LGAR</u> submitted by each county shows that they collected a total of 38,195.78 tons of white goods and spent a total of \$5,555,379.04 on white goods management and recycling. County reports state that they received a total of \$9,537,590.84 in revenue to operate the white goods management programs. Much of the white goods tax revenue is distributed to county governments for use in administering their programs as shown in Table V-17

Table V-17 White Goods Tax Collections/Distributions

Net Tax Collections by the Department of Revenue	\$8,097,582.98
Department of Revenue Cost of Collecting	[\$320,640.31]
Total Revenue Available for Distribution	\$7,776,942.67
72% of Revenue - Available for Distributions to Counties	\$5,599,398.73
Funds Forfeited from ineligible counties (Sent to the General Fund)	[\$1,644,645.64]
Total Distributed to Counties	\$3,954,753.09
Funds Forfeited from ineligible counties (Sent to the General Fund)	\$1,644,645.64
28% of Revenue - Sent to the General Fund	\$2,177,543.94
Total Sent to the General Fund	\$3,822,189.58

County governments with an undesignated ending balance exceeding 25 percent of the tax proceeds received, or would have received if eligible, during the preceding fiscal year and those counties that failed to submit reports demonstrating their eligibility were ineligible to receive tax proceeds. The forfeited funds went to the North Carolina General Fund.

Table V-18 below summarizes ineligible counties per distribution quarter. The county fund information is from the North Carolina Department of Revenue – White Goods Disposal Tax Distribution Reports issued in August and November 2021 and February and May 2022.

Prior to July 1, 2017, county governments could apply for grants from a White Goods Disposal Account for white goods program cost overruns, white goods cleanup activities, and white goods-related capital improvements. The White Goods Disposal Account was repealed effective June 30, 2017.

Table V-18 Counties Ineligible to Receive Tax Proceeds Distributions

August 16, 2021	August 16, 2021	November 15, 2021	November 15, 2021
Alleghany	Jones	Alleghany	Jones
Anson	Lenoir	Anson	Lenoir
Ashe	Lincoln	Ashe	Lincoln
Bertie	Martin	Bertie	Martin
Bladen	Montgomery	Bladen	Montgomery
Burke	Pender	Burke	Pender
Cabarrus	Perquimans	Cabarrus	Perquimans
Caswell	Person	Caswell	Person
Cherokee	Randolph	Cherokee	Randolph
Cumberland	Robeson	Cumberland	Robeson
Dare	Sampson	Dare	Sampson
Duplin	Stokes	Edgecombe	Surry
Edgecombe	Surry	Forsyth	Transylvania
Forsyth	Swain	Halifax	Union
Graham	Transylvania	Harnett	Warren
Halifax	Union	Haywood	Wilkes
Harnett	Warren	Henderson	
Haywood	Wilkes	Hertford	
Hendeson		Hoke	
Hertford		Hyde	
Hoke			
Hyde	40 Counties		36 Counties

Table V-19 Counties Ineligible to Receive Tax Proceeds Distributions

February 15, 2022	February 15, 2022	May 16, 2022	May 15, 2022
Alleghany	Haywood	Alamance	Jones
Anson	Henderson	Anson	Lenoir
Ashe	Hertford	Cabarrus	Madison
Bertie	Hoke	Caswell	Martin
Bladen	Hyde	Cherokee	Mecklenburg
Cabarrus	Jones	Columbus	Montgomery
Caswell	Lenoir	Cumberland	Northhampton
Cherokee	Martin	Dare	Pasquotank
Cumberland	Montgomery	Duplin	Pender
Dare	Pender	Edgecombe	Person
Edgecombe	Perquimans	Forsyth	Randolph
Forsyth	Person	Graham	Richmond
Halifax	Randolph	Granville	Robeson
Harnett	Robeson	Halifax	Rowan
	Sampson	Harnett	Sampson
	Surry	Haywood	Transylvania
	Transylvania	Henderson	Union
	Union	Hertford	Warren
	Warren	Hoke	Wilkes
34 Counties	Wilkes	Hyde	39 Counties

G. Abandoned Manufactured Homes (AMH) Program

As established in G.S. 130A-309.111, the Division of Environmental Assistance and Customer Service (DEACS) operates a grant program that provides a portion of the Division's annually appropriated grant funding to North Carolina counties to facilitate the identification, deconstruction, recycling, and disposal of abandoned manufactured homes which are deemed unfit, unsafe, and hazardous. The Abandoned Manufactured Homes (AMH) Grant Program Request for Proposals (RFP) was originally developed and made available to North Carolina counties in October 2009. FY 2021-22 was the 13th year of grant program operation.]

1. AMH Grants Awarded by Fiscal Year

Table V-20 shows the number of grants awarded during each of the 13 years of the program's operation and funding allocated to those grants.

Table V-20 AMH Grants Awarded by Year

Fiscal Year	Number of AMH Grants Awarded	Grant Funds Allocated
FY 2009-10	10	\$385,000
FY 2010-11	3	\$105,000
FY 2011-12	4	\$150,000
FY 2012-13	3	\$117,500
FY 2013-14	4	\$80,000
FY 2014-15	3	\$74,500
FY 2015-16	6	\$69,000
FY 2016-17	4	\$35,500
FY 2017-18	5	\$49,000
FY 2018-19	0	0
FY 2019-20	8	\$100,000
FY 2020-21	3	\$32,000
FY 2021-22	4	\$40,000

During FY 2021-22, DEACS held a third round of AMH grants under a competitive cycle. Staff developed and released the Request for Proposals (RFP) in September 2021. Four AMH grant applications were received, and all were approved for state contracts by March 2022 totaling \$40,000 in grant funding. All applications received met the criteria of the RFP guidelines and were approved with all or partially requested funding for Alamance, Ashe, Henderson, and Yadkin Counties. Except for Yadkin County, all the grantees are repeat grantees who received cleanup grants. Yadkin County received a planning grant for the maximum amount of \$2,500 and is a first-time grantee.

2. AMH Program Statistics

As required by G.S. 130A-309.117, each AMH grant program participant must submit an annual report to the state every August that documents and summarizes county program information from the previous fiscal year. Based on the August 2022 grantee reports, Table V-21 below shows the total number of AMH units deconstructed under the program and the resulting amount of waste disposed of and materials recycled in FY 2021-22, including mercury thermostats, which are required to be removed before disposal. Program statistics do not include deconstruction activities conducted in counties without state grant support.

Table V-21 AMH Units Deconstructed in FY 2021-22

Statistics for AMH Program for Fiscal Year 2021-22				
Units Deconstructed	14 Units			
Materials Landfilled	287.7 Tons			
Materials Recycled (percentage of total tonnage)	30 Tons (0.8 %)			
Mercury Thermostats Recovered	0 Thermostats			

Minus the three planning grants, there were seven AMH program grants active during FY 2021-22. The number of units deconstructed during FY 2021-22 decreased significantly when compared to FY 2020-21, from 46 units to 14 units. Thus, the tons of materials landfilled decreased in FY 2021-22. Total recycled materials also decreased, and the overall percentage of materials recycled decreased from 13.2 percent in FY 2020-21 to 0.8 percent in FY 2021-22. Table V-22 below presents the individual AMH grants that were active during FY 2020-21 and provides details from those programs. No thermostats were recovered during FY 2021-22.

Table V-22 Active AMH Grant Program Participants During FY 2021-22

County	Contract Start Date	Contract End Date	Grant Award	County Costs during FY	Responsible Party Fees Collected	# Units Deconstructed with Grant Support during FY 2021-22
Alamance	3/1/2022	3/1/2023	\$12,500	\$0	\$0	0
Ashe	6/1/2022	5/31/2024	\$15,000	\$0	\$0	0
Henderson	3/1/2022	2/28/2023	\$10,000	\$0	\$0	0
Nash	3/1/2021	3/1/2023	\$27,000	\$26,220	\$6,140	12
Jones	3/1/2021	9/1/2022	\$2,500	\$2,588.73	\$0	0
Robeson	5/1/2020	5/1/2023	\$10,000.00	\$3,000	\$0	2
Rockingham	3/5/2020	3/1/2023	\$10,000.00	\$0	\$0	0
Warren	3/5/2020	3/1/2023	\$10,000.00	\$0	\$0	0
Wilson	3/1/2021	9/1/2022	\$2,500	\$2,172.71	\$0	0
Yadkin	3/7/2022	2/28/2023	\$2,500	\$0	\$0	0

3. Program Participant Highlights, FY 2021-22

Four grantees completed work on AMH grants during FY 2021-22 - Jones, Nash, Robeson, and Wilson Counties. Five grantees - Jones, Robeson, Rockingham, Warren, and Wilson Counties used grant extensions to continue work on AMH grants. Four new AMH grants were approved for Alamance, Ashe, Henderson, and Yadkin Counties. All of these new grants are repeat grantees except for Yadkin County. Yadkin County's grant allows it to conduct planning grant activities to determine the extent of the AMH issues in its county. The total expenditure by counties associated with the AMH grant program in FY 2021-22 was \$33,981.44. This expenditure is lower than the previous year, due in part to several of the FY 2021-22 being new grants and to slow progress at demolitions due to COVID-19 and other factors. The total amount of funds contributed by responsible parties in FY 2021-22 was \$6,140.00, which is down from the previous fiscal year. As shown in Table V-22 above, Nash County accounted for all of the responsible party fees collected.

4. Additional Information on the AMH Program

Three counties – Jones, Iredell, and Wilson – are expected to apply for AMH grants during FY 2022-23. DEACS continues to assist potential applicants and grantees with information and assistance in program development. An examination of the fiscal year county reports submitted by grantees showed that there were significant delays from the COVID -19 pandemic, economic issues related to the recovery, and employment instability in the counties and their contractors. These factors impacted the progress of demolitions during FY 2021-22. Every AMH County has been impacted resulting in delays in getting work completed. DEACS will continue to work with the grantees as needed to assess the impact of these issues and to assist as practicable. Grantees are allowed to apply for up to two (2) no-cost grant time extensions, which may be amended in their contracts on a case-by-case basis. Warren County and Robeson Counties both had two (2) time extensions each.

The authorizing legislation for the AMH program is found in G.S. 130A-309.111 through 130A-309.117. The legislation states that the AMH grant program expires on October 1, 2023. Therefore, the final grant round will be held during FY 2022-23 unless action is taken to extend the grant program.

H. Electronics Management Program

North Carolina General Statute 130A-309.130 established the Electronics Management Program. The program directs manufacturers of electronics, retailers, consumers, and state and local governments to share accountability for the responsible recycling and reuse of electronic equipment. The law applies to computer equipment and televisions intended primarily for consumer use. Computer equipment includes computers, tablets, gaming systems, monitors, video display units, printers, scanners, combination printer-scanner fax machines, and other peripherals (except for keyboards and mice). Items such as mobile telephones, video recorders, cable, and satellite boxes, and all commercial devices such as printers and data-networking systems are not covered devices under the law.

1. Manufacturers' Responsibilities

Before selling computer equipment and televisions in North Carolina, manufacturers must register with the state and pay a registration fee, which is dependent upon the type of equipment manufactured and, for computer equipment, a recycling plan (level I, II or III) is required.

Television and computer equipment manufacturers have different recycling obligations under the law. Television manufacturers are assigned an annual target weight by the Division of Waste Management to recycle based on their market share. Computer equipment manufacturers are required to have a plan in place to make the recycling of computers available to consumers. The law is designed to provide electronics recycling opportunities for the consumer, which is defined as an occupant of a dwelling who used the equipment primarily for personal or home business use. A nonprofit organization with fewer than 10 employees is also considered a consumer.

Television manufacturers pay an initial fee of \$2,500 plus an annual fee of \$2,500. Each television manufacturer is obligated to recycle or arrange for the recycling of its market share of televisions and must annually report the weight of televisions they recycled or arranged to recycle for the previous fiscal year.

Computer equipment manufacturers' responsibility:

- Pay an initial registration fee of \$10,000 to \$15,000, followed by an annual registration fee of \$2,500 to \$15,000, depending on the level of recycling plan chosen.
- Computer equipment manufacturers must provide a plan, through which consumers are provided free and reasonably convenient recycling.
- Recycling and transportation must be accomplished using environmentally sound management practices.
- Manufacturers must provide consumer recycling education and a toll-free phone number.
- Each registered computer equipment manufacturer must also submit an annual report detailing the total weight of computer equipment collected for recycling and reuse for the previous fiscal year, summarizing the actions implemented from the approved plan.

2. Retailer's Responsibilities

Retailers in North Carolina may only sell computer equipment and televisions that display the manufacturer label of a registered manufacturer in compliance with the electronics management law.

3. State Agencies and Governmental Entities Responsibilities

State agencies and governmental entities in North Carolina may only purchase computer equipment and televisions that are produced by registered manufacturers in compliance with the electronics management law. A list of manufacturers that are compliant can be viewed at:

https://edocs.deq.nc.gov/WasteManagement/DocView.aspx?id=1390200&dbid=0&repo=WasteManagemen

<u>t</u>

4. Registration of Facilities Recovering or Recycling Electronics

Facilities that recover or recycle covered devices or other electronic devices diverted from the waste stream for transfer, treatment, or processing must register annually with the Department on or before August 1 each year.

5. Recycling Rates Within North Carolina

Data on the recycling of computer equipment and televisions come from two primary sources: manufacturer reports and Local Government Annual Reports (LGAR). Table V-23 below presents information reported by manufacturers registered with North Carolina.

Type of Collection	Computer Equipment Manufacturers (lbs.)	Television Manufacturers (lbs.)
Mail-back Program	911,218.70	0
Retail Collection	0	0
Scheduled Collection Events	0	0
Permanent drop-off through local government programs	268,324.00	13,214,434.00
Permanent drop-off sponsored by manufacturers	268,626.00	3,140,406.36
Total lbs	1,448,168.70	16,354,840.36

Table V-23 Electronics Collection by Weight

Permanent drop-off locations are the option most offered to consumers for their electronics recycling. Dropoff operations can be at local government locations and via manufacturer-sponsored sites, such as retailers, thrift stores, and temporary collection events. Mail-back programs are an important option for rural areas with fewer drop-off locations available, although, the weight collected through this collection method continues to be relatively small.

Almost 80 percent of televisions being recycled by consumers are brought to local government programs. Table V-24 and Table V-25 below show the recycling of electronics collected by county and municipal collection programs as well as overall collection programs by fiscal year.

Table V-24 Electronics Collected (Tons) by County and Municipal Collection Programs by Fiscal Year

County and Municipal Collection Programs	Televisions	Computer Equipment**	Other Electronics	Total
FY 2012-13	8,739.47		5,419.81	14,159.28
FY 2013-14	9,314.94		5,470.99	14,785.93
FY 2014-15	10,025.66		5,050.77	15,076.43
FY 2015-16	12,057.66		4,623.86	16,681.52
FY 2016-17	11,137.81		4,656.75	15,794.56
FY 2017-18*	9,833.78		3,519.09	13,352.87
FY 2018-19	9,912.60		3,531.48	13,444.08
FY 2019-20	7,742.63	1,145.35	2,847.79	11,735.77
FY 2020-21	6,847.92	1,121.02	2,655.35	10,624.28
FY 2021-22	5,613.34	2,058.54	1,235.70	8,907.58

^{*} A correction was made to the FY 2017-18 local government television and other electronics tons in the FY 2018-19

^{**} Local governments were asked for the first time in FY 2019-20 to report computer equipment separately. In previous years, computer equipment has been combined with other electronics.

Table V-25 Overall Recycling of Electronics

	Manufacturer Television Tons Collected	Manufacturer Computer Equipment Tons Collected	Local Government Television Tons Collected	Local Government Other Electronics Tons Collected **	Total Tons	Total Pounds Per Capita
FY 2012-13	1,624	2,099	8,739	5,420	17,882	3.7
FY 2013-14	2,460	1,843	9,315	5,471	19,090	3.9
FY 2014-15	2,834	1,193	10,026	5,051	19,104	3.8
FY 2015-16	1,743	1,598	12,058	4,624	20,023	4.0
FY 2016-17	2,086	694	11,138	4,657	18,575	3.8
FY 2017-18*	2,901	725	9,834	3,519	16,979	3.3
FY 2018-19	1,507	516	9,913	3,531	15,467	3.0
FY 2019-20	250	829	7,743	3,993	12,815	2.4
FY 2020-21	150	465	6,848	3,776	11,239	2.1
FY 2021-22	1,570	590	5,613	3,294	11,068	2.1

^{*} A correction was made to the FY 2017-18 local government television and other electronics tons in the FY 2018-19 report.

6. Compliance and Enforcement of Electronics Laws

Manufacturers that have not paid their annual fees or submitted required documentation are ineligible to market their products in North Carolina. Residents and government agencies can check the DWM website https://edocs.deq.nc.gov/WasteManagement/DocView.aspx?id=1390200&dbid=0&repo=WasteManagement& to determine which companies may sell in North Carolina.

The Division of Waste Management and DEACS have been coordinating with manufacturer stakeholder groups, as well as a national consortium of states with electronics programs – Electronics Recycling Coordination Clearinghouse (ERCC), to seek ways to streamline and automate reporting requirements for North Carolina. Manufacturer reporting requirements vary greatly from state to state. North Carolina has joined with other states in allowing manufacturers to register via web access at: https://ecycleregistration.org/Default.aspx.

7. Electronics Management Fund

The Electronics Management Fund, administered by DWM, is funded by computer equipment and television manufacturers' initial registration and annual fees. Fees paid into the electronics management fund are used to support approved electronics management programs within North Carolina counties. Table V-26 reflects the fund's balance and payout for FY 2021-2022.

^{**} Local government other electronics include computer equipment.

Table V-26 Electronics Management Fund

Balance of Funds as of July 1, 2021	\$ 479,279.81	
Debits		
February 2020 Distributions to Local	[\$ 535,499.21	
Government Programs *		
Cost of Market Share Data	[\$ 7,155.50]	
ERCC Membership and participation in e-	[\$6,500.00]	
Cycle Registration		
Administrative and Salary Costs	[\$78,296.69]	
Total Debits	\$627,451.40	
Credits		
Computer Equipment Manufacturer Fees	\$568,000.00	
Television Manufacturer Fees	\$ 61,300.00	
ARPA Bonus Reimbursement \$1,	453.28	
Total Credits	\$630,753.28	
Ending Balance June 30, 2022		\$ 482,581.69

^{*}Fund balance in mid-January prior to distribution of funds was approximately \$804,473

8. Types of Equipment Recovered by Local Programs

Based on information reported from local governments in FY 2021-2022, the full cost of electronics recycling through local government programs is estimated to be approximately \$0.38 per person. Local governments can become eligible for funds by implementing an electronics management plan, submitting the plan and required plan elements as a Fund application, and using an electronics recycler/vendor that holds the e-Stewards or R2 certification. Although costs to operate local government programs vary significantly, the calendar year 2022 fund monies distributed covered approximately 18 percent of the estimated costs to operate programs that made themselves eligible to receive funds.

Because of consolidation among electronics manufacturers and an increasing number of computer manufacturers choosing to register with a Level II plan, the distribution amounts may vary in the future.

Electronics programs are required to demonstrate to DWM that all recycling of computer equipment and televisions is being conducted by R2 or e-Steward-certified facilities to receive future distributions. The funding must be used only for the management of electronics. The 58 local governments with approved electronics recycling plans received their pro rata share of a total of \$535,499.21 in distributions from the Electronics Management Fund in February 2022. The list of local governments that received funds last fiscal year is shown in Table V-27 below.

Table V-27 Electronics Management Distribution FY 2021-22

Unit of Local Government	Fund Amount
Alamance	\$11,613.51
Alexander	\$4,927.80
Ashe	\$3,601.08
Brunswick	\$14,760.67
Buncombe	\$9,571.31
Camden	\$1,828.97
Catawba	\$8,238.91
Chatham	\$9,002.72
Chowan	\$1,630.91
Cleveland	\$22,757.93
Craven	\$2,888.45
Cumberland	\$8,045.59
Davie	\$1,285.96
Durham, City of	\$14,394.88
Gaston	\$2,653.43
Gates	\$1,296.39
Granville	\$6,216.61
Guilford	\$25,599.00
Halifax	\$1,180.77
Haywood	\$10,055.56
Henderson	\$12,930.75
Hertford	\$171.52
Iredell	\$16,772.54
Jackson	\$768.54
Lee	\$6,568.19
Lenoir	\$657.19
Lincoln	\$14,669.70
Madison	\$151.62
Martin	\$284.29
McDowell	\$4,705.10
Mecklenburg	\$68,374.26
Mitchell	\$1,776.85
New Hanover	\$18,770.20
Orange	\$12,793.34
Pasquotank	\$2,826.85
Pender	\$12,615.18
Perquimans	\$1,104.01
Polk	\$1,128.65
Randolph	\$2,105.68

Unit of Local Government	Fund Amount
Richmond	\$1,101.17
Robeson	\$183.84
Rockingham	\$2,327.44
Rowan	\$6,823.11
Rutherford	\$663.35
Scotland	\$1,229.10
Stanly	\$3,200.23
Stokes	\$5,354.25
Surry	\$8,628.39
Transylvania	\$2,937.73
Union	\$12,888.10
Vance	\$6,064.99
Wake	\$106,960.88
Warren	\$92.87
Watauga	\$610.28
Wayne	\$5,590.21
Wilkes	\$1,639.44
Wilson	\$8,180.15
Winston-Salem, City of	\$20,298.77
Total:	\$535,499.21

I. Additional Documentation from the N.C. Department of Administration and Department of Transportation

Please refer to these links for reports from the North Carolina <u>Department of Administration</u> and <u>Department of Transportation</u> that summarize the environmental and resource conservation programs provided by those agencies.

The N.C. Department of Administration promotes the purchase and use of sustainable, efficient supplies and products. As the department progresses with this effort, more of those types of products are being added to statewide term contracts and agency-specific term contracts awarded through open market bids. For more information, visit the Division of Purchase and Contract's website at: https://ncadmin.nc.gov/about-doa/divisions/purchase-contract.

G.S. 136-28.8(g) and G.S. 130A-309.14(3) mandate that the N.C. Department of Transportation prepares an annual report on the amounts and types of recycled materials specified or used in construction and maintenance projects during the previous state fiscal year and review of bid procedures, respectively. The types of recycled materials incorporated into the report would routinely contribute to the consumer and industrial waste streams, compounding the problem of declining space in landfills.

A. Brownfields Agreements Finalized Between January 1, 2022 through December 31, 2022

	Site Name	City	County	Project Number	Acres
1	South & Hollis LoSo	Charlotte	Mecklenburg	24062-20-060	2.6
2	Durafiber	Salisbury	Rowan	22030-18-080	515.28
3	Dilworth Auto Service	Charlotte	Mecklenburg	24051-20-060	2.283
4	Clawson Radiator II(RN)	Charlotte	Mecklenburg	25026-21-060	0.86
5	Former Nebel Knitting	Charlotte	Mecklenburg	23086-19-060	2.05
6	Textile Piece Dyeing	Lincolnton	Lincoln	21035-17-055	21.96
7	The Mechanic Man	Charlotte	Mecklenburg	25002-21-060	0.71
8	East Cama St	Charlotte	Mecklenburg	24036-20-060	0.56
9	Mt Gilead Cotton Co	Mt Gilead	Montgomery	25054-21-062	3.55
10	Liggett & Myers Tobacco	Durham	Durham	22063-18-032	2.791
11	Rogers Oil	Raleigh	Wake	23043-19-092	3.78
12	Northern Telecom	Durham	Durham	23079-19-032	94.89
13	Rocky Mount Mills	Rocky Mount	Nash	20025-16-064	109.72
14	University Place Mall	Chapel Hill	Orange	22047-18-068	39.4
15	Kindley St	Raleigh	Wake	25025-21-092	10.136
16	Pelton Crane Amendment	Charlotte	Mecklenburg	09034-05-060	43.84
17	Pelton Crane Amendment	Charlotte	Mecklenburg	09034-05-060	3.104
18	GFP Assesmbly Warehouse	Charlotte	Mecklenburg	24043-20-060	2.44
19	True Textiles Greenway	Elkin	Surry	20080-16-086	Amendment
20	ReVenture North	Charlotte	Mecklenburg	19085-15-060	110.681
21	Adams Property	Charlotte	Mecklenburg	21022-17-060	1.9808
22	77 Center Drive Amendment	Charlotte	Mecklenburg	16048-12-060	Amendment
23	Vernon Packaging	Winston- Salem	Forsyth	24050-20-034	4.03
24	East Side Truck Service	Fayetteville	Cumberland	25009-21-026	3.39
25	Orange County Print Shop	Chapel Hill	Orange	23027-19-068	0.66
26	Almont Shipping II	Wilmington	New Hanover	23051-19-065	2.97
27	Erwin Mill	Erwin	Harnett	22058-18-043	55.25
28	Primrose School	Apex	Wake	23066-19-092	2.82
29	South Street Condos - East	Raleigh	Wake	23006-19-092	0.83
30	Seaboard Station	Raleigh	Wake	22075-18-092	6.72
31	Sir Walter Gun Range	Knightdale	Wake	23068-19-092	46.21
				Total	986

B. Sites with Dry-Cleaning Solvent Contamination by County and City and Sites Certified into the DSCA Program by County and City

(Certified Sites are bold, Site Status definitions follow Appendix B.)

COUNTY	CITY	ID	NAME		ADDRESS		STATUS	JURISDICTION
Alamance (14)	Burlington	10002	Workman Property	1361	Church	St		IHSB
	Burlington	10003	A Cleaner World	2781	Church	St	Monitoring	DSCA
	Burlington	10004	RE Boone Cleaners	306	Main	St	Assessment	DSCA
	Burlington	10006	McPherson Cleaners	2469	Church	St	NFA	DSCA
	Burlington	10008	Norge Laundry & Cleaning Village	2102	Webb	Ave	Assessment	DSCA
	Burlington	10009	Boston Cleaners	2182	Church	St	Monitoring	DSCA
	Burlington	10010	Regal Cleaners	1603	Church	St	NFA	DSCA
	Burlington	10011	Westbrook Cleaners	1030	Williamson	Ave	NFA	DSCA
	Burlington	10012	Boston Cleaners	1902	Webb	Ave	Assessment	DSCA
	Burlington	10013	One Hour Klean	1785	Webb	Ave	Monitoring	DSCA
	Burlington	10014	Fifth Street Cleaners	232	Fifth	St		IHSB
	Burlington	10015	Professional Klean	918	Church	St	Assessment	DSCA
	Graham	10001	Harden Cleaners	220	Harden	St	Closure	DSCA
	Graham	10005	Impressive Cleaners	226	Harden	St	Monitoring	DSCA
Bertie (1)	Windsor	80001	Williford Cleaners	108	Sterlingworth	St	Assessment	DSCA
Brunswick (2)	Calabash	100002	Love Cleaners, Inc.	9956	Beach	Dr	NFA	DSCA
	Southport	100001	Towngate Cleaners	715	Howe	St	Closure	DSCA
Buncombe (12)	Asheville	110001	Swannanoa Laundry	22	Church	St	Assessment	DSCA
	Asheville	110004	Swannanoa Cleaners	712	Merrimon	Ave	Assessment	DSCA
	Asheville	110005	Nu-Way Cleaners	167	Patton	Ave	Assessment	DSCA
	Asheville	110006	Blue Ridge Cleaners	1378	Hendersonville	Rd	NFA	DSCA
	Asheville	110007	Swananoa Cleaners	1336	Patton	Ave	NFA	DSCA
	Asheville	110008	Crisp One Hour Cleaners	121	Biltmore	Ave	Assessment	DSCA
	Asheville		Hour Glass Cleaners	85	Tunnel	Rd	Monitoring	DSCA
	Asheville	110010	Norge Laundry & Cleaning Village	713	Merrimon	Ave	Assessment	DSCA
	Asheville		Bon Ton Cleaners & Laundry	650	Haywood	Rd	Assessment	DSCA
	Asheville		Mayflower Cleaners	732	Haywood	Rd	Assessment	DSCA
	Asheville	110014	Thru-Out Cleaning & Pressing	2	London	Rd	Assessment	DSCA
	Weaverville	110002	Quorum Knitting	115	Reems Creek	Rd		IHSB
Burke (3)		120001	Ferree Cleaners	406	Sterling	St	Assessment	DSCA
	Morganton Morganton	120002	Jordan's Cleaners	302	College	St	Monitoring	DSCA
	_		Superior Cleaners	242	Fleming	Dr	Monitoring	DSCA
Cabarrus (3)	Morganton Concord		Fuller Supply Company	191	Crowell	Dr	Assessment	DSCA
	Concord		Caldwell Cleaners	800	Church	St	Assessment	DSCA
			Jay's One-hour Cleaners		Main	St	Petitioned	DSCA
Caldwell (1)	Kannapolis Lenoir		Jordan Cleaners	220	Morganton		NFA	DSCA
Carteret (2)			Coastal Dry Cleaners	3000	Arendell	St	NFA	DSCA
(a)	Morehead City		Sunshine Cleaners		Bridges	St	NFA	DSCA
Catawba (3)	Morehead City		Conover Cleaners		Conover	Blvd	Assessment	DSCA
Cuiuou (c)	Conover		One Hour Cleaners	1925		Ave	Monitoring	DSCA
	Hickory		A Cleaner World #107	1009		St	Assessment	DSCA
Chatham (2)	Hickory		Cole Park Cleaners		US Highway 15 501		NFA	DSCA
(<i>2</i>)	Chapel Hill		Chatham Cleaners and Laundrette		Third	St	Assessment	DSCA
Cleveland (5)	Siler City		Folks Dry Cleaners		Marion	St	NFA	DSCA
Carrianu (3)	Shelby		Folk's Cleaners	200	Marion	St	Assessment	DSCA
	Shelby		Bills One Hour Cleaners	410	Lafayette	St	Assessment	DSCA
	Shelby		One Hour Martinizing	300	Marion	St	Assessment	DSCA
	Shelby		Boulevard Cleaners	1510	Dixon	Blvd	Interim Action	DSCA
	Shelby		Carriage House Cleaners	422	Pollock	Divu	merini Acuoli	DOCA

	New Bern	250002	Glam-O-Rama Cleaners and Laundromat	715	Degrafenreid	Ave	Assessment	DSCA
Cumberland (18)	Fayetteville	260001	Mayflower Laundry And Dry Cleaning	512	Russell	St	NFA	DSCA
	Fayetteville	260002	Easy Wash Dry Cleaners	5308	Bragg	Blvd	Monitoring	DSCA
	Fayetteville	260003	Smitty's Dry Cleaners	3060	Owen	Dr	Assessment	DSCA
	Fayetteville	260004	Kore-o-mat Laundromat	3311	Bragg	Blvd	Assessment	DSCA
	Fayetteville	260005	Davis Cleaners	1672	Owen	Dr	NFA	DSCA
	Fayetteville	260006	One Hour Koretizing Cleaners	4924	Raeford	Rd	Assessment	DSCA
	Fayetteville	260007	Parker Cleaners	4950	Bragg	Blvd	Interim Action	DSCA
	Fayetteville	260008	Verne's Cleaners	6341	Bragg	Blvd	NFA	DSCA
	Fayetteville	260010	Highland Cleaners	2609	Raeford	Rd	Assessment	DSCA
	Fayetteville	260012	Hamont Cleaners	5228	Bragg	Blvd		IHSB
	Fayetteville		A&H Cleaners	4515	Bragg	Blvd		IHSB
	Fayetteville	260014		244	Robeson	St	NFA	DSCA
	Fayetteville	260015	Glam-O-Rama	5701	Yadkin	Rd	Assessment	DSCA
	Fayetteville	260016	Prestige Cleaners	3120	Raeford	Rd	Assessment	DSCA
	Fayetteville	260018	One Hour Cleaners	1303	Fort Bragg	Rd	Assessment	DSCA
	Fayetteville	260019	Al's Glam-O-Rama	401	Hope Mills	Rd	Investigation	DSCA
	Fayetteville	260020	Norge LaunDry and Dry Cleaning	818	Elm	St	Assessment	DSCA
	Spring Lake	260009	Crown Cleaners	115	Main	St	Monitoring	DSCA
Dare (3)	Manteo	280001	Ange Speed Wash	118	US Highway 64		Assessment	DSCA
	Manteo		Outer Banks Cleaners	414	US Highway 64		Assessment	DSCA
	Southern Shores		Outer Banks Cleaners, Inc.	5593	Croatan	Hwy	NFA	DSCA
Davidson (5)	Lexington		Country Club Cleaners	972	Main	St	Monitoring	DSCA
	Lexington	290004	J&J Cleaners	5901	Old US Highway 52			UST
	Lexington		J & J Dry Cleaner	9	Plaza	Pkwy	Assessment	DSCA
	Thomasville		Young's Cleaners	501	Randolph	St	Assessment	DSCA
	Welcome		J&J Dry Clean and Laundry	5891	Old US Highway 52		Certified	DSCA
Davie (3)	Advance		K&R Cleaners	5289	US Highway 158		NFA	DSCA
	Advance	300003	Village Cleaners	110	Commerce	Pl	Assessment	DSCA
	Mocksville	300001	Fallies Dry Cleaning	899	Main	St		IHSB
Durham (38)	Chapel Hill		Carolina Cleaners	2214	Nelson		NFA	DSCA
	Durham		One Hour Koretizing	4404	Roxboro	St	Monitoring	DSCA
	Durham		Plants Unlimited		Hillsborough	Rd	Assessment	DSCA
	Durham	320003	Triangle Laundromat & Cleaners		NC Highway 55		Assessment	DSCA
	Durham		Eakes Cleaners		Morgan	St		IHSB
	Durham		American Dry Cleaners	827 4711	Hope Valley	Rd	NFA	DSCA
			American Drycleaners	700	Mallard			IHSB
	Durham Durham		Model Laundry	1001	Holloway	Ave St	Assessment	DSCA
			W.P. Ballard	639	Junction	Rd	Assessment	DSCA
	Durham		TNT Cleaners		Roxboro	St	Monitoring	DSCA
	Durhom	320009	TNI Cleaners	2,300				~
	Durham						Interim Action	DSCA
	Durham	320010	Weavers Cleaners	1212	Fayetteville Foster	St	Interim Action Monitoring	DSCA DSCA
	Durham	320010 320011	Weavers Cleaners Scott And Roberts Dry Cleaners	1212 733	Fayetteville	St St	Monitoring	DSCA
	Durham Durham	320010 320011 320012	Weavers Cleaners Scott And Roberts Dry Cleaners Shannon Dry Cleaning and Laundromat	1212 733 3710	Fayetteville Foster Shannon	St St Rd	Monitoring NFA	DSCA DSCA
	Durham Durham Durham Durham	320010 320011 320012 320013	Weavers Cleaners Scott And Roberts Dry Cleaners Shannon Dry Cleaning and Laundromat One Hour Martinizing	1212 733 3710 1103	Fayetteville Foster Shannon Club	St St Rd Blvd	Monitoring NFA Assessment	DSCA DSCA DSCA
	Durham Durham Durham Durham Durham	320010 320011 320012 320013 320014	Weavers Cleaners Scott And Roberts Dry Cleaners Shannon Dry Cleaning and Laundromat One Hour Martinizing Hollywood Cleaners	1212 733 3710 1103 3823	Fayetteville Foster Shannon Club Guess	St St Rd Blvd Rd	Monitoring NFA Assessment Assessment	DSCA DSCA DSCA DSCA
	Durham Durham Durham Durham Durham Durham	320010 320011 320012 320013 320014 320015	Weavers Cleaners Scott And Roberts Dry Cleaners Shannon Dry Cleaning and Laundromat One Hour Martinizing Hollywood Cleaners Durham Dry Cleaners	1212 733 3710 1103 3823 2526	Fayetteville Foster Shannon Club Guess Erwin	St St Rd Blvd Rd Rd	Monitoring NFA Assessment Assessment Closure	DSCA DSCA DSCA DSCA DSCA
	Durham Durham Durham Durham Durham Durham Durham	320010 320011 320012 320013 320014 320015 320017	Weavers Cleaners Scott And Roberts Dry Cleaners Shannon Dry Cleaning and Laundromat One Hour Martinizing Hollywood Cleaners Durham Dry Cleaners Rambo Cleaners	1212 733 3710 1103 3823 2526 4306	Fayetteville Foster Shannon Club Guess Erwin Roxboro	St St Rd Blvd Rd	Monitoring NFA Assessment Assessment Closure Interim Action	DSCA DSCA DSCA DSCA DSCA DSCA DSCA
	Durham Durham Durham Durham Durham Durham	320010 320011 320012 320013 320014 320015 320017 320018	Weavers Cleaners Scott And Roberts Dry Cleaners Shannon Dry Cleaning and Laundromat One Hour Martinizing Hollywood Cleaners Durham Dry Cleaners	1212 733 3710 1103 3823 2526	Fayetteville Foster Shannon Club Guess Erwin	St St Rd Blvd Rd Rd	Monitoring NFA Assessment Assessment Closure	DSCA DSCA DSCA DSCA DSCA

	Durham		A Cleaner World # 203	5700	Fayetteville	Rd	Assessment	DSCA
	Durham	320022	H & S Cleaners	4015	University	Dr	Assessment	DSCA
	Durham	320023	Regency Cleaners	3912	University	Dr	Closure	DSCA
	Durham	320024	White Star Cleaners	904	9th	St	Monitoring	DSCA
	Durham	320026	Durham Dry Cleaners	810	Peabody	St	Assessment	DSCA
	Durham	320027	Model Laundry and Cleaners	808	Washington	St	NFA	DSCA
	Durham	320028	Model Cleaners and Laundry	1910	Chapel Hill	Rd	Assessment	DSCA
	Durham	320029	One Hour Koretizing Laundry	1016	Main	St	Monitoring	DSCA
	Durham	320030	New Method Laundry and Dry Cleaners	400	Cleveland	St	Assessment	DSCA
	Durham	320031	Bernard's Formalwear	734	9th	St	Assessment	DSCA
	Durham	320032	D W Dry Cleaners	314	Driver	St	Assessment	DSCA
	Durham	320034	Sunshine Cleaners	3300	Guess	Rd	Assessment	DSCA
	Durham	320035	Indigo Montessori School	1101	Main	ST		Federal Remediation
	Durham	320036	Boykin and Roberts Dry Cleaners	2510	Fayetteville	St	Assessment	DSCA
	Durham	320037	Classic Cleaners	5300	Roxboro	St		IHSB
	Durham	320038	White Star Laundry and Cleaners	610	Lakeland	St	Assessment	DSCA
	Durham	320039	Triangle Laundry and Cleaners	3117	Guess	Rd	Assessment	DSCA
	Durham	320040	Eakes Cleaners	229	Gregson	St	Certified	DSCA
Edgecombe (5)	Rocky Mount	330002	Thorne's Dry Cleaners	502	Rose	St	NFA	DSCA
	Rocky Mount	330003	Prestige Cleaners	620	Thomas	St	Interim Action	DSCA
	Rocky Mount	330006	Quality Laundry & Cleaners	242	Tarboro	St	NFA	DSCA
	Rocky Mount		Rocky Mount Laundry and Dry Cleaners	219	Washington	St	Assessment	DSCA
	Tarboro		Deluxe Cleaners	2223	Main	St	Assessment	DSCA
Forsyth (35)	Clemmons		Village Cleaners	2600	Lewisville Clemmons	Rd	Assessment	DSCA
	Kernersville	340004	Hooker Furniture	210	Main	St		IHSB
	Kernersville	340004	Camelot Cleaners	820	Main	St	Assessment	DSCA
	Kernersville		Modern Cleaners	211	Main	St	Assessment	DSCA
			Warren Cleaners	129	Church	Ln	Assessment	DSCA
	Kernersville		A Cleaner World #175	611	Main	St	NFA	DSCA
	Kernersville		Shores Cleaners	692	Hanes Mall	Blvd	NFA	DSCA
	Winston Salem						1122	
	Winston Salem	340003	Rodem Cleaners \$2.75 Cleaners	1221 1322	Academy Hawthorne	St Rd	Assessment	IHSB DSCA
	Winston Salem						Assessment	
	Winston Salem		Young Cleaners Hour Glass Cleaners		Liberty University	St	Manitoring	IHSB DSCA
	Winston Salem		Smith Dry Cleaners		Martin Luther King Jr	Pkwy Dr	Monitoring Assessment	DSCA
	Winston Salem		·		_			
	Winston Salem		Camelot Cleaners		Waughtown	St	Assessment	DSCA
	Winston Salem		A Cleaner World		Healy	Dr	Assessment	DSCA
	Winston Salem		A Cleaner World #161	101	Peacehaven Paymolda	Rd	NFA Assessment	DSCA
	Winston Salem		Camel City Lounday		Reynolda	Rd	Assessment	DSCA
	Winston Salem		Camel City Laundry		3rd	St	Monitoring	DSCA
	Winston Salem		\$2.50 Krystal Cleaners	357	Jonestown	Rd	NFA	DSCA
	Winston Salem		Trade Street Cleaners	426	Trade	St	Monitoring	DSCA
	Winston Salem		U.S. \$2.09 Cleaners		Country Club	Rd	Monitoring	DSCA
	Winston Salem		XL Cleaners		Unviversity	Pkwy	NFA	DSCA
	Winston Salem		Sunshine Cleaners		Country Club	Rd	Monitoring	DSCA
	Winston Salem	340027	Davis-Frye Cleaners	704	Waughtown	St	Monitoring	DSCA
	Winston Salem	340028	One Hour Martinizing	4332	Old Walkertown	Rd		IHSB
	Winston Salem	340029	One Hour Martinizing	4001	Country Club	Rd	Monitoring	DSCA
	Winston Salem	340032	Club Haven Cleaners	5013	Country Club	Rd	Monitoring	DSCA
	Winston Salem	340033	Jarrard's Self Sevice Laundry	807	Marshall	St	Assessment	DSCA

			1					
	Winston Salem		Camel City Dry Cleaners	285	Stratford	Rd	Assessment	DSCA
	Winston Salem	340035	\$2.50 Cleaners	3604	Reynolda	Rd	NFA	DSCA
	Winston Salem	340037	South Fork Cleaners	3900	Country Club	Rd	Assessment	DSCA
	Winston Salem	340038	Bee Cleaners	5395	Shattalon	Dr	NFA	DSCA
	Winston Salem	340039	NS Farrington & Co	2355	Farrington Point	Dr	Assessment	DSCA
	Winston Salem	340040	The Cleaners	200	Jonestown	Rd	Assessment	DSCA
	Winston Salem	340041	A Cleaner World #150	3735	Peters Creek	Pkwy	Assessment	DSCA
	Winston Salem	340043	One Hour Martinizing	3520	Yadkinville	Rd	Assessment	DSCA
Franklin (1)	Louisburg	350001	401 Cleaners	608	Bickett	Blvd	Assessment	DSCA
Gaston (8)	Belmont	360001	Untz Drycleaners	514	Woodlawn	Ave		NPL
	Belmont	360005	Prestown Cleaners & Laundry	91	McAdenville	Rd	Assessment	DSCA
	Belmont	360008	Belmont Dry Cleaners	111	Main Street		Assessment	DSCA
	Gastonia	360002	Carsons Drycleaners	401	Chester	St		Brownfields
	Gastonia	360003	Deluxe Cleaners	2529	Franklin	Blvd	Assessment	DSCA
	Gastonia	360004	Union Road Cleaners	2210	Union	Rd	NFA	DSCA
	Gastonia	360006	One Hour Martinizing	143	Franklin	Blvd	Monitoring	DSCA
	Gastonia	360007	Carson Cleaners	1328	Franklin	Blvd	Assessment	DSCA
Granville (1)	Oxford	390001	Oxford Dry Cleaners	700	Hillsboro	St		UST
Guilford (56)	Greensboro		Cleaner Image	4711	Lawndale	Dr	NFA	DSCA
	Greensboro	410002	Cinderella Cleaners	2043	Martin Luther King Jr	Dr	NFA	DSCA
	Greensboro		U.S. \$1.75 Cleaners		Randleman	Rd	NFA	DSCA
	Greensboro					Ave		IHSB
	Greensboro		Columbia Laundry Corp Master Kleen	2507 5320	Battleground Liberty	Rd	NFA	DSCA
			Everhart Dry Cleaners	1000	Summit	Ave	Assessment	DSCA
	Greensboro		•				rissessificite	
	Greensboro		Glam-o-rama	719	Market	St		IHSB
	Greensboro	410011	O Henry Cleaners	3210	Summit West Cate City	Ave	A gangam out	IHSB DSCA
	Greensboro	410014		3402	West Gate City		Assessment	
	Greensboro		Quality Cleaners	4117	Spring Garden	St	Assessment	DSCA
	Greensboro		Premier Cleaners	513	Summit	Ave	Monitoring	DSCA
	Greensboro		Dry Clean America	403	Meadowview	Rd	Assessment	DSCA
	Greensboro		Burnetts Cleaner And Laundry		Market	St	Assessment	DSCA
	Greensboro		Fordhams Cleaners		Spring Garden	St	Monitoring	DSCA
	Greensboro		A Cleaner City		Battleground	Ave	Assessment	DSCA
	Greensboro		A Cleaner World #162		High Point	Rd	Monitoring	DSCA
	Greensboro		A Cleaner World #168	1949	Battleground	Ave	Monitoring	DSCA
	Greensboro	410028	Columbia Laundry	920	Bessemer	Ave	NFA	DSCA
	Greensboro	410029	Presto Cleaners	4625	High Point	Rd	NFA	DSCA
	Greensboro	410033	A Cleaner World #182	531	College	Rd	Assessment	DSCA
	Greensboro	410034	Village Laundry	707	College	Rd	Assessment	DSCA
	Greensboro	410035	The Cleaners	829	Lee	St	Assessment	DSCA
	Greensboro	410038	Phoenix Supply Company	2701	Branchwood	Dr	Monitoring	DSCA
	Greensboro	410039	One Hour Martinizing	2519	High Point	Rd		IHSB
	Greensboro	410040	Yong's Cleaners	1901	Westridge	Rd	NFA	DSCA
	Greensboro	410041	New Era Cleaners	2840	Randleman	Rd	Assessment	DSCA
	Greensboro	410042	Model Laundry of Greensboro	1600	Gate City	Blvd	NFA	DSCA
	Greensboro	410044	Blue Bird Cleaners	3134	Kathleen	Ave	Assessment	DSCA
	Greensboro	410045	Crystal Cleaners	2943	Battleground	Ave	Assessment	DSCA
	Greensboro	410046	A Cleaner World #184	2282	Golden Gate	Dr	Closure	DSCA
	Greensboro	410047	Odorless Cleaners	219	Lewis	St	Monitoring	DSCA
							_	

Greensboro	410051	Tops Cleaners	2702	Battleground	Ave	Assessment	DSCA
Greensboro	410052	Wades Dry Cleaning	607	Elm	St	Assessment	DSCA
Greensboro	410054	Prestige Dry Cleaners and Laundry	3204	Randleman	Rd	Closure	DSCA
Greensboro	410055	ALS Laundry & Cleaners	3015	Spring Garden	St		IHSB
Greensboro	410056	Master Kleen	4534	Market	St	Monitoring	DSCA
Greensboro	410058	Fox Cleaners and Laundry, Inc.	3704	Old Battleground	Rd	On Hold	DSCA
Greensboro	410060	Florida St One Hour Cleaners	815	Florida	St	Assessment	DSCA
Greensboro	410062	Burnetts Glam-O-Rama Cleaners	719	Market	St	On Hold	DSCA
	410005	Dutch Laundry Inc.	833	Main	St	Assessment	DSCA
	410006	Eastgate Cleaners	101	Greensboro	Rd	Monitoring	DSCA
- 0	410013	Banner Laundry	2117	Main	St	Assessment	DSCA
-	410016	Pro Clean	2406	Main	St	Assessment	DSCA
-	410021	Gingiss Formal Wear	906	Main	St	NFA	DSCA
-	410030	\$2.50 Cleaners	1310	Centennial	St	Assessment	DSCA
	410031	A Cleaner World #102	2517	Main	St	Monitoring	DSCA
	410043	High Point Cleaners & Hatters	206	Martin Luther King Jr	Dr	Assessment	DSCA
	410050	Star Cleaners	723	Main	St	Assessment	DSCA
	410053	Tinsley's Cleaners	3811	Tinsley	Dr	Monitoring	DSCA
-	410057	Quality Dry Cleaners	501	English	Rd	Assessment	DSCA
	410059	Daniels Cleaners	660	Main	St	Assessment	DSCA
- 0	410061	Leonard Cleaners	435	Wrenn	St	Assessment	DSCA
	410008	A Cleaner World	102	Main	St	Assessment	DSCA
	410048	\$2.75 Crystal Cleaners	5011	Mackay	Rd	Monitoring	DSCA
	410032	Stokesdale Cleaners	8604	Ellisboro	Rd	Monitoring	DSCA
	420001	Oakland Cleaners	1190	Julian R Allsbrook	Hwy	Monitoring	DSCA
•	440001	Central Cleaners	44	Church	St	On Hold	DSCA
-	440002	American Cleaners	72	Denot	St		IHSB
-				-			IHSB
-	450001	Blue Ridge Cleaners	503	7th	Ave	NFA	DSCA
	450002	Carolina Cleaners	120	Barnwell	St	Assessment	DSCA
	450004	Superior Cleaners & Laundry	826	Locust	St	Assessment	DSCA
		-	414	Main	St	Assessment	DSCA
		·					DSCA
		•					DSCA
				Main			DSCA
							IHSB
		,				NFA	DSCA
		,					DSCA
							DSCA
	490007						
		Sloan's Cleaners	109	Water	St	Monitoring	DSCA
Statesville	490008	Sloan's Cleaners Smith's Cleaners	109 225	Water Gordon	St	Monitoring Monitoring	DSCA
Statesville Statesville	490008 490009	Smith's Cleaners	225	Gordon	Ave	Monitoring	DSCA
Statesville Statesville Troutman	490008 490009 490004	Smith's Cleaners Campbell's Cleaners	225 171	Gordon Wagner	Ave St	Monitoring NFA	DSCA DSCA
Statesville Statesville Troutman Clayton	490008 490009 490004 510003	Smith's Cleaners Campbell's Cleaners Clayton Village Cleaners	225 171 10183	Gordon Wagner US 70 Business	Ave	Monitoring NFA Assessment	DSCA DSCA DSCA
Statesville Statesville Troutman Clayton Clayton	490008 490009 490004 510003 510004	Smith's Cleaners Campbell's Cleaners Clayton Village Cleaners Barrett's Cleaners	225 171 10183 261	Gordon Wagner US 70 Business NC Highway 42	Ave St Hwy	Monitoring NFA Assessment Assessment	DSCA DSCA DSCA DSCA
Statesville Statesville Troutman Clayton Clayton Smithfield	490008 490009 490004 510003 510004 510002	Smith's Cleaners Campbell's Cleaners Clayton Village Cleaners Barrett's Cleaners Glam-O-Rama Cleaners	225 171 10183 261 716	Gordon Wagner US 70 Business NC Highway 42 Market	Ave St Hwy	Monitoring NFA Assessment Assessment NFA	DSCA DSCA DSCA DSCA DSCA
Statesville Statesville Troutman Clayton Clayton Smithfield Sanford	490008 490009 490004 510003 510004 510002 530001	Smith's Cleaners Campbell's Cleaners Clayton Village Cleaners Barrett's Cleaners Glam-O-Rama Cleaners Dryclean Express	225 171 10183 261 716	Gordon Wagner US 70 Business NC Highway 42 Market Spring	Ave St Hwy St Ln	Monitoring NFA Assessment Assessment	DSCA DSCA DSCA DSCA DSCA DSCA DSCA
Statesville Statesville Troutman Clayton Clayton Smithfield Sanford	490008 490009 490004 510003 510004 510002 530001	Smith's Cleaners Campbell's Cleaners Clayton Village Cleaners Barrett's Cleaners Glam-O-Rama Cleaners Dryclean Express Twin City Cleaners	225 171 10183 261 716 1117	Gordon Wagner US 70 Business NC Highway 42 Market Spring Trade	Ave St Hwy St Ln St	Monitoring NFA Assessment Assessment NFA NFA	DSCA DSCA DSCA DSCA DSCA DSCA DSCA DSCA
Statesville Statesville Troutman Clayton Clayton Smithfield Sanford	490008 490009 490004 510003 510004 510002 530001	Smith's Cleaners Campbell's Cleaners Clayton Village Cleaners Barrett's Cleaners Glam-O-Rama Cleaners Dryclean Express	225 171 10183 261 716	Gordon Wagner US 70 Business NC Highway 42 Market Spring	Ave St Hwy St Ln	Monitoring NFA Assessment Assessment NFA	DSCA DSCA DSCA DSCA DSCA DSCA DSCA
	Greensboro Greensboro Greensboro Greensboro Greensboro Greensboro	Greensboro 410052 Greensboro 410054 Greensboro 410055 Greensboro 410056 Greensboro 410060 Greensboro 410060 Greensboro 410060 Greensboro 410060 High Point 410005 High Point 410016 High Point 410016 High Point 410031 High Point 410031 High Point 410031 High Point 410053 High Point 410053 High Point 410053 High Point 410057 High Point 410057 High Point 410057 High Point 410059 High Point 410061 Jamestown 410048 Stokesdale 410032 Roanoke Rapids 420001 Waynesville 440002 Waynesville 440002 Waynesville 440003 Hendersonville 450001 Hendersonville 450001 Mooresville 490010 Statesville 490001 Statesville 490001 Statesville 490000 Statesville 4900003	Greensboro 410054 Wades Dry Cleaning Greensboro 410055 ALS Laundry & Cleaners and Laundry Greensboro 410056 Master Kleen Greensboro 410068 Fox Cleaners and Laundry, Inc. Greensboro 410060 Florida St One Hour Cleaners Greensboro 410062 Burnetts Glam-O-Rama Cleaners High Point 410005 Dutch Laundry Inc. High Point 410010 Eastgate Cleaners High Point 410011 Banner Laundry High Point 410012 Gingiss Formal Wear High Point 410021 Gingiss Formal Wear High Point 410031 A Cleaner High Point 410031 A Cleaners High Point 410033 Tinsley's Cleaners High Point 410053 Tinsley's Cleaners High Point 410055 A Cleaners High Point 410059 Daniels Cleaners High Point 410061 Leonard Cleaners High Point 4100061 Leonard Cleaners	Greensboro 410052 Wades Dry Cleaning 607 Greensboro 410054 Prestige Dry Cleaners and Laundry 3204 Greensboro 410055 ALS Laundry & Cleaners 3015 Greensboro 410058 Fox Cleaners and Laundry, Inc. 3704 Greensboro 410060 Florida St One Hour Cleaners 815 Greensboro 410062 Burnetts Glam-O-Rama Cleaners 719 High Point 410005 Dutch Laundry Inc. 833 High Point 410016 Eastgate Cleaners 101 High Point 410013 Banner Laundry 2117 High Point 410016 Pro Clean 2406 High Point 410010 Pro Clean 2406 High Point 410030 \$2.50 Cleaners 1310 High Point 410031 A Cleaner World #102 2517 High Point 410050 Star Cleaners 723 High Point 410053 Tinsley's Cleaners 3811 High Point 410055 Tinsley's Cleaners </td <td>Greensboro 410952 Wades Dry Cleaning 607 Elm Greensboro 410054 Prestige Dry Cleaners and Laundry 3204 Randleman Greensboro 410055 ALS Laundry & Cleaners 3015 Spring Garden Greensboro 410065 Master Kleen 4534 Market Greensboro 410065 Florida St One Hour Cleaners 3704 Old Battleground Greensboro 410065 Florida St One Hour Cleaners 719 Market High Point 410005 Dutch Laundry Inc. 833 Main High Point 410010 Banner Laundry 2117 Main High Point 410012 Gingiss Formal Wear 906 Main High Point 410021 Gingiss Formal Wear 906 Main High Point 410033 A Cleaner World #102 2517 Main High Point 410043 High Point Cleaners & Hatters 206 Martin Luther King Jr High Point 410050 Tinsley's Cleaners 3811 Tinsley</td> <td>Greensboro 410052 Wades Dry Cleaning 607 Elm St Greensboro 410055 Prestige Dry Cleaners and Laundry 3204 Randleman Rd Greensboro 410055 ALS Laundry & Cleaners 3015 Spring Garden St Greensboro 410056 Master Kleen 4534 Market St Greensboro 410065 Master Kleen 3704 Old Battleground Rd Greensboro 410060 Florida St One Hour Cleaners 815 Florida St Greensboro 410060 Burnetts Glam-O-Rama Cleaners 719 Market St High Point 410005 Butch Laundry Inc. 833 Main St High Point 410015 Banner Laundry 2117 Main St High Point 41003 Sc. Octeaner 206 Marin St High Point 410043 A Cleaner World #102 2517 Main St High Point 410043 High Point Cleaners 3811<!--</td--><td>Greensboro 410052 (Prestige Dry Cleaning) 607 Elm St. Assessment Greensboro 410054 (Prestige Dry Cleaners and Laundry) 3204 (Prestige Dry Cleaners) 3210 (Prestige Dry Cleaners) 3210 (Prestige Dry Cleaners) 3210 (Prestige Dry Cleaners) 3210 (Prestige Dry Cleaners) 3211 (Prestige Dry Cleaners)</td></td>	Greensboro 410952 Wades Dry Cleaning 607 Elm Greensboro 410054 Prestige Dry Cleaners and Laundry 3204 Randleman Greensboro 410055 ALS Laundry & Cleaners 3015 Spring Garden Greensboro 410065 Master Kleen 4534 Market Greensboro 410065 Florida St One Hour Cleaners 3704 Old Battleground Greensboro 410065 Florida St One Hour Cleaners 719 Market High Point 410005 Dutch Laundry Inc. 833 Main High Point 410010 Banner Laundry 2117 Main High Point 410012 Gingiss Formal Wear 906 Main High Point 410021 Gingiss Formal Wear 906 Main High Point 410033 A Cleaner World #102 2517 Main High Point 410043 High Point Cleaners & Hatters 206 Martin Luther King Jr High Point 410050 Tinsley's Cleaners 3811 Tinsley	Greensboro 410052 Wades Dry Cleaning 607 Elm St Greensboro 410055 Prestige Dry Cleaners and Laundry 3204 Randleman Rd Greensboro 410055 ALS Laundry & Cleaners 3015 Spring Garden St Greensboro 410056 Master Kleen 4534 Market St Greensboro 410065 Master Kleen 3704 Old Battleground Rd Greensboro 410060 Florida St One Hour Cleaners 815 Florida St Greensboro 410060 Burnetts Glam-O-Rama Cleaners 719 Market St High Point 410005 Butch Laundry Inc. 833 Main St High Point 410015 Banner Laundry 2117 Main St High Point 41003 Sc. Octeaner 206 Marin St High Point 410043 A Cleaner World #102 2517 Main St High Point 410043 High Point Cleaners 3811 </td <td>Greensboro 410052 (Prestige Dry Cleaning) 607 Elm St. Assessment Greensboro 410054 (Prestige Dry Cleaners and Laundry) 3204 (Prestige Dry Cleaners) 3210 (Prestige Dry Cleaners) 3210 (Prestige Dry Cleaners) 3210 (Prestige Dry Cleaners) 3210 (Prestige Dry Cleaners) 3211 (Prestige Dry Cleaners)</td>	Greensboro 410052 (Prestige Dry Cleaning) 607 Elm St. Assessment Greensboro 410054 (Prestige Dry Cleaners and Laundry) 3204 (Prestige Dry Cleaners) 3210 (Prestige Dry Cleaners) 3210 (Prestige Dry Cleaners) 3210 (Prestige Dry Cleaners) 3210 (Prestige Dry Cleaners) 3211 (Prestige Dry Cleaners)

Lincoln (3)	Denver	550003	Lowe's Cleaners	3866	NC 16 Business	Hwy	Assessment	DSCA
	Denver		US \$2.50 Cleaners		NC 73	Hwy		IHSB
	Lincolnton		Lincoln Laundry and Dry Cleaners		Main	St	Assessment	DSCA
Martin (2)	Robersonville	590001	Williford Cleaners	203	Academy	St	Assessment	DSCA
	Williamston	590002	Town & Country Cleaners	617	Washington	St		IHSB
Icdowell (1)	Old Fort	560001	Nichols Laundry And Dry Cleaning	91	Catawba	Ave	Monitoring	DSCA
fecklenburg (95)	Charlotte	600001	A Cleaner	5333	Monroe	Rd	Monitoring	DSCA
	Charlotte	600002	American Dry Cleaning Company	309	Morehead	St	NFA	DSCA
	Charlotte	600004	Minute Man Cleaners	3058	Eastway	Dr	Monitoring	DSCA
	Charlotte	600005	Mitchells Formal Wear Warehouse	115	Scaleybark	Rd	Assessment	DSCA
	Charlotte	600006	Peoples Cleaners	1930	Beatties Ford	Rd		IHSB
	Charlotte	600007	Quail Dry Cleaners	8538	Park	Rd	NFA	DSCA
	Charlotte	600008	Sno-white Cleaners And Launderers	4400	Sharon	Rd	NFA	DSCA
	Charlotte	600009	Springfresh Cleaner	9800	Monroe	Rd	Assessment	DSCA
	Charlotte	600010	Boggs And Company	3931	Glenwood	Dr	Assessment	DSCA
	Charlotte	600011	Sno-white Cleaners	7629	Pineville Matthews	Rd	NFA	DSCA
	Charlotte	600012	Domestic Laundry - CAMDUS site	801	Mcdowell	St	Monitoring	DSCA
	Charlotte	600013	Cunningham Cleaners	104	Sharon Amity	Rd	Assessment	DSCA
	Charlotte	600014	One Price Drycleaning	816	Arrowood	Rd	NFA	DSCA
	Charlotte	600015	Carriage Fine Dry Cleaning	8020	Providence	Rd	NFA	DSCA
	Charlotte	600016	60 Minute Cleaners	9100	Tryon	St	Assessment	DSCA
	Charlotte	600017	Gateway Village Development	700	Trade	St		IHSB
	Charlotte	600017		3145	Sharon Amity	Rd	Petitioned	DSCA
	Charlotte		Cunningham Cleaners	2909	Davidson	St	Assessment	DSCA
	Charlotte	600020		401	Independence	Blvd		Brownfield
		600020	Midtown Square One Hour Valet Dry Cleaners Rainbow Cleaners	8500	Pineville Matthews	Rd	Assessment	DSCA
	Charlotte		Prestown Laundry And Cleaners	6214	Idlewild	Rd	Monitoring	DSCA
	Charlotte	600024		4447	The Plaza		Assessment	DSCA
	Charlotte		Sno-White Cleaners	901	4th	St	Monitoring	DSCA
	Charlotte	600027		3701	Freedom	Dr	Assessment	DSCA
	Charlotte	600027	Charlie Browns Dry Cleaners					
	Charlotte				Sharon	Rd	Monitoring	DSCA
	Charlotte		Abra Costumes		Central	Ave	Assessment	DSCA
	Charlotte		Village Cleaners		Albemarle	Rd	NFA	DSCA
	Charlotte		Sno-white Cleaners		Farm Pond Lane		Assessment	DSCA
	Charlotte		Eastway Quick Clean Service		Eastway	Dr	NFA	DSCA
	Charlotte		Jones Dry Cleaning	1601		St	Assessment	DSCA
	Charlotte		Ivory Cleaners		Westerly Hills	Dr	Assessment	DSCA
	Charlotte	600036	Faulk Cleaners		Westerly Hills	Dr	Assessment	DSCA
	Charlotte	600037	Dryclean Carolinas	2508	South	Blvd	Monitoring	DSCA
	Charlotte	600039	Providence Cleaners	631	Sharon Amity	Rd	Assessment	DSCA
	Charlotte	600040	People's Dry Cleaners	2133	Beatties Ford	Rd	NFA	DSCA
	Charlotte	600041	Holiday Cleaners	2241	Beatties Ford	Rd	Monitoring	DSCA
	Charlotte	600042	Holiday Cleaners	3221	Monroe	Rd	Assessment	DSCA
	Charlotte	600043	Douglas Furrier and Cleaners	1200	Charlottetown	Ave	NFA	DSCA
	Charlotte	600044	Gay Laundry and Cleaners	1101	Brevard	St	NFA	DSCA
	Charlotte	600045	Carillon Building	227	Trade	St	Assessment	DSCA
	Charlotte	600046	Arrow Laundry & Cleaners	4735	Monroe	Rd		Brownfield
	Charlotte		Dan Meigs Cleaners	1101	Central	Ave	NFA	DSCA
	Charlotte	600049	Starmount Cleaners	6215	South	Blvd	Assessment	DSCA
	Charlotte	600050	Plaza Cleaners	9002	JM Keynes	Dr	NFA	DSCA

Charlotte	600052	JFR Cleaners	9710	Monroe	Rd	Assessment	DSCA
Charlotte	600053	Prosperity Cleaners	3020	Prosperity Church	Rd	Assessment	DSCA
Charlotte	600056	Zenith Cleaners	2301	South	Blvd	Assessment	DSCA
Charlotte	600057	Myers Park Cleaners	1027	Providence	Rd	Monitoring	DSCA
Charlotte	600058	Seneca Dry Cleaning	5020	South	Blvd	Assessment	DSCA
Charlotte	600059	Coachman Cleaners	4001	Park	Rd	Assessment	DSCA
Charlotte	600060	Arrow Laundry & Cleaners	1933	7th	St		Brownfields
Charlotte	600061	Derita Dry Cleaners & Laundry	2414	Sugar Creek	Rd	NFA	DSCA
Charlotte	600063	King's Cleaner	632	Sugar Creek	Rd	NFA	DSCA
Charlotte	600064	New Image Cleaners	5655	Tryon	St	Monitoring	DSCA
Charlotte	600065	Tryon Mall Cleaning Center	451	Sugar Creek	Rd	Assessment	DSCA
Charlotte	600066	Hickory Square Cleaners	5724	WT Harris	Blvd	On Hold	DSCA
Charlotte	600067	Blue Band 1 Hour Cleaners	2216	Statesville	Ave	Monitoring	DSCA
Charlotte	600068	Swan Cleaners	7201	Independence	Blvd	NFA	DSCA
Charlotte	600069	Coleman Dry Cleaners	2557	West	Blvd	Assessment	DSCA
Charlotte	600072	TC Cleaners, Inc. (US \$1.85 Dry Cleaners)	5109	South	Blvd	Assessment	DSCA
Charlotte	600073	R & R Cleaners	3601	Tryon	St		IHSB
Charlotte	600074	ChilDress Dry Cleaning	9101	Monroe	Rd		IHSB
Charlotte	600075	A Cleaner World	1650	Pacific	St	Monitoring	DSCA
Charlotte	600076	Regal Cleaners	7143	South	Blvd	Assessment	DSCA
Charlotte	600077	McCorkles Cleaners	1437	South	Blvd	Monitoring	DSCA
Charlotte	600078	Harts Cleaners	2040	Graham	St		Brownfields
Charlotte	600079	American Dry Cleaners	1806	Graham	St	Interim Action	DSCA
Charlotte	600080	Carriage Fine Dry Cleaning	1338	Cross Beam	Dr	Monitoring	DSCA
Charlotte	600081	Alpine Cleaners	9205	Baybrook	Dr	Assessment	DSCA
Charlotte	600082	A Cleaner World	4701	South	Blvd	NFA	DSCA
Charlotte	600083	Holiday Cleaners	8920	Nations Ford	Rd	Assessment	DSCA
Charlotte	600085	Sno White Launderers	3712	Independence	Blvd	NFA	DSCA
Charlotte	600086	Four Seasons Cleaners	4314	The Plaza		Interim Action	DSCA
Charlotte	600087	One Price Dry Cleaning	1636	Sardis	Rd	NFA	DSCA
Charlotte	600088	Dutch Cleaners and Laundry	4405	The Plaza		Assessment	DSCA
Charlotte	600089	One Hour Martinizing	1941	7th	St	Assessment	DSCA
Charlotte	600090	Press Club Dry Cleaners	3305	South	Blvd	Assessment	DSCA
Charlotte	600091	60 Minute Cleaners	6315	South	Blvd	Assessment	DSCA
Charlotte	600093	Wash Zone Coin Laundry	1622	Trade	ST	Assessment	DSCA
Charlotte	600094	Countryside Cleaners	5516	Independence	Blvd	Assessment	DSCA
Charlotte	600096	April Showers Dry Cleaners	5616	Farm Pond	Ln	Closure	DSCA
Charlotte	600098	Cambridge Cleaners	8006	Cambridge Commons	Dr	NFA	DSCA
Charlotte	600100	Myers Park Cleaners	425	Providence	Rd		IHSB
Charlotte		Bennett Ultra Cleaners	2826	Sugar Creek	Rd	Assessment	DSCA
Charlotte	600102	Strawn's Cleaners	3512	Wilkinson	Blvd	Assessment	DSCA
Charlotte	600103	Master Cleaners, Inc.	1809	Commonwealth	Ave		IHSB
Charlotte		Longs Cleaners and Laundry	918	Morehead	St	Assessment	DSCA
Charlotte		Sunrise Cleaners	9013	Albemarle	Rd	Petitioned	DSCA
Huntersville	600095	Family Cleaners	102	Statesville	Rd	NFA	DSCA
Matthews		Crossroads Dry Cleaners		Matthews Mint Hill	Rd	Monitoring	DSCA
Matthews		Ho Cleaners		Weddington	Rd	NFA	DSCA
Matthews		Ho Cleaners		Independence	Blvd	NFA	DSCA
Matthews		Preslar Dry Cleaning	110	Matthews Station	St	Assessment	DSCA
Pineville		Hearts Dry Cleaners		Pineville Matthews	Rd	NFA	DSCA

	Pineville	600107	Griffin Dry Cleaners	105	Dover	St	Assessment	DSCA
Moore (7)	Aberdeen	630002	Carters Laundry and Cleaning	1389	Sandhills	Blvd	NFA	DSCA
	Aberdeen	630004	Soapy Bubbles	1906	Poplar	St	NFA	DSCA
	Aberdeen	630007	Neighborhood Dry Cleaners	1680	NC 5	Hwy	Assessment	DSCA
	Pinehurst	630001	Pinehurst Hotel Cleaners	250	Mccaskill	Rd	Assessment	DSCA
		630003	Carters Laundry And Cleaning	155	New York	Ave	Monitoring	DSCA
	Southern Pines	630005	Dry Clean Express	1930	Poplar	St	NFA	DSCA
	Southern Pines	630006	Valet Cleaners	205	Morganton	Rd	NFA	DSCA
Nash (9)	Nashville	640009	Acme Cleaners and Laundry	200	Boddie	St	Assessment	DSCA
	Rocky Mount	640001	Clean-clean Dry Cleaners	120	Winstead	Ave		IHSB
			Clean Clean Dry Cleaners	627	Tarrytown Ctr			IHSB
	-		One Hour Koretizing Cleaners	129	Church	St	Assessment	DSCA
	-	640004	Clean Clean Drycleaners	2408	Sunset	Ave	NFA	DSCA
	-	640005	VIP Cleaners	3468	Sunset	Ave	Closure	DSCA
	-	640006	One Hour Koretizing	1691	Northern	Blvd	Assessment	DSCA
	-	640007	Bishop's Laundry	301	Church	St	Assessment	DSCA
	•	640008	One Hour Koretizing	202	Falls	Rd	Interim Action	DSCA
New Hanover (19)	·	650001	Modern Dry Cleaners And Laundry	1104	Fordham	Rd	NFA	DSCA
(17)	-	650002	Coastal Dry Cleaners	4502	Shipyard	Blvd	Closure	DSCA
	-	650003	Coastal Dry Cleaners And Coin Laundry	4701	Oleander	Dr	NFA	DSCA
	-	650004	Coastal Dry Cleaners	2629	Carolina Beach	Rd	Assessment	DSCA
	-	650005	Williams Cleaners	6845	Market	St	NFA	DSCA
	-	650006	Williams Fabricare Inc	5521	Carolina Beach	Rd	NFA	DSCA
	-	650007	Coastal Dry Cleaners - Ogden Plaza	6840	Market	St	NFA	DSCA
	_	650008	Kings Laundry	4615	Market	St	NFA	DSCA
	_	650009	Coastal Cleaners	7	Kerr	Ave	NFA	DSCA
	_	650010	Modern Laundry & Dry Cleaners	118	17th	St	Assessment	DSCA
	· · · · · · · · · · · · · · · · · · ·		\$2.50 Cleaners at University Square	810	College	Rd	NFA	DSCA
	· · · · · · · · · · · · · · · · · · ·		Three Dollar Crystal Cleaners	7336	Market	St	NFA	DSCA
	· · · · · · · · · · · · · · · · · · ·		Winter Park Dry Cleaners	1437	College	Rd	Closure	DSCA
	William Bron		Williams Cleaners		College	Rd	Assessment	DSCA
	_	650015	Carter Coin Laundry and Cleaners		3rd	St		IHSB
			Modern Laundry and Dry Cleaners		Oleander	Dr	Monitoring	DSCA
	· · · · · · · · · · · · · · · · · · ·		Heritage Cleaners	522	Third	St	Assessment	DSCA
	· · · · · · · · · · · · · · · · · · ·		Liberty Cleaners	5424	Oleander	Dr	Assessment	DSCA
	vv iiiiiiigtoii		Coastal Dry Cleaners		Castle	St	Petitioned	DSCA
Onslow (12)	*** Hillington		•				remoned	NPL
(12)		670001	ABC One Hour Cleaners Southern Cleaners And Laundry	820	Lejeune Court	Blvd St	Assessment	DSCA
	Jacksonvinc	670004	·		Henderson	Dr	NFA	DSCA
	Jacksonvine		A1 Cleaners	327	Henderson	Dr	Assessment	DSCA
	Jacksonvine	670007	Quality Cleaners and Laundry	701	New Bridge	St	NFA	DSCA
	Jacksonvinc		New River Cleaners		Hargett	St	Assessment	DSCA
	Jucksonvine	670009	Southern Cleaners and Laundry	415	Chaney	Ave	Assessment	DSCA
	Jacksonvinc	670010	· ·	955	Lejeune	Blvd	NFA	DSCA
	Jacksonvinc		Coastal Cleaners	345	Western	Blvd	Assessment	DSCA
	Jacksonvinc							
	Jucksonvine		Coastal Garment Care		LeJeune	Blvd	Monitoring	DSCA
	maway raik		Village Cleaners	175	Freedom	Way	Closure	DSCA
	Swansboro	670003	Coastal Dry Cleaners	628	Corbett	Ave	Assessment	DSCA
Orange (14)	Carrboro	COACA	Hangers Cleaners	127	Fidelity	St	Assessment	DSCA

	Carrboro	680009	MEM One Hour Martinizing	408	Weaver	St	Assessment	DSCA
	Carrboro		Village Laundry & Cleaners	106	Greensboro	St	Monitoring	DSCA
			KSP Cleaners	1490	Fordham	Blvd	Interim Action	DSCA
	Chapel Hill		American Dry Cleaners	201	Estes	Dr	Assessment	DSCA
	Chapel Hill		Deluxe Cleaners	227	Elliott	Rd	NFA	DSCA
	Chapel Hill		Midtown Shops	750	Martin Luther King Jr	Blvd	Assessment	DSCA
	Chapel Hill		•					DSCA
	Chapel Hill		One Hour Koretizing Cleaners	301	Franklin	St	Monitoring	
	Chapel Hill		Chapel Hill Cleaners	422	Franklin	St	Monitoring	DSCA
	Chapel Hill		Village Plaza Dry Cleaners	115	Elliot Road	G.	Assessment	DSCA
	Chapel Hill		Carolina Cleaners	400	Franklin	St	Assessment	DSCA
	Chapel Hill		Carolina Cleaners	406	Franklin	St	Assessment	DSCA
	Hillsborough		Webster's Cleaners, Inc	114	US Highway 70		Monitoring	DSCA
Pasquotank (1)	Elizabeth City		Southgate Koretizing	1409	Ehringhaus	St	Assessment	DSCA
Pender (1)	Hampstead		Hampstead Village Dry Cleaners	302	Hampstead Village		Monitoring	DSCA
Pitt (13)	Ayden	740002	Ayden Plaza	144	Third	St	NFA	DSCA
	Greenville	740001	Koretizing Cleaners	2105	Charles	Blvd		IHSB
	Greenville	740003	Better Look Garment Care	600	Greenville	Blvd		IHSB
	Greenville	740004	Bowen Cleaners	2480	Stantonsburg	Rd	Closure	DSCA
	Greenville	740005	Bowen Cleaners	3114	Evans	St	Assessment	DSCA
	Greenville	740006	Rabo Cleaners	701	Hooker	Rd	Assessment	DSCA
	Greenville	740007	One Hour Martinizing	111	10th	St	Assessment	DSCA
	Greenville	740008	Stadium Cleaners	205	Tenth	St	Closure	DSCA
	Greenville	740009	Cleaner Look Garment Care	622	Greenville	Blvd	Monitoring	DSCA
	Greenville	740010	Scott's Cleaners	111	10th	St	Monitoring	DSCA
	Greenville	740011	Scott's Cleaners	1699	Farmville	Blvd	Monitoring	DSCA
	Greenville	740012	Bowen Cleaners	3400	Memorial	Dr	Assessment	DSCA
	Greenville	740014	Fabric Care Center	2512	Memorial	Dr	Monitoring	DSCA
Polk (1)	Tryon	750001	Brocks Cleaners	46	Maple	St	Monitoring	DSCA
Randolph (1)	Asheboro	760001	Kizer's Automatic Self Service Laundry	133	Taft	Ave	Assessment	DSCA
Richmond (2)	Rockingham	770001	L & L One Hour Cleaners	1305	Broad	Ave	Monitoring	DSCA
	Rockingham	770002	Champion Cleaning Center	1300	Broad	Ave	Interim Action	DSCA
Robeson (1)	Fairmont	780001	Stevens Dry Cleaners	117	Center	St		IHSB
Rockingham (3)	Reidsville		Hicks Poly Clean Center Self Service Laundry	812	Scales	St	Monitoring	DSCA
	Reidsville	790002	Ace One Hour Cleaners	1601	Scales	St	Assessment	DSCA
	Reidsville	790003	Complete Dry Cleaners	1537	Freeway	Dr	NFA	DSCA
Rowan (9)	Kannapolis	800011	Jay's One-Hour Cleaners	1803	Main	St	Assessment	DSCA
	Salisbury	800002	Avalon Cleaners	124	Avalon	Dr	Monitoring	DSCA
	Salisbury	800003	WMS Cleaners	712	Jake Alexander	Blvd	NFA	DSCA
	Salisbury	800005	M&S Cleaners	1729	Innes	St	Monitoring	DSCA
	Salisbury	800006	Highlander Center Laundry	2000	Statesville	Blvd	NFA	DSCA
	Salisbury	800008	Vogue Cleaners	106	Long	St	Monitoring	DSCA
	Salisbury		Cress Residence	8207	Old Concord	Rd		IHSB
	Salisbury		Vogue Cleaners	402	Innes	St	Assessment	DSCA
	Spencer		Shuping Cleaners	400	Salisbury	Ave	Assessment	DSCA
Rutherford (1)	Forest City		Forest Dale Cleaners	139	Depot	St	Assessment	DSCA
Sampson (2)	Clinton		Acme Cleaners	209	Beaman	St	Monitoring	DSCA
	A JUHOH	323001						DSCA
Sampson (2)		820002	Brown's Cleaners and Laundromat	317	Martin Luther King Ir	Rivd	Assessment	
•	Roseboro		Brown's Cleaners and Laundromat One Hour Cleaners	317 1514	Martin Luther King Jr	Blvd St	Assessment	
Scotland (2)		830001	Brown's Cleaners and Laundromat One Hour Cleaners Village Cleaners	317 1514 1691	Martin Luther King Jr Main Main	St St	Assessment Assessment Assessment	DSCA DSCA

	Norwood	840002	Garment Care Center	560	Fork	Rd	NFA	DSCA
Stokes (1)	Walnut Cove	850001	Klean Rite Cleaners	318	Main	St	NFA	DSCA
Surry (4)	Elkin	860002	White Swan Rentals	204	Market	St	Assessment	DSCA
	Elkin	860003	Lawrence Dry Cleaners	221	Main	St	Assessment	DSCA
	Elkin	860004	Ray's Cleaners	1558	Bridge	St	Monitoring	DSCA
	Mount Airy	860001	Modern Laundry And Dry Cleaners	526	Lebanon	St	Assessment	DSCA
Transylvania (1)	Brevard	880001	Rainbow Cleaners	249	Caldwell	St	Assessment	DSCA
Union (2)	Monroe	900001	Prestown Presto Clean	405	Sutherland	Ave	Monitoring	DSCA
	Monroe	900002	Mills Cleaners	1305	Skyway	Dr	Assessment	DSCA
Vance (1)	Henderson	910001	Henderson Laundry	341	Chestnut	St		IHSB
Wake (73)	Apex	920030	Best Dry Cleaners	1781	William	St	NFA	DSCA
	Apex	920052	Martin Cleaners	540	Williams	St	NFA	DSCA
	Apex	920065	A Cleaner World #209	1250	Williams	St	Assessment	DSCA
	Cary	920004	Medlin-Davis Cleaners	1207	Kildaire Farm	Rd	NFA	DSCA
	Cary	920011	Medlin-Davis Cleaners	107	Edinburgh	Dr	Assessment	DSCA
	Cary	920029	Galaxy Cleaners	101	New Waverly	Pl	NFA	DSCA
	Cary	920037	Avalon Cleaners	686	Cary Towne	Blvd	Assessment	DSCA
		920038	Medlin Davis- Shoppes at Kildaire	173	Cary	Pkwy	Assessment	DSCA
	-	920040	Village Cleaners	6420	Tryon	Rd	NFA	DSCA
	Cary	920041	Martinizing Dry Cleaners	4246	Cary	Pkwy	NFA	DSCA
	Cary	920063	Karr Cleaners	101	Ward	St	Assessment	DSCA
	-	920064	Village Cleaners	113	Maynard	Rd	Monitoring	DSCA
		920076	Merit Cleaners	1301	Buck Jones	Rd	Assessment	DSCA
	-	920051	Carriage House Cleaners	537	Plaza	Cir	Monitoring	DSCA
		920009	Knightdale Cleaners	1013	Smithfield	Rd	NFA	DSCA
		920001	Pro Cleaners	8377	Creedmoor	Rd	Remediation	DSCA
	-	920003	Rainbow Cleaners And Laundry	2915	Essex	Cir	NFA	DSCA
		920005	DJ Cleaners	3591	Maitland	Dr		IHSB
	-		Hilkers Cleaners	4043	Wake Forest	Rd	Monitoring	DSCA
	-	920007	Brothers Cleaners	6144	Falls Of Neuse	Rd	NFA	DSCA
	-	920008	Johnsons Dry Cleaners	3534	Wade	Ave	Monitoring	DSCA
	-	920010	Fuller Supply Company	421	Eby	Dr	Interim Action	DSCA
	-	920012	Newtons Cleaners	2023	Cameron	St	NFA	DSCA
	-	920013	Medlin-Davis Cleaners	2028	Cameron	St	NFA	DSCA
	-	920014	Glam-o-rama Cleaners	3165	Capital	Blvd	Assessment	DSCA
	-	920015	Emporium Cleaners	3501	Capital	Blvd	NFA	DSCA
		920016	New Hope Cleaners And Tailors	3901	Capital	Blvd	NFA	DSCA
	Raleigh	920017	Brothers Cleaners	4221	Six Forks	Rd	Assessment	DSCA
	-	920018	Ace Dry Cleaners	4701	Atlantic	Ave	NFA	DSCA
		920019	Sanitary Laundry	417	McDowell	St		IHSB
		920020	Sherrill's Dry Cleaning And Laundry		Six Forks	Rd	Closure	DSCA
	_	920021	T And J Cleaners	2423	Crabtree	Blvd	Interim Action	DSCA
		920022	Medlin Davis Cleaners		Creedmoor	Rd	NFA	DSCA
	runeign		Popes Dry Cleaners		Lead Mine	Rd	NFA	DSCA
	rancign		Pleasant Valley Cleaners		Pleasant Valley	Rd	Monitoring	DSCA
	runcign		Hilkers Cleaners		Falls Of Neuse	Rd	NFA	DSCA
	rancign		Ideal Cleaners		Sandy Forks	Rd	Interim Action	DSCA
	rancign		Eagle Cleaners	900	Spring Forest	Rd	NFA	DSCA
	Kaicigii		Joy Cleaners	4503	Fayetteville	Rd	Assessment	DSCA
	runeign		The Cleaners	3209	Avent Ferry	Rd	NFA	DSCA

	Raleigh	920032	Greenbrier Cleaners	4207	Fayetteville	Rd	Interim Action	DSCA
	Raleigh	920033	Courtesy Cleaners	8111	Creedmoor	Rd	Assessment	DSCA
	Raleigh	920034	S & S Cleaning	425	Chapanoke	Rd	NFA	DSCA
	Raleigh	920035	Barrett's Cleaners	5563	Western	Blvd	Assessment	DSCA
	Raleigh	920036	North Boulevard Cleaners	5141	New Hope	Rd	NFA	DSCA
	Raleigh	920039	Brookside Dry Cleaners & Laundry	1028	Brookside	Dr	NFA	DSCA
	Raleigh	920043	Ideal Cleaners	2403	Wake Forest	Rd	NFA	DSCA
	Raleigh	920045	Holden Cleaners	702	Martin	St	Assessment	DSCA
	Raleigh	920046	Flints Laundry and Dry Cleaning	430	Salisbury	St	Assessment	DSCA
	Raleigh		Southgate Cleaners	1969	Rock Quarry	Rd	Monitoring	DSCA
			Rollins Economy Cleaners	407	Peace	St	Assessment	DSCA
	Raleigh		Glam-O-Rama Cleaners		Cross Link	Rd	Monitoring	DSCA
	Raleigh		Hidden Valley Dry Cleaners		Lynn	Rd	NFA	DSCA
	Raleigh		Hilkers Cleaners and Laundromat		Spring Forest	Rd	Assessment	DSCA
	Raleigh							
	Raleigh		Litchford Ivory Cleaners		Litchford	Rd	Assessment	DSCA
	Raleigh		Roberts Drapery Service and Dry Cleaners		New Hope Church	Rd	Monitoring	DSCA
	Raleigh		Reaves Spic & Span	219	Franklin	St	Assessment	DSCA
	Raleigh		Roy's Drive In Cleaning	719	Person	St	Assessment	DSCA
	Raleigh		Medlin Davis Dry Cleaning	121	Jones	St	NFA	DSCA
	Raleigh		One Hour Martinizing	707	Person	St	Assessment	DSCA
	Raleigh	920062	Best Price Cleaners	6820	Davis	Cir	Interim Action	DSCA
	Raleigh	920066	Hilkers Cleaners	7486	Creedmoor	Rd	Assessment	DSCA
	Raleigh	920067	Rainbow Cleaners	5265	Six Forks	Rd	Assessment	DSCA
	Raleigh	920068	Glam O Rama	3801	Western	Blvd	Assessment	DSCA
	Raleigh	920069	Peggy's Cleaners	1605	New Bern	Ave	Assessment	DSCA
	Raleigh	920070	Lake Boone Cleaners	2508	Wycliff	Rd	Assessment	DSCA
	Raleigh	920071	Honeycutt Cleaners	605	New Bern	Ave	Certified	DSCA
	Raleigh	920072	Pope's Dry Cleaners	1408	Corporation	Pkwy	Assessment	DSCA
	Raleigh	920073	Pope's Dry Cleaners	3075	Medlin	Dr	Assessment	DSCA
	Raleigh	920075	Acme Cleaners	331	New Bern	Ave	Investigation	DSCA
	Raleigh	920077	VIP Formal Wear	3801	Wilmington	St	Certified	DSCA
	Wake Forest	920061	Best Dry Cleaners	12231	Capital	Blvd	Assessment	DSCA
	Zebulon		Zebulon Dry Cleaners		Vance	St	Assessment	DSCA
Varren (1)		930001	-		Manson Drewry			IHSB
Vatauga (2)	Manson		Boyd's Cleaners High Country Cleaners	295 396	King	Rd St	Assessment	DSCA
vatauga (2)	Boone		Trailway Cleaners, Inc.	320	King	St	NFA	DSCA
Vorma (5)	Boone		,		<u> </u>			
Vayne (5)	Goldsboro		Penny Dry Cleaners Penny One Hour Cleaners and Loundry	214	Ash	St	Assessment	DSCA
	Goldsboro		Penny One Hour Cleaners and Laundry	433	Berkeley	Blvd	Monitoring	DSCA
	Goldsboro		Goldwayne Dry Cleaning & Laundry Co	607	Mulberry	St	76	UST
	Goldsboro		Paramount Cleaners	225	Walnut	St	Monitoring	DSCA
	Goldsboro		Terry One Hour Cleaners	1515		St	Assessment	DSCA
Vilkes (1)	Wilkesboro	970001	Wilkesboro Drive-In Cleaners	513	Main	St	NFA	DSCA
Vilson (8)	Wilson	980001	Koretizing Cleaners	1313	Ward	Blvd	NFA	DSCA
	Wilson	980002	Discount Cleaners	700	US Highway 301		NFA	DSCA
	Wilson	980003	Exclusive Cleaners	725	Goldsboro	St	Assessment	DSCA
	Wilson	980004	Exclusive Cleaners	1513	Ward	Blvd	Assessment	DSCA
	Wilson	980005	Friendly Cleaners	605	Pender	St		Brownfields
	Wilson	980006	Exclusive Cleaners	1673	Parkwood	Blvd	Assessment	DSCA
	** ***	000007	Exclusive Cleaners	2700	Ward	Blvd	NFA	DSCA
	Wilson	980007	Exclusive Cleaners	2700	waru	Divu	14174	200.1

DSCA Site Status Definitions

Petitioned: The DSCA Program has received a petition to enter the program and is in the process of completing the required paperwork.

Certified: The DSCA Program has entered into an agreement with a petitioner and is in the process of assigning a state-hired, independent

environmental contractor to conduct a prioritization assessment.

Assessment: The DSCA Program's independent environmental contractor is determining the extent of soil and groundwater contamination at the site.

Monitoring: The DSCA Program's independent environmental contractor is monitoring the levels of contaminants in the groundwater at the site.

Remediation: The DSCA Program's independent environmental contractor is performing cleanup at the site. **Interim Action:** Site conditions are favorable for source removal or for conducting a pilot study for remediation.

Emergency: The DSCA Program has determined there is an immediate need for corrective action to abate a potential hazard to human health

or the environment.

On Hold: Please contact the site's project manager for more details.

Closure: The extent of contamination is defined and considered stable. The DSCA Program is developing and implementing a risk management

plan to protect human health and the environment from remaining contamination.

NFA: No Further Action Required

C. Inactive Hazardous Waste Sites Priority List

NCD048181218	CAROLINA GALVANIZING CORP.	HWY 221 E	ABERDEEN	MOORE	63.73	soil, metals groundwater, metals
NONCD0002379	REA CONSTRUCTION-WEST RALEIGH	5801 CHAPEL HILL ROAD	RALEIGH	WAKE	59.98	soil, VOCs groundwater, VOCs groundwater, SVOCs surface water, VOCs
NCN000407672	BEACON MANUFACTURING	2425 US HWY 70	SWANNANOA	BUNCOMBE	58.93	surface water, metals groundwater, VOCs groundwater, SVOCs soil, metals groundwater, metals
NONCD0002734	WILMINGTON FERTILIZER COMPANY	1702 NORTH 6TH STREET	WILMINGTON	NEW HANOVER	57.49	groundwater, inorganics
NONCD0002736	WILMINGTON SHIPYARD (FORMER)	1500 POINT HARBOR RD.	WILMINGTON	NEW HANOVER	57.49	soil, VOCs groundwater, metals soil, metals soil, SVOCs
NCD003184710	CAROLINA CREOSOTING CORPORATION	EASTBROOK ROAD	LELAND	BRUNSWICK	57.17	soil, SVOCs groundwater, SVOCs
NCD000605303	FEDERAL PAPER BOARD CO., INC.	865 JOHN L RIEGEL RD	RIEGELWOOD	COLUMBUS	56.08	groundwater, metals groundwater, VOCs groundwater, SVOCs
NONCD0001250	ALMONT SHIPPING	929 N FRONT STREET	WILMINGTON	NEW HANOVER	56.01	soil, SVOCs soil, metals groundwater, VOCs groundwater, metals groundwater, inorganics
NCD050409150	GENERAL ELECTRIC CO/WILMINGTON	3901 CASTLE HAYNE RD	WILMINGTON	NEW HANOVER	55.76	groundwater, VOCs
NCD074511361	AQUAIR CORPORATION	13300 SAM NEELY RD	CHARLOTTE	MECKLENBURG	55.35	groundwater, VOCs groundwater, metals soil, VOCs soil, metals
NONCD0001098	NATIONAL TEXTILES, LLP	REEP DRIVE	MORGANTON	BURKE	54.94	surface water, VOCs groundwater, VOCs soil, VOCs

Site ID No.	Site Name	Address	City	County	Score	Medium, Contaminant
NONCD0001892	ICI/DUPONT	HWY 53 EAST (CEDAR CREEK)	FAYETTEVILLE	CUMBERLAND	53.76	soil, VOCs groundwater, VOCs
NCD051745685	HOLDING POND FOR WASTE/USS	500 BROOME RD	GREENSBORO	GUILFORD	53.06	soil, metals groundwater, SVOCs soil, SVOCs soil, Pesticides/Herbicides surface water, SVOCs surface water, metals
NCD003229358	SCM PROCTOR-SILEX/WEAREVER	HAY ST	MOUNT AIRY	SURRY	53.02	groundwater, metals soil, metals surface water, metals sediment, VOCs sediment, metals groundwater, VOCs soil, VOCs
NCN000407584	SOUTHERN METALS RECYCLING, INC	13 WRIGHT ST	WILMINGTON	NEW HANOVER	52.56	soil, metals groundwater, metals
NCD981027915	J STREET FLYASH DISPOSAL SITE	SR 1769	ERWIN	HARNETT	52.48	soil, metals
NCD986166692	HARWELL ROAD SEPTIC PIT	BEATY AND JOHN D ROADS	GASTONIA	GASTON	52.37	sediment, metals surface water, VOCs soil, metals soil, SVOCs soil, VOCs groundwater, SVOCs groundwater, VOCs
NCD003167780	SPRAGUE ELECTRIC COMPANY	HWY 194	LANSING	ASHE	52.33	groundwater, VOCs groundwater, metals soil, metals
NONCD0002857	ABERDEEN FLORIST & GARDEN CENTER	500 S SANDHILLS BLVD	ABERDEEN	MOORE	52.02	groundwater, VOCs
NCN000407775	ROYSTER FERTILIZER	1690 NE ROYSTER RD	LELAND	BRUNSWICK		groundwater, metals soil, metals SVOCs surface water, metals groundwater, SVOCs

VOC - volatile organic compound SVOC - semi-volatile organic compound

Site ID No. NCD088563242	Site Name MONSANTO COMPANY/ROHM & HAAS	Address CEDAR CREEK RD	City FAYETTEVILLE	County CUMBERLAND		Medium, Contaminant sediment, metals groundwater, VOCs
NCN000407333	TRIAD USED AUTO SALES	1520 ALAMANCE CHURCH RD	GREENSBORO	GUILFORD	51.53	groundwater, SVOCs soil, SVOCs groundwater, metals soil, metals
NONCD0001025	TOOMEY PROPERTY	1020 HICKORY GROVE ROAD	SPRINGWOOD	GASTON	51.23	soil, pesticides/herbicides groundwater, VOCs groundwater, SVOCs soil, SVOCs
NONCD0001967	AMERICAN DISTILLATION, INC	1690 NE ROYSTER RD	LELAND	BRUNSWICK	51.07	soil, SVOCs soil, VOCs groundwater, metals soil, metals
NONCD0001554	COX DODGE (FORMER)	1501 LIPSCOMB ROAD	WILSON	WILSON	51.05	surface water, VOCs groundwater, VOCs soil, VOCs groundwater, SVOCs
NCD982117590	CUSTOM PROCESSING AND MANUFACTURING	1110 SURRETT DRIVE	HIGH POINT	GUILFORD	51.04	soil, VOCs groundwater, metals groundwater, VOCs
NONCD0000016	CMC LANDFILL	EAST MAIN STREET	ELKIN	SURRY	51.02	soil, VOCs groundwater, VOCs
NCD986178226	TEXFI INDUSTRIES, INC	601 HOFFER DRIVE	FAYETTEVILLE	CUMBERLAND	50.55	groundwater, VOCs soil, VOCs
NONCD0001141	DIAZIT COMPANY	US 1	YOUNGSVILLE	FRANKLIN	50.34	surface water, VOCs soil, VOCs groundwater, VOCs
NCD093338119	SCM CORP. GLIDDEN COATINGS & RESINS	3926 GLENWOOD DRIVE	CHARLOTTE	MECKLENBURG	50.29	groundwater, VOCs
NCD986172518	OLD MOUNT HOLLY ROAD PCE SITE	OLD MT HOLLY RD & FREEDOM DR	CHARLOTTE	MECKLENBURG	50.26	groundwater, SVOCs groundwater, VOCs
NONCD0002835	PRIME EQUIPMENT CO	1020 N FRONT ST	WILMINGTON	NEW HANOVER	50.19	groundwater, VOCs

Site ID No.	Site Name	Address	City	County	Score	Medium, Contaminant
NCD003231545	SHERWOOD TREATING CO., INC.	1660 SILAS CREEK PKWAY	WINSTON-SALEM	FORSYTH	49.78	groundwater, metals soil, metals
NCD047371794	COASTAL LUMBER CO	934 N CRAVEN ST	NEW BERN	CRAVEN	49.73	groundwater, inorganics soil, inorganics
NONCD0002564	ALLENS FARM SUPPLY	511 N 3RD ST	WILMINGTON	NEW HANOVER	49.72	groundwater, VOCs groundwater, metals
NONCD0000004	STURGEON CITY SITE (NON-PRLF PORTION)	4 COURT STREET	JACKSONVILLE	ONSLOW	49.67	sediment, metals groundwater, VOCs
NCD038551263	TRI-COUNTY COMMUNITY COLLEGE	OFF US 64 E SOUTH OF NC 1	MURPHY	CHEROKEE	49.66	groundwater, VOCs soil, VOCs
NCD986176444	STROH/CHITTY FARM	5066 OVERDALE RD	WINSTON-SALEM	FORSYTH	49.56	groundwater, VOCs soil, VOCs
NCD000813592	GA-PACIFIC CORP/HDWD SAW	PLYWOOD DR	PLYMOUTH	WASHINGTON	49.53	groundwater, metals soil, metals sediment, SVOCs soil, SVOCs sediment, metals groundwater, Pesticides/Herbicides soil, Pesticides/Herbicides groundwater, VOCs
NONCD0001052	THOMASVILLE FURNITURE	151 SMETHPORT DRIVE	WEST JEFFERSON	ASHE	49.51	groundwater, VOCs soil, metals groundwater, SVOCs soil, inorganics
NCD000772046	MOBIL OIL CORP/KOCH REFINING	3334 RIVER RD	WILMINGTON	NEW HANOVER	49.07	groundwater, VOCs soil, metals groundwater, metals
NC0001279710	WOODY WILSON BATTERY/ASHLEY HEIGHTS	HWY 211	ASHLEY HEIGHTS	HOKE	49.02	soil, SVOCs soil, metals
NCD986171379	NEW HAVEN DRIVE TCE	NEW HAVEN DRIVE	GASTONIA	GASTON	48.98	groundwater, VOCs
NCD046148540	CENTRAL TRANSPORT COMPANY	600 MELYNDA ROAD	CHARLOTTE	MECKLENBURG	48.84	groundwater, SVOCs groundwater, inorganics sediment, metals

VOC - volatile organic compound SVOC - semi-volatile organic compound

Site ID No.	Site Name	Address	City	County	Score	Medium, Contaminant groundwater, metals groundwater, VOCs
NCSFN0407074	NC MARITIME MUSEUM	310 FRONT ST	BEAUFORT	CARTERET	48.84	sediment, Pesticides/Herbicides sediment, VOCs sediment, SVOCs sediment, metals
NONCD0002381	REDDICK FUMIGANTS, INC.	3002 WEST MAIN STREET	WILLIAMSTON	MARTIN	48.83	groundwater, VOCs
NCD986175636	ASHE PATTERN SHOP (FORMER)	4411 BEATY ROAD	GASTONIA	GASTON	48.82	groundwater, SVOCs groundwater, VOCs
NCD986180909	SHELBY DYEING & FINISHING	1038 SAM LATTIMORE ROAD	SHELBY	CLEVELAND	48.82	groundwater, VOCs soil, VOCs soil, metals groundwater, metals
NONCD0001233	LOFTIN PROPERTY	2361 LENNOXVILLE RD 1025	BEAUFORT	CARTERET	48.58	groundwater, metals soil, metals
NCD980729412	CAROLINA TANK CLEANING COMPANY	NC HWY 68	GREENSBORO	GUILFORD	48.53	soil, VOCs soil, metals
NONCD0000085	JONES & PRESNELL STUDIO	433 LAWTON ROAD	CHARLOTTE	MECKLENBURG	48.48	groundwater, SVOCs groundwater, VOCs
NCD986175628	LEES MOTOR WORKS	4415 BEATY ROAD	GASTONIA	GASTON	48.48	soil, SVOCs groundwater, SVOCs surface water, VOCs groundwater, VOCs soil, VOCs
NCD000623223	MARTIN MANUFACTURING PROPERTIES	E MAIN ST US 17	WILLIAMSTON	MARTIN	48.40	groundwater, VOCs groundwater, metals
NCD986186518	OLD ATC REFINERY	801 SURRY STREET	WILMINGTON	NEW HANOVER	48.40	soil, SVOCs soil, metals groundwater, metals sediment, metals
NCD042269134	SOUTHERN SCREW/FARLEY METALS	1225 BARKLEY RD	STATESVILLE	IREDELL	48.40	soil, bases groundwater, cyanide groundwater, metals

Site ID No.	Site Name	Address	City	County	Score	Medium, Contaminant groundwater, SVOCs soil, metals
NCD981474158	SWEETEN CREEK DRUM SITE	115 SWEETEN CREEK ROAD	ASHEVILLE	BUNCOMBE	48.40	soil, metals
NCD041230418	AMP INCORPORATED	3900 REIDSVILLE ROAD	WINSTON-SALEM	FORSYTH	48.35	soil, metals soil, SVOCs surface water, metals sediment, metals soil, cyanide sediment, cyanide
NCD986188027	CHAMPION LANDFILL NO 3	SR 1550 I40	CANTON	HAYWOOD	48.25	soil, metals
NONCD0001185	CSX-NUTT ST	515 NUTT ST	WILMINGTON	NEW HANOVER	48.21	groundwater, VOCs groundwater, metals groundwater, SVOCs
NONCD0002550	NCDOT MARINE BLVD & US 17	MARINE BLVD & US 17	JACKSONVILLE	ONSLOW	48.21	groundwater, metals soil, SVOCs groundwater, VOCs soil, metals soil, VOCs groundwater, SVOCs
NCD980600449	SED, INC. RADAR ROAD	500 RADAR ROAD	GREENSBORO	GUILFORD	48.18	soil, SVOCs
NCD003163888	HENREDON FURNITURE	400 HENREDON RD	MORGANTON	BURKE	48.17	groundwater, SVOCs soil, metals sediment, SVOCs soil, SVOCs groundwater, VOCs
NCD003198520	HONEYWELL, INC	921 HOLLOWAY STREET	DURHAM	DURHAM	48.17	soil, SVOCs soil, VOCs groundwater, VOCs groundwater, SVOCs soil, metals
NONCD0002028	MALLARD GRIFFIN LUMBER	1304 W VERNON AVE	KINSTON	LENOIR	48.14	soil, VOCs groundwater, VOCs
NONCD0002368	EASTERN CAR CARE (FRMR)	703 E MAIN ST	MURFREESBORO	HERTFORD	48.10	groundwater, VOCs groundwater, SVOCs
VOC - volatile org - semi-volatile org	ganic compound SVOC ganic compound					

Site ID No.	Site Name	Address	City	County	Score	Medium, Contaminant
NONCD0002995	JOHNS MANVILLE LDFL	SKYWAY CHURCH RD	MAXTON	SCOTLAND	48.10	groundwater, metals groundwater, VOCs
NCD041414780	FIELDCREST MILLS INC./NC FINISHING	US 29/70 N	SPENCER	ROWAN	48.07	soil, SVOCs groundwater, SVOCs groundwater, metals soil, metals
NCD091572073	NATIONAL STARCH & CHEMICAL COMPANY	2271 ANDREW JACKSON HWY	LELAND	BRUNSWICK	48.04	groundwater, VOCs
NCD045924032	WEST POINT PEPPERELL_ALAMAC	1885 ALAMAC RD	LUMBERTON	ROBESON	48.02	soil, VOCs soil, SVOCs soil, metals groundwater, VOCs groundwater, SVOCs
NCD065288847	CF NITROGEN, INCORPORATED	HWY 45	WINTON	HERTFORD	47.99	groundwater, metals soil, metals
NONCD0001843	HERCULES	9 DAVIS DRIVE	DURHAM	DURHAM	47.93	groundwater, VOCs surface water, VOCs
NCD024477556	WINSTON CONTAINER COMPANY	4732 MORRIS FIELD RD	CHARLOTTE	MECKLENBURG	47.89	soil, metals soil, SVOCs
NONCD0001094	ALLISON MANUFACTURING CO	930 OLD CHARLOTTE ROAD	ALBEMARLE	STANLY	47.87	soil, VOCs soil, SVOCs groundwater, VOCs
NONCD0000023	CAROLINA P&L CO. FAYETTEVILLE	CUMBERLAND RD & OWEN DR	FAYETTEVILLE	CUMBERLAND	47.78	groundwater, SVOCs soil, SVOCs surface water, SVOCs
NONCD0001058	ELECTRONICS COMPONENT CORPORATION	200 ELECTRONICS PARKWAY	BURGAW	PENDER	47.78	groundwater, VOCs
NONCD0002201	NEWS & OBSERVER MECH BLV-SPILL	1400 MECHANICAL BLVD. 608	GARNER	WAKE	47.78	groundwater, VOCs
NONCD0003105	SAAB BARRACUDA FACILITY	E MCNEIL ST	LILLINGTON	HARNETT	47.72	groundwater, VOCs
NONCD0002852	CLAYTON FARMS	1833 LOOP RD	CLAYTON	JOHNSTON	47.63	groundwater, pesticides/herbicides soil, pesticides/herbicides

Site ID No. NONCD0002420	Site Name APAC MAINTENANCE SHOP (FRMR)	Address 240 CENTER ST	City JACKSONVILLE	County ONSLOW		Medium, Contaminant soil, metals groundwater, metals
NCN000409881	PAYNE RD SOLVENTS	105 PAYNE RD	BESSEMER CITY	GASTON	47.59	groundwater, VOCs soil, VOCs
NONCD0001200	COASTLINE INN PROPERTY	503 NUTT ST	WILMINGTON	NEW HANOVER	47.44	groundwater, VOCs groundwater, metals
NCD990883001	MONARCH FURNITURE CORPORATION	301 SCIENTIFIC ST	JAMESTOWN	GUILFORD	47.40	groundwater, metals soil, metals
NONCD0001550	COTTMAN TRANSMISSION	145-147 S. COLLEGE ROAD	WILMINGTON	NEW HANOVER	47.30	groundwater, SVOCs groundwater, VOCs soil, VOCs
NCD986180917	SPANN PROPERTY	US HIGHWAY 25	HENDERSONVILLE	HENDERSON	47.26	known/suspected,
NONCD0001029	R & D LAMINATORS INC	HOLLOMAN ROAD (SR 1187)	AHOSKIE	HERTFORD	47.21	groundwater, VOCs
NCD037160439	TOASTMASTER, INCORPORATED	17160 PLANT RD	LAURINBURG	SCOTLAND	47.08	groundwater, cyanide groundwater, metals soil, metals soil, cyanide groundwater, SVOCs groundwater, VOCs
NONCD0001952	KERR FACILITY - AHOSKIE	228JOHNNY MITCHELL RD.	AHOSKIE	HERTFORD	46.99	groundwater, VOCs
NCD986176030	RHODERIA DRIVE WELLS	LAKEWOOD & RHODERA DRIVE	STALLINGS	UNION	46.98	soil, metals groundwater, VOCs
NCD044444735	CROMPTON & KNOWLES CORP.	SPENCER MT RD	LOWELL	GASTON	46.97	soil, VOCs soil, metals groundwater, metals groundwater, VOCs
NCD986231967	TOM SADLER ROAD WELLS	TOM SADLER RD	CHARLOTTE	MECKLENBURG	46.92	groundwater, metals soil, VOCs soil, SVOCs groundwater, VOCs soil, metals
NCD003183571 VOC - volatile org	WINTERVILLE MACHINE WORKS, INC. panic compound	2672 MILL ST	WINTERVILLE	PITT	46.90	soil, VOCs

SVOC - semi-volatile organic compound

Site ID No.	Site Name	Address	City	County	soil, soil, soil,	dium, Contaminant , SVOCs , metals , cyanide undwater, VOCs
NCN000407188	US 1-15/501 ABERDEEN	517 S SANDHILLS BLVD	ABERDEEN	MOORE	sedir sedir surfa	, VOCs undwater, VOCs iment, metals iment, VOCs face water, VOCs , metals
NONCD0000081	TRITON, INC	1610 SOUTH WARD BLVD	WILSON	WILSON	grou	undwater, VOCs undwater, SVOCs undwater, metals
NCD067187302	FULFLEX	500 AIR BOSS PKWY	SCOTLAND NECK	HALIFAX	46.73 grou	undwater, VOCs
NCD003233673	HOOVER REPAIR SHOP	461 N SOUTH STREET SR1669	MT AIRY	SURRY	soil, grou	undwater, metals , cyanide undwater, cyanide , metals
NCD980518211	IRT/IBM CORPORATION	4101 S I-85	CHARLOTTE	MECKLENBURG	46.67 grou	undwater, metals
NONCD0002874	MOHAWK-KARASTAN	2007 DICKINSON AVE	GREENVILLE	PITT		undwater, metals , metals Cs
NONCD0001685	EAST MAIN STREET PCE	EAST MAIN ST 4909	MURFREESBORO	HERTFORD	46.66 grou	undwater, VOCs
NONCD0002779	APAC-CASTLE HAYNE ASPHALT PLANT	N COLLEGE RD	CASTLE HAYNE	NEW HANOVER	soil,	undwater, VOCs , VOCs , metals
NCD980842470	KAISER FERTILIZER PLANT	INTSEC HWY 87 & SR 1870	RIEGELWOOD	COLUMBUS	grou	undwater, VOCs undwater, inorganics undwater, metals undwater, SVOCs
NONCD0001156	CLEAN-CLEAN DRY CLEANERS/VIP CLEANERS	627 TARRYTOWN CTR	ROCKY MOUNT	NASH		undwater, VOCs , VOCs
NONCD0003025	WORLD WOOD PRODUCTS	12045 OLD HWY 70 W	COVE CITY	CRAVEN	46.59 soil,	, metals

Site ID No.	Site Name	Address	City	County	Score Medium, Contaminant soil, SVOCs groundwater, metals groundwater, SVOCs groundwater, VOCs
NONCD0001155	D&G PROPERTIES-SLAUGHTERHOUSE PARCEL	ROYSTER RD	NAVASSA	BRUNSWICK	46.57 soil, metals groundwater, metals
NCD072012354	SINGER CO/FURNITURE DIV WASHINGTON	STATE ROAD 1175	CHOCOWINITY	BEAUFORT	46.57 sediment, SVOCs groundwater, SVOCs groundwater, metals groundwater, Pesticides/Herbicides soil, SVOCs
NONCD0001690	CITY OF GOLDSBORO MAINTENANCE COMPLEX	1601 N CLINGMAN ST	GOLDSBORO	WAYNE	46.56 groundwater, VOCs
NCD093137636	GENERAL WOOD PRESERVING CO., INC.	HWY 74/76	LELAND	BRUNSWICK	46.56 soil, SVOCs groundwater, SVOCs
NONCD0001886	HYDE COUNTY COURTHOUSE	30 OYSTER CREEK RD HWY	SWAN QUARTER	HYDE	40.56 groundwater, pesticides/herbicides soil, pesticides/herbicides
NCD041519364	TEXASGULF CHEMICALS COMPANY	306 NORTH	AURORA	BEAUFORT	46.56 soil, Pesticides/Herbicides surface water, metals soil, VOCs sediment, VOCs groundwater, Pesticides/Herbicides sediment, metals groundwater, VOCs
NCD003184249	UNION CARBIDE CORP/EVEREADY BATTERY	264 BYPASS-EVANS ST EXTN	GREENVILLE	PITT	46.52 groundwater, VOCs groundwater, metals
NONCD0003187	KOURY ENTERPRISES COMPANY LLC	1029 WINSTON ST	GREENSBORO	GUILFORD	46.51 soil, VOCs groundwater, VOCs soil, SVOCs groundwater, SVOCs
NC5210022906	USA RESERVE XVIII AIRBORNE CORPS	405 FISHER ST	MOREHEAD CITY	CARTERET	46.51 known/suspected,
NONCD000104	DESINGTON FURNITURE IND. PLNT NO 7	178 LFI COMPLEX LANE	LEXINGTON	DAVIDSON	46.43 groundwater, SVOCs groundwater, metals
NONCD0002492 VOC - volatile org SVOC - semi-vola	SOUTH SEA RATTAN - FAIRFAX ROAD panic compound atile organic compound	1702 & 1708 FAIRFAX ROAD	GREENSBORO	GUILFORD	46.43 groundwater, VOCs
NONCD0002492 VOC - volatile org	SOUTH SEA RATTAN - FAIRFAX ROAD ganic compound				groundwater, metals

Site ID No.	Site Name	Address	City	County	Score	Medium, Contaminant soil, VOCs soil, metals
NCD980844336	UNION CARBIDE BATTERY	5400 HOVIS ROAD	CHARLOTTE	MECKLENBURG	46.30	soil, metals surface water, VOCs groundwater, VOCs groundwater, metals
NONCD0001778	GLEN RAVEN MILLS (FORMER)	142 GLEN RAVEN ROAD	GLEN RAVEN	ALAMANCE	46.24	groundwater, metals groundwater, VOCs
NCN000409811	ELECTRIC MOTOR & TRANSFORMER	1900 S SAUNDERS ST	RALEIGH	WAKE	46.21	groundwater, VOCs soil, VOCs soil, SVOCs groundwater, SVOCs
NONCD0001128	RESOLUTION PACKAGING	468 CAROLINA AVE	MARION	MCDOWELL	46.21	groundwater, metals
NONCD0001023	HEAVY EQUIPMENT SCHOOL	HEAVY EQUIPMENT ROAD	CHARLOTTE	MECKLENBURG	46.20	groundwater, SVOCs groundwater, VOCs
NCD003149663	RADIATOR SPECIALTY COMPANY	1900 WILKINSON BLVD	CHARLOTTE	MECKLENBURG	46.16	sediment, metals soil, SVOCs groundwater, VOCs sediment, SVOCs soil, metals
NCD049772023	H & S PROCESSORS, INC.	NC HIGHWAY 150 WEST	LINCOLNTON	LINCOLN	46.11	groundwater, VOCs
NCD003216462	UNION CARBIDE CORP/EVEREADY BATTERY	800 ALBEMARLE RD	ASHEBORO	RANDOLPH	45.97	groundwater, VOCs soil, VOCs
NONCD0002555	WHITEVILLE BUMPER & GLASS (FORMER)	824 WEST JEFFERSON STREET	WHITEVILLE	COLUMBUS	45.86	soil, metals
NCD003213030	DOUGLAS BATTERY MANUFACTURING CO.	500 BATTERY DR	WINSTON-SALEM	FORSYTH		groundwater, VOCs
NCD144192606	PARKER-ZENITH	TAYLOR STREET	ABERDEEN	MOORE	45.69	groundwater, metals
NONCD0002968	TOWN OF EDENTON STREET DEPT	120 W HICKS ST	EDENTON	CHOWAN		groundwater, VOCs
NONCD0001074	OLD FORD BLDG	FIFTH ST	TABOR CITY	COLUMBUS		groundwater, VOCs
					45.62	gwiyudətailər, metals soil, VOCs

Site ID No.	Site Name	Address	City	County	Score	Medium, Contaminant
NCD981015746	CAROLINA ALUMINUM/HERBERT TAYLOR	SR 1125	ROPER	WASHINGTON	45.33	soil, VOCs
NCD024600579	SUPERIOR PRODUCTS COMPANY	4801 BURLINGTON RD	GREENSBORO	GUILFORD	45.25	soil, metals
NCN000409779	WAYNE AGRICULTURAL WORKS	700 S JOHN ST	GOLDSBORO	WAYNE	45.25	groundwater, metals groundwater, VOCs
NONCD0001485	CHATHAM MILLS, INC.	480 HILLSBORO STREET	PITTSBORO	СНАТНАМ	45.21	groundwater, VOCs
NONCD0001174	ARROW LAUNDRY	4735 MONROE RD	CHARLOTTE	MECKLENBURG	45.15	groundwater, VOCs soil, VOCs
NONCD0002969	CAPITAL INN	1625 CAPITAL BLVD 909	RALEIGH	WAKE	45.15	groundwater, VOCs
NONCD0002821	COMPLETE AUTO CENTER	CAPITAL BLVD	RALEIGH	WAKE	45.15	groundwater, VOCs groundwater, SVOCs soil, VOCs
NONCD0002277	PAZIUK WAREHOUSE	710 SUNNYVALE DRIVE	WILMINGTON	NEW HANOVER	45.15	soil, VOCs groundwater, VOCs
NCD981473150	CHERRY MT STREET DRUM	602 CHERRY MOUNTAIN	FOREST CITY	RUTHERFORD	45.07	soil, metals
NCN000407830	CLOROX CHEMICAL	800 GESCO ST	CHARLOTTE	MECKLENBURG	45.07	surface water, Pesticides/Herbicides sediment, SVOCs sediment, Pesticides/Herbicides surface water, SVOCs surface water, metals soil, Pesticides/Herbicides soil, SVOCs soil, metals sediment, metals
NONCD0001022	GIBBS ELECTROPLATING - OLD LOCATION	2229 N DAVIDSON	CHARLOTTE	MECKLENBURG	45.07	soil, metals groundwater, VOCs groundwater, metals
NONCD0001899	INESCO SITE	800 WHITFIELD RD. HWY	FAYETTEVILLE	CUMBERLAND	45.07	groundwater, VOCs
NONCD0001092	CMI WWTP (PARCEL1)	268	ELKIN	SURRY	44.85	soil, metals groundwater, VOCs soil, VOCs groundwater, metals

VOC - volatile organic compound SVOC - semi-volatile organic compound

Site ID No.	Site Name	Address	City	County	Score	Medium, Contaminant sediment, VOCs
NCD980728745	OSHIELDS FLY ASH	SR 1510	BREVARD	TRANSYLVANIA	44.80	known/suspected,
NCD003528825	FIELDCREST MILLS INC.	WALPAT RD	SMITHFIELD	JOHNSTON	44.79	groundwater, VOCs
NONCD0001011	JUNG CORPORATION	718-720 INDUSTRIAL PARK AVE	ASHEBORO	RANDOLPH	44.77	groundwater, VOCs
NONCD0001169	LIBERTY FABRICS (FORMER)	US 64	JAMESVILLE	MARTIN	44.72	groundwater, VOCs
NCD986228054	KANNAPOLIS PCE SPILL	ENOCHVILLE ROAD	KANNAPOLIS	ROWAN	44.71	groundwater, VOCs
NCD981863228	SCHERER, R.P.	2021 E. ROOSEVELT BLVD.	MONROE	UNION	44.71	soil, VOCs groundwater, VOCs
NCD990734055	HERCOFINA/CAPE INDUSTRIES	4600 HWY 421 N	WILMINGTON	NEW HANOVER	44.62	soil, metals groundwater, VOCs groundwater, metals soil, VOCs
NONCD0002792	MARSHALLBERG BOAT YARD	1290 & 1295 MARSHALLBERG RD	MARSHALLBERG	CARTERET	44.57	soil, metals groundwater, VOCs
NONCD0002623	RED APPLE MARKETS #40 (FMR)	925 E MEMORIAL DR SHORTCUT	AHOSKIE	HERTFORD	44.52	groundwater, VOCs
NCD093334969	S & S METALS RECYCLING COMPANY	ROAD/SR 2455	GOLD HILL	CABARRUS	44.49	surface water, metals soil, metals
NONCD0002612	TOWN OF CAROLINA BEACH	406 S. DOW ROAD	CAROLINA BEACH	NEW HANOVER	44.49	soil, SVOCs soil, VOCs soil, metals
NONCD0000060	WATTS REGULATOR-GENERAL AIDES SITE	WITHROW ROAD	FOREST CITY	RUTHERFORD	44.49	soil, metals
NCD982080152	PEE DEE TIMBER CO	230 W BIZZELL ST	LAURINBURG	SCOTLAND	44.48	surface water, metals
NONCD0001116	REPUBLIC SERVICES OF NC	312 JACK SHERMAN RD	ROUGEMONT	PERSON		soil, metals
NCD042091215	RJR TECH COMPANY	841 AVOCA FARM RD	MERRY HILL	BERTIE		groundwater, VOCs
NONCD0000802	LES MYERS PARK	LAWNDALE AVENUE EXT.	CONCORD	CABARRUS		soil, VOCs soil, metals

VOC - volatile organic compound SVOC - semi-volatile organic compound

Site ID No. NONCD0002228	Site Name OAK ISLAND POLICE DEPT.	Address 4621 E. OAK ISLAND DRIVE	City OAK ISLAND	County BRUNSWICK	Score Medium, Contaminant 44.36 groundwater, pesticides/herbicides soil, SVOCs soil, pesticides/herbicides groundwater, SVOCs
NCD981928088	TEXFI INDUSTRIES, INC/NEW BERN	SR 1317/BOSCH STREET	NEW BERN	CRAVEN	44.30 groundwater, VOCs groundwater, SVOCs
NCD084167444	STANADYNE, INC/DIESEL SYSTEMS	405 WHITE ST	JACKSONVILLE	ONSLOW	44.22 soil, SVOCs soil, VOCs soil, metals
NCD072003635	ATHOL MANUFACTURING COMPANY	C & 22ND ST	BUTNER	GRANVILLE	44.19 groundwater, VOCs surface water, SVOCs groundwater, SVOCs sediment, SVOCs
NCD980557631	LIVEWIRE ELEC CO/CALIFORNIA SPRAY	1004 SOUTH GEORGE STREET	GOLDSBORO	WAYNE	44.16 groundwater, pesticides/herbicides soil, pesticides/herbicides
NCD006390561	AKZO NOBLE COATINGS, INC.	1431 PROGRESS ST	HIGH POINT	GUILFORD	44.13 soil, SVOCs groundwater, SVOCs groundwater, VOCs soil, VOCs
NONCD0002838	WACCAMAW TRANSPORT (FORMER)	1106 S 2ND ST	WILMINGTON	NEW HANOVER	44.12 groundwater, VOCs soil, VOCs groundwater, metals
NCD083674713	HULL SERVICE STATION/PHILLIPS 66	HIGHWAY 274 SOUTH	VALE	LINCOLN	44.07 groundwater, VOCs
NONCD0001178	PACKER PROPERTY	US 701 & JEWEL ST	WHITEVILLE	COLUMBUS	43.99 groundwater, VOCs
NONCD0001432	THE CAPE GOLF COURSE	535 THE CAPE BLVD	WILMINGTON	NEW HANOVER	43.99 groundwater, metals groundwater, Pesticides/Herbicides
NONCD0001054	WILLIAMS AUTO CENTER	401 D STREET	BRIDGETON	CRAVEN	43.93 soil, metals
NONCD0000038	AYCOCK PROPERTY	SR 1162 & 1103	WILSON	WILSON	groundwater, metals
NONCD0002711	WESTPOINT STEVENS	AIRPORT ROAD	WAGRAM	SCOTLAND	43.92 groundwater, Pesticides/Herbicides
					43.92 groundwater, VOCs

Site ID No. NCD003164464	Site Name UNIROYAL INC/UNIROYAL CHEMICAL	Address 214 W RUBY AVE	City GASTONIA	County GASTON	Score Medium, Contaminant 43.79 soil, metals soil, SVOCs
NONCD0002977	RESINALL CORPORATION	302 WATER ST	SEVERN	NORTHAMPTON	43.77 groundwater, SVOCs groundwater, VOCs groundwater, metals
NONCD0002543	STEVECOKNIT FABRICS COMPANY	601 WILMINGTON ROAD	WALLACE	DUPLIN	43.75 groundwater, VOCs soil, VOCs
NONCD0002981	TRI POINT-CAROLINA FREIGHTLINER	3500 YONKERS RD	RALEIGH	WAKE	43.75 groundwater, VOCs
NONCD0002777	APAC-GOLDSBORO ASPHALT PLANT	2421 ARRINGTON BRIDGE RD	GOLDSBORO	WAYNE	43.72 soil, VOCs groundwater, VOCs
NONCD0001922	ALKALI SCREEN PRINTING	6420 AMSTERDAM WAY	WILMINGTON	NEW HANOVER	43.48 known/suspected,
NCD009305699	GTE SYLVANIA, INC.	INDUSTRIAL PARK DR	SMITHFIELD	JOHNSTON	43.47 groundwater, VOCs soil, VOCs
NONCD0001391	BROWNS RADIATOR SERVICE	2136 WRIGHTSVILLE AVE	WILMINGTON	NEW HANOVER	43.38 soil, metals
NONCD0001397	BURKART CAROLINA	DABNEY DRIVE	HENDERSON	VANCE	43.38 groundwater, VOCs soil, VOCs 43.38 soil,
NCD053487765	STRATFORD METAL FINISHINGS, INC.	807 S MARSHALL ST	WINSTON-SALEM	FORSYTH	metals
NCN000410280	GREAT LAKES CARBON CORPORATION	307 JAMESTOWN ROAD	MORGANTON	BURKE	43.36 groundwater, metals groundwater, VOCs
NCD062571658	HONEYWELL MICRO SWITCH DIV.	1 HICKORY DRIVE	MARS HILL	MADISON	43.33 soil, metals soil, VOCs
NCD082363102	HELENA CHEMICAL COMPANY	17321 HARRY MALLOY RD	LAURINBURG	SCOTLAND	43.32 soil, metals groundwater, Pesticides/Herbicides
NONCD0001046	B&H RECYCLERS	7256 US 74 W	POLKTON	ANSON	43.31 groundwater, VOCs
NCD060306727	RICHARDS, WC COMPANY, INC.	101 EAST MAPLE STREET	ABERDEEN	MOORE	43.31 soil, VOCs soil, metals
NONCD0002531	STANLEY FASTENING	2903 LEE AVE	SANFORD	LEE	43.31 groundwater, VOCs

Site ID No. NCD986211274	Site Name STONEY FORK CREEK DRUM DUMP SITE	Address MT. ZION ROAD	City DEEP GAP	County WILKES		Medium, Contaminant known/suspected,
NONCD0001168	RIVER CITY CONSTRUCTION CO	3534 CHERRY RUN RD	WASHINGTON	BEAUFORT	43.30	groundwater, VOCs groundwater, SVOCs soil, VOCs groundwater, metals soil, metals
NCD986232676	ROCK-TENN MARION FOLDING	33 BURGIN ST	MARION	MCDOWELL	43.30	groundwater, metals
NONCD0001491	COUSINS PERSONAL MINI-STORAGE	723 HWY 117 N BYPASS	GOLDSBORO	WAYNE	43.19	groundwater, metals soil, metals
NONCD0001564	CRIBBS HOBBY	6225 CAROLINA BEACH RD.	WILMINGTON	NEW HANOVER	43.19	groundwater, VOCs
NONCD0001138	DEUTSCH RELAYS	2021 GARDNER DR	WILMINGTON	NEW HANOVER	43.19	groundwater, VOCs
NONCD0001095	MOSES CONE MEMORIAL PARK	BLUE RIDGE PKWY	BLOWING ROCK	WATAUGA	43.19	soil, metals
NCD981022072	BETTIS PROPERTY	1/2 MI. E OF BETTIS RD &	EARL	CLEVELAND	43.16	known/suspected,
NONCD0000027	MEADOWVIEW ROAD	MEADOWVIEW ROAD 2408	GREENSBORO	GUILFORD	43.04	groundwater, VOCs
NCD986172617	FORBES ROAD WELLS/RAUCH IND	FORBES ROAD	GASTONIA	GASTON	43.02	groundwater, VOCs surface water, VOCs soil, VOCs
NONCD0001677	ELECTRIC MOTOR SERVICE	2103 US HYW 13 SOUTH	AHOSKIE	HERTFORD	42.94	groundwater, SVOCs groundwater, VOCs
NONCD0002553	STONEVILLE FURNITURE COMPANY	525 SOUTH HENRY STREET	STONEVILLE	ROCKINGHAM	42.93	groundwater, VOCs soil, VOCs
NONCD0002798	TOWN AND COUNTRY CLEANERS	617 WASHINGTON ST	WILLIAMSTON	MARTIN	42.91	soil, VOCs groundwater, VOCs
NCD003230836	DUKE REFINING CORPORATION	2020 JARRELL STREET	HIGH POINT	GUILFORD	42.87	soil, SVOCs sediment, VOCs groundwater, VOCs groundwater, SVOCs
NONCD0002542	STEVENS CLEANERS	IONA AND MAIN STREET	FAIRMONT	ROBESON	42.87	soil, VOCs groundwater, VOCs

NONCD0001668	CORNER COTTON GIN	151 MINGO CHURCH RD	MINGO	SAMPSON	42.86	soil, inorganies groundwater, inorganies groundwater, VOCs
NONCD0001538	CONFLANDEY INC.	3620 CHADBOURN HIGHWAY	WHITEVILLE	COLUMBUS	42.84	soil, metals groundwater, metals
NONCD0001113	SOUTHERN STATES (FORMER)	125 LINE AVE	GREENVILLE	PITT	42.81	soil, SVOCs groundwater, Pesticides/Herbicides
NONCD0000025	RANGE ROAD BURN SITE	RANGE ROAD	BUTNER	GRANVILLE	42.80	soil, metals
NONCD0001090	OLD MILL BLDG	301 FOURTH AVE EAST	HENDERSONVILLE	HENDERSON	42.75	groundwater, VOCs
NCN000407197	LEARY BROTHERS STORAGE (FORMER)	VIRGINIA & BROAD STREET	EDENTON	CHOWAN	42.74	soil, SVOCs soil, metals groundwater, VOCs groundwater, metals soil, pesticides/herbicides
NONCD0001016	ROYSTER-CLARK FERTILIZER PLANT	1598 HINES RD	OAK CITY	MARTIN	42.74	soil, inorganics groundwater, inorganics groundwater, Pesticides/Herbicides
NCD000615872	AMP INCORPORATED	1260 SHANNON-BRADLEY RD	GASTONIA	GASTON	42.72	soil, SVOCs soil, metals groundwater, metals
NCD981014517	DYNATECH	TOOMEY AVE	CHARLOTTE	MECKLENBURG	42.60	sediment, metals groundwater, metals
NONCD0001105	WETSIG YACHTS	4022 MARKET STREET	WILMINGTON	NEW HANOVER	42.60	groundwater, metals soil, metals
NCD130708126	CONSOLIDATED WAREHOUSE	8300 MOORES CHAPEL RD	CHARLOTTE	MECKLENBURG	42.58	groundwater, VOCs soil, VOCs surface water, VOCs
NCD003198967	GENERAL ELECTRIC CO/CAROLINA	900 N GEORGE ST	GOLDSBORO	WAYNE	42.53	groundwater, metals
NCD051853547	AUSTIN FOODS	E CHATHAM ST	CARY	WAKE	42.43	groundwater, Pesticides/Herbicides groundwater, VOCs soil, VOCs

Site ID No.	Site Name	Address	City	County	Score	Medium, Contaminant soil, Pesticides/Herbicides groundwater, SVOCs soil, SVOCs
NONCD0001330	BECKER BUILDERS SUPPLY COMPANY	4614 MARKET STREET	WILMINGTON	NEW HANOVER	42.43	groundwater, SVOCs
NONCD0001430	DELL MOORE PROPERTY	5815 HILLSBOROUGH ST	RALEIGH	WAKE	42.43	groundwater, SVOCs groundwater, VOCs soil, VOCs
NCN000409865	FORSHAW CHEMICALS	650 STATE ST	CHARLOTTE	MECKLENBURG	42.43	soil, metals soil, SVOCs surface water, SVOCs surface water, metals soil, Pesticides/Herbicides surface water, Pesticides/Herbicides
NONCD0002091	MOREHEAD MARINE (FORMER)	4971 ARENDELL ST	MOREHEAD CITY	CARTERET	42.37	groundwater, metals groundwater, VOCs
NCSFN0407140	CARDINAL CONTAINER SERVICES	138 WALSER ROAD	LEXINGTON	DAVIDSON	42.30	groundwater, metals groundwater, VOCs
NCN000409854	ROMATIC MANUFACTURING	402 E ROSE ST	SANFORD	LEE	42.27	sediment, metals sediment, SVOCs
NONCD0002124	WELDON MILL (FRMR)	E 11TH ST & SYCAMORE ST	WELDON	HALIFAX	42.15	known/suspected,
NCD043711977	CHEMICAL LEAMAN TANK LINES, INC.	6600 WEST MARKET STREET	GREENSBORO	GUILFORD	42.05	groundwater, VOCs
NONCD0001072	J & C DYEING	1000 WEST GROVER STREET	SHELBY	CLEVELAND	41.98	soil, metals groundwater, VOCs groundwater, metals
NCD002571438	ABC ENGRAVERS	724 NORTH I-85	CHARLOTTE	MECKLENBURG	41.91	soil, metals groundwater, VOCs groundwater, metals
NONCD0002880	PATCHES BODY SHOP	1903 E GREEN ST	HIGH POINT	GUILFORD	41.91	groundwater, VOCs
NCD981932023	TARBORO-EDGECOMBE AIRPORT	HWY 44	TARBORO	EDGECOMBE	41.81	soil, SVOCs
NCN000407243	WOODYS SALVAGE YARD	4139 CLINTON RD	VANDER	CUMBERLAND	41.80	known/suspected,

Site ID No. NCD003155587	Site Name SCOTT AVIATION OF MONROE/TOOL SERV	Address 309 W. CROWELL ST	City MONROE	County UNION	Score Medium, Contaminant 41.73 soil, metals groundwater, SVOCs groundwater, VOCs
NCD047257472	APPLIED RESEARCH GROUP, INC.	2221 N. DAVIDSON STREET	CHARLOTTE	MECKLENBURG	41.66 groundwater, SVOCs groundwater, VOCs groundwater, metals soil, SVOCs soil, metals
NCD981031578	RAINBOW DRIVE BATTERY	SR 1646	KANNAPOLIS	CABARRUS	41.66 soil, metals
NONCD0001248	UNITED SALVAGE	BUTTERCUP LANE	ROANOKE RAPIDS	HALIFAX	41.62 soil, metals
NCD981030893	MUSIC CLUB PESTICIDE SITE	SE QUADRANT OF INT US 17	WILLIAMSTON	MARTIN	41.61 soil, Pesticides/Herbicides
NCD991278730	SQUIBB E R & SONS	FLOWERS RD	KENLY WINNABOW	JOHNSTON	41.61 groundwater, VOCs 41.52
NONCD0002790	RIVERS JUNKYARD	5501 DOGWOOD ST SOUTH	CHARLOTTE	BRUNSWICK	known/suspected,
NONCD0000073	H. M. WADE FURNITURE	GRAHAM STREET 102 S WEST	RALEIGH	MECKLENBURG	41.50 groundwater, VOCs
NONCD0001125	RALEIGH TTA-DILLON PARCEL A	ST		WAKE	41.50 groundwater, VOCs soil, inorganics soil, metals soil, SVOCs groundwater, SVOCs
NONCD0001125 NONCD0001126	RALEIGH TTA-DILLON PARCEL A RALEIGH TTA-DILLON PARCEL B	S WEST ST	RALEIGH	WAKE WAKE	soil, inorganics soil, metals soil, SVOCs
			RALEIGH AYDEN		soil, inorganics soil, metals soil, SVOCs groundwater, SVOCs 41.50 groundwater, VOCs soil, SVOCs
NONCD0001126	RALEIGH TTA-DILLON PARCEL B	S WEST ST		WAKE	soil, inorganics soil, metals soil, SVOCs groundwater, SVOCs 41.50 groundwater, VOCs soil, SVOCs groundwater, SVOCs 41.44 soil, SVOCs soil, Pesticides/Herbicides 41.42 soil, metals groundwater, metals groundwater,
NONCD0001126 NCD980557854	RALEIGH TTA-DILLON PARCEL B FMC/NIAGARA PESTICIDES	S WEST ST 3595 OLD NC 11	AYDEN	WAKE PITT	soil, inorganics soil, metals soil, SVOCs groundwater, SVOCs 41.50 groundwater, VOCs soil, SVOCs groundwater, SVOCs 41.44 soil, SVOCs soil, Pesticides/Herbicides 41.42 soil, metals groundwater, metals

VOC - volatile organic compound SVOC - semi-volatile organic compound

NONCD0001176	MURFREESBORO VENEER	307 N 2ND ST	MURFREESBORO	HERTFORD	41.37	groundwater, VOCs
NCD991278755	MARTINS BATTERY SALVAGE, INC.	5500 ASHLAND RD	KANNAPOLIS	CABARRUS	41.22	soil, metals
NONCD0000047	MEADS AIRFIELD PESTICIDES	SR 1100	WEEKSVILLE	PASQUOTANK	41.22	soil, Pesticides/Herbicides
NCD986171445	BENFIELD CHEMICALS	OLD CANTON CLYDE HWY	CANTON	HAYWOOD	41.20	soil, metals soil, VOCs soil, Pesticides/Herbicides
NONCD0001099	C & L SURPLUS	1868 HWY 64 W	HAYESVILLE	CLAY	41.20	sediment, metals
NCD980848782	MADISON COUNTY CYANIDE SITE	7735 NC 63 HWY	LEICESTER	MADISON	41.20	soil, metals groundwater, cyanide soil, cyanide groundwater, metals
NCD062664883	REINCO CHEMICAL COMPANY	EAST 11 ST	ROANOKE RAPIDS	HALIFAX	41.20	groundwater, VOCs soil, SVOCs
NCD024817827	HENREDON FURNITURE	ALTAPASS ROAD	SPRUCE PINE	MITCHELL	41.19	soil, metals
NCD986195154	PENDER PLATING COMPANY	110 W HAYES ST.	BURGAW	PENDER	41.19	soil, metals
NONCD0002319	POLYLOK, INC./WELLINGTON SEARS	3006 ANACONDA RD.	TARBORO	EDGECOMBE	41.09	groundwater, VOCs soil, VOCs
NONCD0001295	HOLT STREET DUMP	HOLT ST	MEBANE	ALAMANCE	41.08	soil, VOCs groundwater, SVOCs groundwater, metals soil, metals
NONCD0002522	ЛFFY MART	1801 N RALEIGH ST	ROCKY MOUNT	EDGECOMBE	41.04	groundwater, VOCs
NCD001704980	WILMINGTON BRANCH/BORDEN/SMITH DOUGL	NAVASSA ROAD	NAVASSA	BRUNSWICK	40.81	soil, pesticides/herbicides soil, metals groundwater, Pesticides/Herbicides soil, SVOCs groundwater, SVOCs

Site ID No. NONCD0001107	Site Name CONE MILLS - FLORENCE PLANT	Address FLORENCE & DEPOT RDS	City FOREST CITY	County RUTHERFORD		Medium, Contaminant groundwater, VOCs soil, VOCs
NONCD0001077	CATAWISSA LUMBER CO	301 LOCUST ST	WEST JEFFERSON	ASHE	40.72	groundwater, SVOCs
NONCD0002815	CAROLINA CHEMICAL CORP (FORMER)	6600 WARD BLVD	WILSON	WILSON	40.71	soil, pesticides/herbicides soil, metals groundwater, pesticides/herbicides groundwater, VOCs
NCD075570820	PLYMOUTH WOOD TREATING COMPANY	N HWY 45	PLYMOUTH	WASHINGTON	40.68	groundwater, metals
NCD982119463	DAYCO LANDFILL CRYME COVE ROAD	SR 1134	WAYNESVILLE	HAYWOOD	40.52	groundwater, SVOCs
NCD981927908	KIDD LANE BATTERY DISPOSAL	3607 KIDD LANE	CHARLOTTE	MECKLENBURG	40.49	soil, metals
NCD003235066	NEW AGE FURNITURE CO/MILLER TOOL	PROSPECT INDUSTRIAL PARK	LEXINGTON	DAVIDSON	40.42	groundwater, metals
NONCD0002378	REA CONSTRUCTION-ROCKY MOUNT	SR 1401	ROCKY MOUNT	EDGECOMBE	40.19	groundwater, VOCs
NCD980838379	ROWE CORP PROPERTY/BOULIGNY SITE	433 W MOREHEAD ST	CHARLOTTE	MECKLENBURG	40.18	soil, metals groundwater, metals
NONCD0001832	HB FULLER CO.	3005 HOLTS CHAPEL ROAD	GREENSBORO	GUILFORD	40.07	groundwater, VOCs soil, pesticides/herbicides soil, VOCs soil, SVOCs soil, metals groundwater, SVOCs groundwater, metals groundwater, cyanide
NONCD0001124	RALEIGH TTA-WILSON PARCEL	200 S WEST ST	RALEIGH	WAKE	40.07	groundwater, VOCs
NCD003158094	GLEN RAVEN MILLS	EAST MAIN STREET	BURNSVILLE	YANCEY	40.02	soil, metals
NCD986166379	PILOT MOUNTAIN TIRE FIRE	DAVENPORT ROAD	PILOT MOUNTAIN	SURRY	39.94	known/suspected,
NCSFN0406911	CAROLINA ASSOCIATED MILL	766 HWY 10 W	NEWTON	CATAWBA	39.88	soil, metals soil, SVOCs soil, VOCs groundwater, metals

Site ID No. NCN000407700	Site Name SPRINGS ROAD GO CART TRACK	Address 4254 SPRINGS RD	City CONOVER	County CATAWBA	Score Medium, Contaminant 39.86 sediment, VOCs surface water, VOCs sediment, SVOCs surface water, SVOCs
NONCD0000012	WHITES GRAVEL PIT	1515 HWY 49 SOUTH	CONCORD	CABARRUS	39.83 soil, metals
NCD986223170	MCBESS INDUSTRIES	OLD HWY 321	HIGH SHOALS	GASTON	39.75 sediment, metals soil, SVOCs
NONCD0001188	SHELBY BODY SHOP	1904 E DIXON BLVD	SHELBY	CLEVELAND	39.74 groundwater, VOCs
NCD980839757	INDIAN GRAVE GAP DRUM DISPOSAL	APPROX 2 MLS N OF SR 1513	LENOIR	CALDWELL	39.69 surface water, metals
NCD986172500	MCLEAN BROTHERS FARM	SR 1415	WAGRAM	SCOTLAND	39.67 soil, SVOCs soil, Pesticides/Herbicides
NCD048958615	KELLY-SPRINGFIELD TIRE CO/GOODYEAR	NAVASSA RD	FAYETTEVILLE	CUMBERLAND	39.64 soil, SVOCs
NONCD0000011	TERRELL MACHINE SHOP	3000-3030 SOUTH BLVD	CHARLOTTE	MECKLENBURG	39.62 soil, VOCs groundwater, VOCs
NONCD0001483	POPE PROPERTY	800 S WILSON AVE	DUNN	HARNETT	39.58 groundwater, inorganics groundwater, VOCs
NC0001402213	ELLIS JUNK YARD	NEEDMORE DRIVE	HAYESVILLE	CLAY	39.52 soil, SVOCs soil, metals
NONCD0001697	EXXON CORPORATION	3340 RIVER ROAD	WILMINGTON	NEW HANOVER	39.43 groundwater, VOCs
NCD045924487	CAROLINA ALUMINUM/EASCO/ALFINITY	600 METCALF STREET	WINTON	HERTFORD	39.31 groundwater, VOCs
NCD079066833	LENOIR REFINING COMPANY	263 PENNTON AVE NW	LENOIR	CALDWELL	39.26 soil, SVOCs
NCD003216397	HIGHLAND INDUSTRIES/BURLINGTON IND.	215 DRUMMOND ST/SR 2089	KERNERSVILLE	FORSYTH	39.25 soil, VOCs groundwater, VOCs
NCD003154960	FLEMING LABORATORIES	2215 THRIFT ROAD	CHARLOTTE	MECKLENBURG	39.24 soil, metals groundwater, VOCs groundwater, SVOCs groundwater, metals
NCD981863277	PERRY BUILDERS - RALEIGH RD	2846 RALEIGH RD	HENDERSON	VANCE	39.05 surface water, metals

Site ID No.	Site Name	Address	City	County	Score	Medium, Contaminant
NONCD0001143	PRESTIGE LABELS	151 INDUSTRIAL DR	BURGAW	PENDER	38.97	groundwater, VOCs
NCD033978396	ATEC INDUSTRIES	PERKINS DRIVE	ROXBORO	PERSON	38.92	groundwater, metals groundwater, VOCs soil, metals soil, VOCs
NCD982115040	PERRY BUILDERS - MOBILE TRACT	NICHOLAS ST & SKENES AVE	HENDERSON	VANCE	38.91	surface water, metals
NCN000407686	CARALEIGH PHOSPHATE AND FERTILIZER	1601 LAKE WHEELER ROAD	RALEIGH	WAKE	38.87	soil, metals
NCD089914311	MILLER BREWING CO/CONT DIV	1900 BARNES ST	REIDSVILLE	ROCKINGHAM	38.85	soil, Pesticides/Herbicides groundwater, Pesticides/Herbicide
NCD075582197	AMORE/WORTH CHEMICAL	2418 EAST PETTIGREW ST	DURHAM	DURHAM	38.82	groundwater, VOCs
NONCD0000001	STANLY NEWS & PRESS	237 W NORTH STREET	ALBEMARLE	STANLY	soi	il, VOCs 38.78 soil,
NCD000827832	ELECTRICAL UTILITIES/CO BB&T	309 ANDERSON AVE	FARMVILLE	PITT		metals
NONCD0001122	CABARRUS ROUNDABOUT	CABARRUS AVE & OLD CHARLOTTE	CONCORD	CABARRUS		groundwater, VOCs groundwater, metals
NCD003520301	OVERCASH MACHINE SHOP, INC.	865 CONNOR STREET	STATESVILLE	IREDELL	38.69	known/suspected,
NCD105797922	TECHNIBILT/DIV OF WHITTAKER	EAST PEACE ST	NEWTON	CATAWBA	38.61	soil, SVOCs groundwater, VOCs soil, metals
NONCD0001018	HWY 49 BATTERY DUMP	NC HIGHWAY 49	CHARLOTTE	MECKLENBURG	38.47	soil, metals groundwater, metals
NONCD0000015	CENTRAL TRANSPORT COMPANY	215 SAMPSON ST	WILMINGTON	NEW HANOVER	38.45	surface water, metals
NONCD0000044	CHEMICAL AND SOLVENTS, INC.	2804 PATTERSON STREET	GREENSBORO	GUILFORD	38.45	soil, VOCs
NCD986190239	CHEROKEE OIL	925 SOUTH SUMMIT AVE	CHARLOTTE	MECKLENBURG	38.45	soil, metals
NCD986232379	GRESHAMS LAKE INDUSTRIAL PARK	3220 NORTHSIDE DRIVE	RALEIGH	WAKE	38.42	soil, VOCs groundwater, VOCs groundwater, SVOCs

Site ID No.	Site Name	Address	City	County	Score	Medium, Co	ntaminant
NCD052553641	WEYERHAEUSER CO/LEWISTON	HWY 308 W	LEWISTON	BERTIE	38.38	soil,	metals
NONCD0001121	R & R PLATING	OLD WILMINGTON RD	WHITEVILLE	COLUMBUS	38.37	soil,	metals
NONCD0001869	HOOVER ROAD CONTAMINATION	211 SOUTH HOOVER ROAD	DURHAM	DURHAM	38.26	groundwater, soil, VOCs soil, SVOCs	
NONCD0002816	RADCLIFFE MARINE (PRIVATEER BOATS)	HWY 264 BYPASS N	BELHAVEN	BEAUFORT	38.20	groundwater	, VOCs
NCD001871854	FRUEHAUF TRAILER CORPORATION	310 DALTON	CHARLOTTE	MECKLENBURG	38.12	groundwater	, VOCs
NONCD0000055	GLISSON ENTERPRISES	HWY 903	GREENVILLE	PITT	38.12	known/suspe	cted,
NONCD0003175	GUARDSMAN CHEMICALS INC	2147 BREVARD RD	HIGH POINT	GUILFORD	38.08	groundwater soil, VOCs	, VOCs
NONCD0001076	SOUTHSIDE INVESTMENTS LLC	2222 SOUTH BLVD	CHARLOTTE	MECKLENBURG	38.05	soil, metals soil, SVOCs groundwater, groundwater	, VOCs
NONCD0000003	VAN WATERS & ROGERS	ATANDO INDUSTRIAL PARK	CHARLOTTE	MECKLENBURG	38.05	soil, VOCs groundwater	, VOCs
NONCD0000030	COLLINS AND AIKMAN	327 EAST ELM ST.	GRAHAM	ALAMANCE	38.04	groundwater	, VOCs
NONCD0000066	WAKE AUTO PARTS (FORMER)	3520 TRYON RD	RALEIGH	WAKE	38.03	soil, metals	
NCD980503148	SOUTHCHEM LANDFILL	750 EAST MARKHAM AVE	DURHAM	DURHAM	37.98	surface water soil, Pesticid	es/Herbicides r, VOCs sediment,
NCD980559983	PPG IND., INC./WKS 52	WASHBURN SWITCH ROAD	SHELBY	CLEVELAND	37.89	known/suspe	cted,
NONCD0002301	PIEDMONT CIRCUITS	TELECOMM DR. NEWFOUND	CREEDMOOR	GRANVILLE	37.84	groundwater	, VOCs
NCD003148889	CHAMPION INTERNATIONAL_CANTON MILL	STREET	CANTON	HAYWOOD	37.79	groundwater	, SVOCs
NCD042423087	APOLLO CHEMICAL CORPORATION	1105 SOUTHERLAND STREET	GRAHAM	ALAMANCE	37.72	soil, VOCs	

VOC - volatile organic compound SVOC - semi-volatile organic compound

Site ID No.	Site Name	Address	City	County	Score	Medium, Contaminant groundwater, VOCs
NCD053010724	ICI - AMERICAS, INC.	2130 N TRYON	CHARLOTTE	MECKLENBURG	37.67	groundwater, VOCs surface water, VOCs
NCN000409780	INDUSTRIAL METAL ALLOY	20 E ACADIA AVE	WINSTON-SALEM	FORSYTH	37.67	soil, metals sediment, metals
NONCD0000074	TEXTILE CHEMICAL FACILITY	GRAHAM STREET	CHARLOTTE	MECKLENBURG	37.60	groundwater, VOCs
NONCD0001192	EAKES CLEANERS (FORMER)	827 W MORGAN ST	DURHAM	DURHAM	37.59	groundwater, VOCs soil, VOCs groundwater, SVOCs
NONCD0002855	PATTERSON PROPERTY	900 JEFFERSON ST	ROANOKE RAPIDS	HALIFAX	37.59	soil, metals groundwater, SVOCs groundwater, metals groundwater, VOCs soil, SVOCs
NONCD0002973	TONYS AUTOMOTIVE	2396 N GARNETT ST	HENDERSON	VANCE	37.57	soil, VOCs groundwater, VOCs
NCN000407564	WATHA FIRING RANGE	3311 SHILOH RD	WATHA	PENDER	37.54	groundwater, metals
NONCD0000024	GAITHER TRANSOU PROPERTY	1202 GUILFORD COLLEGE RD	GREENSBORO	GUILFORD	37.52	2 soil, metals soil, SVOCs
NCD986171338	PEELE CO. PESTICIDE DISPOSAL	NC 42 EAST	CLAYTON	JOHNSTON	37.13	soil, metals
NCD101750305	INDUSTRIAL PLASTICS, INC.	CLOVER & MCONNELL ROAD	GREENSBORO	GUILFORD	36.97	soil, Pesticides/Herbicides
NCD986166759	WILSON SEPTIC PITS	SR 1131	HICKORY	CATAWBA		metals
NCN000409783	WHITIN ROBERTS PLANT #2	202 MAPLE AVE	SANFORD	LEE		o soil, SVOCs
NCD067428821	SIEMENS-ALLIS, INC/SWITCHGEAR DIV	5000 WOMACK ROAD	SANFORD	LEE		groundwater, metals
NCD981022288	C&T REFINERY	4800 SOUTH BOULEVARD	CHARLOTTE	MECKLENBURG	36.80	ssikiiWQGsSVOCs groundwater, VOCs

Site ID No. NCD081332900	Site Name INX (FORMER) FACILITY	Address 3200 & 3210 CULLMAN AVE	City CHARLOTTE	County MECKLENBURG		Medium, Con soil, VOCs soil,	metals
NCD982095093	JAYS CLEANERS	1803 N MAIN ST	KANNAPOLIS	ROWAN	36.75	soil,	VOCs
NCD003196847	NATIONAL SPINNING COMPANY	WEST 3RD STREET	WASHINGTON	BEAUFORT	36.61	groundwater, groundwater,	
NONCD0001207	APAC-WASHINGTON ASPHALT PLANT	DIRT RD	WASHINGTON	BEAUFORT	36.59	groundwater,	VOCs
NCD044447639	CROWN CENTRAL PETROLEUM CORP.	7720 MOUNT HOLLY ROAD	CHARLOTTE	MECKLENBURG	36.59	groundwater, groundwater, soil, metals soil, VOCs	
NCD024577421	NORTH CAROLINA SALVAGE CO.	HWY 117 SOUTH	GOLDSBORO	WAYNE	36.38	soil, metals	
NCD986188001	CHAMPION INTERNATIONAL LANDFILL NO 1	SR 1571 & 1573	CANTON	HAYWOOD	36.35	soil, VOCs	
NCD980712038	SED, INC. SWING COURT	SWING COURT	GREENSBORO	GUILFORD	36.30	known/suspec	ted,
NONCD0000065	CMI INDUSTRIES	304 EAST MAIN STREET	ELKIN	SURRY	36.25	groundwater, soil, VOCs groundwater, soil, SVOCs	
NONCD0001009	SINGER PLANT #2	VIRGINIA STREET	LENOIR	CALDWELL	36.09	groundwater,	VOCs
NCD986188019	CHAMPION LANDFILL NO 2	SR 1539	CANTON	HAYWOOD	36.04	soil, VOCs	
NCD041466806	PHILLIPS PLATING	US 17 HWY NORTH	BRIDGETON	CRAVEN	36.04	soil, metals groundwater, sediment, met	
NCD981015886	CAROLINA PRODUCTION FINISHING	105 FAIRVIEW RD	ASHEVILLE	BUNCOMBE	35.86	groundwater, groundwater,	
NONCD0001814	HAMILTON BEACH/PROCTOR SILEX	OFF SR 1509, NEAR WASHINGTON A	WASHINGTON	BEAUFORT	35.84	groundwater, soil, SVOCs soil, VOCs soil, metals groundwater, groundwater,	pesticides/herbicides

Site ID No.	Site Name	Address	City	County	Score	Medium, Contaminant groundwater, inorganics
NCD981021702	CAMP, LEONARD PROPERTY	SR 2226	EARL	CLEVELAND	35.79	sediment, VOCs 35.47
NONCD0001130	SOUTH MAIN ST SEWER LINE EXT	4660 FOLLANSBEE RD	WINSTON-SALEM	FORSYTH	soil, n	netals
NONCD0002561	SUNOCO BULK TERMINAL	RIVER ROAD	WILMINGTON	NEW HANOVER	35.41	groundwater, VOCs soil, VOCs
NCD070619911	TELEDYNE ALLVAC MONROE PLANT	2020 ASHCRAFT AVE	MONROE	UNION	35.37	soil, metals
NONCD0001598	DEHAVEN	413 AIRPORT BLVD.	MORRISVILLE	WAKE	35.29	groundwater, VOCs
NONCD0002728	WILLIAMS, E. W. FACILITY	8200 AND 8250 FAYETTEVILLE RD	RALEIGH	WAKE	35.29	soil, SVOCs groundwater, SVOCs soil, VOCs groundwater, VOCs
NCD067437400	GULF OIL CORPORATION	5955 ROCK CREEK DAIRY RD 802	MCLEANSVILLE	GUILFORD	35.22	surface water, metals
NCD003216413	RALEIGH ROAD FURNITURE CORP/STANLEY	WEST CENTER ROAD	LEXINGTON	DAVIDSON	35.22	known/suspected,
NONCD0000088	TRANS TECHNOLOGY	5535 WILKINSON BLVD	CHARLOTTE	MECKLENBURG	35.19	soil, VOCs groundwater, SVOCs groundwater, VOCs
NCD044515211	HAYES-ALBION CORP/BRIGGS-SHAFFNER	3760 KIMWELL DR	WINSTON-SALEM	FORSYTH	35.17	soil, metals
NONCD0002836	RABO CLEANERS	701 HOOKER RD	GREENVILLE	PITT	35.17	known/suspected,
NCD044514602	RJR ARCHER, INC.	CUNNINGHAM AVE	WINSTON-SALEM	FORSYTH	35.04	known/suspected,
NCD108702606	HARTSOE BATTERY	2513 LINA AVE	KANNAPOLIS	ROWAN	35.01	soil, metals
NCD003183480	UNION CAMP CORPORATION	524 BROGDEN RD	SMITHFIELD	JOHNSTON	35.01	known/suspected,
NCD041466525	ROCKY MOUNT FIBER DUMP	ATLANTIC AVE EXTENSION HWY	ROCKY MOUNT	EDGECOMBE	34.94	known/suspected,
NCD024459471	GUYTON BATTERY SERVICE	401 S	CHADBOURN	COLUMBUS	34.92	soil, metals
NCN000407205	TRI-COUNTY AIRPORT	NC 561	AULANDER	HERTFORD	34.92	soil, Pesticides/Herbicides
NCD061795696	UNITEX CHEMICALS	520 BROOME RD	GREENSBORO	GUILFORD	34.91	groundwater, VOCs

Site ID No.	Site Name	Address	City	County	Score	Medium, Contaminant
NCD981023732	NEUVILLE SOCK PROPERTY	US 64/70 I-40 ACCESS ROAD 1020	HILDEBRAN	BURKE	34.80	soil, metals
NCR000135418	ZNR, INC	CORPORATION PKWY	RALEIGH	WAKE	34.69	soil, metals
NONCD0001038	BRYANT FARM DRUM DUMP	W OF NC 86 400 FT S OF VA LINE	GATEWOOD	CASWELL	34.61	known/suspected,
NCD000616219	GA-PACIFIC CORP	HWY 177 S	HAMLET	RICHMOND	34.61	known/suspected,
NONCD0001048	LEXINGTON FURNITURE IND. PLNT NO 2	3979 OLD LINWOOD ROAD	LEXINGTON	DAVIDSON	34.53	groundwater, VOCs soil, VOCs groundwater, SVOCs
NONCD0000075	FOAMEX/REEVES BROTHERS	18801 OLD STATESVILLE RD 6190	CORNELIUS	MECKLENBURG	34.50	soil, VOCs
NONCD0002156	NCDOT ASPHALT MATERIAL TEST LAB NO 52	NEW BERN HWY	MAYSVILLE	ONSLOW	34.50	soil, VOCs groundwater, VOCs soil, SVOCs groundwater, SVOCs
NCD980557672	PITT COUNTY UTILITY LANDFILL	PORT TERMINAL RD	GREENVILLE	PITT	34.38	known/suspected,
NC0001206473	GLEN RAVEN MILLS	TUCKER STREET C	BURLINGTON	ALAMANCE	34.27	groundwater, VOCs
NCD083673681	SINGER CO/KEARFOTT DIV	HIGHWAY 70	BLACK MOUNTAIN	BUNCOMBE	34.24	soil, VOCs
NCD990867855	FAWN PLASTICS CO., INC.	401 JEFFREYS ROAD	ROCKY MOUNT	NASH	34.23	known/suspected,
NCD040042426	AEROQUIP	8171 PLANER MILL RD COUNTY	MIDDLESEX	NASH	34.22	groundwater, VOCs
NCD093132207	VOICE OF AMERICA RELAY STATION	ROAD 1212	GREENVILLE	PITT	34.21	known/suspected,
NCD098765506	SINGER CO/FURNITURE DIV BRYSON	BRYSON WALK	BRYSON CITY	SWAIN	34.16	groundwater, SVOCs groundwater, metals
NONCD0001109	FRIENDLY CLEANERS	605 S. PENDER ST	WILSON	WILSON	34.14	soil, VOCs
NCD083673616	REEVES BROTHERS	RAILROAD AVE	RUTHERFORDTON	RUTHERFORD	34.10	soil, VOCs
NCD000006361	SUPERIOR ELECTRO FINISHES	115 EAST CORUM ST	KERNERSVILLE	FORSYTH		groundwater, VOCs
NONCD0002413	ROCKY POINT TRADING POST TCE DISCOV	8160 US HWY 117S, ROCKY POINT	BURGAW	PENDER	34.04	soil, metals
		-			33.99	groundwater, VOCs

VOC - volatile organic compound SVOC

Site ID No.	Site Name	Address	City	County	Score	Medium, Contaminant
NONCD0001151	MATTHEWS BLDG SUPPLY/ESTUL TOOL	215 AMES ST	MATTHEWS	MECKLENBURG	33.98	soil, VOCs groundwater, VOCs
NCD986209575	CARDINAL CHEMICAL WAREHOUSE FIRE	NC 211 & NC 72	LUMBERTON	ROBESON	33.96	soil, Pesticides/Herbicides
NONCD0001114	CONOVER METAL PRODUCTS	315 S MCLIN CREEK RD	CONOVER	CATAWBA	33.96	soil, metals
NONCD0001991	LEESONA - ALAMANCE CO PLANT - NONUST	2727 TUCKER ST. EXT	BURLINGTON	ALAMANCE	33.78	groundwater, VOCs 33.72
NONCD0000078	CAROLINA METAL AND ALLOYS	1016 E. SPRINGFIELD AVENUE	HIGH POINT	GUILFORD	soil, r	netals
NCD990715658	SOUTHERN MANUFACTURING, INC.	1000 SEABOARD ST	CHARLOTTE	MECKLENBURG	33.72	soil, inorganics
NCD046148318	TEXACO INC/PAW CREEK	410 SADLER RD	CHARLOTTE	MECKLENBURG	33.72	known/suspected,
NONCD0001150	CHARLOTTE BATTERY	2926 YOUNGBLOOD ST	CHARLOTTE	MECKLENBURG	33.67	known/suspected,
NCD003196193	PIFER INDUSTRIES, INC.	2210 E PETTIGREW ST	DURHAM	DURHAM	33.67	known/suspected,
NONCD0003081	HYDRO EXTRUSION USA_BLDGS 2 AND 3	1512 AND 1516 INDUSTRY DR	BURLINGTON	ALAMANCE	33.61	soil, metals soil, SVOCs sediment, VOCs
NCD003162500	CONSOLIDATED ENGRAVERS CORP.	311 E 12TH ST	CHARLOTTE	MECKLENBURG	33.51	groundwater, VOCs surface water, metals soil, metals sediment, VOCs surface water, VOCs groundwater, metals soil, VOCs sediment, metals
NCD065295495	TEXFI IMPRESSIONS	401 PATETOWN RD	GOLDSBORO	WAYNE	33.41	groundwater, VOCs
NONCD0000054	MOORES COMPANY	US 1 BUSINESS & SR 1001 1717	HENDERSON	VANCE		soil, VOCs
NCD055550560	GULF ADHESIVES & RESINS/PERKINS	WARD STREET	HIGH POINT	GUILFORD	33.35	soil, VOCs
NCD000281832	SANFORD PLATING COMPANY	SR 1466	SANFORD	LEE	33.33	groundwater, VOCs
					33.32	soil, Metals

Site ID No. NONCD0000097	Site Name MORRIS, NORMAN	Address HIGHWAY 87 NORTH	City ELON COLLEGE	County ALAMANCE		Medium, Contaminant soil, metals
NONCD0001119	EDWARDS PROPERTY FOUNDRY SAND	10209 ROZZELLE'S FERRY RD	CHARLOTTE	MECKLENBURG		soil, metals
NCD054417308	COASTAL CHEMICAL CORP.	NC 42	CLAYTON	JOHNSTON	33.11	soil, Pesticides/Herbicides
NONCD0000096	MASON DRUM STORAGE	42 FIBERVILLE STREET HWY	CANTON	HAYWOOD	32.99	known/suspected,
NCD981928385	JOHN DEERE TRACTOR	601 AND SR 1413	MOCKSVILLE	DAVIE	32.95	known/suspected,
NONCD0001164	COOPERAGE TRACT	NC 99 & US 264	BELHAVEN	BEAUFORT	32.94	groundwater, VOCs groundwater, inorganics
NONCD0001123	RALEIGH TTA-SE PARCEL	S WEST ST & MORGAN ST	RALEIGH	WAKE	32.94	groundwater, VOCs
NCD072018252	GENERAL ELECTRIC COMED STEAM TURBIN	OLD RALEIGH RD	DURHAM	DURHAM	32.88	groundwater, VOCs
NCD093783876	VANIER GRAPHICS CORPORATION	655 MEADOW RD	EDEN	ROCKINGHAM	32.86	soil, VOCs groundwater, VOCs
NCD980729479	CAROLAWN COMPANY	1426 W MOUNTAIN ST	KERNERSVILLE	FORSYTH	32.81	soil, VOCs
NONCD0001723	FLINT HILLS RESOURCES-CMT SITE	3330 RIVER ROAD	WILMINGTON	NEW HANOVER	32.62	surface water, VOCs groundwater, VOCs
NCD002388965	LACKAWANNA LEATHER CO., INC.	HWY 70A WEST	CONOVER	CATAWBA	32.48	groundwater, metals
NCD981472624	US 70 DRUM DUMP	US 70	MORGANTON	BURKE	32.41	soil, VOCs soil, SVOCs
NONCD0001036	JOYCETON WATER WORKS WELLS 2 & 9	N OF SWANSON RD	LENOIR	CALDWELL	32.38	groundwater, VOCs
NCD980502892	CREEK BRIDGE/BORDEN CHEMICAL	US HWY 24-87 (GROVE ST)	FAYETTEVILLE	CUMBERLAND	32.35	known/suspected,
NCD095470332	THONIT A SIMMONS COMPANY	11900 STEELE CREEK ROAD	CHARLOTTE	MECKLENBURG	32.33	soil, SVOCs soil, metals
NONCD0002558	319 S WEST ST DEVELOPMENT	319 WEST ST	RALEIGH	WAKE	32.27	soil, VOCs soil, SVOCs
NCD080885551	DAUGHERTY CHEMICAL COMPANY	307 WALKER STREET	DURHAM	DURHAM	32.27	soil, metals
NCD980848766	GIBBS ELECTROPLATING	5210/5216 HOVIS ROAD	CHARLOTTE	MECKLENBURG	32.27	soil, metals

Site ID No.	Site Name	Address	City	County	Score	Medium, Contaminant
NCD980847123	HURT RESIDENCE	HWY 64	MORGANTON	BURKE	32.27	soil, VOCs
NONCD0002570	SWEETWATER MHP & BOBBY TAYLOR OIL COMPA	NSWEETWATER DRIVE	FAYETTEVILLE	CUMBERLAND	32.27	groundwater, VOCs soil, VOCs groundwater, SVOCs groundwater, metals
NCD003183167	LONG MANUFACTURING	111 FAIRVIEW STREET	TARBORO	EDGECOMBE	32.13	groundwater, VOCs soil, SVOCs
NCD982098774	CAL-TONE PAINTS	5115 NEW BERN AVE	RALEIGH	WAKE	31.94	soil, metals groundwater, metals
NCD991278680	CHEMCRAFT/SADOLIN PAINT PRODUCTS	3950 NEW WALKERTOWN RD	WINSTON-SALEM	FORSYTH	31.92	groundwater, SVOCs groundwater, metals soil, metals soil, VOCs groundwater, VOCs
NCD003221868	CENTURY FURNITURE COMPANY	420 12TH ST NW	HICKORY	CATAWBA	31.90	soil, metals
NONCD0000084	THERMO PRODUCTS, INC.	800 JONES STREET	DENTON	DAVIDSON	31.77	soil, VOCs soil, metals
NCD980799019	CHEROKEE OIL	1201 BERRYHILL ROAD	CHARLOTTE	MECKLENBURG	31.76	soil, VOCs surface water, metals soil, metals
NCD053010732	PARKS-CRAMER COMPANY	2000 S BLVD	CHARLOTTE	MECKLENBURG	31.73	groundwater, metals groundwater, VOCs
NONCD0000059	DAYCO COCHRAN LANDFILL	RT 1 HYATT CREEK ROAD	WAYNESVILLE	HAYWOOD	31.71	groundwater, VOCs
NCSFN0407143	AMERICAN ELEMENTS	500 WALLACE ST	FARMVILLE	PITT	31.68	soil, metals
NCD986180883	CCFC PESTICIDE DISPOSAL	607 HILLSBOROUGH STREET	OXFORD	GRANVILLE	31.67	known/suspected,
NCD981476708	CTI OF NC, INC	1002 S FRONT ST	WILMINGTON	NEW HANOVER	31.63	soil, VOCs groundwater, VOCs
NCD980557847	KAISER ACME FARMARKET	SR 1870	RIEGELWOOD	COLUMBUS	31.60	soil, Pesticides/Herbicides groundwater, SVOCs

Site ID No.	Site Name	Address City		County	Score	Medium, Contaminant groundwater, VOCs
NONCD0001177	ALCOA-PINE RD RAVINE DISPOSAL	PINE RD		STANLY	31.53	soil, inorganics soil, cyanide soil, VOCs soil, SVOCs soil, metals
NCD980845119	BUCKHORN PESTICIDES	NC 581 & NC 42	WILSON	WILSON	31.36	soil, VOCs soil, Pesticides/Herbicides
NCD000828566	TARTAN MARINE PROPERTY	NC HIGHWAY 77 & SR 2032	HAMLET	RICHMOND	31.33	soil, metals
NCD981863814	LANCASTER PLATING	802 EDWARDS ROAD	LILLINGTON	HARNETT	31.32	soil, metals
NONCD0001015	MARY CIRCLE BATTERY	ZION CHURCH & MARY CRL	CONCORD	CABARRUS	31.18	soil, metals
NCD045451473	ACE CHEMICAL CORPORATION	9801 S TRYON ST	CHARLOTTE	MECKLENBURG	31.05	soil, VOCs groundwater, VOCs groundwater, SVOCs
NCD049845266	STANLEY CASE GOODS (FORMER)	HWY 211	WEST END	MOORE	31.01	groundwater, VOCs
NONCD0000019	SIR WALTER GUN CLUB	US 64	RALEIGH	WAKE	30.96	soil, metals
NONCD0002788	ALLOWAY RESIDENCE	405 PARADISE LANE	SHALLOTTE	BRUNSWICK	30.88	groundwater, VOCs
NONCD0000070	BENFIELD SANITATION SERVICE	1809 W FRONT ST	STATESVILLE	IREDELL	30.87	known/suspected,
NCD980843460	GRANT CREEK WWTP	CRUSE ROAD	SALISBURY	ROWAN	30.66	soil, VOCs
NCD003195963	WESTINGHOUSE ELEC METER & LIGHT	USIN	RALEIGH	WAKE	30.57	soil, metals soil, VOCs groundwater, VOCs
NONCD0001060	DIXIE MACHINE & TOOL CO	2204 PATTERSON ST	GREENSBORO	GUILFORD	30.46	soil, VOCs
NCD024740433	EC MANUFACTURING	413 N. POLK STREET	PINEVILLE	MECKLENBURG	30.45	soil, metals 30.43
NONCD0001033	AMERICAN CONTRACT COATINGS	HWY 55	APEX	WAKE	know	n/suspected,
NONCD0001067	CC DICKSON	1524 SOUTH BOULEVARD	CHARLOTTE	MECKLENBURG	30.43	soil, SVOCs groundwater, SVOCs

Site ID No.	Site Name	Address	City	County	Score	Medium, Contaminant groundwater, VOCs soil, VOCs
NCD003938586	CORNING GLASS WORKS	310 NORTH COLLEGE ROAD	WILMINGTON	NEW HANOVER	30.37	known/suspected,
NC0000998336	CP PROPERTIES	2350 BROWN ROAD	SANFORD	LEE	30.23	soil, metals sediment, metals soil, SVOCs
NONCD0001595	DEANS PICKLES, FMR CATES	354 N. FAISON AVE.	FAISON	DUPLIN	30.23	groundwater, inorganics
NCD000616516	SCOVILL INC/SECURITY PRODUCTS	HWY 74 E	MONROE	UNION	30.21	soil, SVOCs groundwater, metals soil, VOCs soil, metals groundwater, VOCs
NCD003186004	INTERNATIONAL PAPER/RICHMOND GRAVURE	2215 S. WILMINGTON STREET	RALEIGH	WAKE	30.10	soil, VOCs groundwater, VOCs
NONCD0001175	MIDTOWN SQUARE VALET DRY CLEANERS	401 S INDEPENDENCE BLVD	CHARLOTTE	MECKLENBURG	30.06	soil, VOCs groundwater, VOCs groundwater, metals
NCD024762668	BUSH BROTHERS PLATING INC/GREER	107 NE MARKET ST	REIDSVILLE	ROCKINGHAM	30.05	known/suspected,
NONCD0002999	PARRIS & N MAIN ST SOLVENTS	2300 BLOCK N MAIN STREET	HIGH POINT	GUILFORD	30.05	groundwater, VOCs
NCD980557722	HARRISBURG BATTERY	2609 HIGHWAY 49	HARRISBURG	CABARRUS	30.00	soil, metals
NCD067392175	TRAMCO, INC.	SR 1611	CONNELLY SPRINGS	BURKE	29.87	soil, SVOCs 29.82
NCD991277724	MITCHELL SYSTEMS, INC.	ALTAPASS RD	SPRUCE PINE	MITCHELL		soil, metals
NCD057248759	PATCH RUBBER POND	GRACE BOULEVARD	ROANOKE RAPIDS	HALIFAX	2	9.82 soil, VOCs groundwater, VOCs
NONCD0002781	ADAMS PAINTING SERVICE	722 WELLINGTON AVE	WILMINGTON	NEW HANOVER	29.71	known/
NCD003213568	LIBERTY FURNITURE CORP/CHROMCRAFT	330 N GREENSBORO ST 3225	LIBERTY	RANDOLPH	suspec	ted, 29.60 soil,
NONCD0002797	KOCH NORTH PARAXYLENE	RIVER RD	WILMINGTON	NEW HANOVER	39/OX	csoil, VOCs groundwater, VOCs

Site ID No.	Site Name	Address	City	County	Score	Medium, Contaminant
NCD986170678	WOOD ROAD DRUM BURIAL	CIRCLE WOOD RD/SR 2641	GASTONIA	GASTON	29.44	known/suspected,
NCD049845548	REICHHOLD CHEMICAL, INC.	SR 1916	MONCURE	СНАТНАМ	29.33	soil, VOCs 29.31
NONCD0002863	BABY DIAPER SERVICE	1819 SPRING GARDEN ST	GREENSBORO	GUILFORD	soil, \	VOCs groundwater, VOCs groundwater, bases
NONCD0002280	PCS NITROGEN, FMRLY ARCADIAN	2830 HWY 421 NORTH	WILMINGTON	NEW HANOVER	29.09	groundwater, inorganics
NCD003218161	CORNELL-DUBILIER ELECTRONICS	2652 DALYRUMPLE STREET	SANFORD	LEE	29.02	groundwater, VOCs soil, VOCs
NONCD0001106	MICROTRON ABRASIVES, INC	10424 RODNEY ST	PINEVILLE	MECKLENBURG	28.94	groundwater, VOCs soil, SVOCs groundwater, SVOCs
NCD991278714	CAROCHEM, INC.	540 GULF ST	DURHAM	DURHAM	28.72	soil, VOCs
NONCD0001050	LEXINGTON FURNITURE IND. PLNT NO 12	3301 COTTON GROVE LANE	LEXINGTON	DAVIDSON	28.59	soil, VOCs
NCD980843528	TOWN CREEK REGIONAL WWTP	HEILIGTOWN ROAD	SALISBURY	ROWAN	28.50	known/suspected,
NCD048184451	BURLINGTON HOME CHAIR	HIGHWAY 268	RONDA	WILKES	28.49	known/suspected,
NCD000828616	USS AGRI-CHEMICALS FARM SERVICE	HWY 701	WHITEVILLE	COLUMBUS	28.45	known/suspected,
NONCD0001805	EXXON PIPELINE	RIVER RD	LELAND	BRUNSWICK	28.37	groundwater, VOCs 28.34
NCD991277922	GASTON COUNTY DYEING MACHINE CO.	200 S MAIN ST	STANLEY	GASTON	grour	ndwater, VOCs
NCD003149291	GASTON COUNTY DYEING MACHINE CO.	HWY 27 EAST	MOUNT HOLLY	GASTON	28.34	groundwater, inorganics
NCD003186178	COASTAL CHEMICAL CORP.	EVANS ST EXT	GREENVILLE	PITT	28.33	soil, Pesticides/Herbicides
NONCD0001985	LEBANON CHEMICAL CORPORATION	1665 HIGHWAY 64 EAST US	PLYMOUTH	WASHINGTON		groundwater, inorganics
NCD991278581	BURLINGTON FURNITURE/LUMBER PL	64 EAST	LEXINGTON	DAVIDSON		known/suspected,
NCD980483275	HELENA CHEMICAL COMPANY	DENNIS STREET EXTENSION	ENFIELD	HALIFAX		soil. Pestikides/Herbicides
					20.04	avai, a contente sale relation of the

Site ID No.	Site Name	Address	City	County	Score	Medium, Contaminant soil, SVOCs
NCD003151651	WILLARD SMELTING CO.	101 NEWBERN ST	CHARLOTTE	MECKLENBURG	27.86	soil, metals
NCD991278839	NORTH STATE CHEMICALS	6211 HUNT RD	PLEASANT GARDEN	GUILFORD	27.60	soil, VOCs soil, metals groundwater, VOCs
NONCD0001030	BLR	2911 LEE AVENUE	SANFORD	LEE	27.50	groundwater, VOCs soil, VOCs
NONCD0000013	CAROLINA HARDWOODS	158 FACTORY STREET	WILLIAMSTON	MARTIN	27.49	surface water, metals
NONCD0001166	CENTRAL GRAIN-MORGANS CORNER	1312 HASSELL RD	ELIZABETH CITY	PASQUOTANK	27.28	groundwater, metals groundwater, inorganics groundwater, SVOCs soil, metals soil, inorganics
NCD024770125	BURLINGTON FURNITURE	ATOAH STREET	ROBBINSVILLE	GRAHAM	27.10	soil, SVOCs
NONCD0000091	DUKE POWER/WALNUT COVE	POWER HOUSE ROAD	WALNUT COVE	STOKES	26.95	known/suspected,
NCD024468597	CHARLOTTE STEEL DRUM	2900 WEST TRADE STREET 214	CHARLOTTE	MECKLENBURG	26.67	known/suspected,
NCD991278300	UNITED DRUM T/A RELIANCE UNIV.	BERKLEY ST	HIGH POINT	GUILFORD	26.55	groundwater, VOCs groundwater, metals
NCD003213881	BENDIX CORPORATION	I-85 INNES ST EXIT HIGHWAY	SALISBURY	ROWAN	26.36	soil, metals
NCD986166288	WOODYS TIRE FIRE	321	GASTONIA	GASTON	26.35	known/suspected,
NCD990868168	INMONT CORP/BASF CORPORATION	1701 W WESTINGHOUSE BLVD	CHARLOTTE	MECKLENBURG	26.22	groundwater, VOCs soil, VOCs
NONCD0002529	BASSETT FURNITURE-WEIMAN PLANT	1603 LEONARD ST	RAMSEUR	RANDOLPH	26.05	known/suspected,
NCD003218492	CAROLINA RUBBER HOSE COMPANY	1801 SOUTH RAILROAD	SALISBURY	ROWAN	26.04	soil, SVOCs soil, VOCs soil, metals
NONCD0002988	PEMBROKE FARM HOME & GARDEN	302 W 3RD ST	PEMBROKE	ROBESON	26.02	groundwater, inorganics

Site ID No. NCD003464765	Site Name VAUGHAN-BASSETT FURNITURE CO.	Address			City ELKIN	County SURRY		Medium, Contaminant soil, SVOCs
NONCD0001039	OVERCASH GRAVEL & GRADING CO. INC.	ROUTE 268 EA			CONCORD	CABARRUS	25.71	known/suspected,
NCD980602791	SALVAGE OIL OF AMERICA	1227 MCLEOD	STREET		ROCKINGHAN	RICHMOND	25.68	soil, VOCs soil, SVOCs
NCD000822130	HARRELSON RUBBER COMPANY	HWY	220	SOUTH	ASHEBORO	RANDOLPH	25.45	known/suspected,
NCD003200656	FEATHER PROCESSORS, INC	HWY	117	NORTH	ROSE HILL	DUPLIN	25.30	soil, metals
NCD003148798	DAYCO CORP	BALSAM RD			WAYNESVILLE	HAYWOOD	25.26	groundwater, VOCs soil, VOCs groundwater, SVOCs soil, SVOCs
NCSFN0406894	STALLINGS SALVAGE	SECREST AVE	3		MONROE	UNION	24.89	known/suspected,
NCD067191262	FIRESTONE TIRE AND RUBBER COMPANY	HWY 301			WILSON	WILSON	24.45	soil, VOCs
NCD077821296	SOUTHERN RESIN/US INDUSTRIES INC	1510 DENTON ROAD			THOMASVILLE	DAVIDSON	23.62	groundwater, SVOCs
NCD077838589	THOMASVILLE FOREST PRODUCTS	CLARKSBURY	CHRUCH ROA	AD	THOMASVILLE	DAVIDSON	23.10	soil, metals
NCD980838551	MCDOWELL FIREMAN ASSOCIATION SITE	SR 1214 GREE	NLEE ROAD		MARION	MCDOWELL	23.09	known/suspected,
NCD096158696	BURLINGTON INDUSTRIES, INC.	6008 HIGH PO	INT RD		GREENSBORO	GUILFORD	22.43	groundwater, VOCs groundwater, SVOCs soil, bases groundwater, metals soil, VOCs
NCD071579528	FORBUSH METAL	SPEER BRIDG	E ROAD		YADKINVILLE	YADKIN	21.90	soil, cyanide soil, metals soil, VOCs
NCS000000478	CROWDERS MOUNTAIN STATE PARK	CROWDERS MOUNTAIN STATE PARK			GASTONIA	GASTON	21.57	known/suspected,
NCD003236841	WARLICK PAINT COMPANY	945 MONROE	ST		STATESVILLE	IREDELL	21.47	known/suspected,
NCD986232213	SUMMIT RESOURCE MANAGEMENT	3501 GRIBBLE	ROAD		STALLINGS	UNION	21.45	soil, SVOCs surface water, VOCs soil, VOCs

VOC - volatile organic compound SVOC - semi-volatile organic compound

Site ID No.	Site Name	Address	City	County	Score Medium, Contaminant soil, inorganics
NCD054284518	STANDARD PACKAGING CORPORATION	HWY 73 W	MT GILEAD	MONTGOMERY	21.07 known/suspected,
NCD003214574	SPRUANCE SOUTHERN, INC.	115 E ELLER DR		DAVIDSON	20.81 known/
NCD046149019	HISTRAND CHEMICAL, INC.	HWY 9	LENOIR	CALDWELL	suspected, 20.72
NCD980559637	BEAUNIT CORP./DYING & FINISHING	LINEBERGER STREET	LOWELL	GASTON	known/suspected, 19.99
NONCD0001005	TRANSEASTERN CORP.	509 S LODGE ST	WILSON	WILSON	known/suspected, 19.56
NCD048462881	ARMOLOY CO OF NC/HI-TECH	1603 SALISBURY ROAD	STATESVILLE	IREDELL	known/suspected, 19.37
NCD981921083	SWIFT ADHESIVES	9724 INDUSTRIAL DRIVE SR	PINEVILLE	MECKLENBURG	kRob9n/knopen/edspected,
NONCD0000014	BOISE CASCADE	1916	MONCURE	СНАТНАМ	18.86 known/suspected,
NCD057037178	PFIZER INC/COTY DIVISION	COX MILL RD & HWY 42 E	SANFORD	LEE	18.48 groundwater, VOCs soil, VOCs
NCD067178707	FAWN PLASTICS CO., INC.	10235 US 264A	MIDDLESEX	NASH	17.34 groundwater, VOCs soil, VOCs
NONCD0000034	ASHEVILLE INDUSTRIES	20 GLEN BRIDGE RD/SR3495	ARDEN	BUNCOMBE	16.30 soil, VOCs soil, metals
NONCD0002498	SOUTHERN GRAPHICS SYSTEMS	2406 N. 23RD STREET	WILMINGTON	NEW HANOVER	15.92 groundwater, metals
NONCD0000053	CAROLINA MARBLE CO.	INDIAN MOUND ROAD 2800	ALBEMARLE	STANLY	15.28 known/suspected,
NONCD0000099	PARTONS MOTOR COMPANY	SOUTH YORK ROAD HWY	GASTONIA	GASTON	15.22 known/suspected,
NONCD0000082	CAPE FEAR CHEMICALS/HL BRICE	701 S	ELIZABETHTOWN	BLADEN	11.48 soil, Pesticides/Herbicides
NONCD0003193	FARM CHEMICALS RAEFORD	2274 ST. PAULS HWY	RAEFORD	HOKE	soil, pesticides/herbicides

D. Inactive Hazardous Sites Inventory - Site Status

Note: Upon discovery, sites are added to the Evaluations Pending or Pollutant Only Site-Open categories of the Inactive Hazardous Sites Inventory. As resources are available, the sites are ranked and transferred to the Sites Priority List (Appendix A). The Sites Priority List has information on contaminants and contaminated media and a score used to determine the order of full-scale remedial actions at sites without responsible parties, providing funds are available for such. If a party volunteers to clean up a site and enters into an agreement with the Division, the site is then transferred to the Voluntary Action category. Once cleanup is complete, the site is transferred to one of the "No Further Action" (NFA) categories. Other information on sites activities this reporting year can be found in sections II -V of this report. A list of the pre-1983 landfills by county can be found in Appendix C.

Site ID No.	Site Name	Street Address	City	Category
ALAMANCE				
NCD085443182	AMETEK INC/LAMB ELEC DIVISION	704 MYRTLE DR	GRAHAM	NFA
NONCD0001259	AMI, LIMITED	2609 TUCKER ST.	BURLINGTON	Eval. Pending
NONCD0002885	ANNEDEEN HOSIERY BLDG	717 NORTH PARK AVE	BURLINGTON	Eval. Pending
NONCD0001275	AO SMITH ELECTRIC MOTOR	MCPHERSON DR.	MEBANE	Voluntary (AA)
NCD042423087	APOLLO CHEMICAL CORPORATION	1105 SOUTHERLAND STREET	GRAHAM	SPL
NONCD0002837	B & C GROCERY	942 E HARDEN ST	GRAHAM	Eval. Pending
NONCD0003056	BRADLEY ST SOLVENTS	704 BRADLEY ST	BURLINGTON	Eval. Pending
NONCD0000002	BURLINGTON COAL GAS PLANT	1205 N CHURCH ST	BURLINGTON	Voluntary (AA)
NCD060289469	BURLINGTON INDUSTRIES, INC.	664 GILMER STREET	BURLINGTON	NFA
NONCD0001441	CAROLINA BIOLOGICAL YORK RD RESIDEN		BURLINGTON	Eval. Pending
NONCD0000030	COLLINS AND AIKMAN	327 EAST ELM ST.	GRAHAM	SPL
NONCD0001044	COMMERCIAL-LEVIN	2600 PARK ROAD EXT.	BURLINGTON	NFA
NCD003467099	CONE MILLS CORP/GRANITE FINISHING	OLD HWY 70	HAW RIVER	NFA
NONCD0001313	CORTINA FABRICS	3165 VIEWMONT DR	SWEPSONVILLE	Eval. Pending
NONCD0002904	ENGINEERED CONTROLS INTERNATIONAL	100 REGO DR	ELON	Voluntary (AA)
NONCD0001757	GB LABELS, INC.	1070 S. RIVERVIEW DRIVE	BURLINGTON	Voluntary (AA)
NONCD0001770	GIBSONVILLE, CITY OF	E JOYNER ST	GIBSONVILLE	Eval. Pending
NC0001206473	GLEN RAVEN MILLS	TUCKER STREET C	BURLINGTON ALTAMAHAW	SPL
NONCD0001777	GLEN RAVEN MILLS - CONSUMER PROD DIV -			Eval. Pending
NONCD0001778 NONCD0003174	GLEN RAVEN MILLS (FORMER) GRAHAM WWTP DISPOSAL AREA	142 GLEN RAVEN ROAD 1204 E GILBREATH ST	GLEN RAVEN GRAHAM	SPL Fuel Panding
NONCD0003174 NONCD0001236	HARDIN CLEANERS	220 W HARDIN ST	GRAHAM	Eval. Pending Eval. Pending
NONCD0001236 NONCD0001295	HOLT STREET DUMP	HOLT ST	MEBANE	SPL
NCD982140014	HYDRO EXTRUSION USA BLDG NO.1	1507 INDUSTRY DRIVE	BURLINGTON	Eval. Pending
NONCD0003081	HYDRO EXTRUSION USA BLDGS 2 AND 3	1512 AND 1516 INDUSTRY DR	BURLINGTON	SPL
NONCD0001949	KAYSER-ROTH - GRAHAM-C	219 W. HARDEN ST.	GRAHAM	Eval. Pending
NONCD0001190	KING STREET SOLVENT CONTAMINATION	860 KING ST	BURLINGTON	Eval. Pending
NCD986194579	LAWRENCE INDUSTRIES	449 TROLLINGWOOD RD	HAW RIVER	Eval. Pending
NONCD0001991	LEESONA - ALAMANCE CO PLANT - NONUST	2727 TUCKER ST. EXT	BURLINGTON	SPL
NONCD0002041	MASSEY RESIDENCE, GLEN	540 TROLLINGWOOD ROAD	HAW RIVER	Eval. Pending
NONCD0002053	MCDONALD RESIDENCE, ELIZABETH	3560 MT. HERMAN ROCK CREEK RD	GRAHAM	Eval. Pending
NONCD0001968	MEREDITH-WEBB PRINTING COMPANY	334 N MAIN STREET	BURLINGTON	Eval. Pending
NONCD0000097	MORRIS, NORMAN	HIGHWAY 87 NORTH	ELON COLLEGE	SPL
NONCD0003118	MR TIRE	421 S FISHER ST	BURLINGTON	Eval. Pending
NONCD0003057	N GRAHAM HOPEDALE RD CONTAMINATION	N GRAHAM HOPEDALE RD	BURLINGTON	Eval. Pending
NONCD0002137	NCDOT - SITE #23 KIRKPATRICK ASPHALT	1521 HUFFMAN MILL RD	BURLINGTON	Eval. Pending
NONCD0002140	NCDOT - SITE #26 MARTIN MARIETTA BURLIN	G 1671 HUFFMAN MILL RD	BURLINGTON	Eval. Pending
NONCD0002259	PANTRY 161 - SOLVENTS	1031 HWY 87 NORTH	ELON	NFA
NCD986167104	RED CAP DOG FOOD	CHURCH AND GRAVES STREETS	BURLINGTON	NFA
NONCD0002382	REDMAN FACILITY (FRMR)	200 REDMAN CROSSING ROAD	MEBANE	NFA
NONCD0001655	RENTAL TOWEL AND UNIFORM	610 WOODY DR	GRAHAM	Eval. Pending
NONCD0002428	RUDD RESIDENCE, GEORGE	1263 N. NC 87	ELON COLLEGE	Eval. Pending
NONCD0002466	SHIELDS MOBILE HOME PARK	1341HWY 87 NORTH	ELON COLLEGE	Eval. Pending
NONCD0002571 NONCD0001103	SYKES RESIDENCE, RONNIE WALTER KIDDE PORTABLE EQUIPMENT	1456 GANT ROAD 1394 S THIRD ST	GRAHAM MEBANE	Eval. Pending
NONCD0001103 NONCD0002698	WASHINGTON STREET INCIDENTS	918, 920, 926 WASHINGTON STREE	GRAHAM	Voluntary (AA) Eval. Pending
NONCD0002698	WESTPOINT HOME, INC ALAMANCE	2516 INDUSTRY DRIVE	BURLINGTON	NFA
NCD003220969	WHITE FURNITURE CO.	201 E CENTER ST	MEBANE	NFA
NCD144212701	WOODY DRIVE VOCS	609 WOODY DRIVE	GRAHAM	Eval. Pending
NONCD0002759	WORKMAN PROPERTY	1361-1375 NORTH CHURCH STREET	BURLINGTON	Eval. Pending
NONCD0002767	WRIGHTENBERRY MILLS	405 SOUTH MAIN STREET	GRAHAM	NFA
ALEXANDER				
NCD003223799	CLAYTON-MARCUS CO., INC.	HWY 127 N	BETHLEHEM	NFA

Eval. Pending – Evaluations Pending SPL – Sites Priority List Voluntary (AA) – Voluntary Action NFA – No Further Action NFA w/ Restr. – No Furth

NFA w/ Restr. - No Further Action with property-use restrictions

Non-Haz Site - Non-hazardous substance site

NCD981932932	PCB CONTAMINATION WELLS	ROUTE 12 BOX 479	TAYLORSVILLE	NFA
ALLEGHANY				
NCD982119638	LAUREL SPRINGS	HWY 18	LAUREL SPRINGS	NFA
NONCD0000086	SPARTA INDUSTIRES	US HWY 21	SPARTA	NFA
NCD003466505	SPARTA INDUSTRIES - NEW PLANT	1731 US HWY 21 SOUTH	SPARTA	NFA
ANSON				
NONCD0001046	B&H RECYCLERS	7256 US 74 W	POLKTON	SPL
NCD980579601	CHEMICAL SECURITY SYSTEMS	SR 1812	ANSONVILLE	NFA
NONCD0001187	COFFING HOISTS	2020 COUNTRY CLUB RD	WADESBORO	NFA w/ Restr.
NONCD0001544	COOKSON FIBERS	HIGHWAY 52 NORTH	ANSONVILLE	Voluntary (AA)
NONCD0001142	FLYNT/WANSONA	ONE WANSONA PLACE	WADESBORO	Eval. Pending
NONCD0001779	GLENN MANUFACTURING/DECORATIVE HOME	ACCEHWY 52 & RATLIFF GIN ROAD	MORVEN	Voluntary (AA)
NCD986171924	GOAT PASTURE ROAD	SR 1114	WADESBORO	NFA
NCD986171932	HIGHTOWER ROAD	SR 1101	WADESBORO	NFA
ASHE				
NONCD0001077	CATAWISSA LUMBER CO	301 LOCUST ST	WEST JEFFERSON	
NONCD0001795	GREENE PROPERTY, RICHARD	1872 MULATTO MOUNTAIN ROAD	WEST JEFFERSON	Eval. Pending
NONCD0002150	NCDOT - SITE #73	1608 HIGHWAY 221 NORTH	JEFFERSON	Eval. Pending
NONCD0002302	PIEDMONT CONCRETE DBA DIXIE CONCRETE-B	126 BEAVER CREEK ROAD	WEST JEFFERSON	NFA
NCD003167780	SPRAGUE ELECTRIC COMPANY	HWY 194	LANSING	SPL
NONCD0001052	THOMASVILLE FURNITURE	151 SMETHPORT DRIVE	WEST JEFFERSON	SPL
NONCD0002648	UNITED CHEMI-CON - NONUST	185 MCNEIL RD.	LANSING	Eval. Pending
AVERY				
NONCD0001102	BLUE RIDGE AUTO SALES	7786 LINVILLE FALLS HWY	ALTAMONT	Eval. Pending
NONCD0002192	NCDOT/FRANKLIN RESIDENCE	OFF 181, RT 2	NEWLAND	Non-Haz Site
NONCD0002802	NEWLAND PESTICIDES SITE	1339 NEWLAND HWY	NEWLAND	Voluntary (AA)
BEAUFORT				, , ,
NONCD0001207	APAC-WASHINGTON ASPHALT PLANT	DIRT RD	WASHINGTON	SPL
NONCD0001164	COOPERAGE TRACT	NC 99 & US 264	BELHAVEN	SPL
NONCD0001814	HAMILTON BEACH/PROCTOR SILEX	OFF SR 1509, NEAR WASHINGTON A	WASHINGTON	SPL
NONCD0001285	MASON LUMBER CO (FRMR)	1835 W 5TH ST	WASHINGTON	NFA
NCD003196847	NATIONAL SPINNING COMPANY	WEST 3 RD STREET	WASHINGTON	SPL
NONCD0001055	PERKINS AUTO BODY REPAIR SHOP	5 TH STREET	WASHINGTON	NFA
NONCD0002816	RADCLIFFE MARINE (PRIVATEER BOATS)	HWY 264 BYPASS N	BELHAVEN	SPL
NONCD0001168	RIVER CITY CONSTRUCTION CO	3534 CHERRY RUN RD	WASHINGTON	SPL
NCD072012354	SINGER CO/FURNITURE DIV WASHINGTON	STATE ROAD 1175	CHOCOWINITY	SPL
NONCD0002510	SOUTHSIDE HOME & GARDEN	NC HWY 33 E	CHOCOWINITY	Eval. Pending
NCD091567065	STANADYNE, INC/DIESEL SYSTEMS	CLARKS NECK RD	WASHINGTON	Eval. Pending
NCD041519364	TEXASGULF CHEMICALS COMPANY	HWY 306 NORTH	AURORA	SPL
NCD986197275	WASHINGTON COAL GAS PLANT	WEST 3RD STREET	WASHINGTON	Voluntary (AA)
BERTIE				
NONCD0001904	BAZEMORE GROCERY	730 MT OLIVE RD	REPUBLICAN	Eval. Pending
NONCD0002176	NCDOT ASPHALT TESTING LAB SITE # 50	SE OF NC11 & NC308	LEWISTON	Eval. Pending
NONCD0002326	POWELL AND STOKES, INC	P.O BOX 389	WINDSOR	Eval. Pending
NCD042091215	RJR TECH COMPANY	841 AVOCA FARM RD	MERRY HILL	SPL
NONCD0002087	ROXOBEL TEXACO	102 N MAIN ST	ROXOBEL	Eval. Pending
NCD052553641	WEYERHAEUSER CO/LEWISTON	HWY 308 W	LEWISTON	SPL
BLADEN				
NONCD0000082	CAPE FEAR CHEMICALS/HL BRICE	HWY 701 S	ELIZABETHTOWN	SPL
NONCD0001801	COLLEGE STREET SOLVENT RELEASE	COLLEGE ST AND GREEN ST	CLARKTON	Eval. Pending
NONCD0001539	CONGENTRIX-ELIZABETHTOWN	3100 WEST BROAD STREET	ELIZABETHTOWN	Eval. Pending
NONCD0002776	CSX-ROSINDALE	7 MI. EAST OF CLARKTON	CLARKTON	NFA w/ Restr.
NCD981922362	GREIF, INC	409 E ELM ST	BLADENBORO	Voluntary (AA)
NONCD0002467	HWY 87 METHANOL SPILL	NEAR HWY 87 & DUPONT RR SPUR		NFA
BRUNSWICK				
		AGE DAD ADJOD I AND	SHALLOTTE	SPL
NONCD0002788	ALLOWAY RESIDENCE	405 PARADISE LANE	SHALLOTTE	
NONCD0001967	AMERICAN DISTILLATION, INC	1690 NE ROYSTER RD	LELAND	SPL
NONCD0001967 NCD986215671	AMERICAN DISTILLATION, INC ARCHER DANIELS MIDLAND PCB	1690 NE ROYSTER RD 1730 E MOORE ST		NFA
NONCD0001967 NCD986215671 NCD003184710	AMERICAN DISTILLATION, INC ARCHER DANIELS MIDLAND PCB CAROLINA CREOSOTING CORPORATION	1690 NE ROYSTER RD 1730 E MOORE ST EASTBROOK ROAD	LELAND SOUTHPORT LELAND	NFA SPL
NONCD0001967 NCD986215671 NCD003184710 NCD091570960	AMERICAN DISTILLATION, INC ARCHER DANIELS MIDLAND PCB CAROLINA CREOSOTING CORPORATION CAROLINA P&L CO. BRUNSWICK STEAM	1690 NE ROYSTER RD 1730 E MOORE ST EASTBROOK ROAD HWY 87	LELAND SOUTHPORT LELAND SOUTHPORT	NFA SPL NFA
NONCD0001967 NCD986215671 NCD003184710 NCD091570960 NC0000183103	AMERICAN DISTILLATION, INC ARCHER DANIELS MIDLAND PCB CAROLINA CREOSOTING CORPORATION CAROLINA P&L CO. BRUNSWICK STEAM CHEMICAL CARTAGE COMPANY	1690 NE ROYSTER RD 1730 E MOORE ST EASTBROOK ROAD HWY 87 141 OLD FAYETTEVILLE RD.	LELAND SOUTHPORT LELAND	NFA SPL NFA NFA
NONCD0001967 NCD986215671 NCD003184710 NCD091570960 NC0000183103 NONCD0001155	AMERICAN DISTILLATION, INC ARCHER DANIELS MIDLAND PCB CAROLINA CREOSOTING CORPORATION CAROLINA P&L CO. BRUNSWICK STEAM CHEMICAL CARTAGE COMPANY D&G PROPERTIES-SLAUGHTERHOUSE PARCEL	1690 NE ROYSTER RD 1730 E MOORE ST EASTBROOK ROAD HWY 87 141 OLD FAYETTEVILLE RD. ROYSTER RD	LELAND SOUTHPORT LELAND SOUTHPORT LELAND NAVASSA	NFA SPL NFA NFA SPL
NONCD0001967 NCD986215671 NCD003184710 NCD091570960 NC0000183103 NONCD0001155 NONCD0001100	AMERICAN DISTILLATION, INC ARCHER DANIELS MIDLAND PCB CAROLINA CREOSOTING CORPORATION CAROLINA P&L CO. BRUNSWICK STEAM CHEMICAL CARTAGE COMPANY D&G PROPERTIES-SLAUGHTERHOUSE PARCEL DUPONT DUMP	1690 NE ROYSTER RD 1730 E MOORE ST EASTBROOK ROAD HWY 87 141 OLD FAYETTEVILLE RD. ROYSTER RD NORTH OF SR 1430	LELAND SOUTHPORT LELAND SOUTHPORT LELAND NAVASSA NAVASSA	NFA SPL NFA NFA SPL Eval. Pending
NONCD0001967 NCD986215671 NCD003184710 NCD091570960 NC0000183103 NONCD0001155 NONCD0001100 NONCD0001100	AMERICAN DISTILLATION, INC ARCHER DANIELS MIDLAND PCB CAROLINA CREOSOTING CORPORATION CAROLINA P&L CO. BRUNSWICK STEAM CHEMICAL CARTAGE COMPANY D&G PROPERTIES-SLAUGHTERHOUSE PARCEL DUPONT DUMP EXXON PIPELINE	1690 NE ROYSTER RD 1730 E MOORE ST EASTBROOK ROAD HWY 87 141 OLD FAYETTEVILLE RD. ROYSTER RD	LELAND SOUTHPORT LELAND SOUTHPORT LELAND NAVASSA NAVASSA LELAND	NFA SPL NFA NFA SPL
NONCD0001967 NCD986215671 NCD003184710 NCD091570960 NC0000183103 NONCD0001155 NONCD0001100 NONCD0001805 NCD093137636	AMERICAN DISTILLATION, INC ARCHER DANIELS MIDLAND PCB CAROLINA CREOSOTING CORPORATION CAROLINA P&L CO. BRUNSWICK STEAM CHEMICAL CARTAGE COMPANY D&G PROPERTIES-SLAUGHTERHOUSE PARCEL DUPONT DUMP EXXON PIPELINE GENERAL WOOD PRESERVING CO., INC.	1690 NE ROYSTER RD 1730 E MOORE ST EASTBROOK ROAD HWY 87 141 OLD FAYETTEVILLE RD. ROYSTER RD NORTH OF SR 1430 RIVER RD HWY 74/76	LELAND SOUTHPORT LELAND SOUTHPORT LELAND NAVASSA NAVASSA LELAND LELAND	NFA SPL NFA NFA SPL Eval. Pending SPL SPL
NONCD0001967 NCD986215671 NCD003184710 NCD091570960 NC0000183103 NONCD0001155 NONCD0001100 NONCD0001100 NONCD0001805 NCD093137636 NONCD0001799	AMERICAN DISTILLATION, INC ARCHER DANIELS MIDLAND PCB CAROLINA CREOSOTING CORPORATION CAROLINA P&L CO. BRUNSWICK STEAM CHEMICAL CARTAGE COMPANY D&G PROPERTIES-SLAUGHTERHOUSE PARCEL DUPONT DUMP EXXON PIPELINE GENERAL WOOD PRESERVING CO., INC. GREGORY POOLE EQUIPMENT CO,	1690 NE ROYSTER RD 1730 E MOORE ST EASTBROOK ROAD HWY 87 141 OLD FAYETTEVILLE RD. ROYSTER RD NORTH OF SR 1430 RIVER RD HWY 74/76 151 BACKHOE RD.	LELAND SOUTHPORT LELAND SOUTHPORT LELAND NAVASSA NAVASSA LELAND LELAND LELAND LELAND	NFA SPL NFA NFA SPL Eval. Pending SPL SPL NFA
NONCD0001967 NCD986215671 NCD003184710 NCD091570960 NC0000183103 NONCD0001155 NONCD0001100 NONCD0001100 NONCD0001805 NCD093137636 NONCD0001799	AMERICAN DISTILLATION, INC ARCHER DANIELS MIDLAND PCB CAROLINA CREOSOTING CORPORATION CAROLINA P&L CO. BRUNSWICK STEAM CHEMICAL CARTAGE COMPANY D&G PROPERTIES-SLAUGHTERHOUSE PARCEL DUPONT DUMP EXXON PIPELINE GENERAL WOOD PRESERVING CO., INC.	1690 NE ROYSTER RD 1730 E MOORE ST EASTBROOK ROAD HWY 87 141 OLD FAYETTEVILLE RD. ROYSTER RD NORTH OF SR 1430 RIVER RD HWY 74/76	LELAND SOUTHPORT LELAND SOUTHPORT LELAND NAVASSA NAVASSA LELAND LELAND	NFA SPL NFA NFA SPL Eval. Pending SPL SPL

NONCD0002274	PATTIES BOOK SWAP	1478 PATTON AVE.	ASHEVILLE	NFA
NCD062548995	QUORUM KNITTING	REEMS CREEK RD	WEAVERVILLE	Voluntary (AA)
NONCD0002361	RADIOSHACK PROPERTY	111 OLD BEE TREE ROAD	SWANNANOA	Eval. Pending
NONCD0001108	RENTAL UNIFORM SERVICE	1829 HENDERSONVILLE RD	ASHEVILLE	Voluntary (AA)
NONCD0003008	RIVERSIDE DRIVE CONTAMINATION	RIVERSIDE DR	WOODFIN	Eval. Pending
NONCD0002878	ROBERTS ST HATCHERY	144 ROBERTS ST	ASHEVILLE	Eval. Pending
NONCD0002626	ROBERTS ST ORGANICS	109 ROBERTS ST	ASHEVILLE	Eval. Pending
NCD062552153	SAYLES-BILTMORE BLEACHERIES	SWANNANOA RD	ASHEVILLE	NFA
NCN000407206	SHULIMSON BROTHERS SCRAP YARD	MEADOW ROAD	ASHEVILLE	Voluntary (AA)
NONCD0002038	SILVERMAN PROPERTY	48 SWANNANOA RIVER RD	ASHEVILLE	Eval. Pending
NCD083673681	SINGER CO/KEARFOTT DIV	HIGHWAY 70	BLACK MOUNTAIN	N SPL
NONCD0001163	SMITH'S AEROSPACE	401 SWEETEN CREEK IND. PK.	ASHEVILLE	Eval. Pending
NONCD0002483	SMOKY MOUNTAIN MACHINE	80 MCINTOSH RD.	ASHEVILLE	Eval. Pending
NONCD0001221	SOUTH TUNNEL ROAD SOLVENTS	1 SOUTH TUNNEL RD	ASHEVILLE	Eval. Pending
NCD003951878	SQUARE D COMPANY	128 BINGHAM RD	ASHEVILLE	Eval. Pending
NONCD0002801	SWANNANOA DJJDP PROPERTY	WOODLAND DR	SWANNANOA	NFA w/ Restr.
NCD981474158	SWEETEN CREEK DRUM SITE	115 SWEETEN CREEK ROAD	ASHEVILLE	SPL
NONCD0003159	SWEETEN CREEK ROAD CONTAMINATION	1140 SWEETEN CREEK RD	ASHEVILLE	Eval. Pending
NCD002221703	SYBRON ARDEN PLANT	95 GLENN BRIDGE ROAD	ARDEN	NFA
NONCD0002599	TICAR CHEMICAL CO	PO BOX 4205	ASHEVILLE	Eval. Pending
NC4210020042	USA RESERVE XVIII AIRBORNE CORPS	224 LOUISIANA	ASHEVILLE	NFA
NONCD0002887	VOLVO CONSTRUCTION EQUIPMENT (FRMR)	2169 HENDERSONVILLE RD	ASHEVILLE	Eval. Pending
NONCD0002679	VULCAN MATERIALS	P.O. BOX 156	ENKA	Eval. Pending
BURKE				
NONCD0002922	ANTIOCH FOOD MART	2940 NC 18	MORGANTON	Eval. Pending
NONCD0000051	BURKE COUNTY SCHOOL PROPERTY	NC 126 & WATER MILL GLEN	MORGANTON	NFA
NONCD0001398	BURKE MILLS, INC.	119 STERLING ST.	VALDESE	Eval. Pending
NCN000410098	BURLINGTON	100 BURKE ST	RHODHISS	Eval. Pending
NONCD0001434 NCD091258517	CAPRI INDUSTRIES, INC. DANA CORPORATION	1401 BURKEMONT AVE.	MORGANTON MORGANTON	Eval. Pending NFA
NCD091238317 NCD000623140	DURACELL INTL. LITHIUM SYSTEMS	105 WAMSUTTA MILL ROAD LOVELADY LN	VALDESE	NFA
NONCD0001689	ETHAN ALLEN FACILITY (FORMER)	1185 DREXEL RD.	VALDESE	Eval. Pending
NONCD0001766	GEO HILDEBRAND ELEM. SCHOOL	GEORGE HILDEBRAND SCH. RD.	CONNELLY SPRIN	
NCN000410280	GREAT LAKES CARBON CORPORATION	307 JAMESTOWN ROAD	MORGANTON	SPL
NCD003163888	HENREDON FURNITURE	400 HENREDON RD	MORGANTON	SPL
NCD980847123	HURT RESIDENCE	HWY 64	MORGANTON	SPL
NCD049997786	INMONT CORP/BASE CORPORATION	HWY 70 W	MORGANTON	Eval. Pending
NCD986176477	LAKE JAMES UNDERWATER BOX	11W 1 70 W	GLEN ALPINE	NFA
NCD003167988	MARANTZ PIANO CO INC/ANEVKA, INC	HWY 64/70 E	MORGANTON	NFA
NONCD0001098	NATIONAL TEXTILES, LLP	REEP DRIVE	MORGANTON	SPL
NCD981023732	NEUVILLE SOCK PROPERTY	US 64/70 I-40 ACCESS ROAD	HILDEBRAN	SPL
NCD986215499	PARKER INDUSTRIES	4867 RHONEY ROAD	CONNELLY SPRIN	
NCD000609784	PT COMPONENTS INC	ONE CHAIN DR	MORGANTON	NFA
NCD055161186	ROMARCO, LTD.	ROMARCO RD	MORGANTON	NFA
NONCD0002572	T&T SUPERMARKET	261 WEST FLEMING DRIVE	MORGANTON	Eval. Pending
NCD067392175	TRAMCO, INC.	SR 1611	CONNELLY SPRING	GS SPL
NCD981472624	US 70 DRUM DUMP	US 70	MORGANTON	SPL
NONCD0002783	VALDESE MEDICAL OFFICE BLDG	720 MALCOLM BLVD	RUTHERFORD COI	LEGE NFA
NONCD0001246	VINCENTE WELL	17761 STONE PATH LANE	CONNELLY SPRIN	GS Eval. Pending
CABARRUS				
NONCD0001373	BRAKE XPERTS (FORMER)	1579 HIGHWAY 29N	CONCORD	Eval. Pending
NC0001096601	BRANCH BATTERY	658 SUNDERLAND ROAD	CONCORD	NFA
NCD000822304	BREY MCNAR WWTP	NC HWY 49 NR US HWY 601	CONCORD	NFA
NONCD0002929	BRUMLEY AVE NE & CHUCH ST N	BRUMLEY AVE NE & CHURCH ST N		Eval. Pending
NONCD0001122	CABARRUS ROUNDABOUT	CABARRUS AVE & OLD CHARLOTTE		SPL
NONCD0000083	CHEESMAN PROPERTY	3251 GREGORY ROAD	ROCKWELL	NFA
NONCD0003092		203 CHESTNUT AVE	KANNAPOLIS	Eval. Pending
NCD986185403	CLINE PCB CONTAMINATED WELL	2648 CENTER GROVE ROAD	KANNAPOLIS	NFA
NCD986197333	CONCORD COAL GAS PLANT CONCORD ROCKY RIVER REGIONAL		CONCORD	Voluntary (AA) NFA
NCD991277773		BREEZY LANE	CONCORD	
NCD003152659	CONCORD TELEPHONE/REICHHOLD CHEMICAL COOK PROPERTY			NFA NFA
NONCD0001026 NONCD0001581	DA MOORE CORPORATION 2	COLD SPRINGS ROAD 36 OAK DRIVE	CONCORD	NFA NFA
NONCD0001581		869 WEST C ST.	KANNAPOLIS	Eval. Pending
		1140 & 1150 IVEY CLINE RD	CONCORD	NFA
	FISHER EARNHARDT OIL CO.	8428 HWY 49 N	MT. PLEASANT	Eval. Pending
		2244 PITTS SCHOOL RD	CONCORD	Eval. Pending
			_	

310310704041114				
NONCD0001115	HAHN DAIRY FARM	LONG RUN FARM RD	MOUNT PLEASAN	T NFA
NCD980557722	HARRISBURG BATTERY	2609 HIGHWAY 49	HARRISBURG	SPL
NONCD0002966	HOMETOWN CONVENIENCE L610	8830 E FRANKLIN ST	MT PLEASANT	Eval. Pending
NONCD0001885	HWY 601 AND HWY 24/27, MIDLAND	HWY 601 AND HWY 24/27	MIDLAND	Eval. Pending
NONCD0001860	ISS & HWY73 CHLORINATED SOLVENTS	4662 DAVIDSON HWY	CONCORD	Eval. Pending
NONCD0001933	JOHNSON CONCRETE/PIEDMONT BLOCK	106 OLD DAVIDSON PLACE NW	CONCORD	Eval. Pending
NONCD0000802	LES MYERS PARK	LAWNDALE AVENUE EXT.	CONCORD	SPL
NCD981031511	LOVE BATTERY SITE	US HIGHWAY 29 & LIST AVE	CONCORD	NFA
NCD991278755	MARTINS BATTERY SALVAGE, INC.	5500 ASHLAND RD	KANNAPOLIS	SPL
NONCD0001015	MARY CIRCLE BATTERY	ZION CHURCH & MARY CRL	CONCORD	SPL
NONCD0002079	MINI-MART	1250 OLD CHARLOTTE RD.	CONCORD	Eval. Pending
NONCD0002167	NCDOT ASPHALT SITE #4 (M & M MINERALS)	N OF HWY 73, S OF I-85, W OF H	CONCORD	Eval. Pending
NONCD0002168	NCDOT ASPHALT SITE #40/BLYTHE IND.	7450 POPLAR TENT ROAD	CONCORD	Eval. Pending
NONCD0001039	OVERCASH GRAVEL & GRADING CO. INC.	1150 SHELTON ROAD	CONCORD	SPL
NCN000410937	PATTERSON AVE BATTERY DUMP	PATTERSON AVE & BONNIE ST-SE	CONCORD	Eval. Pending
NCN000407204	PHOENIX MINE	PHOENIX CIR.	CONCORD	NFA
NCD981031578	RAINBOW DRIVE BATTERY	SR 1646	KANNAPOLIS	SPL
NCD986232700	RILEY BATTERY SITE	DILEEN DRIVE	CONCORD	NFA
NONCD0002406	ROACH, INC (HALE TRAILER)	1335 IVEY CLINE ROAD	CONCORD	Eval. Pending
NCD093334969	S & S METALS RECYCLING COMPANY	SHORTCUT ROAD/SR 2455	GOLD HILL	SPL
NONCD0002460	SERVCO STATION (FORMER)	520 N CANNON BLVD	KANNAPOLIS	Eval. Pending
NCD980729651	SOUTHERN LATEX CORP.	379 CENTRAL DRIVE	CONCORD	NFA
NONCD0002533	STAR AMERICA INC - MT PLEASANT	8455 NC HWY 49N	MT. PLEASANT	Eval. Pending
NONCD0002823	STOGNER RESIDENCE	8500 FLOWE'S ST	CONCORD	Eval. Pending
NONCD0002982	TURKEY ROAD PCE	TURKEY RD	KANNAPOLIS	Eval. Pending
NONCD0002639	TUSCARORA YARNS, INC.	8760 E. FRANKLIN ST.	MT. PLEASANT	Eval. Pending
NCN000410583	VILLA MHP-BATTERYDUMP	IRENE AVE & VENICE ST	KANNAPOLIS	Eval. Pending
NONCD0001215	WAYNE'S AUTO SALVAGE	11801 MOORESVILLE RD	DAVIDSON	Eval. Pending
NONCD000012	WHITES GRAVEL PIT	1515 HWY 49 SOUTH	CONCORD	SPL
CALDWELL	WIIII ES GIGIVEE PII	13131141 43 300111	CONCOLD	or L
NONCD0001245	ALLEN-BECK NON-PETROLEUM	HWY 321 N.	GRANITE FALLS	Voluntary (AA)
NCN000410100	APPALACHIAN CHEMICAL COMPANY	S.R. 1159. WEBB-PRICE ROAD	GRANITE FALLS	Eval. Pending
NONCD0001597	AVERY DENNISON (FMR PAXAR CORP)	950 GERMAN ST	LENOIR	Eval. Pending
NCD003158979	BERNHART FURNITURE CO. PLANT #2	VIRGINIA ST	LENOIR	NFA
NCD991278466	BROYHILL FURNITURE MILLER HILL	NC 18 S	LENOIR	NFA
NCD045456134	BUSS AUTOMATION INCORPORATED	511 CREEKWAY DR. NW	LENOIR	Eval. Pending
NONCD0001416	CALDWELL FREIGHT LINES	2550 HICKORY BOULEVARD SOUTHV		Eval. Pending
NCD980799142	CALDWELL INDUSTRIAL SERVICES, INC	SPARTAN ROAD	HUDSON	NFA
NCD079047148	CHEMICAL COATINGS	HIGHWAY 301 BYPASS	HUDSON	NFA
NONCD0001189	CROSSROADS OIL	320 ELIZABETH ST	LENOIR	Eval. Pending
NONCD0001189	DAFCO ABANDONNED TOTES	2698 HICKORY BLVD	HUDSON	Eval. Pending
NCD986204758	GAMEWELL DRUM SITE	CRAIG MOUNTAIN ROAD	GAMEWELL	NFA
NONCD0001008	HAMMORY/KINCAID FURNITURE		COLUMN WELL	142.24
			CAMEWELL	MEA
		2961 ROCKY RD	GAMEWELL	NFA epr
NCD046149019 NCD080830757	HISTRAND CHEMICAL, INC.	HWY 9	LENOIR	SPL
NCD980839757	HISTRAND CHEMICAL, INC. INDIAN GRAVE GAP DRUM DISPOSAL	HWY 9 APPROX 2 MLS N OF SR 1513	LENOIR LENOIR	SPL SPL
NCD980839757 NONCD0001036	HISTRAND CHEMICAL, INC. INDIAN GRAVE GAP DRUM DISPOSAL JOYCETON WATER WORKS WELLS 2 & 9	HWY 9 APPROX 2 MLS N OF SR 1513 N OF SWANSON RD	LENOIR LENOIR LENOIR	SPL SPL SPL
NCD980839757 NONCD0001036 NCD079066833	HISTRAND CHEMICAL, INC. INDIAN GRAVE GAP DRUM DISPOSAL JOYCETON WATER WORKS WELLS 2 & 9 LENOIR REFINING COMPANY	HWY 9 APPROX 2 MLS N OF SR 1513 N OF SWANSON RD 263 PENNTON AVE NW	LENOIR LENOIR LENOIR LENOIR	SPL SPL SPL SPL
NCD980839757 NONCD0001036 NCD079066833 NCD986171262	HISTRAND CHEMICAL, INC. INDIAN GRAVE GAP DRUM DISPOSAL JOYCETON WATER WORKS WELLS 2 & 9 LENOIR REFINING COMPANY MARSHALL MONEY BUCKET WASHING	HWY 9 APPROX 2 MLS N OF SR 1513 N OF SWANSON RD 263 PENNTON AVE NW HWY 321 NORTH	LENOIR LENOIR LENOIR LENOIR LENOIR	SPL SPL SPL SPL NFA
NCD980839757 NONCD0001036 NCD079066833 NCD986171262 NONCD0002195	HISTRAND CHEMICAL, INC. INDIAN GRAVE GAP DRUM DISPOSAL JOYCETON WATER WORKS WELLS 2 & 9 LENOIR REFINING COMPANY MARSHALL MONEY BUCKET WASHING NEPTCO PLANT	HWY 9 APPROX 2 MLS N OF SR 1513 N OF SWANSON RD 263 PENNTON AVE NW HWY 321 NORTH TRC ENV CONSULTANTS	LENOIR LENOIR LENOIR LENOIR LENOIR LENIOR	SPL SPL SPL SPL NFA NFA
NCD980839757 NONCD0001036 NCD079066833 NCD986171262 NONCD0002195 NCD986190858	HISTRAND CHEMICAL, INC. INDIAN GRAVE GAP DRUM DISPOSAL JOYCETON WATER WORKS WELLS 2 & 9 LENOIR REFINING COMPANY MARSHALL MONEY BUCKET WASHING NEPTCO PLANT OAKHILL PCB	HWY 9 APPROX 2 MLS N OF SR 1513 N OF SWANSON RD 263 PENNTON AVE NW HWY 321 NORTH TRC ENV CONSULTANTS SR 1719	LENOIR LENOIR LENOIR LENOIR LENOIR LENIOR LENIOR	SPL SPL SPL SPL NFA NFA NFA
NCD980839757 NONCD0001036 NCD079066833 NCD986171262 NONCD0002195 NCD986190858 NCD053009510	HISTRAND CHEMICAL, INC. INDIAN GRAVE GAP DRUM DISPOSAL JOYCETON WATER WORKS WELLS 2 & 9 LENOIR REFINING COMPANY MARSHALL MONEY BUCKET WASHING NEPTCO PLANT OARHILL PCB RELIANCE UNIVERSAL OF KENTUCKY	HWY 9 APPROX 2 MLS N OF SR 1513 N OF SWANSON RD 263 PENNTON AVE NW HWY 321 NORTH TRC ENV CONSULTANTS SR 1719 1713 MAIN STREET NW	LENOIR	SPL SPL SPL SPL NFA NFA NFA NFA
NCD980839757 NONCD0001036 NCD079066833 NCD986171262 NONCD0002195 NCD986190858 NCD053009510 NCD062568035	HISTRAND CHEMICAL, INC. INDIAN GRAVE GAP DRUM DISPOSAL JOYCETON WATER WORKS WELLS 2 & 9 LENOIR REFINING COMPANY MARSHALL MONEY BUCKET WASHING NEPTCO PLANT OAKHILL PCB RELIANCE UNIVERSAL OF KENTUCKY SINGER CO/FURNITURE DIV 5 6 7	HWY 9 APPROX 2 MLS N OF SR 1513 N OF SWANSON RD 263 PENNTON AVE NW HWY 321 NORTH TRC ENV CONSULTANTS SR 1719 1713 MAIN STREET NW 2424 NORWOOD ST-HWY 321S	LENOIR	SPL SPL SPL SPL NFA NFA NFA NFA NFA
NCD980839757 NONCD0001036 NCD079066833 NCD986171262 NONCD0002195 NCD986190858 NCD053009510 NCD062568035 NCD000604330	HISTRAND CHEMICAL, INC. INDIAN GRAVE GAP DRUM DISPOSAL JOYCETON WATER WORKS WELLS 2 & 9 LENOIR REFINING COMPANY MARSHALL MONEY BUCKET WASHING NEPTCO PLANT OAKHILL PCB RELIANCE UNIVERSAL OF KENTUCKY SINGER CO/FURNITURE DIV 5 6 7 SINGER CO/FURNITURE DIV PLT 1	HWY 9 APPROX 2 MLS N OF SR 1513 N OF SWANSON RD 263 PENNTON AVE NW HWY 321 NORTH TRC ENV CONSULTANTS SR 1719 1713 MAIN STREET NW 2424 NORWOOD ST-HWY 321S 1409 WEST COLLEGE AVE, SW	LENOIR	SPL SPL SPL SPL NFA NFA NFA NFA NFA NFA
NCD980839757 NONCD0001036 NCD079066833 NCD986171262 NONCD0002195 NCD986190858 NCD053009510 NCD062568035 NCD000604330 NCD000604322	HISTRAND CHEMICAL, INC. INDIAN GRAVE GAP DRUM DISPOSAL JOYCETON WATER WORKS WELLS 2 & 9 LENOIR REFINING COMPANY MARSHALL MONEY BUCKET WASHING NEPTCO PLANT OAKHILL PCB RELIANCE UNIVERSAL OF KENTUCKY SINGER CO/FURNITURE DIV 5 6 7 SINGER CO/FURNITURE DIV PLT 1 SINGER CO/FURNITURE DIV PLTS 3	HWY 9 APPROX 2 MLS N OF SR 1513 N OF SWANSON RD 263 PENNTON AVE NW HWY 321 NORTH TRC ENV CONSULTANTS SR 1719 1713 MAIN STREET NW 2424 NORWOOD ST-HWY 321S 1409 WEST COLLEGE AVE, SW 904 VIRGINIA STREET	LENOIR	SPL SPL SPL SPL NFA NFA NFA NFA NFA NFA NFA NFA NFA
NCD980839757 NONCD0001036 NCD079066833 NCD986171262 NONCD0002195 NCD986190858 NCD053009510 NCD062568035 NCD000604330 NCD000604322 NONCD0001009	HISTRAND CHEMICAL, INC. INDIAN GRAVE GAP DRUM DISPOSAL JOYCETON WATER WORKS WELLS 2 & 9 LENOIR REFINING COMPANY MARSHALL MONEY BUCKET WASHING NEPTCO PLANT OAKHILL PCB RELIANCE UNIVERSAL OF KENTUCKY SINGER CO/FURNITURE DIV 5 6 7 SINGER CO/FURNITURE DIV PLT 1 SINGER CO/FURNITURE DIV PLT 3 SINGER PLANT #2	HWY 9 APPROX 2 MLS N OF SR 1513 N OF SWANSON RD 263 PENNTON AVE NW HWY 321 NORTH TRC ENV CONSULTANTS SR 1719 1713 MAIN STREET NW 2424 NORWOOD ST-HWY 321S 1409 WEST COLLEGE AVE, SW 904 VIRGINIA STREET VIRGINIA STREET	LENOIR	SPL SPL SPL SPL NFA NFA NFA NFA NFA NFA Eval Pending SPL
NCD980839757 NONCD0001036 NCD079066833 NCD986171262 NONCD0002195 NCD986190858 NCD053009510 NCD062568035 NCD000604330 NCD000604322 NONCD0001009 NCD054290770	HISTRAND CHEMICAL, INC. INDIAN GRAVE GAP DRUM DISPOSAL JOYCETON WATER WORKS WELLS 2 & 9 LENOIR REFINING COMPANY MARSHALL MONEY BUCKET WASHING NEPTCO PLANT OAKHILL PCB RELIANCE UNIVERSAL OF KENTUCKY SINGER CO/FURNITURE DIV 5 6 7 SINGER CO/FURNITURE DIV PLT 1 SINGER CO/FURNITURE DIV PLT 3 SINGER PLANT #2 THOMASVILLE FURNITURE INDS/LENOIR	HWY 9 APPROX 2 MLS N OF SR 1513 N OF SWANSON RD 263 PENNTON AVE NW HWY 321 NORTH TRC ENV CONSULTANTS SR 1719 1713 MAIN STREET NW 2424 NORWOOD ST-HWY 321S 1409 WEST COLLEGE AVE, SW 904 VIRGINIA STREET VIRGINIA STREET 315 ELIZABETH ST NW	LENOIR	SPL SPL SPL SPL NFA NFA NFA NFA NFA NFA Eval. Pending SPL NFA w/ Restr.
NCD980839757 NONCD0001036 NCD079066833 NCD986171262 NONCD0002195 NCD986190858 NCD053009510 NCD062568035 NCD000604330 NCD000604322 NONCD0001009 NCD054290770 NONCD0001031	HISTRAND CHEMICAL, INC. INDIAN GRAVE GAP DRUM DISPOSAL JOYCETON WATER WORKS WELLS 2 & 9 LENOIR REFINING COMPANY MARSHALL MONEY BUCKET WASHING NEPTCO PLANT OAKHILL PCB RELIANCE UNIVERSAL OF KENTUCKY SINGER CO/FURNITURE DIV 5 6 7 SINGER CO/FURNITURE DIV PLT 1 SINGER CO/FURNITURE DIV PLT 3 SINGER PLANT #2	HWY 9 APPROX 2 MLS N OF SR 1513 N OF SWANSON RD 263 PENNTON AVE NW HWY 321 NORTH TRC ENV CONSULTANTS SR 1719 1713 MAIN STREET NW 2424 NORWOOD ST-HWY 321S 1409 WEST COLLEGE AVE, SW 904 VIRGINIA STREET VIRGINIA STREET	LENOIR	SPL SPL SPL SPL NFA NFA NFA NFA NFA NFA Eval Pending SPL
NCD980839757 NONCD0001036 NCD079066833 NCD986171262 NONCD0002195 NCD986190858 NCD053009510 NCD062568035 NCD000604330 NCD000604322 NONCD0001009 NCD054290770 NONCD001031 CARTERET	HISTRAND CHEMICAL, INC. INDIAN GRAVE GAP DRUM DISPOSAL JOYCETON WATER WORKS WELLS 2 & 9 LENOIR REFINING COMPANY MARSHALL MONEY BUCKET WASHING NEPTCO PLANT OARHILL PCB RELIANCE UNIVERSAL OF KENTUCKY SINGER CO/FURNITURE DIV 5 6 7 SINGER CO/FURNITURE DIV PLT 1 SINGER CO/FURNITURE DIV PLT 3 SINGER CO/FURNITURE DIV PLTS 3 SINGER PLANT #2 THOMASVILLE FURNITURE INDS/LENOIR WIENBERGER PROPERTY	HWY 9 APPROX 2 MLS N OF SR 1513 N OF SWANSON RD 263 PENNTON AVE NW HWY 321 NORTH TRC ENV CONSULTANTS SR 1719 1713 MAIN STREET NW 2424 NORWOOD ST-HWY 321S 1409 WEST COLLEGE AVE, SW 904 VIRGINIA STREET VIRGINIA STREET 315 ELIZABETH ST NW SMOKEY GREEN ROAD	LENOIR	SPL SPL SPL SPL NFA
NCD980839757 NONCD0001036 NCD079066833 NCD986171262 NONCD0002195 NCD986190858 NCD053009510 NCD062568035 NCD000604330 NCD000604322 NONCD0001009 NCD054290770 NONCD0001031 CARTERET NC5690308262	HISTRAND CHEMICAL, INC. INDIAN GRAVE GAP DRUM DISPOSAL JOYCETON WATER WORKS WELLS 2 & 9 LENOIR REFINING COMPANY MARSHALL MONEY BUCKET WASHING NEPTCO PLANT OAKHILL PCB RELIANCE UNIVERSAL OF KENTUCKY SINGER CO/FURNITURE DIV 5 6 7 SINGER CO/FURNITURE DIV PLT 1 SINGER CO/FURNITURE DIV PLT 3 SINGER PLANT #2 THOMASVILLE FURNITURE INDS/LENOIR WIENBERGER PROPERTY ANT USCG FORT MACON STATION	HWY 9 APPROX 2 MLS N OF SR 1513 N OF SWANSON RD 263 PENNTON AVE NW HWY 321 NORTH TRC ENV CONSULTANTS SR 1719 1713 MAIN STREET NW 2424 NORWOOD ST-HWY 321S 1409 WEST COLLEGE AVE, SW 904 VIRGINIA STREET VIRGINIA STREET 315 ELIZABETH ST NW SMOKEY GREEN ROAD FORT MACON ROAD	LENOIR GAMEWELL	SPL SPL SPL SPL SPL NFA NFA NFA NFA NFA NFA NFA Eval Pending SPL NFA w/ Restr. NFA
NCD980839757 NONCD0001036 NCD079066833 NCD986171262 NONCD0002195 NCD986190858 NCD053009510 NCD062568035 NCD000604330 NCD000604322 NONCD0001009 NCD054290770 NONCD0001031 CARTERET NC5690308262 NONCD0001298	HISTRAND CHEMICAL, INC. INDIAN GRAVE GAP DRUM DISPOSAL JOYCETON WATER WORKS WELLS 2 & 9 LENOIR REFINING COMPANY MARSHALL MONEY BUCKET WASHING NEPTCO PLANT OAKHILL PCB RELIANCE UNIVERSAL OF KENTUCKY SINGER CO/FURNITURE DIV 5 6 7 SINGER CO/FURNITURE DIV PLT 1 SINGER CO/FURNITURE DIV PLT 3 SINGER CO/FURNITURE DIV PLTS 3 SINGER PLANT #2 THOMASVILLE FURNITURE INDS/LENOIR WIENBERGER PROPERTY ANT USCG FORT MACON STATION ATLANTIC AUTO SALVAGE	HWY 9 APPROX 2 MLS N OF SR 1513 N OF SWANSON RD 263 PENNTON AVE NW HWY 321 NORTH TRC ENV CONSULTANTS SR 1719 1713 MAIN STREET NW 2424 NORWOOD ST-HWY 321S 1409 WEST COLLEGE AVE, SW 904 VIRGINIA STREET VIRGINIA STREET VIRGINIA STREET 315 ELIZABETH ST NW SMOKEY GREEN ROAD FORT MACON ROAD 5871 HWY 70 EAST	LENOIR	SPL SPL SPL SPL SPL NFA NFA NFA NFA NFA NFA NFA Eval Pending SPL NFA w/ Restr. NFA INFA INFA INFA INFA INFA INFA Eval Pending
NCD980839757 NONCD0001036 NCD079066833 NCD986171262 NONCD0002195 NCD986190858 NCD053009510 NCD062568035 NCD000604330 NCD000604322 NONCD0001009 NCD054290770 NONCD0001031 CARTERET NC5690308262 NONCD0001298 NONCD0001466	HISTRAND CHEMICAL, INC. INDIAN GRAVE GAP DRUM DISPOSAL JOYCETON WATER WORKS WELLS 2 & 9 LENOIR REFINING COMPANY MARSHALL MONEY BUCKET WASHING NEPTCO PLANT OAKHILL PCB RELIANCE UNIVERSAL OF KENTUCKY SINGER CO/FURNITURE DIV 5 6 7 SINGER CO/FURNITURE DIV PLT 1 SINGER CO/FURNITURE DIV PLT 1 SINGER CO/FURNITURE DIV PLTS 3 SINGER PLANT #2 THOMASVILLE FURNITURE INDS/LENOIR WIENBERGER PROPERTY ANT USCG FORT MACON STATION ATLANTIC AUTO SALVAGE BEACHVIEW EXXON	HWY 9 APPROX 2 MLS N OF SR 1513 N OF SWANSON RD 263 PENNTON AVE NW HWY 321 NORTH TRC ENV CONSULTANTS SR 1719 1713 MAIN STREET NW 2424 NORWOOD ST-HWY 321S 1409 WEST COLLEGE AVE, SW 904 VIRGINIA STREET VIRGINIA STREET VIRGINIA STREET 315 ELIZABETH ST NW SMOKEY GREEN ROAD FORT MACON ROAD 5871 HWY 70 EAST 2410 ARENDELL ST	LENOIR MOREHEAD CITY	SPL SPL SPL SPL SPL NFA
NCD980839757 NONCD0001036 NCD079066833 NCD986171262 NONCD0002195 NCD986190858 NCD053009510 NCD062568035 NCD000604330 NCD000604322 NONCD0001009 NCD054290770 NONCD0001031 CARTERET NC5690308262 NONCD0001298 NONCD0001466 NONCD0003149	HISTRAND CHEMICAL, INC. INDIAN GRAVE GAP DRUM DISPOSAL JOYCETON WATER WORKS WELLS 2 & 9 LENOIR REFINING COMPANY MARSHALL MONEY BUCKET WASHING NEPTCO PLANT OAKHILL PCB RELIANCE UNIVERSAL OF KENTUCKY SINGER CO/FURNITURE DIV 5 6 7 SINGER CO/FURNITURE DIV PLT 1 SINGER CO/FURNITURE DIV PLT 3 SINGER PLANT #2 THOMASVILLE FURNITURE INDS/LENOIR WIENBERGER PROPERTY ANT USCG FORT MACON STATION ATLANTIC AUTO SALVAGE BEACHVIEW EXXON GALLANT MARITIME	HWY 9 APPROX 2 MLS N OF SR 1513 N OF SWANSON RD 263 PENNTON AVE NW HWY 321 NORTH TRC ENV CONSULTANTS SR 1719 1713 MAIN STREET NW 2424 NORWOOD ST-HWY 321S 1409 WEST COLLEGE AVE, SW 904 VIRGINIA STREET VIRGINIA STREET VIRGINIA STREET 315 ELIZABETH ST NW SMOKEY GREEN ROAD FORT MACON ROAD 5871 HWY 70 EAST 2410 ARENDELL ST 293 W BEAUFORT RD EXT	LENOIR GAMEWELL ATLANTIC BEACH NEWPORT MOREHEAD CITY BEAUFORT	SPL SPL SPL SPL SPL SPL NFA NFA NFA NFA NFA NFA NFA NFA NFA Eval. Pending SPL NFA w/ Restr. NFA INFA Eval. Pending Eval. Pending Eval. Pending Eval. Pending
NCD980839757 NONCD0001036 NCD079066833 NCD986171262 NONCD0002195 NCD986190858 NCD053009510 NCD062568035 NCD000604330 NCD000604322 NONCD0001009 NCD054290770 NONCD0001031 CARTERET NC5690308262 NONCD0001298 NONCD0001466 NONCD0003149 NCD980557862	HISTRAND CHEMICAL, INC. INDIAN GRAVE GAP DRUM DISPOSAL JOYCETON WATER WORKS WELLS 2 & 9 LENOIR REFINING COMPANY MARSHALL MONEY BUCKET WASHING NEPTCO PLANT OAKHILL PCB RELIANCE UNIVERSAL OF KENTUCKY SINGER CO/FURNITURE DIV 5 6 7 SINGER CO/FURNITURE DIV PLT 1 SINGER CO/FURNITURE DIV PLT 3 SINGER PLANT #2 THOMASVILLE FURNITURE INDS/LENOIR WIENBERGER PROPERTY ANT USCG FORT MACON STATION ATLANTIC AUTO SALVAGE BEACHVIEW EXXON GALLANT MARITIME GUTHRIE, ERNEST PROPERTY	HWY 9 APPROX 2 MLS N OF SR 1513 N OF SWANSON RD 263 PENNTON AVE NW HWY 321 NORTH TRC ENV CONSULTANTS SR 1719 1713 MAIN STREET NW 2424 NORWOOD ST-HWY 321S 1409 WEST COLLEGE AVE, SW 904 VIRGINIA STREET VIRGINIA STREET VIRGINIA STREET 313 ELIZABETH ST NW SMOKEY GREEN ROAD FORT MACON ROAD 5871 HWY 70 EAST 2410 ARENDELL ST 293 W BEAUFORT RD EXT 260 UTOPIA DRIVE	LENOIR MOREHEAD CITY BEAUFORT NEWPORT	SPL SPL SPL SPL SPL SPL SPL NFA NFA NFA NFA NFA NFA NFA Eval. Pending SPL NFA w/ Restr. NFA NFA Eval. Pending Eval. Pending Eval. Pending Eval. Pending
NCD980839757 NONCD0001036 NCD079066833 NCD986171262 NONCD0002195 NCD986190858 NCD053009510 NCD062568035 NCD000604330 NCD000604322 NONCD0001009 NCD054290770 NONCD0001031 CARTERET NC5690308262 NONCD0001298 NONCD0001298 NONCD0001466 NONCD0003149 NCD980557862 NONCD0001820	HISTRAND CHEMICAL, INC. INDIAN GRAVE GAP DRUM DISPOSAL JOYCETON WATER WORKS WELLS 2 & 9 LENOIR REFINING COMPANY MARSHALL MONEY BUCKET WASHING NEPTCO PLANT OAKHILL PCB RELIANCE UNIVERSAL OF KENTUCKY SINGER CO/FURNITURE DIV 5 6 7 SINGER CO/FURNITURE DIV PLT 1 SINGER CO/FURNITURE DIV PLT 3 SINGER PLANT #2 THOMASVILLE FURNITURE INDS/LENOIR WIENBERGER PROPERTY ANT USCG FORT MACON STATION ATLANTIC AUTO SALVAGE BEACHVIEW EXXON GALLANT MARITIME GUTHRIE, ERNEST PROPERTY HANKISON INTERNATIONAL	HWY 9 APPROX 2 MLS N OF SR 1513 N OF SWANSON RD 263 PENNTON AVE NW HWY 321 NORTH TRC ENV CONSULTANTS SR 1719 1713 MAIN STREET NW 2424 NORWOOD ST-HWY 321S 1409 WEST COLLEGE AVE, SW 904 VIRGINIA STREET VIRGINIA STREET VIRGINIA STREET STELIZABETH ST NW SMOKEY GREEN ROAD FORT MACON ROAD 5871 HWY 70 EAST 2410 ARENDELL ST 293 W BEAUFORT RD EXT 260 UTOPIA DRIVE 199 UTOPIA DR.170 HANKINSON DR	LENOIR MORE MEMPORT NEWPORT NEWPORT	SPL SPL SPL SPL SPL SPL NFA NFA NFA NFA NFA NFA NFA Eval. Pending SPL NFA WFA Eval. Pending Eval. Pending Eval. Pending
NCD980839757 NONCD0001036 NCD079066833 NCD986171262 NONCD0002195 NCD986190858 NCD053009510 NCD065268035 NCD00604330 NCD00604330 NCD000604322 NONCD0001009 NCD054290770 NONCD0001031 CARTERET NC5690308262 NONCD0001298 NONCD0001466 NONCD0001466 NONCD0001466 NONCD0001406 NONCD0001820 NONCD0001820 NONCD0001820	HISTRAND CHEMICAL, INC. INDIAN GRAVE GAP DRUM DISPOSAL JOYCETON WATER WORKS WELLS 2 & 9 LENOIR REFINING COMPANY MARSHALL MONEY BUCKET WASHING NEPTCO PLANT OAKHILL PCB RELIANCE UNIVERSAL OF KENTUCKY SINGER CO/FURNITURE DIV 5 6 7 SINGER CO/FURNITURE DIV PLT 1 SINGER CO/FURNITURE DIV PLT 3 SINGER PLANT #2 THOMASVILLE FURNITURE INDS/LENOIR WIENBERGER PROPERTY ANT USCG FORT MACON STATION ATLANTIC AUTO SALVAGE BEACHVIEW EXXON GALLANT MARITIME GUTHRIE, ERNEST PROPERTY HANKISON INTERNATIONAL LOFTIN PROPERTY	HWY 9 APPROX 2 MLS N OF SR 1513 N OF SWANSON RD 263 PENNTON AVE NW HWY 321 NORTH TRC ENV CONSULTANTS SR 1719 1713 MAIN STREET NW 2424 NORWOOD ST-HWY 321S 1409 WEST COLLEGE AVE, SW 904 VIRGINIA STREET VIRGINIA STREET 315 ELIZABETH ST NW SMOKEY GREEN ROAD FORT MACON ROAD 5871 HWY 70 EAST 2410 ARENDELL ST 293 W BEAUFORT RD EXT 260 UTOPIA DR.170 HANKINSON DR 2361 LENNOXVILLE RD	LENOIR LE	SPL SPL SPL SPL SPL NFA NFA NFA NFA NFA NFA NFA Eval Pending SPL NFA w/ Restr. NFA INFA Eval Pending Eval Pending Eval Pending Eval Pending NFA NFA SPL
NCD980839757 NONCD0001036 NCD079066833 NCD986171262 NONCD0002195 NCD986190858 NCD053009510 NCD062568035 NCD000604330 NCD000604322 NONCD0001009 NCD054290770 NONCD0001031 CARTERET NC5690308262 NONCD0001298 NONCD0001298 NONCD0001466 NONCD0001466 NONCD0001466 NONCD0001820 NONCD0001820 NONCD0001820 NONCD0001233 NONCD0002792	HISTRAND CHEMICAL, INC. INDIAN GRAVE GAP DRUM DISPOSAL JOYCETON WATER WORKS WELLS 2 & 9 LENOIR REFINING COMPANY MARSHALL MONEY BUCKET WASHING NEPTCO PLANT OAKHILL PCB RELIANCE UNIVERSAL OF KENTUCKY SINGER CO/FURNITURE DIV 5 6 7 SINGER CO/FURNITURE DIV PLT 1 SINGER CO/FURNITURE DIV PLT 1 SINGER CO/FURNITURE DIV PLTS 3 SINGER PLANT #2 THOMASVILLE FURNITURE INDS/LENOIR WIENBERGER PROPERTY ANT USCG FORT MACON STATION ATLANTIC AUTO SALVAGE BEACHVIEW EXXON GALLANT MARITIME GUTHRIE, ERNEST PROPERTY HANKISON INTERNATIONAL LOFTIN PROPERTY MARSHALLBERG BOAT YARD	HWY 9 APPROX 2 MLS N OF SR 1513 N OF SWANSON RD 263 PENNTON AVE NW HWY 321 NORTH TRC ENV CONSULTANTS SR 1719 1713 MAIN STREET NW 2424 NORWOOD ST-HWY 321S 1409 WEST COLLEGE AVE, SW 904 VIRGINIA STREET VIRGINIA STREET VIRGINIA STREET 315 ELIZABETH ST NW SMOKEY GREEN ROAD FORT MACON ROAD 5871 HWY 70 EAST 2410 ARENDELL ST 293 W BEAUFORT RD EXT 260 UTOPIA DR.170 HANKINSON DR 2361 LENNOXVILLE RD 1290 & 1295 MARSHALLBERG RD	LENOIR LE	SPL SPL SPL SPL SPL SPL NFA NFA NFA NFA NFA NFA Eval Pending SPL NFA w/ Restr. NFA INFA Eval Pending Eval Pending Eval Pending Eval Pending SPL SPL SPL
NCD980839757 NONCD0001036 NCD079066833 NCD986171262 NONCD0002195 NCD986190858 NCD053009510 NCD062568035 NCD000604330 NCD000604322 NONCD0001009 NCD054290770 NONCD0001031 CARTERET NC5690308262 NONCD0001298 NONCD0001298 NONCD0001466 NONCD0001466 NONCD0001466 NONCD0001820 NONCD0001820 NONCD0001820 NONCD0001233 NONCD0002792	HISTRAND CHEMICAL, INC. INDIAN GRAVE GAP DRUM DISPOSAL JOYCETON WATER WORKS WELLS 2 & 9 LENOIR REFINING COMPANY MARSHALL MONEY BUCKET WASHING NEPTCO PLANT OAKHILL PCB RELIANCE UNIVERSAL OF KENTUCKY SINGER CO/FURNITURE DIV 5 6 7 SINGER CO/FURNITURE DIV PLT 1 SINGER CO/FURNITURE DIV PLT 3 SINGER PLANT #2 THOMASVILLE FURNITURE INDS/LENOIR WIENBERGER PROPERTY ANT USCG FORT MACON STATION ATLANTIC AUTO SALVAGE BEACHVIEW EXXON GALLANT MARITIME GUTHRIE, ERNEST PROPERTY HANKISON INTERNATIONAL LOFTIN PROPERTY	HWY 9 APPROX 2 MLS N OF SR 1513 N OF SWANSON RD 263 PENNTON AVE NW HWY 321 NORTH TRC ENV CONSULTANTS SR 1719 1713 MAIN STREET NW 2424 NORWOOD ST-HWY 321S 1409 WEST COLLEGE AVE, SW 904 VIRGINIA STREET VIRGINIA STREET 315 ELIZABETH ST NW SMOKEY GREEN ROAD FORT MACON ROAD 5871 HWY 70 EAST 2410 ARENDELL ST 293 W BEAUFORT RD EXT 260 UTOPIA DR.170 HANKINSON DR 2361 LENNOXVILLE RD	LENOIR LE	SPL SPL SPL SPL SPL SPL NFA NFA NFA NFA NFA NFA Eval Pending SPL NFA w/ Restr. NFA INFA Eval Pending Eval Pending Eval Pending Eval Pending SPL SPL SPL

NONCD0002091	MOREHEAD MARINE (FORMER)	4971 ARENDELL ST	MOREHEAD CITY	SPL
NC3131430180	NATIONAL MARINE FISHERIES SERV.	ARENDELL STREET	BEAUFORT	NFA
NCSFN0407074	NC MARITIME MUSEUM	310 FRONT ST	BEAUFORT	SPL
NONCD0002269	PARKER HONDA/MITSUBISHI	5343 HWY 70 WEST	MOREHEAD CITY	Eval. Pending
NC5210022906	USA RESERVE XVIII AIRBORNE CORPS	405 FISHER ST	MOREHEAD CITY	
NONCD0001347	ZAR PROPERTY	2371 LENNOXVILLE RD	BEAUFORT	NFA
CASWELL	Zizeriko: Zieri	2571 DENNIOSE VEDE IO	DELICI CILI	
NONCD0001038	BRYANT FARM DRUM DUMP	W OF NC 86 400 FT S OF VA LINE	GATEWOOD	SPL
NONCD0001401	BURLINGTON IND WILLIAMSBURG PLANT	SR 1100	MATKINS	
				Eval. Pending
NONCD0003015	CAMP SPRING 76	8920 CHERRY GROVE RD	REIDSVILLE	NFA
NONCD0002411	CORBETT RIDGE GROCERY	4887 CORBETT RIDGE RD	YANCEYVILLE	Eval. Pending
NONCD0001928	JIMMYS QUICKIE MART	6883 OLD HIGHWAY 86	PROVIDENCE	Eval. Pending
CATAWBA				
NONCD0001213	2 ND STREET NE SOLVENTS	1106 2ND STREET NE, 11TH AVE N	HICKORY	Eval. Pending
NONCD0001244	ALEXVALE FURNITURE PLANT #3	6005 HWY 10 WEST	HICKORY	Eval. Pending
NONCD0001308	BACHS MHP SITE	BACH RD & HWY 150E	SHERRILLS FORD	Eval. Pending
NONCD0001328	BEAM RESIDENCES (KEN AND DON)	3367 BURGANDY STREET	MAIDEN	Eval. Pending
NCD083682583	BROYHILL FURNITURE	2309 NORTH COLLEGE AVE	NEWTON	NFA
NONCD0002785	BROYHILL/FURNITURE BRANDS	409 4TH ST PLACE SE	CONOVER	Eval. Pending
NCSFN0406911	CAROLINA ASSOCIATED MILL	766 HWY 10 W	NEWTON	SPL
NCD047285598	CAROLINA SOLVENTS, INC.	2274 1 ST ST SE	HICKORY	NFA
NCD062550082	CARPENTER CO - CONOVER PLANT	2009 KEISLER DAIRY RD	CONOVER	Eval. Pending
NCD000648428	CARTER-WEBER INC. HICKORY PLANT	1120 TATE BLVD	HICKORY	NFA
NONCD0001464	CATAWBA COUNTY SCHOOL BUS GARAGE - SO		NEWTON	Eval. Pending
NONCD0001465	CATAWBA TRUCK RENTAL (CT GROUP)	3350 N. OXFORD ST.	CLAREMONT	
	CENTURY FURNITURE COMPANY	420 12TH ST NW		Eval. Pending
NCD003221868	CONOVER CHAIR COMPANY		HICKORY	SPL
NONCD0002304		210 FOURTH ST	CONOVER	Voluntary (AA)
NONCD0001114	CONOVER METAL PRODUCTS	315 S MCLIN CREEK RD	CONOVER	SPL
NONCD0001619	DIXIE YARNS - NEWTON	101 EAST 11TH STREET	NEWTON	Eval. Pending
NONCD0001625	DOMINION TEXTILES (USA)	155 21 ST STREET NW	HICKORY	Eval. Pending
NONCD0001631	DOUG WHITE AUTO MART	3351 HIGHWAY 70E	NEWTON	Eval. Pending
NONCD0001636	DUDE INC	117 SOUTH MCLIN CREEK ROAD	CONOVER	Eval. Pending
NONCD0001643	DUNMORE FURNITURE	1245 3 RD STREET NE	HICKORY	Eval. Pending
NONCD0001656	EAST 11TH STREET	100 EAST 11TH STREET	NEWTON	Eval. Pending
NONCD0001680	EMERSON LEATHER (FORMER)	816 13TH STREET NE	HICKORY	NFA w/ Restr.
NONCD0001728	FOAMEX LPI - CONOVER	408 SOUTH MCLIN CREEK ROAD	CONOVER	Eval. Pending
NONCD0001731	FOREST CITY TOOL	620 23RD ST NW	LONG VIEW	Eval. Pending
NONCD0001279	FRYE CREEK @ US 321 N	S OF US 321 N & 7TH AVE NW	HICKORY	Eval. Pending
NONCD0001759	GELTMAN CORPORATION	1703 PINEVIEW ST. SE	CONOVER	Eval. Pending
NONCD0001085	HICKORY COAL GAS PLANT	625 12TH STREET DRIVE NW	HICKORY	Voluntary (AA)
NONCD0002846	HICKORY WIRE (AKA MOSER PROPERTY)	1711 11 TH AVE SW	HICKORY	Eval. Pending
NONCD0001997	HICKORY-LINCOLNTON HWY WELLS (SWINKS)			Eval. Pending
NCD000616763	HK RESEARCH CORPORATION	908 LENOIR	HICKORY	NFA
NONCD0002602	HONEYWELL INTERNATIONAL	1845 WITHERS RD	MAIDEN	
NONCD0002002 NONCD0002040		1727 HWY 70 SW	HICKORY	Voluntary (AA)
	HWY 70 PCE (HICKORY 66 SERVICE)			Eval. Pending
NONCD0001912	J&G BROKERS - SOLVENTS	750 18TH STREET NE	HICKORY	Eval. Pending
NONCD0001915	JACKSONLEA-TOLUENE AST	1701 HIGHWAY 70 EAST	CONOVER	Eval. Pending
NCD002388965	LACKAWANNA LEATHER CO., INC.	HWY 70A WEST	CONOVER	SPL
NCD079049409	LANE CO. INC., VENTURE FURNITURE	DEBORAH HERMAN RD	CONOVER	NFA
NCD044440642	LANE COMPANY, INC.	37 NINTH STREET PLACE, SE	HICKORY	NFA
NONCD0002917	LANE VENTURE PLANT 14	1405 DEBORAH HERMAN RD	CONOVER	Eval. Pending
NONCD0002033	MARKET BASKET - SOLVENTS	6593 HIGHWAY 16	CONOVER	Eval. Pending
NONCD0002035	MARTINS FOOD CENTER - SOLVENTS	7150 NC HIGHWAY 10 WEST, BANOA	VALE	Eval. Pending
NCD991279118	MEREDITH/BURDA, INC.	ST JAMES CHURCH RD	NEWTON	NFA
NONCD0002077	MILLS YARN, INC.	1125 7TH AVE N.W	HICKORY	Eval. Pending
NONCD0001286	MOSS FARM RD PCE	1993 MOSS FARM RD	HICKORY	Eval. Pending
NONCD0002103	MOUNTAIN VIEW MARKETPLACE	2341 ROCKSHIRE LANE (OFF 127 S	HICKORY	Eval. Pending
NONCD0002118	NATIONAL PARTITIONS & INTERIORS (FORMER	321 EAST J STREET	MAIDEN	Eval. Pending
NONCD0002162	NCDOT ASPHALT SITE #20 (APAC)	1520 11 TH AVENUE SE	HICKORY	Eval. Pending
NONCD0002020	NORTHWEST BLVD PCE CONTAMINATION	2950 NORTHWEST BLVD	NEWTON	Eval. Pending
NONCD0002234	OLD SEALTEST DAIRY SOLVENTS	2115 HWY 70 SE	HICKORY	Eval. Pending
NCD055165609	PANTASOTE INC. FILM/COMPOUND DIV.	1508 S CENTER ST	HICKORY	SPL
NONCD0002811	PERFECT IMAGE (THE)	1907 3 RD AVENUE DR NW	HICKORY	Eval. Pending
NCD066304627	PREMIUM COATINGS, INC.	HWY 70A E.	HICKORY	NFA
NONCD0001903	REGAL MANUFACTURING	212 12 TH AVE	HICKORY	Eval. Pending
NONCD0001903 NONCD0002825	ROBERT EXPRESS	606 LENOIR RHYNE BLVD	HICKORY	Eval. Pending Eval. Pending
	S&W CHEMICAL - SOLVENTS	OLD US 70A		Eval. Pending
NONCD0002434	SOLW CHEMICAL - SOLVENIS	OLD US IVA	CONOVER	Eval. Pending

NONCD0001115	HAHN DAIRY FARM	LONG RUN FARM RD	MOUNT PLEASAN	T NFA
NCD980557722	HARRISBURG BATTERY	2609 HIGHWAY 49	HARRISBURG	SPL
NONCD0002966	HOMETOWN CONVENIENCE L610	8830 E FRANKLIN ST	MT PLEASANT	Eval. Pending
NONCD0001885	HWY 601 AND HWY 24/27, MIDLAND	HWY 601 AND HWY 24/27	MIDLAND	Eval. Pending
NONCD0001860	ISS & HWY73 CHLORINATED SOLVENTS	4662 DAVIDSON HWY	CONCORD	Eval. Pending
NONCD0001933	JOHNSON CONCRETE/PIEDMONT BLOCK	106 OLD DAVIDSON PLACE NW	CONCORD	Eval. Pending
NONCD0000802	LES MYERS PARK	LAWNDALE AVENUE EXT.	CONCORD	SPL
NCD981031511	LOVE BATTERY SITE	US HIGHWAY 29 & LIST AVE	CONCORD	NFA
NCD991278755	MARTINS BATTERY SALVAGE, INC.	5500 ASHLAND RD	KANNAPOLIS	SPL
NONCD0001015	MARY CIRCLE BATTERY	ZION CHURCH & MARY CRL	CONCORD	SPL
NONCD0002079	MINI-MART	1250 OLD CHARLOTTE RD.	CONCORD	Eval. Pending
NONCD0002167	NCDOT ASPHALT SITE #4 (M & M MINERALS)	N OF HWY 73, S OF I-85, W OF H	CONCORD	Eval. Pending
NONCD0002168	NCDOT ASPHALT SITE #40/BLYTHE IND.	7450 POPLAR TENT ROAD	CONCORD	Eval. Pending
NONCD0001039	OVERCASH GRAVEL & GRADING CO. INC.	1150 SHELTON ROAD	CONCORD	SPL
NCN000410937	PATTERSON AVE BATTERY DUMP	PATTERSON AVE & BONNIE ST-SE	CONCORD	Eval. Pending
NCN000407204	PHOENIX MINE	PHOENIX CIR.	CONCORD	NFA
NCD981031578	RAINBOW DRIVE BATTERY	SR 1646	KANNAPOLIS	SPL
NCD986232700	RILEY BATTERY SITE	DILEEN DRIVE	CONCORD	NFA
NONCD0002406	ROACH, INC (HALE TRAILER)	1335 IVEY CLINE ROAD	CONCORD	Eval. Pending
NCD093334969	S & S METALS RECYCLING COMPANY	SHORTCUT ROAD/SR 2455	GOLD HILL	SPL
NONCD0002460	SERVCO STATION (FORMER)	520 N CANNON BLVD	KANNAPOLIS	Eval. Pending
NCD980729651	SOUTHERN LATEX CORP.	379 CENTRAL DRIVE	CONCORD	NFA
NONCD0002533	STAR AMERICA INC - MT PLEASANT	8455 NC HWY 49N	MT. PLEASANT	Eval. Pending
NONCD0002823	STOGNER RESIDENCE	8500 FLOWE'S ST	CONCORD	Eval. Pending
NONCD0002982	TURKEY ROAD PCE	TURKEY RD	KANNAPOLIS	Eval. Pending
NONCD0002639	TUSCARORA YARNS, INC.	8760 E. FRANKLIN ST.	MT. PLEASANT	Eval. Pending
NCN000410583	VILLA MHP-BATTERYDUMP	IRENE AVE & VENICE ST	KANNAPOLIS	Eval. Pending
NONCD0001215	WAYNE'S AUTO SALVAGE	11801 MOORESVILLE RD	DAVIDSON	Eval. Pending
NONCD0000012	WHITES GRAVEL PIT	1515 HWY 49 SOUTH	CONCORD	SPL
CALDWELL	***************************************	131311111113000111		
NONCD0001245	ALLEN-BECK NON-PETROLEUM	HWY 321 N.	GRANITE FALLS	Voluntary (AA)
NCN000410100	APPALACHIAN CHEMICAL COMPANY	S.R. 1159, WEBB-PRICE ROAD	GRANITE FALLS	Eval. Pending
NONCD0001597	AVERY DENNISON (FMR PAXAR CORP)	950 GERMAN ST	LENOIR	Eval. Pending
NCD003158979	BERNHART FURNITURE CO. PLANT #2	VIRGINIA ST	LENOIR	NFA
NCD991278466	BROYHILL FURNITURE MILLER HILL	NC 18 S	LENOIR	NFA
NCD045456134	BUSS AUTOMATION INCORPORATED	511 CREEKWAY DR. NW	LENOIR	Eval. Pending
NONCD0001416	CALDWELL FREIGHT LINES	2550 HICKORY BOULEVARD SOUTHV		Eval. Pending
NCD980799142		SPARTAN ROAD		
NCD980799142 NCD079047148	CALDWELL INDUSTRIAL SERVICES, INC	SPARTAN ROAD HIGHWAY 301 BYPASS	HUDSON HUDSON	NFA NFA
NCD079047148	CALDWELL INDUSTRIAL SERVICES, INC CHEMICAL COATINGS	HIGHWAY 301 BYPASS	HUDSON HUDSON	NFA NFA
NCD079047148 NONCD0001189	CALDWELL INDUSTRIAL SERVICES, INC CHEMICAL COATINGS CROSSROADS OIL	HIGHWAY 301 BYPASS 320 ELIZABETH ST	HUDSON HUDSON LENOIR	NFA NFA Eval. Pending
NCD079047148 NONCD0001189 NONCD0003071	CALDWELL INDUSTRIAL SERVICES, INC CHEMICAL COATINGS CROSSROADS OIL DAFCO ABANDONNED TOTES	HIGHWAY 301 BYPASS 320 ELIZABETH ST 2698 HICKORY BLVD	HUDSON HUDSON LENOIR HUDSON	NFA NFA Eval. Pending Eval. Pending
NCD079047148 NONCD0001189 NONCD0003071 NCD986204758	CALDWELL INDUSTRIAL SERVICES, INC CHEMICAL COATINGS CROSSROADS OIL DAFCO ABANDONNED TOTES GAMEWELL DRUM SITE	HIGHWAY 301 BYPASS 320 ELIZABETH ST 2698 HICKORY BLVD CRAIG MOUNTAIN ROAD	HUDSON HUDSON LENOIR HUDSON GAMEWELL	NFA NFA Eval. Pending Eval. Pending NFA
NCD079047148 NONCD0001189 NONCD0003071 NCD986204758 NONCD0001008	CALDWELL INDUSTRIAL SERVICES, INC CHEMICAL COATINGS CROSSROADS OIL DAFCO ABANDONNED TOTES GAMEWELL DRUM SITE HAMMORY/KINCAID FURNITURE	HIGHWAY 301 BYPASS 320 ELIZABETH ST 2698 HICKORY BLVD CRAIG MOUNTAIN ROAD 2961 ROCKY RD	HUDSON HUDSON LENOIR HUDSON GAMEWELL GAMEWELL	NFA NFA Eval. Pending Eval. Pending NFA NFA
NCD079047148 NONCD0001189 NONCD0003071 NCD986204758 NONCD0001008 NCD046149019	CALDWELL INDUSTRIAL SERVICES, INC CHEMICAL COATINGS CROSSROADS OIL DAFCO ABANDONNED TOTES GAMEWELL DRUM SITE	HIGHWAY 301 BYPASS 320 ELIZABETH ST 2698 HICKORY BLVD CRAIG MOUNTAIN ROAD 2961 ROCKY RD HWY 9	HUDSON HUDSON LENOIR HUDSON GAMEWELL GAMEWELL LENOIR	NFA NFA Eval. Pending Eval. Pending NFA NFA SPL
NCD079047148 NONCD0001189 NONCD0003071 NCD986204758 NONCD0001008 NCD046149019 NCD980839757	CALDWELL INDUSTRIAL SERVICES, INC CHEMICAL COATINGS CROSSROADS OIL DAFCO ABANDONNED TOTES GAMEWELL DRUM SITE HAMMORY/KINCAID FURNITURE HISTRAND CHEMICAL, INC. INDIAN GRAVE GAP DRUM DISPOSAL	HIGHWAY 301 BYPASS 320 ELIZABETH ST 2698 HICKORY BLVD CRAIG MOUNTAIN ROAD 2961 ROCKY RD HWY 9 APPROX 2 MLS N OF SR 1513	HUDSON HUDSON LENOIR HUDSON GAMEWELL GAMEWELL LENOIR LENOIR	NFA NFA Eval Pending Eval Pending NFA NFA SPL SPL
NCD079047148 NONCD0001189 NONCD0003071 NCD986204758 NONCD0001008 NCD046149019 NCD980839757 NONCD0001036	CALDWELL INDUSTRIAL SERVICES, INC CHEMICAL COATINGS CROSSROADS OIL DAFCO ABANDONNED TOTES GAMEWELL DRUM SITE HAMMORY/KINCAID FURNITURE HISTRAND CHEMICAL, INC. INDIAN GRAVE GAP DRUM DISPOSAL JOYCETON WATER WORKS WELLS 2 & 9	HIGHWAY 301 BYPASS 320 ELIZABETH ST 2698 HICKORY BLVD CRAIG MOUNTAIN ROAD 2961 ROCKY RD HWY 9 APPROX 2 MLS N OF SR 1513 N OF SWANSON RD	HUDSON HUDSON LENOIR HUDSON GAMEWELL GAMEWELL LENOIR LENOIR LENOIR	NFA NFA Eval. Pending Eval. Pending NFA NFA SPL SPL SPL
NCD079047148 NONCD0001189 NONCD0003071 NCD986204758 NONCD0001008 NCD046149019 NCD980839757 NONCD0001036 NCD079066833	CALDWELL INDUSTRIAL SERVICES, INC CHEMICAL COATINGS CROSSROADS OIL DAFCO ABANDONNED TOTES GAMEWELL DRUM SITE HAMMORY/KINCAID FURNITURE HISTRAND CHEMICAL, INC. INDIAN GRAVE GAP DRUM DISPOSAL	HIGHWAY 301 BYPASS 320 ELIZABETH ST 2698 HICKORY BLVD CRAIG MOUNTAIN ROAD 2961 ROCKY RD HWY 9 APPROX 2 MLS N OF SR 1513	HUDSON HUDSON LENOIR HUDSON GAMEWELL GAMEWELL LENOIR LENOIR LENOIR LENOIR	NFA NFA Eval. Pending Eval. Pending NFA NFA SPL SPL SPL SPL
NCD079047148 NONCD0001189 NONCD0003071 NCD986204758 NONCD0001008 NCD046149019 NCD980839757 NONCD0001036 NCD079066833 NCD986171262	CALDWELL INDUSTRIAL SERVICES, INC CHEMICAL COATINGS CROSSROADS OIL DAFCO ABANDONNED TOTES GAMEWELL DRUM SITE HAMMORY/KINCAID FURNITURE HISTRAND CHEMICAL, INC. INDIAN GRAVE GAP DRUM DISPOSAL JOYCETON WATER WORKS WELLS 2 & 9 LENOIR REFINING COMPANY MARSHALL MONEY BUCKET WASHING	HIGHWAY 301 BYPASS 320 ELIZABETH ST 2698 HICKORY BLVD CRAIG MOUNTAIN ROAD 2961 ROCKY RD HWY 9 APPROX 2 MLS N OF SR 1513 N OF SWANSON RD 263 PENNTON AVE NW HWY 321 NORTH	HUDSON HUDSON LENOIR HUDSON GAMEWELL GAMEWELL LENOIR LENOIR LENOIR	NFA NFA Eval. Pending Eval. Pending NFA NFA SPL SPL SPL SPL SPL SPL NFA
NCD079047148 NONCD0001189 NONCD0003071 NCD986204758 NONCD0001008 NCD046149019 NCD980839757 NONCD0001036 NCD079066833 NCD986171262 NONCD0002195	CALDWELL INDUSTRIAL SERVICES, INC CHEMICAL COATINGS CROSSROADS OIL DAFCO ABANDONNED TOTES GAMEWELL DRUM SITE HAMMORY/KINCAID FURNITURE HISTRAND CHEMICAL, INC. INDIAN GRAVE GAP DRUM DISPOSAL JOYCETON WATER WORKS WELLS 2 & 9 LENOIR REFINING COMPANY MARSHALL MONEY BUCKET WASHING NEPTCO PLANT	HIGHWAY 301 BYPASS 320 ELIZABETH ST 2698 HICKORY BLVD CRAIG MOUNTAIN ROAD 2961 ROCKY RD HWY 9 APPROX 2 MLS N OF SR 1513 N OF SWANSON RD 263 PENNTON AVE NW HWY 321 NORTH TRC ENV CONSULTANTS	HUDSON HUDSON LENOIR HUDSON GAMEWELL GAMEWELL LENOIR LENOIR LENOIR LENOIR LENOIR LENOIR LENOIR LENOIR LENOIR	NFA NFA Eval. Pending Eval. Pending NFA NFA SPL SPL SPL SPL NFA NFA NFA
NCD079047148 NONCD0001189 NONCD0003071 NCD986204758 NONCD0001008 NCD046149019 NCD980839757 NONCD0001036 NCD079066833 NCD079066833 NCD986171262 NONCD0002195 NCD986190858	CALDWELL INDUSTRIAL SERVICES, INC CHEMICAL COATINGS CROSSROADS OIL DAFCO ABANDONNED TOTES GAMEWELL DRUM SITE HAMMORY/KINCAID FURNITURE HISTRAND CHEMICAL, INC. INDIAN GRAVE GAP DRUM DISPOSAL JOYCETON WATER WORKS WELLS 2 & 9 LENOIR REFINING COMPANY MARSHALL MONEY BUCKET WASHING NEPTCO PLANT OAKHILL PCB	HIGHWAY 301 BYPASS 320 ELIZABETH ST 2698 HICKORY BLVD CRAIG MOUNTAIN ROAD 2961 ROCKY RD HWY 9 APPROX 2 MLS N OF SR 1513 N OF SWANSON RD 263 PENNTON AVE NW HWY 321 NORTH TRC ENV CONSULTANTS SR 1719	HUDSON HUDSON LENOIR HUDSON GAMEWELL GAMEWELL LENOIR LENOIR LENOIR LENOIR LENOIR LENOIR	NFA NFA Eval. Pending Eval. Pending NFA NFA SPL SPL SPL SPL NFA NFA NFA NFA
NCD079047148 NONCD0001189 NONCD0003071 NCD986204758 NONCD0001008 NCD046149019 NCD980839757 NONCD0001036 NCD079066833 NCD079066833 NCD986171262 NONCD0002195 NCD986190858 NCD053009510	CALDWELL INDUSTRIAL SERVICES, INC CHEMICAL COATINGS CROSSROADS OIL DAFCO ABANDONNED TOTES GAMEWELL DRUM SITE HAMMORY/KINCAID FURNITURE HISTRAND CHEMICAL, INC. INDIAN GRAVE GAP DRUM DISPOSAL JOYCETON WATER WORKS WELLS 2 & 9 LENOIR REFINING COMPANY MARSHALL MONEY BUCKET WASHING NEPTCO PLANT OAKHILL PCB RELIANCE UNIVERSAL OF KENTUCKY	HIGHWAY 301 BYPASS 320 ELIZABETH ST 2698 HICKORY BLVD CRAIG MOUNTAIN ROAD 2961 ROCKY RD HWY 9 APPROX 2 MLS N OF SR 1513 N OF SWANSON RD 263 PENNTON AVE NW HWY 321 NORTH TRC ENV CONSULTANTS SR 1719 1713 MAIN STREET NW	HUDSON HUDSON LENOIR HUDSON GAMEWELL GAMEWELL LENOIR	NFA NFA Eval Pending Eval Pending NFA NFA SPL SPL SPL SPL SPL NFA NFA NFA NFA NFA NFA
NCD079047148 NONCD0001189 NONCD0003071 NCD986204758 NONCD0001008 NCD046149019 NCD980839757 NONCD0001036 NCD079066833 NCD079066833 NCD986171262 NONCD0002195 NCD986190858 NCD053009510 NCD062568035	CALDWELL INDUSTRIAL SERVICES, INC CHEMICAL COATINGS CROSSROADS OIL DAFCO ABANDONNED TOTES GAMEWELL DRUM SITE HAMMORY/KINCAID FURNITURE HISTRAND CHEMICAL, INC. INDIAN GRAVE GAP DRUM DISPOSAL JOYCETON WATER WORKS WELLS 2 & 9 LENOIR REFINING COMPANY MARSHALL MONEY BUCKET WASHING NEPTCO PLANT OAKHILL PCB RELIANCE UNIVERSAL OF KENTUCKY SINGER CO/FURNITURE DIV 5 6 7	HIGHWAY 301 BYPASS 320 ELIZABETH ST 2698 HICKORY BLVD CRAIG MOUNTAIN ROAD 2961 ROCKY RD HWY 9 APPROX 2 MLS N OF SR 1513 N OF SWANSON RD 263 PENNTON AVE NW HWY 321 NORTH TRC ENV CONSULTANTS SR 1719 1713 MAIN STREET NW 2424 NORWOOD ST-HWY 321S	HUDSON HUDSON LENOIR HUDSON GAMEWELL GAMEWELL LENOIR	NFA NFA Eval Pending Eval Pending NFA NFA SPL SPL SPL SPL SPL NFA NFA NFA NFA NFA NFA NFA
NCD079047148 NONCD0001189 NONCD0003071 NCD986204758 NONCD0001008 NCD046149019 NCD980839757 NONCD0001036 NCD079066833 NCD986171262 NONCD0002195 NCD986190858 NCD053009510 NCD062568035 NCD00604330	CALDWELL INDUSTRIAL SERVICES, INC CHEMICAL COATINGS CROSSROADS OIL DAFCO ABANDONNED TOTES GAMEWELL DRUM SITE HAMMORY/KINCAID FURNITURE HISTRAND CHEMICAL, INC. INDIAN GRAVE GAP DRUM DISPOSAL JOYCETON WATER WORKS WELLS 2 & 9 LENOIR REFINING COMPANY MARSHALL MONEY BUCKET WASHING NEPTCO PLANT OAKHILL PCB RELIANCE UNIVERSAL OF KENTUCKY SINGER CO/FURNITURE DIV 5 6 7 SINGER CO/FURNITURE DIV PLT 1	HIGHWAY 301 BYPASS 320 ELIZABETH ST 2698 HICKORY BLVD CRAIG MOUNTAIN ROAD 2961 ROCKY RD HWY 9 APPROX 2 MLS N OF SR 1513 N OF SWANSON RD 263 PENNTON AVE NW HWY 321 NORTH TRC ENV CONSULTANTS SR 1719 1713 MAIN STREET NW 2424 NORWOOD ST-HWY 321S 1409 WEST COLLEGE AVE, SW	HUDSON HUDSON LENOIR HUDSON GAMEWELL GAMEWELL LENOIR LENOIR LENOIR LENOIR LENOIR LENOIR LENIOR LENIOR LENIOR LENIOR LENIOR LENOIR LENOIR LENOIR LENOIR LENOIR LENOIR LENOIR LENOIR	NFA NFA Eval. Pending Eval. Pending NFA NFA SPL SPL SPL SPL SPL NFA
NCD079047148 NONCD0001189 NONCD0003071 NCD986204758 NONCD0001008 NCD046149019 NCD980839757 NONCD0001036 NCD079066833 NCD986171262 NONCD0002195 NCD986190858 NCD053009510 NCD062568035 NCD00604330 NCD000604322	CALDWELL INDUSTRIAL SERVICES, INC CHEMICAL COATINGS CROSSROADS OIL DAFCO ABANDONNED TOTES GAMEWELL DRUM SITE HAMMORY/KINCAID FURNITURE HISTRAND CHEMICAL, INC. INDIAN GRAVE GAP DRUM DISPOSAL JOYCETON WATER WORKS WELLS 2 & 9 LENOIR REFINING COMPANY MARSHALL MONEY BUCKET WASHING NEPTCO PLANT OAKHILL PCB RELIANCE UNIVERSAL OF KENTUCKY SINGER CO/FURNITURE DIV 5 6 7 SINGER CO/FURNITURE DIV PLT 1 SINGER CO/FURNITURE DIV PLT 3	HIGHWAY 301 BYPASS 320 ELIZABETH ST 2698 HICKORY BLVD CRAIG MOUNTAIN ROAD 2961 ROCKY RD HWY 9 APPROX 2 MLS N OF SR 1513 N OF SWANSON RD 263 PENNTON AVE NW HWY 321 NORTH TRC ENV CONSULTANTS SR 1719 1713 MAIN STREET NW 2424 NORWOOD ST-HWY 321S 1409 WEST COLLEGE AVE, SW 904 VIRGINIA STREET	HUDSON HUDSON LENOIR HUDSON GAMEWELL GAMEWELL LENOIR	NFA NFA Eval. Pending Eval. Pending NFA NFA SPL SPL SPL SPL NFA
NCD079047148 NONCD0001189 NONCD0003071 NCD986204758 NONCD0001008 NCD046149019 NCD980839757 NONCD0001036 NCD079066833 NCD986171262 NONCD0002195 NCD986190858 NCD053009510 NCD062568035 NCD006064330 NCD000604322 NONCD0001009	CALDWELL INDUSTRIAL SERVICES, INC CHEMICAL COATINGS CROSSROADS OIL DAFCO ABANDONNED TOTES GAMEWELL DRUM SITE HAMMORY/KINCAID FURNITURE HISTRAND CHEMICAL, INC. INDIAN GRAVE GAP DRUM DISPOSAL JOYCETON WATER WORKS WELLS 2 & 9 LENOIR REFINING COMPANY MARSHALL MONEY BUCKET WASHING NEPTCO PLANT OAKHILL PCB RELIANCE UNIVERSAL OF KENTUCKY SINGER CO/FURNITURE DIV 5 6 7 SINGER CO/FURNITURE DIV PLT 1 SINGER CO/FURNITURE DIV PLT 3 SINGER PLANT #2	HIGHWAY 301 BYPASS 320 ELIZABETH ST 2698 HICKORY BLVD CRAIG MOUNTAIN ROAD 2961 ROCKY RD HWY 9 APPROX 2 MLS N OF SR 1513 N OF SWANSON RD 263 PENNTON AVE NW HWY 321 NORTH TRC ENV CONSULTANTS SR 1719 1713 MAIN STREET NW 2424 NORWOOD ST-HWY 321S 1409 WEST COLLEGE AVE, SW 904 VIRGINIA STREET VIRGINIA STREET	HUDSON HUDSON LENOIR HUDSON GAMEWELL GAMEWELL LENOIR	NFA NFA Eval Pending Eval Pending NFA NFA SPL SPL SPL SPL NFA
NCD079047148 NONCD0001189 NONCD0003071 NCD986204758 NONCD0001008 NCD046149019 NCD980839757 NONCD0001036 NCD079066833 NCD986171262 NONCD0002195 NCD986190858 NCD058690558 NCD0562568035 NCD000604330 NCD000604322 NONCD0001009 NCD054290770	CALDWELL INDUSTRIAL SERVICES, INC CHEMICAL COATINGS CROSSROADS OIL DAFCO ABANDONNED TOTES GAMEWELL DRUM SITE HAMMORY/KINCAID FURNITURE HISTRAND CHEMICAL, INC. INDIAN GRAVE GAP DRUM DISPOSAL JOYCETON WATER WORKS WELLS 2 & 9 LENOIR REFINING COMPANY MARSHALL MONEY BUCKET WASHING NEPTCO PLANT OAKHILL PCB RELIANCE UNIVERSAL OF KENTUCKY SINGER CO/FURNITURE DIV 5 6 7 SINGER CO/FURNITURE DIV PLT 1 SINGER CO/FURNITURE DIV PLT 3 SINGER PLANT #2 THOMASVILLE FURNITURE INDS/LENOIR	HIGHWAY 301 BYPASS 320 ELIZABETH ST 2698 HICKORY BLVD CRAIG MOUNTAIN ROAD 2961 ROCKY RD HWY 9 APPROX 2 MLS N OF SR 1513 N OF SWANSON RD 263 PENNTON AVE NW HWY 321 NORTH TRC ENV CONSULTANTS SR 1719 1713 MAIN STREET NW 2424 NORWOOD ST-HWY 321S 1409 WEST COLLEGE AVE, SW 904 VIRGINIA STREET VIRGINIA STREET 315 ELIZABETH ST NW	HUDSON HUDSON LENOIR HUDSON GAMEWELL GAMEWELL LENOIR	NFA NFA Eval Pending Eval Pending NFA NFA SPL SPL SPL SPL NFA
NCD079047148 NONCD0001189 NONCD0003071 NCD986204758 NONCD0001008 NCD046149019 NCD980839757 NONCD0001036 NCD079066833 NCD986171262 NONCD0002195 NCD986190858 NCD053009510 NCD062568035 NCD00604330 NCD00604322 NONCD0001009 NCD054290770 NONCD0001031	CALDWELL INDUSTRIAL SERVICES, INC CHEMICAL COATINGS CROSSROADS OIL DAFCO ABANDONNED TOTES GAMEWELL DRUM SITE HAMMORY/KINCAID FURNITURE HISTRAND CHEMICAL, INC. INDIAN GRAVE GAP DRUM DISPOSAL JOYCETON WATER WORKS WELLS 2 & 9 LENOIR REFINING COMPANY MARSHALL MONEY BUCKET WASHING NEPTCO PLANT OAKHILL PCB RELIANCE UNIVERSAL OF KENTUCKY SINGER CO/FURNITURE DIV 5 6 7 SINGER CO/FURNITURE DIV PLT 1 SINGER CO/FURNITURE DIV PLT 3 SINGER PLANT #2	HIGHWAY 301 BYPASS 320 ELIZABETH ST 2698 HICKORY BLVD CRAIG MOUNTAIN ROAD 2961 ROCKY RD HWY 9 APPROX 2 MLS N OF SR 1513 N OF SWANSON RD 263 PENNTON AVE NW HWY 321 NORTH TRC ENV CONSULTANTS SR 1719 1713 MAIN STREET NW 2424 NORWOOD ST-HWY 321S 1409 WEST COLLEGE AVE, SW 904 VIRGINIA STREET VIRGINIA STREET	HUDSON HUDSON LENOIR HUDSON GAMEWELL GAMEWELL LENOIR	NFA NFA Eval Pending Eval Pending NFA NFA SPL SPL SPL SPL NFA
NCD079047148 NONCD0001189 NONCD0003071 NCD986204758 NONCD0001008 NCD046149019 NCD980839757 NONCD0001036 NCD079066833 NCD986171262 NONCD0002195 NCD986190858 NCD053009510 NCD062568035 NCD00604330 NCD00604330 NCD00604322 NONCD0001009 NCD054290770 NONCD0001031 CARTERET	CALDWELL INDUSTRIAL SERVICES, INC CHEMICAL COATINGS CROSSROADS OIL DAFCO ABANDONNED TOTES GAMEWELL DRUM SITE HAMMORY/KINCAID FURNITURE HISTRAND CHEMICAL, INC. INDIAN GRAVE GAP DRUM DISPOSAL JOYCETON WATER WORKS WELLS 2 & 9 LENOIR REFINING COMPANY MARSHALL MONEY BUCKET WASHING NEPTCO PLANT OAKHILL PCB RELIANCE UNIVERSAL OF KENTUCKY SINGER CO/FURNITURE DIV 5 6 7 SINGER CO/FURNITURE DIV PLT 1 SINGER CO/FURNITURE DIV PLT 3 SINGER PLANT #2 THOMASVILLE FURNITURE INDS/LENOIR WIENBERGER PROPERTY	HIGHWAY 301 BYPASS 320 ELIZABETH ST 2698 HICKORY BLVD CRAIG MOUNTAIN ROAD 2961 ROCKY RD HWY 9 APPROX 2 MLS N OF SR 1513 N OF SWANSON RD 263 PENNTON AVE NW HWY 321 NORTH TRC ENV CONSULTANTS SR 1719 1713 MAIN STREET NW 2424 NORWOOD ST-HWY 321S 1409 WEST COLLEGE AVE, SW 904 VIRGINIA STREET VIRGINIA STREET 315 ELIZABETH ST NW SMOKEY GREEN ROAD	HUDSON HUDSON LENOIR HUDSON GAMEWELL GAMEWELL LENOIR	NFA NFA Eval Pending Eval Pending NFA NFA SPL SPL SPL SPL SPL NFA
NCD079047148 NONCD0001189 NONCD0003071 NCD986204758 NONCD0001008 NCD046149019 NCD980839757 NONCD0001036 NCD079066833 NCD986171262 NONCD0002195 NCD986190858 NCD053009510 NCD062568035 NCD000604330 NCD000604322 NONCD0001009 NCD054290770 NONCD0001031 CARTERET NC5690308262	CALDWELL INDUSTRIAL SERVICES, INC CHEMICAL COATINGS CROSSROADS OIL DAFCO ABANDONNED TOTES GAMEWELL DRUM SITE HAMMORY/KINCAID FURNITURE HISTRAND CHEMICAL, INC. INDIAN GRAVE GAP DRUM DISPOSAL JOYCETON WATER WORKS WELLS 2 & 9 LENOIR REFINING COMPANY MARSHALL MONEY BUCKET WASHING NEPTCO PLANT OAKHILL PCB RELIANCE UNIVERSAL OF KENTUCKY SINGER CO/FURNITURE DIV 95 6 7 SINGER CO/FURNITURE DIV PLT 1 SINGER CO/FURNITURE DIV PLT 3 SINGER PLANT #2 THOMASVILLE FURNITURE INDS/LENOIR WIENBERGER PROPERTY ANT USCG FORT MACON STATION	HIGHWAY 301 BYPASS 320 ELIZABETH ST 2698 HICKORY BLVD CRAIG MOUNTAIN ROAD 2961 ROCKY RD HWY 9 APPROX 2 MLS N OF SR 1513 N OF SWANSON RD 263 PENNTON AVE NW HWY 321 NORTH TRC ENV CONSULTANTS SR 1719 1713 MAIN STREET NW 2424 NORWOOD ST-HWY 321S 1409 WEST COLLEGE AVE, SW 904 VIRGINIA STREET VIRGINIA STREET 315 ELIZABETH ST NW	HUDSON HUDSON LENOIR HUDSON GAMEWELL GAMEWELL LENOIR LENOI	NFA NFA Eval Pending Eval Pending NFA NFA SPL SPL SPL SPL SPL NFA
NCD079047148 NONCD0001189 NONCD0003071 NCD986204758 NONCD0001008 NCD046149019 NCD980839757 NONCD0001036 NCD079066833 NCD986171262 NONCD0002195 NCD986190858 NCD053009510 NCD062568035 NCD00604330 NCD00604330 NCD00604322 NONCD0001009 NCD054290770 NONCD0001031 CARTERET	CALDWELL INDUSTRIAL SERVICES, INC CHEMICAL COATINGS CROSSROADS OIL DAFCO ABANDONNED TOTES GAMEWELL DRUM SITE HAMMORY/KINCAID FURNITURE HISTRAND CHEMICAL, INC. INDIAN GRAVE GAP DRUM DISPOSAL JOYCETON WATER WORKS WELLS 2 & 9 LENOIR REFINING COMPANY MARSHALL MONEY BUCKET WASHING NEPTCO PLANT OAKHILL PCB RELIANCE UNIVERSAL OF KENTUCKY SINGER CO/FURNITURE DIV 5 6 7 SINGER CO/FURNITURE DIV PLT 1 SINGER CO/FURNITURE DIV PLT 3 SINGER PLANT #2 THOMASVILLE FURNITURE INDS/LENOIR WIENBERGER PROPERTY	HIGHWAY 301 BYPASS 320 ELIZABETH ST 2698 HICKORY BLVD CRAIG MOUNTAIN ROAD 2961 ROCKY RD HWY 9 APPROX 2 MLS N OF SR 1513 N OF SWANSON RD 263 PENNTON AVE NW HWY 321 NORTH TRC ENV CONSULTANTS SR 1719 1713 MAIN STREET NW 2424 NORWOOD ST-HWY 321S 1409 WEST COLLEGE AVE, SW 904 VIRGINIA STREET VIRGINIA STREET 315 ELIZABETH ST NW SMOKEY GREEN ROAD FORT MACON ROAD	HUDSON HUDSON LENOIR HUDSON GAMEWELL GAMEWELL LENOIR	NFA NFA Eval. Pending Eval. Pending NFA NFA NFA SPL SPL SPL SPL NFA
NCD079047148 NONCD0001189 NONCD0003071 NCD986204758 NONCD0001008 NCD046149019 NCD980839757 NONCD0001036 NCD079066833 NCD986171262 NONCD0002195 NCD986190858 NCD053009510 NCD062568035 NCD00604330 NCD00604330 NCD000604322 NONCD0001009 NCD054290770 NONCD0001031 CARTERET NC5690308262 NONCD0001298 NONCD0001298 NONCD0001466	CALDWELL INDUSTRIAL SERVICES, INC CHEMICAL COATINGS CROSSROADS OIL DAFCO ABANDONNED TOTES GAMEWELL DRUM SITE HAMMORY/KINCAID FURNITURE HISTRAND CHEMICAL, INC. INDIAN GRAVE GAP DRUM DISPOSAL JOYCETON WATER WORKS WELLS 2 & 9 LENOIR REFINING COMPANY MARSHALL MONEY BUCKET WASHING NEPTCO PLANT OAKHILL PCB RELIANCE UNIVERSAL OF KENTUCKY SINGER CO/FURNITURE DIV 5 6 7 SINGER CO/FURNITURE DIV PLT 1 SINGER CO/FURNITURE DIV PLT 3 SINGER PLANT #2 THOMASVILLE FURNITURE INDS/LENOIR WIENBERGER PROPERTY ANT USCG FORT MACON STATION ATLANTIC AUTO SALVAGE	HIGHWAY 301 BYPASS 320 ELIZABETH ST 2698 HICKORY BLVD CRAIG MOUNTAIN ROAD 2961 ROCKY RD HWY 9 APPROX 2 MLS N OF SR 1513 N OF SWANSON RD 263 PENNTON AVE NW HWY 321 NORTH TRC ENV CONSULTANTS SR 1719 1713 MAIN STREET NW 2424 NORWOOD ST-HWY 321S 1409 WEST COLLEGE AVE, SW 904 VIRGINIA STREET VIRGINIA STREET 315 ELIZABETH ST NW SMOKEY GREEN ROAD 5871 HWY 70 EAST	HUDSON HUDSON LENOIR HUDSON GAMEWELL GAMEWELL LENOIR LENOI	NFA NFA Eval. Pending Eval. Pending NFA NFA NFA SPL SPL SPL SPL NFA
NCD079047148 NONCD0001189 NONCD0003071 NCD986204758 NONCD0001008 NCD046149019 NCD980839757 NONCD0001036 NCD079066833 NCD986171262 NONCD0002195 NCD986190858 NCD053009510 NCD062568035 NCD00604330 NCD00604330 NCD000604322 NONCD0001009 NCD054290770 NONCD0001031 CARTERET NC5690308262 NONCD0001298 NONCD0001298 NONCD0001466	CALDWELL INDUSTRIAL SERVICES, INC CHEMICAL COATINGS CROSSROADS OIL DAFCO ABANDONNED TOTES GAMEWELL DRUM SITE HAMMORY/KINCAID FURNITURE HISTRAND CHEMICAL, INC. INDIAN GRAVE GAP DRUM DISPOSAL JOYCETON WATER WORKS WELLS 2 & 9 LENOIR REFINING COMPANY MARSHALL MONEY BUCKET WASHING NEPTCO PLANT OAKHILL PCB RELIANCE UNIVERSAL OF KENTUCKY SINGER CO/FURNITURE DIV 5 6 7 SINGER CO/FURNITURE DIV PLT 1 SINGER CO/FURNITURE DIV PLT 3 SINGER PLANT #2 THOMASVILLE FURNITURE INDS/LENOIR WIENBERGER PROPERTY ANT USCG FORT MACON STATION ATLANTIC AUTO SALVAGE BEACHVIEW EXXON	HIGHWAY 301 BYPASS 320 ELIZABETH ST 2698 HICKORY BLVD CRAIG MOUNTAIN ROAD 2961 ROCKY RD HWY 9 APPROX 2 MLS N OF SR 1513 N OF SWANSON RD 263 PENNTON AVE NW HWY 321 NORTH TRC ENV CONSULTANTS SR 1719 1713 MAIN STREET NW 2424 NORWOOD ST-HWY 321S 1409 WEST COLLEGE AVE, SW 904 VIRGINIA STREET VIRGINIA STREET 315 ELIZABETH ST NW SMOKEY GREEN ROAD FORT MACON ROAD 5871 HWY 70 EAST 2410 ARENDELL ST	HUDSON HUDSON LENOIR HUDSON GAMEWELL GAMEWELL LENOIR LENOI	NFA NFA Eval. Pending Eval. Pending NFA NFA NFA SPL SPL SPL SPL NFA
NCD079047148 NONCD0001189 NONCD0003071 NCD986204758 NONCD0001008 NCD046149019 NCD980839757 NONCD0001036 NCD079066833 NCD986171262 NONCD0002195 NCD986190858 NCD053009510 NCD062568035 NCD00604330 NCD00604330 NCD000604322 NONCD0001009 NCD054290770 NONCD0001031 CARTERET NC5690308262 NONCD0001298 NONCD0001466 NONCD0003149 NCD980557862	CALDWELL INDUSTRIAL SERVICES, INC CHEMICAL COATINGS CROSSROADS OIL DAFCO ABANDONNED TOTES GAMEWELL DRUM SITE HAMMORY/KINCAID FURNITURE HISTRAND CHEMICAL, INC. INDIAN GRAVE GAP DRUM DISPOSAL JOYCETON WATER WORKS WELLS 2 & 9 LENOIR REFINING COMPANY MARSHALL MONEY BUCKET WASHING NEPTCO PLANT OAKHILL PCB RELIANCE UNIVERSAL OF KENTUCKY SINGER CO/FURNITURE DIV 9 6 7 SINGER CO/FURNITURE DIV PLT 1 SINGER CO/FURNITURE DIV PLT 3 SINGER PLANT #2 THOMASVILLE FURNITURE INDS/LENOIR WIENBERGER PROPERTY ANT USCG FORT MACON STATION ATLANTIC AUTO SALVAGE BEACHVIEW EXXON GALLANT MARITIME	HIGHWAY 301 BYPASS 320 ELIZABETH ST 2698 HICKORY BLVD CRAIG MOUNTAIN ROAD 2961 ROCKY RD HWY 9 APPROX 2 MLS N OF SR 1513 N OF SWANSON RD 263 PENNTON AVE NW HWY 321 NORTH TRC ENV CONSULTANTS SR 1719 1713 MAIN STREET NW 2424 NORWOOD ST-HWY 321S 1409 WEST COLLEGE AVE, SW 904 VIRGINIA STREET VIRGINIA STREET 315 ELIZABETH ST NW SMOKEY GREEN ROAD FORT MACON ROAD 5871 HWY 70 EAST 2410 ARENDELL ST 293 W BEAUFORT RD EXT	HUDSON HUDSON LENOIR HUDSON GAMEWELL GAMEWELL LENOIR LENOI	NFA NFA Eval. Pending Eval. Pending NFA NFA NFA SPL SPL SPL SPL NFA
NCD079047148 NONCD0001189 NONCD0001189 NONCD0003071 NCD986204758 NONCD0001008 NCD046149019 NCD980839757 NONCD0001036 NCD079066833 NCD986171262 NONCD0002195 NCD986190858 NCD053009510 NCD062568035 NCD00604330 NCD00604322 NONCD0001009 NCD054290770 NONCD0001031 CARTERET NC5690308262 NONCD0001298 NONCD0001466 NONCD0003149 NCD980557862 NONCD0001820	CALDWELL INDUSTRIAL SERVICES, INC CHEMICAL COATINGS CROSSROADS OIL DAFCO ABANDONNED TOTES GAMEWELL DRUM SITE HAMMORY/KINCAID FURNITURE HISTRAND CHEMICAL, INC. INDIAN GRAVE GAP DRUM DISPOSAL JOYCETON WATER WORKS WELLS 2 & 9 LENOIR REFINING COMPANY MARSHALL MONEY BUCKET WASHING NEPTCO PLANT OAKHILL PCB RELIANCE UNIVERSAL OF KENTUCKY SINGER CO/FURNITURE DIV 5 6 7 SINGER CO/FURNITURE DIV PLT 1 SINGER CO/FURNITURE DIV PLTS 3 SINGER PLANT #2 THOMASVILLE FURNITURE INDS/LENOIR WIENBERGER PROPERTY ANT USCG FORT MACON STATION ATLANTIC AUTO SALVAGE BEACHVIEW EXXON GALLANT MARITIME GUTHRIE, ERNEST PROPERTY HANKISON INTERNATIONAL	HIGHWAY 301 BYPASS 320 ELIZABETH ST 2698 HICKORY BLVD CRAIG MOUNTAIN ROAD 2961 ROCKY RD HWY 9 APPROX 2 MLS N OF SR 1513 N OF SWANSON RD 263 PENNTON AVE NW HWY 321 NORTH TRC ENV CONSULTANTS SR 1719 1713 MAIN STREET NW 2424 NORWOOD ST-HWY 321S 1409 WEST COLLEGE AVE, SW 904 VIRGINIA STREET VIRGINIA STREET VIRGINIA STREET 315 ELIZABETH ST NW SMOKEY GREEN ROAD FORT MACON ROAD 5871 HWY 70 EAST 2410 ARENDELL ST 293 W BEAUFORT RD EXT 260 UTOPIA DRIVE 199 UTOPIA DR.170 HANKINSON DR	HUDSON HUDSON LENOIR HUDSON GAMEWELL GAMEWELL LENOIR LENOI	NFA NFA Eval. Pending Eval. Pending NFA NFA NFA SPL SPL SPL SPL NFA
NCD079047148 NONCD0001189 NONCD0003071 NCD986204758 NONCD0001008 NCD046149019 NCD980839757 NONCD0001036 NCD079066833 NCD986171262 NONCD0001095 NCD986190858 NCD053009510 NCD062568035 NCD000604330 NCD000604322 NONCD0001009 NCD054290770 NONCD0001031 CARTERET NC5690308262 NONCD0001298 NONCD000149 NCD0980557862 NONCD0001820 NONCD0001820 NONCD0001233	CALDWELL INDUSTRIAL SERVICES, INC CHEMICAL COATINGS CROSSROADS OIL DAFCO ABANDONNED TOTES GAMEWELL DRUM SITE HAMMORY/KINCAID FURNITURE HISTRAND CHEMICAL, INC. INDIAN GRAVE GAP DRUM DISPOSAL JOYCETON WATER WORKS WELLS 2 & 9 LENOIR REFINING COMPANY MARSHALL MONEY BUCKET WASHING NEPTCO PLANT OAKHILL PCB RELIANCE UNIVERSAL OF KENTUCKY SINGER CO/FURNITURE DIV 5 6 7 SINGER CO/FURNITURE DIV PLT 1 SINGER CO/FURNITURE DIV PLTS 3 SINGER PLANT #2 THOMASVILLE FURNITURE INDS/LENOIR WIENBERGER PROPERTY ANT USCG FORT MACON STATION ATLANTIC AUTO SALVAGE BEACHVIEW EXXON GALLANT MARITIME GUTHRIE, ERNEST PROPERTY	HIGHWAY 301 BYPASS 320 ELIZABETH ST 2698 HICKORY BLVD CRAIG MOUNTAIN ROAD 2961 ROCKY RD HWY 9 APPROX 2 MLS N OF SR 1513 N OF SWANSON RD 263 PENNTON AVE NW HWY 321 NORTH TRC ENV CONSULTANTS SR 1719 1713 MAIN STREET NW 2424 NORWOOD ST-HWY 321S 1409 WEST COLLEGE AVE, SW 904 VIRGINIA STREET VIRGINIA STREET 315 ELIZABETH ST NW SMOKEY GREEN ROAD FORT MACON ROAD 5871 HWY 70 EAST 2410 ARENDELL ST 293 W BEAUFORT RD EXT 260 UTOPIA DRIVE	HUDSON HUDSON LENOIR HUDSON GAMEWELL GAMEWELL LENOIR LENOI	NFA NFA Eval Pending Eval Pending NFA NFA SPL SPL SPL SPL SPL NFA
NCD079047148 NONCD0001189 NONCD0003071 NCD986204758 NONCD0001008 NCD046149019 NCD980839757 NONCD0001036 NCD079066833 NCD986171262 NONCD000195 NCD986190858 NCD053009510 NCD062568035 NCD00604330 NCD000604322 NONCD0001009 NCD054290770 NONCD0001031 CARTERET NC5690308262 NONCD0001298 NONCD0001466 NONCD0001466 NONCD0001820 NONCD0001820 NONCD0001820 NONCD0001823 NONCD0001233 NONCD0001233	CALDWELL INDUSTRIAL SERVICES, INC CHEMICAL COATINGS CROSSROADS OIL DAFCO ABANDONNED TOTES GAMEWELL DRUM SITE HAMMORY/KINCAID FURNITURE HISTRAND CHEMICAL, INC. INDIAN GRAVE GAP DRUM DISPOSAL JOYCETON WATER WORKS WELLS 2 & 9 LENOIR REFINING COMPANY MARSHALL MONEY BUCKET WASHING NEPTCO PLANT OAKHILL PCB RELIANCE UNIVERSAL OF KENTUCKY SINGER CO/FURNITURE DIV 95 6 7 SINGER CO/FURNITURE DIV PLT 1 SINGER CO/FURNITURE DIV PLT 3 SINGER PLANT #2 THOMASVILLE FURNITURE INDS/LENOIR WIENBERGER PROPERTY ANT USCG FORT MACON STATION ATLANTIC AUTO SALVAGE BEACHVIEW EXXON GALLANT MARITIME GUTHRIE, ERNEST PROPERTY HANKISON INTERNATIONAL LOFTIN PROPERTY	HIGHWAY 301 BYPASS 320 ELIZABETH ST 2698 HICKORY BLVD CRAIG MOUNTAIN ROAD 2961 ROCKY RD HWY 9 APPROX 2 MLS N OF SR 1513 N OF SWANSON RD 263 PENNTON AVE NW HWY 321 NORTH TRC ENV CONSULTANTS SR 1719 1713 MAIN STREET NW 2424 NORWOOD ST-HWY 321S 1409 WEST COLLEGE AVE, SW 904 VIRGINIA STREET 315 ELIZABETH ST NW SMOKEY GREEN ROAD FORT MACON ROAD 5871 HWY 70 EAST 2410 ARENDELL ST 293 W BEAUFORT RD EXT 260 UTOPIA DRIVE 199 UTOPIA DRIVE 199 UTOPIA DR. 170 HANKINSON DR 2361 LENNOXVILLE RD	HUDSON HUDSON LENOIR HUDSON GAMEWELL GAMEWELL LENOIR LENOI	NFA NFA Eval Pending Eval Pending NFA NFA SPL SPL SPL SPL SPL NFA
NCD079047148 NONCD0001189 NONCD0003071 NCD986204758 NONCD0001008 NCD046149019 NCD980839757 NONCD0001036 NCD079066833 NCD986171262 NONCD000195 NCD986190858 NCD053009510 NCD062568035 NCD00604330 NCD000604322 NONCD0001009 NCD054290770 NONCD0001031 CARTERET NC5690308262 NONCD0001298 NONCD0001466 NONCD0001466 NONCD0001820 NONCD0001820 NONCD0001820 NONCD0001823 NONCD0001233 NONCD0001233	CALDWELL INDUSTRIAL SERVICES, INC CHEMICAL COATINGS CROSSROADS OIL DAFCO ABANDONNED TOTES GAMEWELL DRUM SITE HAMMORY/KINCAID FURNITURE HISTRAND CHEMICAL, INC. INDIAN GRAVE GAP DRUM DISPOSAL JOYCETON WATER WORKS WELLS 2 & 9 LENOIR REFINING COMPANY MARSHALL MONEY BUCKET WASHING NEPTCO PLANT OAKHILL PCB RELIANCE UNIVERSAL OF KENTUCKY SINGER CO/FURNITURE DIV 95 6 7 SINGER CO/FURNITURE DIV PLT 1 SINGER CO/FURNITURE DIV PLTS 3 SINGER PLANT #2 THOMASVILLE FURNITURE INDS/LENOIR WIENBERGER PROPERTY ANT USCG FORT MACON STATION ATLANTIC AUTO SALVAGE BEACHVIEW EXXON GALLANT MARITIME GUTHRIE, ERNEST PROPERTY HANKISON INTERNATIONAL LOFTIN PROPERTY MARSHALLBERG BOAT YARD	HIGHWAY 301 BYPASS 320 ELIZABETH ST 2698 HICKORY BLVD CRAIG MOUNTAIN ROAD 2961 ROCKY RD HWY 9 APPROX 2 MLS N OF SR 1513 N OF SWANSON RD 263 PENNTON AVE NW HWY 321 NORTH TRC ENV CONSULTANTS SR 1719 1713 MAIN STREET NW 2424 NORWOOD ST-HWY 321S 1409 WEST COLLEGE AVE, SW 904 VIRGINIA STREET VIRGINIA STREET 315 ELIZABETH ST NW SMOKEY GREEN ROAD FORT MACON ROAD 5871 HWY 70 EAST 2410 ARENDELL ST 293 W BEAUFORT RD EXT 260 UTOPIA DRIVE 199 UTOPIA DRIVE 199 UTOPIA DR. 170 HANKINSON DR 2361 LENNOXVILLE RD 1290 & 1295 MARSHALLBERG RD	HUDSON HUDSON LENOIR HUDSON GAMEWELL GAMEWELL LENOIR LENOI	NFA NFA Eval Pending Eval Pending NFA NFA SPL SPL SPL SPL SPL NFA

NCD003228087	S&W CHEMICALS, INC.	OLD QUARRY ROAD SE	HICKORY	NFA
NONCD0001806	SHERRILLS FORD RD CONTAMINATION	SHERRILLS FORD ROAD	SHERRILLS FORD	Eval. Pending
NONCD0002470	SHURTAPE TECHNOLOGIES	1620 HIGHLAND AVE., NE	HICKORY	Eval. Pending
NONCD0003106	SIXTEENTH ST PCE TCE	1400 16TH ST NE	HICKORY	Eval. Pending
NCD986166353	SOUTHERN DESK	1720 FIRST AVENUE, SW	HICKORY	NFA
NONCD0002516	SPECTRUM DYED YARNS	422 15TH STREET SW	HICKORY	Eval. Pending
NONCD0002800	SPRINGS ROAD 76	2048 12TH AVE NE	HICKORY	Eval. Pending
NCN000407700	SPRINGS ROAD GO CART TRACK	4254 SPRINGS RD	CONOVER	SPL
NONCD0002524	SPRINGS ROAD SOLVENTS	3360 SPRINGS ROAD NE	HICKORY	NFA
NONCD0002535	STARNES MOBILE HOME	2111 31 ST AVE DR NE	HICKORY	Eval. Pending
NCD003228483	STYLE UPHOLSTERING, INC.	33 23RD AVE NE	HICKORY	NFA
NCD105797922	TECHNIBILT/DIV OF WHITTAKER	EAST PEACE ST	NEWTON	SPL
NCD081332991	TREND LINE FURNITURE CORP.	641 4TH STREET PLACE SW	CONOVER	NFA
	TREND LINE FURNITURE CORP.	W HOLLY ST	MAIDEN	NFA
NCD000648436	USA RESERVE XVIII AIRBORNE CORPS	1500 12TH ST NW	HICKORY	NFA NFA
NC6210021626	WILSON SEPTIC PITS			
NCD986166759	WILSON SEPTIC PITS	SR 1131	HICKORY	SPL
CHATHAM	NAME OF TAXABLE PARTY.	4101 19991 07 0011991	MONGREE	
NONCD0003197	3M MINERAL - MONCURE	4191 HWY 87 SOUTH	MONCURE	Eval. Pending
NCD053488409	ALLIED CHEMICAL CORP/PERFORMANCE FIBE		NEW HILL	Eval. Pending
NONCD0000014	BOISE CASCADE	SR 1916	MONCURE	SPL
NCD000830919	CAROLINA P&L CO. CAPE FEAR STM	SR 1916	MONCURE	NFA
NONCD0001485	CHATHAM MILLS, INC.	480 HILLSBORO STREET	PITTSBORO	SPL
NCD003234879	CHATHAM NOVELTIES COMPANY	S CHATHAM AVE	SILER CITY	NFA
NONCD0001650	DYNEA	790 CORNITH ROAD	MONCURE	Eval. Pending
NCD071581128	HARRELSON RUBBER COMPANY	SOUTH CHATHAM AVENUE	SILER CITY	NFA
NONCD0003116	HART FURNITURE CO	420 E 3RD ST	SILER CITY	Eval. Pending
NONCD0001159	HYDRO TUBE SOUTH	1755 HILLSBORO ST	PITTSBORO	Eval. Pending
NONCD0001362	JAY'S HYDRAULICS (FRMR)	1911 NC HWY 902	PITTSBORO	Eval. Pending
NONCD0001990	LEE PAVING/NCDOT #48	SUGAR LAKE RD. [SR 1714]	GRIFFINS CROSSROA	
NCD049845548	REICHHOLD CHEMICAL, INC.	SR 1916	MONCURE	SPL
NCD053488557	SOUTHERN WOOD PIEDMONT COMPANY	SR 2139	GULF	Voluntary (AA)
NONCD0003052	TOWNSEND & MCCRARY	1101 AND 1200 F THIRD ST	SILER CITY	Eval. Pending
NCD071567259	WEYERHAEUSER CO/MONCURE	STATE ROAD 1916	MONCURE	NFA
NONCD0001110	WOODSON-TENET LABORATORIES	17570 HWY 902	GOLDSTON	NFA
CHEROKEE	WOODSON IENET ENDOIGHTOIGES	175701141502	002201011	
NONCD0001934	BRP US INC (FRMR)	3750 AIRPORT RD	ANDREWS	Eval. Pending
NCD089989917	EMERSON ELECTRIC COMPANY	US 64	MURPHY	Eval. Pending
NCD038551263	TRI-COUNTY COMMUNITY COLLEGE	OFF US 64 E SOUTH OF NC 1	MURPHY	SPL
CHOWAN	INI-COUNTY COMMONITY COLLEGE	OFF US 64 E SOUTH OF NC I	MURPHI	SPL
NONCD0001496	CHOWAN VENEER CO	259 AND 262 COKE AVENUE	EDENITON	Engl Banding
			EDENTON	Eval. Pending
NONCD0002063	EDENTON DYEING & FINISHING (FRMR)	125 DYE PLANT RD SR 119	EDENTON EDENTON	Eval. Pending
NCD980844450	GRAMPION BOAT WORKS			NFA
NONCD0001913	JACK MARSH SPILL	HWY 17 & HWY 37 SO.	EDENTON	NFA
NCN000407197	LEARY BROTHERS STORAGE (FORMER)	VIRGINIA & BROAD STREET	EDENTON	SPL
NONCD0003082	SIMPSON STRONG TIE_FRMR	809 SOUNDSIDE RD	EDENTON	Eval. Pending
NONCD0002968	TOWN OF EDENTON STREET DEPT	120 W HICKS ST	EDENTON	SPL
CLAY				
NONCD0001099	C & L SURPLUS	1868 HWY 64 W	HAYESVILLE	SPL
NC0001402213	ELLIS JUNK YARD	NEEDMORE DRIVE	HAYESVILLE	SPL
CLEVELAND				
NCD981022015	ADYLOTTE, JP ESTATE	SR 2214	EARL	NFA
NONCD0002881	ARDEE/TRANSLITE	639 WASHBURN SWITCH RD	SHELBY	Voluntary (AA)
NCD981022072	BETTIS PROPERTY	% MI. E OF BETTIS RD &	EARL	SPL
NONCD0001414	C&C SCRAP METAL	1538 BETHLEHEM ROAD	KINGS MOUNTAIN	Eval. Pending
NCD981021702	CAMP, LEONARD PROPERTY	SR 2226	EARL	SPL
NCN000404801	CINDERELLA KNITTING MILLS	502 MITCHELL ST	KINGS MOUNTAIN	Eval. Pending
NONCD0003167	CORMETECH, INC.	304 LINWOOD ROAD	KINGS MOUNTAIN	Eval. Pending
NONCD0002996	DICEY MILLS	430 NEISLER ST	SHELBY	Eval. Pending
NONCD0002970		1012 S WASHINGTON ST	SHELBY	Eval. Pending
NCD062566047	FASCO CONTROLS CORPORATION	1100 AIRPORT RD	SHELBY	Voluntary (AA)
	FOOTE MINERAL	OFF SOUTH SERVICE RD	KINGS MTN	NFA
NCD986175651	GLEN RAVEN MILLS	114 RAVEN CIRCLE	KINGS MOUNTAIN	
	J & C DYEING	1000 WEST GROVER STREET	SHELBY	SPL
NONCD0001923	JENKINS FOODS #2	2119 NEW HOUSE ROAD	SHELBY	Eval. Pending
NCD000828244	KINGS MOUNTAIN PILOT CREEK WWTP	ROUTE 74 WEST	KINGS MOUNTAIN	
	KINGS MOUNTAIN SMARTWAY	U.S. 74 AND N.C. 161	KINGS MOUNTAIN	
NCN000407089	L AND R OIL RECOVERY	601 LINEBERGER ST	SHELBY	Eval. Pending
21021000707089	DAME ROLL RECOVERS	OV. EEVEDERGER ST	STILLED I	LVai. Felicing

NONCD0002163	NCDOT ASPHALT SITE #22 (ASPHALT PAVING	HWY74/LONG BRANCH ROAD	SHELBY	Eval. Pending
NONCD0001939	PETRO EXPRESS NO. 56	225 CLEVELAND AVE	KINGS MOUNTAIN	Voluntary (AA)
NONCD0002323	POST ROAD SITE	612 N. POST RD	SHELBY	Eval. Pending
NCD980559983	PPG IND., INC./WKS 52	WASHBURN SWITCH ROAD	SHELBY	SPL
NONCD0001188	SHELBY BODY SHOP	1904 E DIXON BLVD	SHELBY	SPL
NCD986180909	SHELBY DYEING & FINISHING	1038 SAM LATTIMORE ROAD	SHELBY	SPL
NONCD0002778	SHELBY FARMERS MARKET	200 W WARREN ST	SHELBY	Eval. Pending
NONCD0002464	SHELBY ROAD PCE SITE	1505 SHELBY RD	KINGS MOUNTAIN	
NCN000410427	SPECTRUM DYED YARNS	136 PATTERSON RD	KINGS MOUNTAIN	
NCD980558803	SULTZER-RUTI, INC.	HWY 29 NORTH	GROVER	NFA
COLUMBUS	oolilla noi, and	1101 25 1101111		
NCSFN0407144	CARTRETTE FIELD	HWY 401 S	CHADBOURN	NFA
NCN000407241	CHADBOURN BATTERY	US 76/74 & NC 410	CHADBOURN	NFA
NCD986166460	CHADBOURN TIRE FIRE	WILSON, BROWN, 2ND & 3RD	CHADBURN	NFA
NONCD0001538	CONFLANDEY INC.	3620 CHADBOURN HIGHWAY	WHITEVILLE	SPL
NONCD0001611	DIVERSIFIED ENERGY (FORMER COLLIER GAS)		TABOR CITY	Eval. Pending
NCD000605303	FEDERAL PAPER BOARD CO., INC.	865 JOHN L RIEGEL RD	RIEGELWOOD	SPL
NONCD0001726	FLOWLINE CORP.	164 INDUSTRIAL DRIVE	WHITEVILLE	
				Voluntary (AA)
NCD000813600	GA-PACIFIC CORP CHIP-N-SAW	HIGHWAY 74 WEST	WHITEVILLE	NFA
NCD000813543	GA-PACIFIC CORP/PANELBOARD	HIGHWAY US 74-76	WHITEVILLE	NFA
NCD000813667	GA-PACIFIC CORP/PLYWOOD	SR 1436	WHITEVILLE	NFA
NCD047375639	GA-PACIFIC CORP/TIMBER	WEST MAIN STREET	WHITEVILLE	NFA
NCD024459471	GUYTON BATTERY SERVICE	HWY 401 S	CHADBOURN	SPL
NONCD0001942	JR HEATH PROPERTY	2146 OLD STAGE HWY (HWY87)	RIEGELWOOD	Eval. Pending
NCD980557847	KAISER ACME FARMARKET	SR 1870	RIEGELWOOD	SPL
NCD980842470	KAISER FERTILIZER PLANT	INTSEC HWY 87 & SR 1870	RIEGELWOOD	SPL
NCD080891039	LACKEY INDUSTRIES WAREHOUSE	PINE LOG ROAD	WHITEVILLE	NFA
NONCD0002786	METAL RECYCLING SERVICES	5192 JAMES B WHITE HWY	WHITEVILLE	NFA
NONCD0001074	OLD FORD BLDG	FIFTH ST	TABOR CITY	SPL
NCSFN0406906	OLD STAKE ROAD	OLD STAKE ROAD	CHADBOURN	NFA
NONCD0001178	PACKER PROPERTY	US 701 & JEWEL ST	WHITEVILLE	SPL
NONCD0002819	PLANTER'S WAREHOUSE	1007 PIREWAY RD	TABOR CITY	NFA
NONCD0001121	R & R PLATING	OLD WILMINGTON RD	WHITEVILLE	SPL
NONCD0000062	S.R. 1943 BATTERY DUMP	S.R. 1943	NAKINA	NFA
NONCD0002669	STEPHENS TIRE FIRE	6721 CLARENDON CHADBOURN RD	CHADBOURN	Eval. Pending
NCD000828616	USS AGRI-CHEMICALS FARM SERVICE	HWY 701	WHITEVILLE	SPL
NCSFN0406962	VINEGAR HILL LEAD SITE	HWY 701 N	TABOR CITY	NFA
NONCD0000057	WATTS, LEVI PROPERTY	103 FAIRBLUFF ROAD	TABOR CITY	NFA
NONCD0002555	WHITEVILLE BUMPER & GLASS (FORMER)	824 WEST JEFFERSON STREET	WHITEVILLE	SPL
CRAVEN	,			
NONCD0001651	AMERICAN DEVELOPMENT CORP (FRMR)	1456 STATE CAMP RD	VANCEBORO	Eval. Pending
NCD045924065	AMF/HATTERAS YACHTS	110 N GLENBURNIE ROAD	NEW BERN	NFA w/ Restr.
NONCD0001274				
	ANTHONY SCARANO RESIDENCE (DEM-GW SIT)			
NONCD0002780	ANTHONY SCARANO RESIDENCE (DEM-GW SITT APAC-CLARKS ASPHALT PLANT	E)HWY 55 WEST	NEW BERN	Eval. Pending
NONCD0002780 NONCD0001209	APAC-CLARKS ASPHALT PLANT	E)HWY 55 WEST OLD US HWY 70		
NONCD0001209	APAC-CLARKS ASPHALT PLANT APAC-NEW BERN ASPHALT PLANT	E)HWY 55 WEST OLD US HWY 70 510 S GLENBURNIE RD	NEW BERN CLARKS NEW BERN	Eval. Pending NFA NFA
NONCD0001209 NCD003193588	APAC-CLARKS ASPHALT PLANT APAC-NEW BERN ASPHALT PLANT BARBOUR BOAT WORKS, INC.	E)HWY 55 WEST OLD US HWY 70 510 S GLENBURNIE RD 527 TRYON PALACE DR	NEW BERN CLARKS NEW BERN NEW BERN	Eval. Pending NFA NFA Voluntary (AA)
NONCD0001209 NCD003193588 NONCD0002883	APAC-CLARKS ASPHALT PLANT APAC-NEW BERN ASPHALT PLANT	E)HWY 55 WEST OLD US HWY 70 510 S GLENBURNIE RD 527 TRYON PALACE DR 1104 BIDDLE ST	NEW BERN CLARKS NEW BERN NEW BERN NEW BERN	Eval. Pending NFA NFA Voluntary (AA) Eval. Pending
NONCD0001209 NCD003193588 NONCD0002883 NONCD0002906	APAC-CLARKS ASPHALT PLANT APAC-NEW BERN ASPHALT PLANT BARBOUR BOAT WORKS, INC. BIDDLE STREET-1104 BRIDGETON HARBOUR MARINA	E)HWY 55 WEST OLD US HWY 70 510 S GLENBURNIE RD 527 TRYON PALACE DR 1104 BIDDLE ST 1101 NORTH B ST	NEW BERN CLARKS NEW BERN NEW BERN NEW BERN BRIDGETON	Eval. Pending NFA NFA Voluntary (AA) Eval. Pending Eval. Pending
NONCD0001209 NCD003193588 NONCD0002883 NONCD0002906 NCD047371794	APAC-CLARKS ASPHALT PLANT APAC-NEW BERN ASPHALT PLANT BARBOUR BOAT WORKS, INC. BIDDLE STREET-1104 BRIDGETON HARBOUR MARINA COASTAL LUMBER CO	E)HWY 55 WEST OLD US HWY 70 510 S GLENBURNIE RD 527 TRYON PALACE DR 1104 BIDDLE ST 1101 NORTH B ST 934 N CRAVEN ST	NEW BERN CLARKS NEW BERN NEW BERN NEW BERN BRIDGETON NEW BERN	Eval. Pending NFA NFA Voluntary (AA) Eval. Pending Eval. Pending SPL
NONCD0001209 NCD003193588 NONCD0002883 NONCD0002906 NCD047371794 NONCD0001032	APAC-CLARKS ASPHALT PLANT APAC-NEW BERN ASPHALT PLANT BARBOUR BOAT WORKS, INC. BIDDLE STREET-1104 BRIDGETON HARBOUR MARINA COASTAL LUMBER CO COCA COLA BOTTLING WORKS INC	E)HWY 55 WEST OLD US HWY 70 510 S GLENBURNIE RD 527 TRYON PALACE DR 1104 BIDDLE ST 1101 NORTH B ST 934 N CRAVEN ST HIGHWAY 17	NEW BERN CLARKS NEW BERN NEW BERN NEW BERN BRIDGETON NEW BERN NEW BERN NEW BERN	Eval. Pending NFA NFA Voluntary (AA) Eval. Pending Eval. Pending SPL NFA
NONCD0001209 NCD003193588 NONCD0002883 NONCD0002906 NCD047371794 NONCD0001032 NONCD0003114	APAC-CLARKS ASPHALT PLANT APAC-NEW BERN ASPHALT PLANT BARBOUR BOAT WORKS, INC. BIDDLE STREET-1104 BRIDGETON HARBOUR MARINA COASTAL LUMBER CO COCA COLA BOTTLING WORKS INC DL ROGERS CORP	E)HWY 55 WEST OLD US HWY 70 510 S GLENBURNIE RD 527 TRYON PALACE DR 1104 BIDDLE ST 1101 NORTH B ST 934 N CRAVEN ST HIGHWAY 17 1814 NEUSE BLVD	NEW BERN CLARKS NEW BERN NEW BERN NEW BERN BRIDGETON NEW BERN NEW BERN NEW BERN NEW BERN	Eval. Pending NFA NFA Voluntary (AA) Eval. Pending Eval. Pending SPL NFA Eval. Pending
NONCD0001209 NCD003193588 NONCD0002883 NONCD0002906 NCD047371794 NONCD0001032 NONCD0003114 NONCD0001644	APAC-CLARKS ASPHALT PLANT APAC-NEW BERN ASPHALT PLANT BARBOUR BOAT WORKS, INC. BIDDLE STREET-1104 BRIDGETON HARBOUR MARINA COASTAL LUMBER CO COCA COLA BOTTLING WORKS INC DL ROGERS CORP DUNN PROPERTY	E)HWY 55 WEST OLD US HWY 70 510 S GLENBURNIE RD 527 TRYON PALACE DR 1104 BIDDLE ST 1101 NORTH B ST 934 N CRAVEN ST HIGHWAY 17 1814 NEUSE BLVD 240-246 CRAVEN STREET	NEW BERN CLARKS NEW BERN NEW BERN NEW BERN BRIDGETON NEW BERN NEW BERN NEW BERN NEW BERN NEW BERN NEW BERN	Eval. Pending NFA NFA Voluntary (AA) Eval. Pending Eval. Pending SPL NFA Eval. Pending Eval. Pending
NONCD0001209 NCD003193588 NONCD0002883 NONCD0002906 NCD047371794 NONCD0001032 NONCD0003114 NONCD0001644 NCD003201837	APAC-CLARKS ASPHALT PLANT APAC-NEW BERN ASPHALT PLANT BARBOUR BOAT WORKS, INC. BIDDLE STREET-1104 BRIDGETON HARBOUR MARINA COASTAL LUMBER CO COCA COLA BOTTLING WORKS INC DL ROGERS CORP DUNN PROPERTY ENCEE CHEMICAL SALES, INC.	E)HWY 55 WEST OLD US HWY 70 510 S GLENBURNIE RD 527 TRYON PALACE DR 1104 BIDDLE ST 1101 NORTH B ST 934 N CRAVEN ST HIGHWAY 17 1814 NEUSE BLVD 240-246 CRAVEN STREET HWY 17 N	NEW BERN CLARKS NEW BERN NEW BERN NEW BERN BRIDGETON NEW BERN BRIDGETON	Eval. Pending NFA NFA Voluntary (AA) Eval. Pending Eval. Pending SPL NFA Eval. Pending Eval. Pending Eval. Pending Voluntary (AA)
NONCD0001209 NCD003193588 NONCD0002883 NONCD0002906 NCD047371794 NONCD0001032 NONCD0003114 NONCD0001644 NCD003201837 NCD003190584	APAC-CLARKS ASPHALT PLANT APAC-NEW BERN ASPHALT PLANT BARBOUR BOAT WORKS, INC. BIDDLE STREET-1104 BRIDGETON HARBOUR MARINA COASTAL LUMBER CO COCA COLA BOTTLING WORKS INC DL ROGERS CORP DUNN PROPERTY ENCEE CHEMICAL SALES, INC. EVERHART LUMBER COMPANY	E)HWY 55 WEST OLD US HWY 70 510 S GLENBURNIE RD 527 TRYON PALACE DR 1104 BIDDLE ST 1101 NORTH B ST 934 N CRAVEN ST HIGHWAY 17 1814 NEUSE BLVD 240-246 CRAVEN STREET HWY 17 N SR 1117	NEW BERN CLARKS NEW BERN NEW BERN NEW BERN BRIDGETON NEW BERN	Eval. Pending NFA NFA Voluntary (AA) Eval. Pending Eval. Pending SPL NFA Eval. Pending Eval. Pending Eval. Pending Voluntary (AA) NFA
NONCD0001209 NCD003193588 NONCD0002883 NONCD0002906 NCD047371794 NONCD0001032 NONCD0003114 NONCD0001644 NCD003201837 NCD003190584 NONCD0001791	APAC-CLARKS ASPHALT PLANT APAC-NEW BERN ASPHALT PLANT BARBOUR BOAT WORKS, INC. BIDDLE STREET-1104 BRIDGETON HARBOUR MARINA COASTAL LUMBER CO COCA COLA BOTTLING WORKS INC DL ROGERS CORP DUNN PROPERTY ENCEE CHEMICAL SALES, INC. EVERHART LUMBER COMPANY GRAHAM DIXON PROPERTY	E)HWY 55 WEST OLD US HWY 70 510 S GLENBURNIE RD 527 TRYON PALACE DR 1104 BIDDLE ST 1101 NORTH B ST 934 N CRAVEN ST HIGHWAY 17 1814 NEUSE BLVD 240-246 CRAVEN STREET HWY 17 N SR 1117 2100 HIGHWAY 17 NORTH	NEW BERN CLARKS NEW BERN NEW BERN NEW BERN BRIDGETON NEW BERN BRIDGETON NEW BERN BRIDGETON NEW BERN	Eval. Pending NFA NFA Voluntary (AA) Eval. Pending Eval. Pending SPL NFA Eval. Pending Eval. Pending Eval. Pending Voluntary (AA) NFA Eval. Pending
NONCD0001209 NCD003193588 NONCD0002883 NONCD0002906 NCD047371794 NONCD0001032 NONCD0003114 NONCD0001644 NCD003201837 NCD003190584 NONCD0001791 NONCD0001791	APAC-CLARKS ASPHALT PLANT APAC-NEW BERN ASPHALT PLANT BARBOUR BOAT WORKS, INC. BIDDLE STREET-1104 BRIDGETON HARBOUR MARINA COASTAL LUMBER CO COCA COLA BOTTLING WORKS INC DL ROGERS CORP DUNN PROPERTY ENCEE CHEMICAL SALES, INC. EVERHART LUMBER COMPANY GRAHAM DIXON PROPERTY HARRIS TRUCKING EQUIPMENT (FORMER)	E)HWY 55 WEST OLD US HWY 70 510 S GLENBURNIE RD 527 TRYON PALACE DR 1104 BIDDLE ST 1101 NORTH B ST 934 N CRAVEN ST HIGHWAY 17 1814 NEUSE BLVD 240-246 CRAVEN STREET HWY 17 N SR 1117 2100 HIGHWAY 17 NORTH 5000 US HWY 70E	NEW BERN CLARKS NEW BERN NEW BERN NEW BERN BRIDGETON NEW BERN NEW BERN NEW BERN NEW BERN BRIDGETON NEW BERN NEW BERN BRIDGETON NEW BERN	Eval. Pending NFA NFA Voluntary (AA) Eval. Pending Eval. Pending SPL NFA Eval. Pending Eval. Pending Eval. Pending Eval. Pending Eval. Pending Voluntary (AA) NFA Eval. Pending NFA
NONCD0001209 NCD003193588 NONCD0002883 NONCD0002906 NCD047371794 NONCD0001032 NONCD0003114 NONCD0001644 NCD003201837 NCD003190584 NONCD0001791 NONCD0001791 NONCD0001059 NONCD0001828	APAC-CLARKS ASPHALT PLANT APAC-NEW BERN ASPHALT PLANT BARBOUR BOAT WORKS, INC. BIDDLE STREET-1104 BRIDGETON HARBOUR MARINA COASTAL LUMBER CO COCA COLA BOTTLING WORKS INC DL ROGERS CORP DUNN PROPERTY ENCEE CHEMICAL SALES, INC. EVERHART LUMBER COMPANY GRAHAM DIXON PROPERTY HARRIS TRUCKING EQUIPMENT (FORMER) HAVELOCK WASTEWATER TREATMENT	E)HWY 55 WEST OLD US HWY 70 510 S GLENBURNIE RD 527 TRYON PALACE DR 1104 BIDDLE ST 1101 NORTH B ST 934 N CRAVEN ST HIGHWAY 17 1814 NEUSE BLVD 240-246 CRAVEN STREET HWY 17 N SR 1117 2100 HIGHWAY 17 NORTH 5000 US HWY 70E 304 NORTH JACKSON DRIVE	NEW BERN CLARKS NEW BERN NEW BERN NEW BERN BRIDGETON NEW BERN	Eval. Pending NFA NFA Voluntary (AA) Eval. Pending Eval. Pending SPL NFA Eval. Pending Eval. Pending Eval. Pending Eval. Pending Voluntary (AA) NFA Eval. Pending NFA NFA
NONCD0001209 NCD003193588 NONCD0002883 NONCD0002906 NCD047371794 NONCD0001032 NONCD0003114 NONCD0001644 NCD003201837 NCD003190584 NONCD0001791 NONCD0001791 NONCD0001828 NONCD0001191	APAC-CLARKS ASPHALT PLANT APAC-NEW BERN ASPHALT PLANT BARBOUR BOAT WORKS, INC. BIDDLE STREET-1104 BRIDGETON HARBOUR MARINA COASTAL LUMBER CO COCA COLA BOTTLING WORKS INC DL ROGERS CORP DUNN PROPERTY ENCEE CHEMICAL SALES, INC. EVERHART LUMBER COMPANY GRAHAM DIXON PROPERTY HARRIS TRUCKING EQUIPMENT (FORMER) HAVELOCK WASTEWATER TREATMENT MIRACLE WATER REFINERS	E)HWY 55 WEST OLD US HWY 70 510 S GLENBURNIE RD 527 TRYON PALACE DR 1104 BIDDLE ST 1101 NORTH B ST 934 N CRAVEN ST HIGHWAY 17 1814 NEUSE BLVD 240-246 CRAVEN STREET HWY 17 N SR 1117 2100 HIGHWAY 17 NORTH 5000 US HWY 70E 304 NORTH JACKSON DRIVE HWY 70	NEW BERN CLARKS NEW BERN NEW BERN NEW BERN BRIDGETON NEW BERN BRIDGETON NEW BERN NEW BERN NEW BERN NEW BERN HAVELOCK	Eval. Pending NFA NFA Voluntary (AA) Eval. Pending Eval. Pending SPL NFA Eval. Pending Eval. Pending Voluntary (AA) NFA Eval. Pending NFA NFA Eval. Pending NFA NFA NFA Eval. Pending NFA NFA NFA Eval. Pending
NONCD0001209 NCD003193588 NONCD0002883 NONCD0002906 NCD047371794 NONCD0001032 NONCD0003114 NONCD0001644 NCD003201837 NCD003190584 NONCD0001791 NONCD0001791 NONCD0001828 NONCD0001191 NCR000179606	APAC-CLARKS ASPHALT PLANT APAC-NEW BERN ASPHALT PLANT BARBOUR BOAT WORKS, INC. BIDDLE STREET-1104 BRIDGETON HARBOUR MARINA COASTAL LUMBER CO COCA COLA BOTTLING WORKS INC DL ROGERS CORP DUNN PROPERTY ENCEE CHEMICAL SALES, INC. EVERHART LUMBER COMPANY GRAHAM DIXON PROPERTY HARRIS TRUCKING EQUIPMENT (FORMER) HAVELOCK WASTEWATER TREATMENT MIRACLE WATER REFINERS N&B CO TERMINIX	E)HWY 55 WEST OLD US HWY 70 510 S GLENBURNIE RD 527 TRYON PALACE DR 1104 BIDDLE ST 1101 NORTH B ST 934 N CRAVEN ST HIGHWAY 17 1814 NEUSE BLVD 240-246 CRAVEN STREET HWY 17 N SR 1117 2100 HIGHWAY 17 NORTH 5000 US HWY 70E 304 NORTH JACKSON DRIVE HWY 70 2201 E US 70 HWY	NEW BERN CLARKS NEW BERN NEW BERN NEW BERN BRIDGETON NEW BERN NEW BERN NEW BERN NEW BERN NEW BERN BRIDGETON NEW BERN BRIDGETON NEW BERN NEW BERN HOW BERN HOW BERN HOW BERN HOW BERN HAVELOCK JAMES CITY	Eval. Pending NFA NFA Voluntary (AA) Eval. Pending Eval. Pending SPL NFA Eval. Pending Eval. Pending Voluntary (AA) NFA Eval. Pending NFA NFA Eval. Pending NFA NFA Eval. Pending NFA NFA Eval. Pending Eval. Pending Eval. Pending
NONCD0001209 NCD003193588 NONCD0002883 NONCD0002906 NCD047371794 NONCD0001032 NONCD0003114 NONCD0001644 NCD003201837 NCD003190584 NONCD0001791 NONCD0001059 NONCD0001828 NONCD0001191 NCR000179606 NCD986197259	APAC-CLARKS ASPHALT PLANT APAC-NEW BERN ASPHALT PLANT BARBOUR BOAT WORKS, INC. BIDDLE STREET-1104 BRIDGETON HARBOUR MARINA COASTAL LUMBER CO COCA COLA BOTTLING WORKS INC DL ROGERS CORP DUNN PROPERTY ENCEE CHEMICAL SALES, INC. EVERHART LUMBER COMPANY GRAHAM DIXON PROPERTY HARRIS TRUCKING EQUIPMENT (FORMER) HAVELOCK WASTEWATER TREATMENT MIRACLE WATER REFINERS N&B CO TERMINIX NEW BERN COAL GAS PLANT	E)HWY 55 WEST OLD US HWY 70 510 S GLENBURNIE RD 527 TRYON PALACE DR 1104 BIDDLE ST 1101 NORTH B ST 934 N CRAVEN ST HIGHWAY 17 1814 NEUSE BLVD 240-246 CRAVEN STREET HWY 17 N SR 1117 2100 HIGHWAY 17 NORTH 5000 US HWY 70E 304 NORTH JACKSON DRIVE HWY 70 2201 E US 70 HWY 506 TRYON PALACE DRIVE	NEW BERN CLARKS NEW BERN NEW BERN NEW BERN BRIDGETON NEW BERN NEW BERN NEW BERN NEW BERN BRIDGETON NEW BERN BRIDGETON NEW BERN NEW BERN BRIDGETON NEW BERN HAVELOCK JAMES CITY NEW BERN	Eval. Pending NFA NFA Voluntary (AA) Eval. Pending Eval. Pending SPL NFA Eval. Pending Eval. Pending Voluntary (AA) NFA Eval. Pending NFA NFA Eval. Pending NFA NFA Eval. Pending NFA NFA Eval. Pending Eval. Pending Eval. Pending Eval. Pending
NONCD0001209 NCD003193588 NONCD0002883 NONCD0002906 NCD047371794 NONCD0001032 NONCD0003114 NONCD0001644 NCD003201837 NCD003190584 NONCD0001791 NONCD0001791 NONCD0001828 NONCD00011828 NONCD0001191 NCR000179606 NCD986197259 NCD041466806	APAC-CLARKS ASPHALT PLANT APAC-NEW BERN ASPHALT PLANT BARBOUR BOAT WORKS, INC. BIDDLE STREET-1104 BRIDGETON HARBOUR MARINA COASTAL LUMBER CO COCA COLA BOTTLING WORKS INC DL ROGERS CORP DUNN PROPERTY ENCEE CHEMICAL SALES, INC. EVERHART LUMBER COMPANY GRAHAM DIXON PROPERTY HARRIS TRUCKING EQUIPMENT (FORMER) HAVELOCK WASTEWATER TREATMENT MIRACLE WATER REFINERS NÆB CO TERMINIX NEW BERN COAL GAS PLANT PHILLIPS PLATING	E)HWY 55 WEST OLD US HWY 70 510 S GLENBURNIE RD 527 TRYON PALACE DR 1104 BIDDLE ST 1101 NORTH B ST 934 N CRAVEN ST HIGHWAY 17 1814 NEUSE BLVD 240-246 CRAVEN STREET HWY 17 N SR 1117 2100 HIGHWAY 17 NORTH 5000 US HWY 70E 304 NORTH JACKSON DRIVE HWY 70 2201 E US 70 HWY 506 TRYON PALACE DRIVE US 17 HWY NORTH	NEW BERN CLARKS NEW BERN BRIDGETON NEW BERN BRIDGETON NEW BERN BRIDGETON NEW BERN HEW BERN NEW BERN BRIDGETON NEW BERN BRIDGETON	Eval. Pending NFA NFA Voluntary (AA) Eval. Pending Eval. Pending SPL NFA Eval. Pending Eval. Pending Voluntary (AA) NFA Eval. Pending NFA NFA Eval. Pending NFA NFA Eval. Pending Voluntary NFA SPL Eval. Pending SPL
NONCD0001209 NCD003193588 NONCD0002883 NONCD0002906 NCD047371794 NONCD0001032 NONCD0003114 NONCD0001644 NCD03201837 NCD003190584 NONCD0001791 NONCD0001791 NONCD0001191 NCNCD0001199 NONCD0001199 NCR000179606 NCD986197259 NCD041466806 NONCD0001350	APAC-CLARKS ASPHALT PLANT APAC-NEW BERN ASPHALT PLANT BARBOUR BOAT WORKS, INC. BIDDLE STREET-1104 BRIDGETON HARBOUR MARINA COASTAL LUMBER CO COCA COLA BOTTLING WORKS INC DL ROGERS CORP DUNN PROPERTY ENCEE CHEMICAL SALES, INC. EVERHART LUMBER COMPANY GRAHAM DIXON PROPERTY HARRIS TRUCKING EQUIPMENT (FORMER) HAVELOCK WASTEWATER TREATMENT MIRACLE WATER REFINERS N&B CO TERMINIX NEW BERN COAL GAS PLANT PHILLIPS PLATING PHOENIX RECYCLING	E)HWY 55 WEST OLD US HWY 70 510 S GLENBURNIE RD 527 TRYON PALACE DR 1104 BIDDLE ST 1101 NORTH B ST 934 N CRAVEN ST HIGHWAY 17 1814 NEUSE BLVD 240-246 CRAVEN STREET HWY 17 N SR 1117 2100 HIGHWAY 17 NORTH 5000 US HWY 70E 304 NORTH JACKSON DRIVE HWY 70 2201 E US 70 HWY 506 TRYON PALACE DRIVE US 17 HWY NORTH HWY 70 & PINE GROVE RD	NEW BERN CLARKS NEW BERN BRIDGETON NEW BERN BRIDGETON NEW BERN HAVELOCK JAMES CITY NEW BERN BRIDGETON HEW BERN HAVELOCK JAMES CITY NEW BERN BRIDGETON HAVELOCK	Eval. Pending NFA NFA Voluntary (AA) Eval. Pending Eval. Pending SPL NFA Eval. Pending Eval. Pending Voluntary (AA) NFA Eval. Pending NFA NFA NFA Eval. Pending Eval. Pending SPL Eval. Pending Eval. Pending Eval. Pending
NONCD0001209 NCD003193588 NONCD0002883 NONCD0002906 NCD047371794 NONCD0001032 NONCD0003114 NONCD0001644 NCD003201837 NCD003190584 NONCD0001791 NONCD0001791 NONCD0001059 NONCD0001191 NCR000179606 NCD986197259 NCD041466806 NONCD0001350 NCD981929854	APAC-CLARKS ASPHALT PLANT APAC-NEW BERN ASPHALT PLANT BARBOUR BOAT WORKS, INC. BIDDLE STREET-1104 BRIDGETON HARBOUR MARINA COASTAL LUMBER CO COCA COLA BOTTLING WORKS INC DL ROGERS CORP DUNN PROPERTY ENCEE CHEMICAL SALES, INC. EVERHART LUMBER COMPANY GRAHAM DIXON PROPERTY HARRIS TRUCKING EQUIPMENT (FORMER) HAVELOCK WASTEWATER TREATMENT MIRACLE WATER REFINERS N&B CO TERMINIX NEW BERN COAL GAS PLANT PHILLIPS PLATING PHOENIX RECYCLING ROWES CORNER DRUM DUMP	E)HWY 55 WEST OLD US HWY 70 510 S GLENBURNIE RD 527 TRYON PALACE DR 1104 BIDDLE ST 1101 NORTH B ST 934 N CRAVEN ST HIGHWAY 17 1814 NEUSE BLVD 240-246 CRAVEN STREET HWY 17 N SR 1117 2100 HIGHWAY 17 NORTH 5000 US HWY 70E 304 NORTH JACKSON DRIVE HWY 70 2201 E US 70 HWY 506 TRYON PALACE DRIVE US 17 HWY NORTH HWY 70 & PINE GROVE RD SR'S 1615 AND 1617	NEW BERN CLARKS NEW BERN NEW BERN NEW BERN BRIDGETON NEW BERN NEW BERN NEW BERN NEW BERN NEW BERN BRIDGETON NEW BERN BRIDGETON NEW BERN BRIDGETON NEW BERN HAVELOCK JAMES CITY NEW BERN BRIDGETON HAVELOCK ROWES CORNER	Eval. Pending NFA NFA Voluntary (AA) Eval. Pending Eval. Pending SPL NFA Eval. Pending Eval. Pending Voluntary (AA) NFA Eval. Pending NFA NFA Eval. Pending Eval. Pending SPL Eval. Pending Eval. Pending Eval. Pending Eval. Pending Eval. Pending Eval. Pending SPL Eval. Pending NFA
NONCD0001209 NCD003193588 NONCD0002803 NONCD0002906 NCD047371794 NONCD0001032 NONCD0003114 NONCD0001644 NCD003201837 NCD003190584 NONCD0001791 NONCD0001791 NONCD0001828 NONCD0001828 NONCD0001191 NCR00017966 NCD986197259 NCD041466806 NONCD0001350 NCD981929854 NCD003197704	APAC-CLARKS ASPHALT PLANT APAC-NEW BERN ASPHALT PLANT BARBOUR BOAT WORKS, INC. BIDDLE STREET-1104 BRIDGETON HARBOUR MARINA COASTAL LUMBER CO COCA COLA BOTTLING WORKS INC DL ROGERS CORP DUNN PROPERTY ENCEE CHEMICAL SALES, INC. EVERHART LUMBER COMPANY GRAHAM DIXON PROPERTY HARRIS TRUCKING EQUIPMENT (FORMER) HAVELOCK WASTEWATER TREATMENT MIRACLE WATER REFINERS N&B CO TERMINIX NEW BERN COAL GAS PLANT PHILLIPS PLATING PHOENIX RECYCLING ROWES CORNER DRUM DUMP SALT WOOD PRODUCTS, INC.	E)HWY 55 WEST OLD US HWY 70 510 S GLENBURNIE RD 527 TRYON PALACE DR 1104 BIDDLE ST 1101 NORTH B ST 934 N CRAVEN ST HIGHWAY 17 1814 NEUSE BLVD 240-246 CRAVEN STREET HWY 17 N SR 1117 2100 HIGHWAY 17 NORTH 5000 US HWY 70E 304 NORTH JACKSON DRIVE HWY 70 2201 E US 70 HWY 506 TRYON PALACE DRIVE US 17 HWY NORTH HWY 70 & PINE GROVE RD SR'S 1615 AND 1617 11065 OLD HWY 70 W	NEW BERN CLARKS NEW BERN NEW BERN NEW BERN BRIDGETON NEW BERN NEW BERN NEW BERN NEW BERN NEW BERN BRIDGETON NEW BERN BRIDGETON NEW BERN HAVELOCK JAMES CITY NEW BERN BRIDGETON HAVELOCK ROWES CORNER COVE CITY	Eval. Pending NFA NFA Voluntary (AA) Eval. Pending Eval. Pending SPL NFA Eval. Pending Eval. Pending Eval. Pending Voluntary (AA) NFA Eval. Pending NFA NFA Eval. Pending SPL Eval. Pending NFA Eval. Pending NFA Eval. Pending NFA Eval. Pending
NONCD0001209 NCD003193588 NONCD0002883 NONCD0002906 NCD047371794 NONCD0001312 NONCD0003114 NONCD0001644 NCD003201837 NCD003190584 NONCD0001791 NONCD0001791 NONCD0001828 NONCD0001191 NCR000179606 NCD986197259 NCD041466806 NONCD0001350 NCD981929834 NCD003197704 NCD980848840	APAC-CLARKS ASPHALT PLANT APAC-NEW BERN ASPHALT PLANT BARBOUR BOAT WORKS, INC. BIDDLE STREET-1104 BRIDGETON HARBOUR MARINA COASTAL LUMBER CO COCA COLA BOTTLING WORKS INC DL ROGERS CORP DUNN PROPERTY ENCEE CHEMICAL SALES, INC. EVERHART LUMBER COMPANY GRAHAM DIXON PROPERTY HARRIS TRUCKING EQUIPMENT (FORMER) HAVELOCK WASTEWATER TREATMENT MIRACLE WATER REFINERS N&B CO TERMINIX NEW BERN COAL GAS PLANT PHILLIPS PLATING PHOENIX RECYCLING ROWES CORNER DRUM DUMP SALT WOOD PRODUCTS, INC. SCOTT'S CREEK BATTERY SITE	E)HWY 55 WEST OLD US HWY 70 510 S GLENBURNIE RD 527 TRYON PALACE DR 1104 BIDDLE ST 1101 NORTH B ST 934 N CRAVEN ST HIGHWAY 17 1814 NEUSE BLVD 240-246 CRAVEN STREET HWY 17 N SR 1117 2100 HIGHWAY 17 NORTH 5000 US HWY 70E 304 NORTH JACKSON DRIVE HWY 70 2201 E US 70 HWY 506 TRYON PALACE DRIVE US 17 HWY NORTH HWY 70 & PINE GROVE RD SR'S 1615 AND 1617 11065 OLD HWY 70 W 402 HOWELL ROAD	NEW BERN CLARKS NEW BERN NEW BERN NEW BERN BRIDGETON NEW BERN NEW BERN NEW BERN NEW BERN NEW BERN BRIDGETON NEW BERN BRIDGETON NEW BERN HAVELOCK JAMES CITY NEW BERN BRIDGETON HAVELOCK ROWES CORNER COVE CITY NEW BERN	Eval. Pending NFA NFA Voluntary (AA) Eval. Pending Eval. Pending SPL NFA Eval. Pending Eval. Pending Voluntary (AA) NFA Eval. Pending NFA Eval. Pending NFA Eval. Pending Eval. Pending Eval. Pending Eval. Pending Eval. Pending Eval. Pending SPL Eval. Pending NFA
NONCD0001209 NCD003193588 NONCD0002883 NONCD0002906 NCD047371794 NONCD0001312 NONCD0003114 NONCD0001644 NCD003201837 NCD003190584 NONCD0001791 NONCD0001791 NONCD0001828 NONCD0001191 NCR000179606 NCD986197259 NCD041466806 NONCD0001350 NCD98197259 NCD041466806 NONCD0001350 NCD98197254 NCD003197704 NCD980848840 NCD075550517	APAC-CLARKS ASPHALT PLANT APAC-NEW BERN ASPHALT PLANT BARBOUR BOAT WORKS, INC. BIDDLE STREET-1104 BRIDGETON HARBOUR MARINA COASTAL LUMBER CO COCA COLA BOTTLING WORKS INC DL ROGERS CORP DUNN PROPERTY ENCEE CHEMICAL SALES, INC. EVERHART LUMBER COMPANY GRAHAM DIXON PROPERTY HARRIS TRUCKING EQUIPMENT (FORMER) HAVELOCK WASTEWATER TREATMENT MIRACLE WATER REFINERS N&B CO TERMINIX NEW BERN COAL GAS PLANT PHILLIPS PLATING PHOENIX RECYCLING ROWES CORNER DRUM DUMP SALT WOOD PRODUCTS, INC. SCOTT'S CREEK BATTERY SITE SWISS BEAR INC/TEXACO INC.	E)HWY 55 WEST OLD US HWY 70 510 S GLENBURNIE RD 527 TRYON PALACE DR 1104 BIDDLE ST 1101 NORTH B ST 934 N CRAVEN ST HIGHWAY 17 1814 NEUSE BLVD 240-246 CRAVEN STREET HWY 17 N SR 1117 2100 HIGHWAY 17 NORTH 5000 US HWY 70E 304 NORTH JACKSON DRIVE HWY 70 2201 E US 70 HWY 506 TRYON PALACE DRIVE US 17 HWY NORTH HWY 70 & PINE GROVE RD SR'S 1615 AND 1617 11065 OLD HWY 70 W 402 HOWELL ROAD 200-208 E. FRONT ST	NEW BERN CLARKS NEW BERN NEW BERN NEW BERN BRIDGETON NEW BERN NEW BERN NEW BERN NEW BERN BRIDGETON NEW BERN BRIDGETON NEW BERN BRIDGETON NEW BERN BRIDGETON NEW BERN HAVELOCK JAMES CITY NEW BERN BRIDGETON HAVELOCK ROWES CORNER COVE CITY NEW BERN NEW BERN ROWES CORNER COVE CITY NEW BERN NEW BERN NEW BERN	Eval. Pending NFA NFA Voluntary (AA) Eval. Pending Eval. Pending SPL NFA Eval. Pending Eval. Pending Voluntary (AA) NFA Eval. Pending NFA NFA Eval. Pending Eval. Pending SPL Eval. Pending Eval. Pending Eval. Pending SPL Eval. Pending NFA NFA Eval. Pending NFA NFA Eval. Pending NFA NFA Eval. Pending NFA NFA
NONCD0001209 NCD003193588 NONCD0002883 NONCD0002906 NCD047371794 NONCD0001312 NONCD0003114 NONCD0001644 NCD003201837 NCD003190584 NONCD0001791 NONCD0001791 NONCD0001828 NONCD0001191 NCR000179606 NCD986197259 NCD041466806 NONCD0001350 NCD981929834 NCD003197704 NCD980848840	APAC-CLARKS ASPHALT PLANT APAC-NEW BERN ASPHALT PLANT BARBOUR BOAT WORKS, INC. BIDDLE STREET-1104 BRIDGETON HARBOUR MARINA COASTAL LUMBER CO COCA COLA BOTTLING WORKS INC DL ROGERS CORP DUNN PROPERTY ENCEE CHEMICAL SALES, INC. EVERHART LUMBER COMPANY GRAHAM DIXON PROPERTY HARRIS TRUCKING EQUIPMENT (FORMER) HAVELOCK WASTEWATER TREATMENT MIRACLE WATER REFINERS N&B CO TERMINIX NEW BERN COAL GAS PLANT PHILLIPS PLATING PHOENIX RECYCLING ROWES CORNER DRUM DUMP SALT WOOD PRODUCTS, INC. SCOTT'S CREEK BATTERY SITE	E)HWY 55 WEST OLD US HWY 70 510 S GLENBURNIE RD 527 TRYON PALACE DR 1104 BIDDLE ST 1101 NORTH B ST 934 N CRAVEN ST HIGHWAY 17 1814 NEUSE BLVD 240-246 CRAVEN STREET HWY 17 N SR 1117 2100 HIGHWAY 17 NORTH 5000 US HWY 70E 304 NORTH JACKSON DRIVE HWY 70 2201 E US 70 HWY 506 TRYON PALACE DRIVE US 17 HWY NORTH HWY 70 & PINE GROVE RD SR'S 1615 AND 1617 11065 OLD HWY 70 W 402 HOWELL ROAD	NEW BERN CLARKS NEW BERN NEW BERN NEW BERN BRIDGETON NEW BERN NEW BERN NEW BERN NEW BERN NEW BERN BRIDGETON NEW BERN BRIDGETON NEW BERN HAVELOCK JAMES CITY NEW BERN BRIDGETON HAVELOCK ROWES CORNER COVE CITY NEW BERN	Eval. Pending NFA NFA Voluntary (AA) Eval. Pending Eval. Pending SPL NFA Eval. Pending Eval. Pending Voluntary (AA) NFA Eval. Pending NFA Eval. Pending NFA Eval. Pending NFA

NONCD0003061	URETHANE INNOVATORS INC	403 INDUSTRIAL DR	NEW BERN	NFA w/ Restr.
NONCD0001054	WILLIAMS AUTO CENTER	401 D STREET	BRIDGETON	SPL
NONCD0003025	WORLD WOOD PRODUCTS	12045 OLD HWY 70 W	COVE CITY	SPL
CUMBERLAND				
NONCD0003009	A&H CLEANERS	4515 BRAGG BLVD	FAYETTEVILLE	Eval. Pending
NONCD0001131	AMERICAN REFUSE SYSTEMS	MURCHISON RD	FAYETTEVILLE	Eval. Pending
NONCD0001342	BENTON TRUCK SERVICE	EASTERN BLVD.	FAYETTEVILLE	Eval. Pending
NCD981932072	BIDWELL FARM	SR 1609	LINDEN	NFA
NCD041467267	BLACK AND DECKER/GENERAL ELECTRIC	HWY 301 S	FAYETTEVILLE	NFA
NCD003189024	BORDEN CHEMICAL FAYETTEVILLE PLANT	1411 INDUSTRIAL DR	FAYETTEVILLE	Voluntary (AA)
NONCD0003007	BRAGG BLVD SOLVENTS	BRAGG BLVD	FAYETTEVILLE	Eval. Pending
NONCD0001378	BRENDA BAKER PROPERTY	HIGHWAY 301/SR 2243	HOPE MILLS	NFA
NONCD0001849	BRIDGE NO. 116 REPLACEMENT @ CSX RR	HILLSBORO ST	FAYETTEVILLE	Eval. Pending
NONCD0001410	BUTLER WARNER GENERATING PLANT	CLUSTER AVENUE (SR 1723)	FAYETTEVILLE	Eval. Pending
NONCD0001736	CARGILL HEXANE RELEASE	1754 RIVER RD	FAYETTEVILLE	Eval. Pending
NONCD0000023	CAROLINA P&L CO. FAYETTEVILLE	CUMBERLAND RD & OWEN DR	FAYETTEVILLE	SPL
NONCD0001484	CHASON DIESEL INJECTION SERV.	2980 GILLESPIE ST.	FAYETTEVILLE	NFA
NONCD0001240	CHROME-RITE PLATING FACILITY	514 SOUTH EASTERN BLVD	FAYETTEVILLE	Eval. Pending
NCD024548133	CLARKE & PROCTOR TURPENTINE CO.	331-249 WORTH ST	FAYETTEVILLE	NFA
NONCD0001199	COTTON FIRE DEPT	4618 CALICO ST	HOPE MILLS	NFA
NCD980502892	CREEK BRIDGE/BORDEN CHEMICAL	US HWY 24-87 (GROVE ST)	FAYETTEVILLE	SPL
NONCD0001901	CROWN FORD FAYETTEVILLE	256 SWAIN ST	FAYETTEVILLE	Voluntary (AA)
NONCD0001591	DAVID HALL (SZMANSKI) PROPERTY	5035 HADDOCK STREET	FAYETTEVILLE	Eval. Pending
NCD003198934	FASCO INDUSTRIES, INC.	810 GILLESPIE ST	FAYETTEVILLE	NFA
NCD986197341	FAYETTEVILLE COAL GAS/RAY AVE	RAY AVENUE	FAYETTEVILLE	Voluntary (AA)
NCD981928021	HOLLINGSWORTH PROPERTY	307 BROADFOOT AVE	FAYETTEVILLE	NFA
NONCD0001892	ICI/DUPONT	HWY 53 EAST (CEDAR CREEK)	FAYETTEVILLE	SPL
NONCD0001899	INESCO SITE	800 WHITFIELD RD.	FAYETTEVILLE	SPL
NONCD0003162	JUDSON CHURCH ROAD TRUCK REPAIR	520 JUDSON CHURCH RD	FAYETTEVILLE	Eval. Pending
NCD048958615	KELLY-SPRINGFIELD TIRE CO/GOODYEAR	NAVASSA RD	FAYETTEVILLE	SPL
NONCD0001977	LAKE RIM SOLVENTS	RIM ROAD & SANDRA STREET	FAYETTEVILLE	Eval. Pending
NONCD0001667	MCGILL'S MUFFLER SHOP	5860 YADKIN RD	FAYETTEVILLE	Eval. Pending
NCD088563242	MONSANTO COMPANY/ROHM & HAAS	CEDAR CREEK RD	FAYETTEVILLE	SPL
NONCD0002169	NCDOT ASPHALT SITE #47/BARNHILL	936 SHAW MILL RD	FAYETTEVILLE	Eval. Pending
NCD981744717	PARKER FARM	STRICKLAND BRIDGE SR 1403	FAYETTEVILLE	NFA
NONCD0002993	PARKS BLDG SUPPLY/TERMINEX	OWEN DR & ENTERPRISE AVE	FAYETTEVILLE	Eval. Pending
NONCD0003019	PEPSI-COLA	131 PEPSI LANE	FAYETTEVILLE	NFA
NONCD0002909	PLANTERS CHEMICAL	636 ROBESON ST	FAYETTEVILLE	Eval. Pending
NCD040047425	PRILLAMAN CHEMICALS	334 WORTH STREET	FAYETTEVILLE	Voluntary (AA)
NONCD0002345	PUROLATOR PRODUCTS, INC.	3200 NATAL STREET	FAYETTEVILLE	Voluntary (AA)
NONCD0003135	OUALITY CONCRETE	1587 WILMINGTON HWY	FAYETTEVILLE	Eval. Pending
NONCD0002570	SWEETWATER MHP & BOBBY TAYLOR OIL CON		FAYETTEVILLE	SPL
NCD000623199	TEXACO INC/FAYETTEVILLE	992 SHAW MILL RD	FAYETTEVILLE	NFA
NCD986178226	TEXFI INDUSTRIES, INC	601 HOFFER DRIVE	FAYETTEVILLE	SPL
NONCD0003050	VALLEY MOTORS	3203 BRAGG BLVD	FAYETTEVILLE	Eval. Pending
NONCD0002997	VANDER SOUTH 115KV SUBSTN	711 JOHN B CARTER RD	FAYETTEVILLE	Eval. Pending
NONCD0002670	VEMCO MUSIC-LAKE LYNN	3542 GILLESPIE STREET	FAYETTEVILLE	Eval. Pending
NONCD0002970	VETERAN'S PARK	401 BRAGG BLVD	FAYETTEVILLE	NFA
NONCD0002731	WADE-GODWIN LDFL	SISK-CULBRETH RD	WADE	NFA
NONCD0002702	WELLMAN FIBER INDUSTRIES	HWY 53	CEDAR CREEK	Eval. Pending
NCN000407243	WOODYS SALVAGE YARD	4139 CLINTON RD	VANDER	SPL
NONCD0003066	YADKIN RD CIRCLE K	6489 YADKIN RD	FAYETTEVILLE	Eval. Pending
CURRITUCK	I ADMINIAD CHICEE II	one industria		Lvan. r valuag
NONCD0001359	BLUEBIRD #1 MINE	HWY 168	MOYOCK	Eval. Pending
NCD986166726	CURRITUCK PHOSPHORUS	WST SIDE OF MEMORIAL BRDG	POINT HARBOR	
NONCD0003046	MOYOCK MUSCLE	CARATOKE HWY	MOYOCK	Eval. Pending
NONCD0002193	NCDOT-FORMER ASPHALT TEST #37	HWY 158 AT MAIME SR# SIDE ROAD		
NONCD0003176	OCEAN HILL COMMERCIAL SITE	1215 PONTON LN	COROLLA	Eval. Pending
NONCD0003176	POWELL'S POINT REST STOP (FRMR)	8364 CARATOKE HWY	POWELLS POINT	
NONCD0002040	STATE LINE HONDA	134 CARATOKE HWY	MOYOCK	Eval. Pending
NCD980803001	WHALEHEAD BEACH/SUSQUEHONNA CORP	COROLLA DRIVE	COROLLA	NFA
DARE	WILLIAM DEACHSON OF THE COLF	COROLLA DILATE	COROLLA	MA
NC1690308233	CAPE HATTERAS NATIONAL SEASHORE		RODANTHE	NFA
NONCD0001043	CAPE HATTERAS SCHOOL	HIGHWAY 12	BUXTON	NFA
NONCD0001411	CAROLINA TELEPHONE-BUXTON	48161 NC 12 HWY	BUXTON	Eval. Pending
NONCD0001411	DECATUR PARTNERSHIP SITE	1013 US 264/64	MANTEO	NFA
NONCD0002499	KILL DEVIL HILLS AMOCO	US 158 & EDEN ST	KILL DEVIL HILLS	

NONCD0001147	LIGHTHOUSE SERVICE CENTER	HWY 12 & LIGHTHOUSE RD	BUXTON	Eval. Pending
NCD986191799	MANTEO DRUM SITE		MANTEO	NFA
NONCD0002032	MARION KULICK - FORMER CATTLE DIP VAT	JUNIOR ROAD	FRISCO	Eval. Pending
NONCD0001640	NAGS HEAD SHELL	3643 S CROATAN HWY	NAGS HEAD	NFA
NONCD0002130	NCDOT - FORMER ASPHALTIC TESTING SITE 62	OFF DRIFTWOOD DRIVE	MANTEO	Eval. Pending
NCD986171304	OREGON INLET BEACH CONTAINER	AT OREGON INLET		NFA
NONCD0002344	PUGHS CAR CARE CENTER	2209 SOUTH CROATAN HIGHWAY	NAGS HEAD	Eval. Pending
NC6570027460	USAF DARE COUNTY RANGE SEYMOUR	HWY 264		NFA
DAVIDSON				
NONCD0000067	ASTOR DELK		DENTON	NFA
NONCD0001332	BELL RESIDENCE, JOHN	1508WHITEHART SCH.	THOMASVILLE	Eval. Pending
NONCD0001332	BOWERS ESTATE	107 S. URBAN STREET	THOMASVILLE	Eval. Pending
NCD991278581	BURLINGTON FURNITURE/LUMBER PL	US 64 EAST	LEXINGTON	SPL
NC0001763366	BYERLY DRUM	501 & 503 OAK AVENUE	LEXINGTON	NFA
NCSFN0407140	CARDINAL CONTAINER SERVICES	138 WALSER ROAD	LEXINGTON	SPL
NONCD0002963	CARTER LUMBER	747 OLD HARGRAVE RD	LEXINGTON	Eval. Pending
NCD060298809	CLASSIC FURNITURE CORPORATION	ZION CHURCH RD	THOMASVILLE	NFA
NONCD0001552	COUNCIL PLANT 2-DENTON	1156 NORTH MAIN STREET	DENTON	NFA
NONCD0002691	DIAMONDBACK PRODUCTS, INC	40 W 12TH AVE	LEXINGTON	Eval. Pending
NCD039129697	DUPONT EI DE NEMOURS & CO.	ROUTE 8	DENTON	NFA
NONCD0001707	FAMILY BOAT CENTER BADIN LAKE	HWY 49 @ HWY 8	BADIN LAKE	NFA
NCD077827244	FLEET TRANSPORT CO., INC.	1820 S MAIN ST	LEXINGTON	NFA
NONCD0001727	FOAM TECH, INC.	117 CEDAR LANE DRIVE	LEXINGTON	Eval. Pending
NONCD0001202	INGRAM PLYWOOD INC	718 BASSETT DRIVE	THOMASVILLE	Eval. Pending
NCD115990574	JMC PLATING	PROSPECT INDUSTRIAL PARK	LEXINGTON	NFA
NCD986197358	LEXINGTON COAL GAS PLANT	SR 2001-GAS PLANT ROAD	LEXINGTON	Voluntary (AA)
NONCD0001050	LEXINGTON FURNITURE IND. PLNT NO 12	3301 COTTON GROVE LANE	LEXINGTON	SPL
NONCD0001048	LEXINGTON FURNITURE IND. PLNT NO 2	3979 OLD LINWOOD ROAD	LEXINGTON	SPL
NONCD0001049	LEXINGTON FURNITURE IND. PLNT NO 7	178 LFI COMPLEX LANE	LEXINGTON	SPL
NCD000616334	LILLY CO. DRUM RECOND PLANT	TRINITY AVENUE	THOMASVILLE	NFA
NCD003233756	MASONITE CORP. CUSTOM COMPONENT	200 MASON WAY	THOMASVILLE	NFA
NONCD0002136	NCDOT - SITE NO 16 LEXINGTON ASPHALT	CITY DUMP ROAD	LEXINGTON	Eval. Pending
NCD003235066	NEW AGE FURNITURE CO/MILLER TOOL	PROSPECT INDUSTRIAL PARK	LEXINGTON	SPL
NONCD0002303	PIEDMONT METALS	OLD HWY 29	LEXINGTON	Eval. Pending
NCD003216413	RALEIGH ROAD FURNITURE CORP/STANLEY	802 WEST CENTER ROAD	LEXINGTON	SPL
NONCD0001034	SALEM ST RESIDENTIAL DUMP	125 SALEM ST	THOMASVILLE	Eval. Pending
NONCD0002486	SNYDER RESIDENCE, ROY	3142NEW CUT RD.	LEXINGTON	Eval. Pending
NCD077821296	SOUTHERN RESIN/US INDUSTRIES INC	1510 DENTON ROAD	THOMASVILLE	SPL
NCD003214574	SPRUANCE SOUTHERN, INC.	115 E ELLER DR	111031110111111	SPL
NONCD0000084	THERMO PRODUCTS, INC.	800 JONES STREET	DENTON	SPL
NCD077838589	THOMASVILLE FOREST PRODUCTS	CLARKSBURY CHRUCH ROAD	THOMASVILLE	SPL
NONCD0003181	THOMASVILLE PLANT B	310 FISHER FERRY ST	THOMASVILLE	Eval. Pending
NCD982115370	TRIPLE PLATING, INC	27 W MAIN ST	THOMASVILLE	NFA
	IMPLE PLATING, INC	27 W MALIN ST	THOMASVILLE	NFA
NONCD0002123	ERWIN MILLS #3	314 MADI CT	COOLEEMEE	Ford Donation
		314 MAIN ST		Eval. Pending
NONCD0001706	FALLIES DRY CLEANING	SOUTH MAIN ST. @ SALISBURY ST.		Eval. Pending
NONCD0000092	FUNDER AMERICA	200 FUNDER RD	MOCKSVILLE	Voluntary (AA)
NCD981928385	JOHN DEERE TRACTOR	HWY 601 AND SR 1413	MOCKSVILLE	SPL
NONCD0002595	THOMSON CROWN WOOD PRODUUTS	390 BETHAL CHURCH ROAD	MOCKSVILLE	Eval. Pending
NONCD0002856	TOWN OF MOCKSVILLE MAINTENANCE SHOP	337 SANFORD AVE	MOCKSVILLE	NFA
DUPLIN				
NONCD0001595	DEANS PICKLES, FMR CATES	354 N. FAISON AVE.	FAISON	SPL
	FEATHER PROCESSORS, INC	HWY 117 NORTH	ROSE HILL	SPL
NCD000773515	GA-PACIFIC CORP/HDWD SAW	SR 1301	BOWDENS	NFA w/ Restr.
NONCD0001790	GRADY FARM SERVICE	WARREN RD(NCSR 1301)	FAISON	Eval. Pending
NCD000776732	SAFETY-KLEEN CORP 3-031-02	HWY 41W	WALLACE	NFA
NONCD0002543	STEVECOKNIT FABRICS COMPANY	601 WILMINGTON ROAD	WALLACE	SPL
NONCD0001453	WALLACE SOLVENT CONTAMINATION	114 E MAIN ST	WALLACE	Eval. Pending
DURHAM				
NCD084172469	AIRCO INDUSTRIAL GASES	TRIANGLE DRIVE	RTP	NFA
NCD075582197	AMORE/WORTH CHEMICAL	2418 EAST PETTIGREW ST	DURHAM	SPL
NONCD0002094	BEASLEY AVE WELLS	3034-3036 HOLLOWAY STREET	DURHAM	Eval. Pending
NCN000410370	BECKMANN DURHAM SANDEFUR	3333 INDUSTRIAL DRIVE	DURHAM	Eval. Pending
NONCD0001337	BENCHMARK MATERIALS	311 S. PLUM ST	DURHAM	Eval. Pending
NCD047372503	BRENNTAG/SOUTHCHEM	2000 E. PETTIGREW ST.	DURHAM	Eval. Pending
NONCD0001404	BURLINGTON INDUSTRIES (FORMER)	WEST MAIN ST	DURHAM	Eval. Pending
NCD986171072	BURNHAM SERVICE CORP.	3211 MAIMI BOULEVARD	DURHAM	NFA

21072001070714	CARCOURAL DIG	440 CTT T CT	D.::	c.m.r
NCD991278714	CAROCHEM, INC.	540 GULF ST	DURHAM	SPL
NONCD0003133	CHATHAM PLAZA PROPERTIES	1108 E MAIN ST	DURHAM	NFA
NONCD0003138	CLASSIC CLEANERS	5300 N ROXBORO ST	DURHAM	NFA
NONCD0002965	CLASSIC TOYOTA	4513 CHAPEL HILL RD	DURHAM	Eval. Pending
NCD986171064	COLEJON MECHANICS CONTINENTAL FOREST IND/FEDERAL PAPER	3002 BRUNSON ROAD	DURHAM DURHAM	NFA
NCD091568279		923 FRANKLIN STREET		NFA
NCN000410852	DANNY ROBERTS/INTERSTATE BP	2815 WAYCROSS RD	DURHAM	Eval. Pending
NCD080885551	DAUGHERTY CHEMICAL COMPANY	307 WALKER STREET	DURHAM	SPL
NONCD0001639	DUKE MEDICAL CENTER (BELL BUILDING)	TRENT DRIVE HWY 751 GATE 11	DURHAM	Eval. Pending
NCD000813519	DUKE UNIVERSITY		DURHAM	Voluntary (AA)
NCD986171098 NCD986173938	DUKE UNIVERSITY TRANSFORMER STORAGE DURHAM GAS PLANT	TOWERVIEW & WANNAMAKER 812 MALLARD AVENUE	DURHAM DURHAM	NFA
	DURHAM MAIN SUBSTATION	947 WASHINGTON ST	DURHAM	Voluntary (AA) Eval. Pending
NONCD0003194 NONCD0002858				
NONCD0002838 NONCD0001192	DURHAM PUBLIC SERVICE CO PROP (FORMER) EAKES CLEANERS (FORMER)	827 W MORGAN ST	DURHAM DURHAM	Eval. Pending SPL
NCD991278524	ENVIRONMENTAL RECYCLING CO.	1901 PEABODY ST	DURHAM	NFA
	FREUDENBERG NONWOVENS (FRMR)	3440 INDUSTRIAL DR	DURHAM	
NONCD0001341 NCD072018252	GENERAL ELECTRIC CO/MED STEAM TURBIN	OLD RALEIGH RD	DURHAM	Eval. Pending SPL
NCD0/2018232 NCD065655599	GLAXOSMITHKLINE	FIVE MOORE DRIVE	DURHAM	NFA
	GLIDDEN PAINT		DURHAM	NFA
NCD986171080 NONCD0001826	HARRIS SEMICONDUCTOR FACILITY(SEE COM)	2717 WECK DRIVE	RTP	Eval. Pending
NONCD0001843	HERCULES	9 DAVIS DRIVE	DURHAM	SPL
NONCD0001739	HILLS @ SOUTHPOINT LOTS 128 & 129	SOUTH BEND DR	DURHAM	NFA
NCD003198520	HONEYWELL, INC	921 HOLLOWAY STREET	DURHAM	SPL
NONCD0001869	HOOVER ROAD CONTAMINATION	211 SOUTH HOOVER ROAD	DURHAM	SPL
NONCD0001809	HUNT ST CHROMIUM CONTAMINATION	214 AND 216 HUNT ST	DURHAM	Eval. Pending
NCD986215465	IMC USA INC	ONE INNOVATION DR	RTP	Voluntary (AA)
NCD097724009	LIGGETT AND MYERS COMPANY	700 W MAIN ST	DURHAM	NFA
NONCD0002047	MATTHEWS, VC RESIDENCE	3426 HIGHWAY 55	DURHAM	Eval. Pending
NONCD0002047	MCNC	3021 CORNWALLIS ROAD	DURHAM	Eval. Pending
NONCD0002085	MITSUBISHI ELECTRONICS	THREE DIAMOND LANE	DURHAM	Voluntary (AA)
NONCD0003202	N ROXBORO ST PCE	5258 N ROXBORO ST	DURHAM	Eval. Pending
NONCD0003202 NONCD0003108	NC HWY 54 CONTAMINATION	4001 AND 4151 EAST NC HWY 54	DURHAM	Eval. Pending
NONCD0003108	NELLO TEER QUARRY-DENFIELD	5013 DENFIELD ST	DURHAM	Eval. Pending
NONCD0002782	NELLO TEER-CAMDEN AVE	1435 CAMDEN AVE	DURHAM	Eval. Pending
NONCD0002782	NORTHERN TELECOM-CEM.TANK SOLV	4600 EMPEROR BLVD.	MORRISVILLE	Eval. Pending
NONCD0002261	PANTRY 4024	5274 NORTH ROXBORO ROAD	DURHAM	NFA
NONCD0002278	PBM GRAPHICS	4900 PROSPECTUS DRIVE	DURHAM	NFA
NCD003196193	PIFER INDUSTRIES, INC.	2210 E PETTIGREW ST	DURHAM	SPL
NONCD0002321	PONDVIEW LANE	PONDVIEW LANE	DURHAM	Eval. Pending
NONCD0002338	PSNC OPERATIONS AND GARAGE	3001 HARVARD AVENUE	DURHAM	Eval. Pending
NONCD0003107	RIGSBEE AVE CR IN SOIL	730 AND 723 RIGSBEE AVENUE; 62	DURHAM	Eval. Pending
NCD980839716	RIVERDALE HOMES/EARL GETTS	404 RIVERDALE DRIVE	DURHAM	NFA
NONCD0002078	ROCHELLE STREET WELLS	2505 ROCHELLE ST	DURHAM	Eval. Pending
NONCD0002870	RPM NISSAN	3930 CHAPEL HILL BLVD	DURHAM	Eval. Pending
NONCD0002449	SCARBOROUGH & HARGETT FUNERAL HOME		DURHAM	NFA
NCD037160116	SCM-GLIDDEN METAL FINISHERS	2601 WECK DRIVE	RTP	NFA
NCD980503148	SOUTHCHEM LANDFILL	750 EAST MARKHAM AVE	DURHAM	SPL
NONCD0002519	SPEIGHTS AUTO SERVICE CENTER	4723 FAYETTEVILLE ROAD	DURHAM	Eval. Pending
NCD986188878	SUPREME FINISHING	FOUNTAIN STREET	DURHAM	NFA
NONCD0000020	TRIANGLE CHURCH OF CHRIST	STATE ROAD 1110	RTP	NFA
NONCD0002627	TRIANGLE FURNITURE STRIPPING	NC 751 & NC 54	DURHAM	Eval. Pending
NCD980600274	UNION CARBIDE CORP/AGRIC PROD	2 - TW ALEXANDER DR	RTP	NFA
NONCD0003157	UNIVERSITY FORD	601 WILLARD ST	DURHAM	Eval. Pending
NCD980515308	UNIVERSITY OF NC AT CHAPEL HILL	FINLEY GOLF COURSE RD		Eval. Pending
NC6680090002	US EPA TECH CENTER	HIGHWAY 54 & ALEXANDER DR	RTP	NFA
NC9210022787	USA RESERVE XVIII AIRBORNE CORPS	724 FOSTER ST	DURHAM	NFA
NC4210021891	USA RESERVE XVIII AIRBORNE CORPS	1228 CARROLL ST	DURHAM	NFA
NONCD0002693	WAND, JOSEPH PROPERTY	2501 ENGLEWOOD DRIVE	DURHAM	Eval. Pending
NCD001493931	WECK, EDWARD INC.	WECK DR	RTP	Voluntary (AA)
NONCD0002650	WHITNEY ENTERPRISES	CHEEK RD & MIDLAND TERRACE	DURHAM	Eval. Pending
NONCD0002769	WYNNE, MAY PROPERTY (FORMER)	905 DANBURY ST	DURHAM	NFA
EDGECOMBE				
NONCD0001273	ANSELL HEALTHCARE	2906 ANACONDA ROAD	TARBORO	Voluntary (AA)
NONCD0003190	ATLANTIC AVE METALS	1110 ATLANTIC AVE	ROCKY MOUNT	Eval. Pending
NONCD0001310	BAILEY RESIDENCE	2704 ANACONDA ROAD	TARBORO	Eval. Pending
NCD054412283	BLACK & DECKER PLANT (FORMER)	3301 MAIN ST	TARBORO	Voluntary (AA)

NONCD0000046	BRYANT, ROY PROPERTY	SR 1149 & 1006	SHARPSBURG	NFA
NCD980838726	DAVENPORT CREOSOTE	SR 1201	PINETOPS	NFA
NCD095118212	GENERAL FOAM PLASTICS CORPORATION	501 DANIEL ST EXT	TARBORO	NFA
NONCD0001783	GNS EXPRESS MART	1637 BARNES ST		NFA
NONCD0002522	JIFFY MART	1801 N RALEIGH ST	ROCKY MOUNT	SPL
NONCD0001986	LEBANON UNLOADING STATION	VANCE STREET	ROCKY MOUNT	Eval. Pending
NCD003183167	LONG MANUFACTURING	111 FAIRVIEW STREET	TARBORO	SPL
NONCD0002196	NEVAMAR DECORATIVE SURFACES	2901 ANACONDA ROAD	TARBORO	NFA
NONCD0002054	PINETOPS JENKINS CLEANERS	106 S 2 ND ST	PINETOPS	Eval. Pending
NONCD0002319	POLYLOK, INC/WELLINGTON SEARS	3006 ANACONDA RD.	TARBORO	SPL
NONCD0002378	REA CONSTRUCTION-ROCKY MOUNT	SR 1401	ROCKY MOUNT	SPL
NONCD0002405	RIVENBARK RESIDENCE	1831 VANCE ST.	ROCKY MOUNT	Eval. Pending
NCD041466525	ROCKY MOUNT FIBER DUMP	ATLANTIC AVE EXTENSION	ROCKY MOUNT	SPL
NONCD0001386	SUPERIOR ESSEX	2801 ANACONDA RD	TARBORO	Eval. Pending
NCD981932023	TARBORO-EDGECOMBE AIRPORT	HWY 44	TARBORO	SPL
NCD040028011	TRINITY INDUSTRIES, INC.	1529 VANCE ST		NFA
NC8210021624	USA RESERVE XVIII AIRBORNE CORPS WILKINSON PROPERTY BATTERY SITE	804 FAIRVIEW RD		NFA NFA
NCD980842413 FORSYTH	WILKINSON PROPERTY BATTERY SITE	3552 COOL SPRING ROAD	ROCKY MOUNT	NFA
	1400 BLOCK S MADI ST SOLUTIONS	1400 BLOCK CMADICT	TUDICTON CATEM	Earl Beating
NONCD0002964 NONCD0001966	1400 BLOCK S MAIN ST SOLVENTS 28TH STREET TCE CONTAMINATION	1400 BLOCK S MAIN ST 2500 BLOCK OF STOKES AVE	WINSTON-SALEM	
NCD060294139	A CLEANER WORLD	1221 W ACADEMY ST	WINSTON-SALEM WINSTON-SALEM	
NCD080294139 NCD083629196	AMERICAN INKS & COATINGS CORP.	3755 KIMWELL DR	WINSTON-SALEM	
NCD083629196 NCD980844518	AMP INCORPORATED	4798 KINNAMON ROAD	CLEMMONS	Eval. Pending
NCD980844318 NCD041230418	AMP INCORPORATED	3900 REIDSVILLE ROAD	WINSTON-SALEM	•
NONCD0001263	AMP, INC BUILDING 54	6399 AMP DRIVE		Eval. Pending
NONCD0001264	AMP, INC BUILDING 14 AMP, INC. BUILDING 109	3441 MYER LEE DRIVE	WINSTON-SALEM	
NONCD0001207	AMP.INC-BLDG 090	375 W BODENHAMER ST	KERNERSVILLE	
NONCD0002203	ARDMORE COMMONS	1451 EBERT STREET	WINSTON-SALEM	Eval Pending
NCD000276188	BEAUNIT CORP. PRINT PLANT	3801 KIMWELL	WINSTON-SALEM	
NONCD0001133	BOWMAN GRAY-FRIEDBURG CAMPUS	WELFARE ROAD	WINSTON-SALEM	
NONCD0003013	BURK ST SOLVENTS	1020 BURK ST	WINSTON-SALEM	
NONCD0001713	CARDINAL SHOPPING CENTER	2200 W CLEMMONSVILLE RD	WINSTON-SALEM	
NCD980729479	CAROLAWN COMPANY	1426 W MOUNTAIN ST	KERNERSVILLE	
NCD081427890	CAROLINA METALIZING CO., INC.	1925 VARGRAVE STREET	WINSTON-SALEM	
NONCD0001408	CARTER G. WOODSON CHARTER SCHOOL	420 GOLDFLOSS ST	WINSTON-SALEM	
NONCD0002737	CAYUGA ST & N LIBERTY ST PCE	4212 N GLENN AVE	WINSTON-SALEM	
NONCD0001469	CENTRAL PARK-SALEM AVENUE	CITY YARD DR	WINSTON-SALEM	•
NCD991278680	CHEMCRAFT/SADOLIN PAINT PRODUCTS	3950 NEW WALKERTOWN RD	WINSTON-SALEM	
NONCD0001508	CL SMITH PROPERTY	25.11 ACRE TRACT ZIGLAR ROAD	WINSTON-SALEM	
NCD982101966	COLLINGWOOD FURNITURE INDUSTRIES	1665 MARTIN LUTHER KING D	WINSTON-SALEM	
NONCD0002864	CONSIGNMENT FURNITURE	599 S STRATFORD RD	WINSTON-SALEM	
NONCD0003011	DAVIS ACRES LANE	DAVIS ACRES LANE	WINSTON-SALEM	
NCD003213030	DOUGLAS BATTERY MANUFACTURING CO.	500 BATTERY DR	WINSTON-SALEM	•
NONCD0001633	DOWNTOWN DEVELOPMENT PROJECT	FIRST ST @ CHURCH ST @ I-40	WINSTON-SALEM	
NONCD0001634	DOWNTOWN MIDDLE SCHOOL	280 SOUTH LIBERTY STREET	WINSTON-SALEM	Eval. Pending
NONCD0002765	DUDLEY PRODUCTS	1080 OLD GREENSBORO RD		Eval. Pending
NONCD0001035	DUKE ENERGY-WINSTON-SALEM POWER DELIV	ERY1198 SOUTH BROAD STREET	WINSTON-SALEM	
NONCD0002974	EAST 27TH ST METALS CONTAMINATION	740 E 27TH ST	WINSTON-SALEM	Eval. Pending
NONCD0001671	EDWARDS SEAT COVERS - SOLVENT	847 N. LIBERTY STREET	WINSTON-SALEM	Eval. Pending
NONCD0001700	FAIRCHILD INDUSTRIAL PRODUCTS CO.	3920 WESTPOINT BLVD.	WINSTON-SALEM	Voluntary (AA)
NONCD0002933	FAIRCHILD RD SOLVENT-BOWEN BRANCH	1105 FAIRCHILD RD	WINSTON-SALEM	Eval. Pending
NONCD0001987	FAIRWAY ONE STOP NO. 5	1253 N LIBERTY ST	WINSTON-SALEM	
NONCD0001711	FAWLKES, R FENNEL ST.	FENNEL ST.	KERNERSVILLE	
NONCD0000017	FLAKT PRODUCTS	200 LOWERY STREET	WINSTON-SALEM	
NONCD0001720	FLEET SUPPLY COMPANY - NONUST	2744 W. MOUNTAIN ST.	WINSTON-SALEM	
NONCD0001734	FORSYTH PARTNERS - WAUGHTOWN	595 WAUGHTOWN ST.	WINSTON-SALEM	Eval. Pending
NONCD0001749	GARDNER ASPHALT	1664 MARTIN LUTHER KING DR.	WINSTON-SALEM	
NONCD0002793	H&S OIL COMPNAY	5280 HIGHT POINT RD	KERNERSVILLE	
NONCD0002945	HANESBRANDS INDUSTRIAL FACILITY	700 SOUTH STRATFORD RD	WINSTON-SALEM	Eval. Pending
NCD044515211	HAYES-ALBION CORP/BRIGGS-SHAFFNER	3760 KIMWELL DR	WINSTON-SALEM	
NCD003216397	HIGHLAND INDUSTRIES/BURLINGTON IND.	215 DRUMMOND ST/SR 2089	KERNERSVILLE	
NONCD0001868	HOOKER FURNITURE CORP NONUST	210 N. MAIN ST.	KERNERSVILLE	
NONCD0002937	I-40 INDUSTRIAL PARK	1640 LOWERY ST	WINSTON-SALEM	Eval. Pending
NCD003464369	IMC/INTERNATIONAL MINERALS & CHEM	GLEEN AVENUE EXTENSION	WINSTON-SALEM	
NCN000409780	INDUSTRIAL METAL ALLOY	20 E ACADIA AVE	WINSTON-SALEM	
NCD000770487	JOHNSON CONTROLS GLOBE BATTERY	2701 JOHNSON CONTROLS DRIVE	KERNERSVILLE	NFA

21070000000000	TO CONTINUE AND	100 PER PARENT PARENT	HIDIOTONI CATTRA	
NCD986232163 NONCD0003148	JSC GRAPHIC ARTS KIMWELL DR SOLVENT CONTAMINATION	300 PERIMETER BLVD 3803 KIMWELL DR	WINSTON-SALEM WINSTON-SALEM	
NONCD0003148 NONCD0001970	KRISPY KREME	1700 IVY AVENUE	WINSTON-SALEM	
NONCD0002003	LIBERTY GROUP	709 N. MAIN STREET	WINSTON-SALEM	
NONCD0003182	LIBERTY ST METALS	3305 N LIBERY ST	WINSTON-SALEM	
NONCD0002010	LINK ROAD SITE	1725 LINK ROAD	WINSTON-SALEM	Eval. Pending
NCD003233111	MARSH FURNITURE COMPANY	1001 S CENTENNIAL ST	HIGH POINT	Eval. Pending
NONCD0003039	MODERN INFINITI	1500 PETERS CREEK PKWY	WINSTON-SALEM	Eval. Pending
NONCD0002138	NCDOT - SITE #24 RAMEY CONST. ASPHALT	PATTERSON AVE.	WINSTON-SALEM	Eval. Pending
NONCD0002145	NCDOT - SITE #54 THOMPSON ARTHUR ASPHAL		WINSTON-SALEM	
NONCD0002146	NCDOT - SITE #55 PAPCO-SHERRILL ASPHALT	CRAFT DRIVE	WINSTON-SALEM	
NONCD0002134	NCDOT - SITE #9 PAPCO ASPHALT	SR 1120	WINSTON-SALEM	-
NONCD0003076	NORTH LIBERTY ST SOLVENTS 1100 BLK	1100 BLK NORTH LIBERTY ST	WINSTON-SALEM	
NONCD0002218 NONCD0003078	NORTH LIBERTY STREET PROPERTY @ SAMS CONNERTH PATTERSON AVE SOLVENTS 3500 BLK	3591 N PATTERSON AVE	WINSTON-SALEM WINSTON-SALEM	
NONCD0002229	OGBURN DRY CLEANERS (FORMER) ONE HOUR		WINSTON-SALEM	
NONCD0002975	OLD LEXINGTON RD PCE CONTAMINATION	2350-2390 OLD LEXINGTON RD	WINSTON-SALEM	•
NONCD0002246	OVERDALE ROAD TRANSFER STATION (PROPOS		WINSTON-SALEM	
NCN000407491	P&B DISTRIBUTION CHEMICAL FIRE	744 CHATHAM RD	WINSTON-SALEM	NFA
NONCD0001691	PARKWAY SHELL STATION-QUALITY OIL	1630 SILAS CREEK PKWY	WINSTON-SALEM	Eval. Pending
NONCD0001794	PATTERSON AVE SOLVENTS	PATTERSON AVE	WINSTON-SALEM	
NONCD0002285	PENN ENGINEERING	2400 LOWERY STREET	WINSTON-SALEM	
NONCD0002291	PEPSI COLA – WINSTON-SALEM	3425 MYER LEE DRIVE	WINSTON-SALEM	
NONCD0001140	PIEDMONT HAWTHORNE	3817 N LIBERTY ST	WINSTON-SALEM	
NONCD0002328	PRECISION CONCEPTS GROUP	2701 BOULDER PARK COURT	WINSTON-SALEM	
NONCD0002349 NCN000407364	QUALIFIED METAL - OLD WINSTON QUARTER MASTER AUTO DETAIL	950 OLD WINSTON RD. 1239 OLD SALEM RD	WINSTON-SALEM KERNERSVILLE	NFA
NONCD0002353	R. J. REYNOLDS - ARCHER BLDG. 40 - B	1200 MARTIN LUTHER	WINSTON-SALEM	
NONCD0002354	R. J. REYNOLDS - QUALITY BLDG.	100 S. CHESTNUT ST.	WINSTON-SALEM	
NONCD0002926	REICH ST PESTICUE-PAH CONTAMINATION	4000 BLOCK REICH ST	WINSTON-SALEM	
NCD000616466	REYNOLDS RJ TOBACCO COMPANY	5TH ST & PATTERSON AVE	WINSTON-SALEM	
NCD000616474	REYNOLDS RJ TOBACCO COMPANY	7TH ST & LINDEN ST	WINSTON-SALEM	NFA
NCD067441394	RJR ARCHER, INC.	220 EAST POLO ROAD	WINSTON-SALEM	Eval. Pending
NCD044514602	RJR ARCHER, INC.	CUNNINGHAM AVE	WINSTON-SALEM	
NONCD0002431	RUS	3775 INDUSTRIAL DR.	WINSTON-SALEM	
NONCD0002437	SALEM ELECTRIC	801 BETHESDA ROAD	WINSTON-SALEM	
NONCD0002438	SALEM UNIFORM SERVICES FACILITY	4015 NORTH CHERRY STREET	WINSTON-SALEM	
NONCD0002439	SALVAGE BUILDING MATERIALS - SOLVENT	920 N. LIBERTY STREET	WINSTON-SALEM	
NONCD0002442 NONCD0002445	SANDERSON NISSAN-NONUST SANTARO HOT MIX ASPHALT PLANT	3475 MYER LEE DRIVE INTERSECTION OF NC HIGHWAY 66	WINSTON-SALEM KERNERSVILLE	
NCD003231545	SHERWOOD TREATING CO., INC.	1660 SILAS CREEK PKWAY	WINSTON-SALEM	
NONCD0002487	SOMERSET COURT @ UNIVERSITY PLACE	CAMERON AVENUE	WINSTON-SALEM	
NONCD0001130	SOUTH MAIN ST SEWER LINE EXT	4660 FOLLANSBEE RD	WINSTON-SALEM	
NONCD0002935	SPATCO FACILITY	1680 LOWRY ST	WINSTON-SALEM	
NONCD0002513	SPECIAL CHILDREN'S SCHOOL (DUKE POWER)	1480 SOUTH BROAD STREET	WINSTON-SALEM	
NCD024895864	STEWART-WARNER CORP/BASSICK-SACK	2941 INDIANA AVE	WINSTON-SALEM	Voluntary (AA)
NCD053487765	STRATFORD METAL FINISHINGS, INC.	807 S MARSHALL ST	WINSTON-SALEM	
NONCD0000071	STROH BREWERY CO	4000 OLD MILWAUKEE LANE	WINSTON-SALEM	
NCD986176444	STROH/CHITTY FARM	5066 OVERDALE RD	WINSTON-SALEM	
NCD081428104 NCD000006361	SUN CHEM CORPORATION/GPI DIV SUPERIOR ELECTRO FINISHES	2400 OLD LEXINGTON ROAD 115 EAST CORUM ST	WINSTON-SALEM KERNERSVILLE	
NONCD0002580	TANGLEWOOD PARK MAINTENANCE - SOLVEN		CLEMMONS	NFA
NONCD000238	TERMINEX PEST CONTROL	3495 LEO ST	WINSTON-SALEM	
NCD002560159	THIELE-ENGDAHL, INCORPORATED	1100 FAIRCHILD RD	WINSTON-SALEM	
NONCD0002592	THOMASVILLE FURNITURE-WINSTON SALEM		WINSTON-SALEM	
NONCD0002625	TRIAD WAREHOUSE AND COLD STORAGE	829 GRAVES STREET	KERNERSVILLE	
NONCD0002628	TRIANGLE MACHINE & ELECTRONICS	705 N.MAIN STREET	KERNERSVILLE	Eval. Pending
NONCD0002972	TRIUMPH ACTUATION SYSTEMS	4520 HAMPTON RD	CLEMMONS	Eval. Pending
NONCD0002829	TWIN CITY INDUSTRIAL CENTER	800 CHATHAM RD	WINSTON-SALEM	
NCD000813501	UNITED FURNITURE INDUSTRIES	401 W HANES MILL BLVD	WINSTON-SALEM	
NCD053485991	VARCO-PRUDEN BUILDINGS	1140 PERRY RD	KERNERSVILLE	
NONCD0001294 NONCD0002980	WACHOVIA CENTER TOWER WARREN CLEANERS	100 NORTH MAIN 127 CHURCH LANE	WINSTON-SALEM KENERSVILLE	Eval. Pending Eval. Pending
NONCD0002980 NONCD0003089	WEST 7TH ST GROUNDWATER PCE CONTAMINA		WINSTON-SALEM	
NCD000772376	WESTINGHOUSE ELECTRIC/WINSTON-SALEM		WINSTON-SALEM	
NONCD0002738	WILSON PEST CONTROL	401 WEST END BOULEVARD	WINSTON-SALEM	
NONCD0002746	WINSTON-SALEM BUSINESS, INC.	3190 CENTRE PARK BLVD.	WINSTON-SALEM	
	•			

***************************************		DESCRIPTION OF A THE		
NCD986188845	WINSTON-SALEM COAL GAS PLANT NO. 1	BETWEEN EAST 3RD & 4TH	WINSTON-SALEM	
NCD986188852 FRANKLIN	WINSTON-SALEM COAL GAS PLANT NO. 2	HIGH STREET & BRANCH AVE	WINSTON-SALEM	Voluntary (AA)
NONCD0001368	BOSTON GEAR	506 SOUTH BICKETT BOULEVARD	LOUISBURG	Eval. Pending
NONCD0001308	CAROLINA TELEPHONE-TARBORO (SEE COMME		LOUISBURG	Eval. Pending
NONCD000144	DIAZIT COMPANY	US 1	YOUNGSVILLE	SPL
NONCD0002952	ET'S QUICK STOP	5703 NC HWY 96 WEST	YOUNGSVILLE	Eval. Pending
NONCD0002718	HWY 98 DIELDRIN CONTAMINATION	462 HIGHWAY 98 (PO BOX 24)	BUNN	NFA
NONCD0002505	SOUTHERN STATES FR CO	324 S. BICKETT	LOUISBURG	Eval. Pending
NONCD0003045	STERLING COTTON MILL	106 E GREEN ST	FRANKLINTON	Eval. Pending
NONCD0002721	WILDER FARM, GAIL	ROUTE 2. BOX 175	FRANKLINTON	Eval. Pending
GASTON	William Control			
NONCD0003137	ABC TOWING OF THE CAROLINAS	613 E SECOND ST	GASTONIA	Eval. Pending
NONCD0002276	AFFORDABLE AUTO REPAIR	500 W FRANKLIN BLVD	GASTONIA	Eval. Pending
NONCD0002930	ALABAMA AVE PCE	ALABAMA AVE & 11TH ST	BESSEMER CITY	Eval. Pending
NONCD0001243	ALEXIS SOLVENTS	ALEXIS HIGH SHOALS ROAD	ALEXIS	Eval. Pending
NCD000615872	AMP INCORPORATED	1260 SHANNON-BRADLEY RD	GASTONIA	SPL
NCD986175636	ASHE PATTERN SHOP (FORMER)	4411 BEATY ROAD	GASTONIA	SPL
NONCD0001327	BEAM CONSTRUCTION CO	BESS ROAD FACILITY	BESSEMER CITY	Eval. Pending
NCD980559637	BEAUNIT CORP./DYING & FINISHING	LINEBERGER STREET	LOWELL	SPL
NONCD0001335	BELMONT DYERS	18 LINESTONE DRIVE	BELMONT	Eval. Pending
NONCD0001336	BELTEX CORPORATION	345 MCADENVILLE ROAD	BELMONT	Eval. Pending
NONCD0003160	BELTEX MILL	130 PERFORMANCE DR	BELMONT	Eval. Pending
NCD991279126	BESSEMER CITY OAKS CREEK WWTP	SOUTH 11TH STREET EXT.	BESSEMER CITY	NFA
NONCD0001344	BESSEMER CITY ROAD PCE SITE	BESSEMER CITY RD	BESSEMER CITY	Eval. Pending
NONCD0001353	BLANTON WELL PCE SITE	1038 OLD CHURCH ROAD	GASTONIA	Eval. Pending
NCD067435925	BURLINGTON INDUSTRIES, INC.	EAGLE ROAD	CRAMERTON	NFA
NONCD0001457	CARSONS DRY CLEANERS (FORMER)	400 CHESTER AVE JCT WITH RANKI	GASTONIA	Eval. Pending
NONCD0001546	CEDAR GROVE DRIVE SITE	609 CEDAR GROVE DR	GASTONIA	Eval. Pending
NCN000409889	CERTIFIED PLATING	2738 E OZARK PLATING	GASTONIA	Eval. Pending
NONCD0001472	CHAMPION PROPERTIES	1661 FEDERAL AVE	GASTONIA	Eval. Pending
NONCD0001482	CHARLOTTE PAINT COMPANY	1604 LANE ROAD	MT. HOLLY	Eval. Pending
NONCD0001495	CHOICE, USA	809 E. FRANKLIN BLVD	GASTONIA	Eval. Pending
NONCD0001502	CIRCLE K 8379 - SOLVENTS	101 MOUNT HOLLY ROAD	BELMONT	Eval. Pending
NONCD0001506	CITY OF GASTONIA 2ND AVE. PARKING	2ND AVENUE	GASTONIA	Eval. Pending
NONCD0001824	COMPONENT REMANUFACTURING SPECIALIST	S1224 ISLEY DR	GASTONIA	Eval. Pending
NONCD0001553	COUNTY LINE ROAD SOLVENTS	2383 COUNTY LINE ROAD	KINGS MOUNTAIN	Eval. Pending
NCD006556963	CR INDUSTRIES	4328 S YORK HWY	GASTONIA	Eval. Pending
NCD044444735	CROMPTON & KNOWLES CORP.	SPENCER MT RD	LOWELL	SPL
NCS000000478	CROWDERS MOUNTAIN STATE PARK	CROWDERS MOUNTAIN STATE PARK		SPL
NONCD0001584	DALE NORMAN TIRE COMPANY #2	3701 DALLAS-HIGH SHOALS RD	DALLAS	Eval. Pending
NONCD0001585	DALLAS MACHINE COMPANY	610 E. AIRLINE AVE	GASTONIA	NFA
NONCD0001587	DANALEX FACILITY	501 E. ALABAMA AVE	BESSEMER CITY	Eval. Pending
NONCD0001467	DELTA MILLS-FORMER RAGAN LDFL	OATES RD, NEAR HWY 274	GASTONIA	Eval. Pending
NCD062552336	DENNISON MANUFACTURING COMPANY	1640 HARGROVE AVE	GASTONIA	NFA
NONCD0002847	DISTRICT 12 HEADQUARTERS-NCFS	NC 273	MOUNT HOLLY	NFA
NONCD0001621	DIXIE YARNS PIEDMONT	1500 RIVER DR	BELMONT	NFA
NONCD0002824	DUKE ENERGY-ALLEN STEAM	253 PLANT ALLEN RD	BELMONT	Eval. Pending
NONCD0001652	EAGLE PLANT (R.L. STOWE, JPS)	EAGLE MILL RD	CRAMERTON	Eval. Pending
NCN000404461	EIGHTH AVENUE EXT SOLVENTS	EIGHTH AVE EXT	CRAMERTON	Eval. Pending
NCD003150562	FIRESTONE TEXTILES COMPANY	1101 W SECOND AVE	GASTONIA	NFA
NCD986172617	FORBES ROAD WELLS/RAUCH IND	2408 FORBES ROAD	GASTONIA	SPL
NONCD0001045	FREIGHTLINER GASTON COUNTY DEVELOPMENT CORPORATION	1800 N MAIN ST	MT HOLLY	NFA
NONCD0001751			GASTONIA	Eval. Pending
NCD981929300	GASTON COUNTY DRUM	ROBERTS DRIVE	GASTONIA	NFA
NCD991277922 NCD003149291	GASTON COUNTY DYEING MACHINE CO. GASTON COUNTY DYEING MACHINE CO.	200 S MAIN ST HWY 27 EAST	STANLEY MOUNT HOLLY	SPL SPL
NONCD0001752	GASTON COUNTY PUBLIC WORKS - SOLVENTS			Eval. Pending
NONCD0001752 NONCD0001753	GASTON COUNTY PUBLIC WORKS - SOLVENTS	279 W. FRANKLIN BLVD	GASTONIA	Eval. Pending
NCD986188829	GASTONIA COAL GAS PLANT	859-A MARIETTA RD	GASTONIA	Voluntary (AA)
NONCD0001767	GEORGE MATTHEWS PCE SITE	2101 DALLAS/STANLEY HIGHWAY	STANLEY	Eval. Pending
NONCD0001767 NONCD0002841	GOBLE WELL	444 MCGUIRE ST	GASTONIA	Eval. Pending
NONCD0002841 NONCD0001813	HALL WELL	908 PIERCE ROAD	MT. HOLLY	Eval. Pending
NCD986166692	HARWELL ROAD SEPTIC PIT	BEATY AND JOHN D ROADS	GASTONIA	SPL
NONCD0001830	HAWTHORNE ROAD PCE SITE	HAWTHORN AND MILL STREET	BELMONT	Eval. Pending
	HAYS, A DIVISION OF ROMAC	HWY 7	RANLO	NFA
NONCD0001859	HODGSTON TEXTILE CHEMICALS	235 TUCKASEEGEE ROAD	MT. HOLLY	Eval. Pending

NCD054283189	HOOVER MACHINE SHOP	RATCHFORD ROAD	GASTONIA	Voluntary (AA)
NONCD0001880	HUNSUCKER WELL	111 FIELDCREST DRIVE	STANLEY	Eval. Pending
NONCD0001924	JENKINS METAL CORPORATION	936 / 1001 NORTH MARIETTA STRE	GASTONIA	Eval. Pending
NONCD0001950	KEN DUNCAN HEATING & COOLING #2	5002 HICKORY GROVE RD	MT. HOLLY	Eval. Pending
NONCD0001953	KEYSTONE POWDERED METAL COMPANY	100 COMMERCE DRIVE	CHERRYVILLE	Voluntary (AA)
NONCD0001964	KLUTTZ FOUNDRY, FORMER	711 EAST FRANKLIN BLVD	GASTONIA	Eval. Pending
NCD986175628	LEES MOTOR WORKS	4415 BEATY ROAD	GASTONIA	SPL
NONCD0002959	MARVE STITCE CONTAMINATION	908 MARVE ST	GASTONIA	Eval. Pending
NONCD0002048	MAULDIN WELL	310 MITCHELL ST	BELMONT	Eval. Pending
NCD986223170	MCBESS INDUSTRIES	OLD HWY 321	HIGH SHOALS	SPL
NCD085083004	MOORE CO., INC/EASCO HAND TOOLS	ISLEY RD	GASTONIA	NFA
NCD986187110	MORNINGSIDE DRIVE DUMP	MORNINGSIDE DRIVE	MT. HOLLY	NFA
NONCD0003047	MOUNT HOLLY STEAM STATION (FRMR)	599 AMERICAN ST	MOUNT HOLLY	Voluntary (AA)
NONCD0002105	MTE HYDRAULICS	108 CHICKASAW ROAD @ JCT W/ PE	GASTONIA	Eval. Pending
NCD986171379	NEW HAVEN DRIVE TCE	NEW HAVEN DRIVE	GASTONIA	SPL
NONCD0002253	PAINTER WELL	108 BARNES STREET	BELMONT	Eval. Pending
NONCD0002264	PARK STREET SOLVENT SITE	INTERSECTION OF NC 273 AND WIL	BELMONT	Eval. Pending
NONCD0000099	PARTONS MOTOR COMPANY	2800 SOUTH YORK ROAD	GASTONIA	SPL
NCN000409881	PAYNE RD SOLVENTS	105 PAYNE RD	BESSEMER CITY	SPL
NONCD0002298	PHARR YARNS - STERLING	217 STERLING ST	BELMONT	Eval. Pending
NONCD0002299	PHARR YARNS SLUDGE LANDFILL	NEAR INTERSECTION HWY 7 & SR22	MCADENVILLE	Eval. Pending
NONCD0002341	PUBLIC SERVICE CO MARIETTA - SOLVENTS	900 NORTH MARIETTA STREET	GASTONIA	Eval. Pending
NONCD0002351	QUALITY METALS INC.	1111 OATES ROAD	GASTONIA	Eval. Pending
NONCD0002902	R.L. STOWE MILLS (FRMR CHRONICLE MILLS)	96 E CATAWBA ST	BELMONT	Eval. Pending
NONCD0002359	RACHEL STREET PCE SITE	102 RACHEL ST	MT. HOLLY	Eval. Pending
NONCD0002849	RANLO DUMP	RANLO AVE	RANLO	NFA
NONCD0002383	REECE MOSS RESIDENCE	1630 ARMSTRONG FORD RD	BELMONT	Eval. Pending
NCD986182582	RHONE-POULENC (RHODIA)	207 TELEGRAPH ROAD	GASTONIA	Voluntary (AA)
NCD986191807	ROSS ROAD TIRE FIRE	ROSS ROAD	CHERRYVILLE	NFA
NONCD0002443	SANDS & COMPANY - SOLVENTS	3112 NORTHWEST BOULEVARD	GASTONIA	Eval. Pending
NONCD0002927	SELLERS SERVICE STATION	7202 DALLAS CHERRYVILLE HWY	CHERRYVILLE	Eval. Pending
NONCD0002459	SERVCO GASTONIA - SOLVENTS	1612 WEST FRANKLIN BOULEVARD	GASTONIA	Eval. Pending
NONCD0003004	SOUTH GASTON RESIDENTIAL WELL	4804 HEMPHILL RD	GASTONIA	Eval. Pending
NONCD0003032	SOUTH TRENTON STREET SOLVENTS	SOUTH TRENTON STREET	GASTONIA	Eval. Pending
NONCD0002493	SOUTHAMPTON RAQUET CLUB	2813 KENDRICK ROAD	GASTONIA	Eval. Pending
NCD986176480	SOUTHEASTERN ELÈCTRO POLISHING	936 N MARRIETTA ST	GASTONIA	Eval. Pending
NONCD0002899	STATELINE SCRAP METAL	5401 SOUTH YORK HWY	GASTONIA	Eval. Pending
NONCD0002539	STEEL SPECIALITY	5907 WILKINSON BLVD	BELMONT	NFA
NONCD0002579	TALON ZIPPER FACILITY (FORMER)	500 HOVIS ROAD	STANLEY	Eval. Pending
NONCD0001025	TOOMEY PROPERTY	1020 HICKORY GROVE ROAD	SPRINGWOOD	SPL
NONCD0002787	TRAVIS KNITS, INC (AKA MOHICAN MILLS)	1515 WEST ACADEMY ST	CHERRYVILLE	Voluntary (AA)
NONCD0002647	UNION ROAD	122 FAIRSTONE ROAD	GASTONIA	Eval. Pending
NCD003164464	UNIROYAL INC/UNIROYAL CHEMICAL	214 W RUBY AVE	GASTONIA	SPL
NONCD0002877	VIRGINIA AVE PCE CONTAMINATION	8TH ST & VIRGINIA AVE	BESSEMER CITY	Eval. Pending
NCD070626197	WARNER & SWASEY TEX MCH. CO.	HWY 274	BESSEMER CITY	NFA
NONCD0002700	WATSON TRANSPORT WELL	4127 KINGS MOUNTAIN HIGHWAY	BESSEMER CITY	Eval. Pending
NONCD0003180	WEBB METALS	1305 PHILADELPHIA CHURCH RD	DALLAS	Eval. Pending
NONCD0001705	WEST DAVIDSON AVE CONTAMINATION	EDISON DR AND W DAVIDSON AVE	GASTONIA	Eval. Pending
NONCD0002717	WHITINSVILLE SPINNING RING COMPANY	148 BOXWOOD LANE	GASTONIA	Eval. Pending
NONCD0002925	WIX FILTRATION CORP-DIXON PLANT	1525 S MARIETTA ST	GASTONIA	NFA
NONCD0002932	WIX FILTRATION CORP-OZARK PLANT	1301 OZARK AVE	GASTONIA	Eval. Pending
NCD986170678	WOOD ROAD DRUM BURIAL	CIRCLE WOOD RD/SR 2641	GASTONIA	SPL
NONCD0002983	WOODLAWN ST-180 BLOCK SOLVENTS	180 BLOCK WOODLAWN ST	BELMONT	Eval. Pending
NCD986166288	WOODYS TIRE FIRE	HIGHWAY 321	GASTONIA	SPL
GATES				
NCD981015860	CAROLINA ALUMINUM STATE RD 1128 DUMP	SR 1128	EURE	NFA
GRAHAM				
NCD024770125	BURLINGTON FURNITURE	ATOAH STREET	ROBBINSVILLE	SPL
GRANVILLE				
NCD072003635	ATHOL MANUFACTURING COMPANY	C & 22 ND ST	BUTNER	SPL
NCD986180883	CCFC PESTICIDE DISPOSAL	607 HILLSBOROUGH STREET	OXFORD	SPL
NC0001206572	HORSESHOE CREEK ROAD	HORSESHOE CREEK ROAD	CREEDMOOR	NFA
NCD991278870	MEAD CONTAINERS/WEYERHAEUSER PAPER	HWY 56	BUTNER	NFA
NONCD0002154	NCDOT 58	SR 1100 AND 1175	BUTNER	NFA
NONCD0002301	PIEDMONT CIRCUITS	TELECOMM DR.	CREEDMOOR	SPL
NONCD0000025	RANGE ROAD BURN SITE	RANGE ROAD	BUTNER	SPL
NCD091576033	ZAPATA INDS INC/NEWTON INSTRUMENT	111 EAST A ST	BUTNER	NFA

GREENE				
NONCD0001599	A.E. VANDIFORD STORE	NC 903 & ORMANDSVILLE RD	ORMANDSVILLE	
NONCD0001296	H&G PROPERTY #1	202 E RAILROAD ST	WALTSONBURG	Eval. Pending
NONCD0002267	PARKER HANNIFIN CORPORATION	310 KINGOLD BOULEVARD	SNOW HILL	NFA w/ Restr. NFA
NCD981466931 GUILFORD	WGM SAFETY	HIGHWAY 258	SNOW HILL	NFA
NONCD0002817	AGATHA DRIVE	AGATHA DRIVE	STOKESDALE	Eval. Pending
NCD071567374	AGRICO #2/BILL MARTIN LIVESTOCK	408 PATTON AVENUE	GREENSBORO	NFA
NCD024583288	AIR PRODUCTS AND CHEMICALS, INC.	115 SOUTHERN OXYGEN RD	GREENSBORO	NFA
NCD006390561	AKZO NOBLE COATINGS, INC.	1431 PROGRESS ST	HIGH POINT	SPL
NONCD0001910	ALLEN BRADLEY CO	5925 SUMMIT AVE	GREENSBORO	Eval. Pending
NONCD0001252 NCD096160262	AMERICAN COATINGS AMERICAN PETROFINA MKTG	506 A RADAR ROAD 7115 WEST MARKET ST	GREENSBORO GREENSBORO	Eval. Pending NFA
NCD090100202 NCD061793253	AMERICAN PETROPINA NIKTG AME/HATTERAS YACHTS	2100 KIVETT DR	HIGH POINT	NFA
NCD001753233	AMP INCORPORATED	1126 CHURCH ST	GREENSBORO	Eval. Pending
NONCD0001265	AMP, INC. BUILDING 11	1124 N.CHURCH ST.	GREENSBORO	Eval. Pending
NONCD0002025	ANDREA DRIVE CONTAMINATION	101 ANDREA DR	JAMESTOWN	Eval. Pending
NONCD0002989	ANTIQUE WAREHOUSE	1302 AND 1308 W GATE CITY BLVD	GREENSBORO	Eval. Pending
NONCD0001277	APAC-CAROLINA, INC.	DULUTH LOOP ROAD	GREENSBORO	Eval. Pending
NONCD0001283 NONCD0003058	ARATEX SERVICES ARLINGTON STREET CONTAMINATION	509 TEAGUE ST. 1109 ARLINGTON ST	GREENSBORO GREENSBORO	Eval. Pending Eval. Pending
NCD000828814	ASHLAND PETROLEUM COMPANY	6311 BURNT POPLAR ROAD	GREENSBORO	NFA
NONCD0001293	ASSOCIATED MECHANICAL CONTRACTORS	307 SWING ROAD	GREENSBORO	Eval. Pending
NCD060291648	AVERY DENNISON	2305 SOOBAR ST	GREENSBORO	NFA
NONCD0002863	BABY DIAPER SERVICE	1819 SPRING GARDEN ST	GREENSBORO	SPL
NONCD0001318	BARBER PARK	1500 DANS RD.	GREENSBORO	NFA w/ Restr.
NONCD0001351 NONCD0001375	BILLER PROPERTY	S. EUGENE ST.	GREENSBORO HIGH POINT	Eval. Pending
NONCD0001375	BRAYTON INTERNATIONAL - C BRAYTON INTERNATIONAL COLLECTION, INC.	250 E. SWATHMORE AVENUE	HIGH POINT	NFA NFA
NONCD0001377	BREKENWOOD SUBDIVISION	2105 E. BREKENWOOD COURT	PLEASANT GARDS	
NONCD0001383	BRIN MONT CHEMICALS, INC.	3921 SPRING GARDEN ST	GREENSBORO	Eval. Pending
NONCD0003121	BSC HOLDINGS	GUILFORD COLLEGE RD	JAMESTOWN	Eval. Pending
NCD096158696	BURLINGTON INDUSTRIES, INC.	6008 HIGH POINT RD	GREENSBORO	SPL
NONCD0002339	CARDINAL CHEMICAL	4715 GRAFTON RD	GREENSBORO	Eval. Pending
NONCD0000078 NCD980729412	CAROLINA METAL AND ALLOYS CAROLINA TANK CLEANING COMPANY	1016 E. SPRINGFIELD AVENUE 1025 NC HWY 68	HIGH POINT GREENSBORO	SPL SPL
NONCD0002666	CARQUEST RETAIL FACILITY	5307 W MARKET ST	GREENSBORO	Eval. Pending
NCD044513307	CE SMITH CO	3704 OLD BATTLEGROUND RD	GREENSBORO	Eval. Pending
NONCD0000090	CENTRAL TRANSPORT COMPANY		HIGH POINT	NFA
NONCD0000044	CHEMICAL AND SOLVENTS, INC.	2804 PATTERSON STREET	GREENSBORO	SPL
NCD043711977 NONCD0001489	CHEMICAL LEAMAN TANK LINES, INC. CHEMONIC	6600 WEST MARKET STREET 1316 OAKLAND AVENUE	GREENSBORO GREENSBORO	SPL Eval. Pending
NCD061801361	CIBA-GEIGY CORPORATION	410 SWING RD	GREENSBORO	Voluntary (AA)
NONCD0001522	COBLE PROPERTY	2611 HUSBANDS ST	GREENSBORO	Eval. Pending
NONCD0001529	COLORWORKS	3010 EXECUTIVE DR.	GREENSBORO	Eval. Pending
NONCD0001535	COMMUNITY PLUMBING & HEATING	305 SWING ROAD	GREENSBORO	Eval. Pending
NCD980559157	CONE MILLS CORP/PRINT WORKS PL	1800 FAIRVIEW STREET	GREENSBORO	NFA
NCD000776914	CONE MILLS CORP/WHT OAK PLANT	2420 FAIRVIEW STREET	GREENSBORO	NFA
NCD991278169 NONCD0001551	CONVERTERS INK COMPANY COTTON MILL SQUARE - SOLVENTS	SUITE 305 FRIENDSHIP CTR 801 MERRIT DRIVE	GREENSBORO GREENSBORO	NFA Voluntary (AA)
NONCD0001331	CROWN ACURA	3908 W WENDOVER AVE	GREENSBORO	Voluntary (AA)
NONCD0002216	CROWN AUTO DEALERSHIP	3607 W WENDOVER AVE	GREENSBORO	Voluntary (AA)
NONCD0001568	CROWN DODGE - NONUST	3710 W. WENDOVER AVE.	GREENSBORO	NFA
NONCD0001569	CROWN HONDA & CAMCO	3633 W. WENDOVER AVE.	GREENSBORO	Voluntary (AA)
NONCD0001262	CROWN PONTIAC-SOLVENT	3904 W WENDOVER AVE 7209 HWY 158	GREENSBORO	Voluntary (AA)
NONCD0001576 NCD057037780	CULP TICKING CUSTOM FINISHERS, INC.	2213 SHORE ST	STOKESDALE HIGH POINT	Eval. Pending NFA
NCD982117590	CUSTOM PROCESSING AND MANUFACTURING		HIGH POINT	SPL
NONCD0001600	DEPOT	234 E. WASHINGTON STREET	GREENSBORO	Eval. Pending
NCD003214319	DESOTO, INCORPORATED	1025 HOWARD ST	GREENSBORO	NFA
NONCD0001060	DIXIE MACHINE & TOOL CO	2204 PATTERSON ST	GREENSBORO	SPL
NONCD0001616 NONCD0001635	DIXIE SALES AUTO REPAIR - B	327 BATTLEGROUND AVENUE 5644 HORNADAY ROAD	GREENSBORO	Eval. Pending
NCD981861743	DRAPER CORPORATION - NONUST DUKE POWER/GREENSBORO GAS PLANT	320 EAST FRIENDLY AVENUE	GREENSBORO GREENSBORO	Eval. Pending Voluntary (AA)
NCD003230836	DUKE REFINING CORPORATION	2020 JARRELL STREET	HIGH POINT	SPL
NONCD0000063	DUTCH CLEANERS	SOUTH MAIN STREET	HIGH POINT	NFA
NONCD0001649	DWIGGINS PROPERTY, CHRISTOPHER	125 W. LEE STREET	GREENSBORO	Eval. Pending

NONCD0001670	EDMUNDS MANUFACTURING COMPANY	1016 BATTLEGROUND AVE.	GREENSBORO	Eval. Pending
NONCD0003144	ELM ST DCA CONTAMINATION	225 NORTH ELM ST	HIGH POINT	Eval. Pending
NONCD0002903	ENGINEERED CONTROLS INTERNATIONAL	1239 ROCK CREEK DAIRY RD	WHITSETT	Voluntary (AA)
NCD003230083	FANCOURT, W F CO.	408 BANNER AVE	GREENSBORO	NFA
NONCD0003196	FAULKNER'S GULF GREENSBORO	2910 WEST GATE BLVD	GREENSBORO	Eval. Pending
NONCD0002854	FIBER DYNAMICS	200 SOUTH WEST POINT AVE	HIGH POINT	Voluntary (AA)
NONCD0003119	FORWARD HIGH POINT PROPERTY	720 N MAIN ST	HIGH POINT	Eval. Pending
NONCD0001745	GAINES CORPORATION	4001 BATTLEGROUND AVE.	GREENSBORO	Eval. Pending
NONCD0000024 NONCD0003003	GAITHER TRANSOU PROPERTY	1202 GUILFORD COLLEGE RD	GREENSBORO	SPL
NONCD0003003 NONCD0001796	GATE CITY MOTOR COMPANY GREENSBORD AUTO AUCTION, INC.	300 N CHURCH ST 3802 W WENDOVER AVE	GREENSBORO GREENSBORO	Eval. Pending
NONCD0001796 NONCD0001089	GREENSBORO COAL GAS PLANT #1	CHURCH STREET	GREENSBORO	Eval. Pending Voluntary (AA)
NONCD0001089	GREENSBORO, CITY OF - CITY GARAGE - B	401 PATTON AVE.	GREENSBORO	Eval. Pending
NONCD000175	GUARDSMAN CHEMICALS INC	2147 BREVARD RD	HIGH POINT	SPL
NCD053491221	GUARDSMANS CHEMICALS, INC.	2147 BREVARD ST	HIGH POINT	NFA
NONCD0001807	GUILFORD MILLS - FISHMAN SOLVENTS	4925 WEST MARKET STREET	GREENSBORO	Eval. Pending
NONCD0001754	GUILFORD PLATING	3318 N CHURCH ST	GREENSBORO	Eval. Pending
NCD980798870	GUILFORD SPILL	GROOMETOWN ROAD	GREENSBORO	NFA
NCD055550560	GULF ADHESIVES & RESINS/PERKINS	1717 WARD STREET	HIGH POINT	SPL
NCD067437400	GULF OIL CORPORATION	5955 ROCK CREEK DAIRY RD	MCLEANSVILLE	SPL
NONCD0002826	HAMILTON STREET PROPERTY-B	330 N HAMILTON ST	HIGH POINT	Eval. Pending
NONCD0001819	HAMS RESTAURANT - BRASSFIELD SHOPPING	CE	3709-J BATTLEGRO	
GREENSBORO	Eval. Pending			
NONCD0001832	HB FULLER CO.	3005 HOLTS CHAPEL ROAD	GREENSBORO	SPL
NCD986188837	HIGH POINT COAL GAS PLANT	CENTENNIAL ST AND KIVETT DRIVE	HIGH POINT	Voluntary (AA)
NONCD0002809	HIGH POINT ENTERPRISE	210 CHURCH AVE	HIGH POINT	Eval. Pending
NCD051745685	HOLDING POND FOR WASTE/USS	500 BROOME RD	GREENSBORO	SPL
NONCD0001866	HOMETOWN CASH AND CARRY	3011 SPRING GARDEN	GREENSBORO	Eval. Pending
NCD048401087	HOOKER FURNITURE	1212 THROWER ROAD	PLEASANT GARDE	
NCD990715625	HOOVER UNIVERSAL, INC.	1131 BLANDWOOD CIRCLE	HIGH POINT	NFA
NCD980729669 NCD101750305	HUBERT ATKINS PROPERTY #4	ROUTE 9	GREENSBORO	NFA
NONCD0001914	INDUSTRIAL PLASTICS, INC. JACK'S USED AUTO PARTS	CLOVER & MCONNELL ROAD 4907 YANCEYVILLE ROAD	GREENSBORO BROWNS SUMMIT	SPL Fool Donding
NONCD0001914 NONCD0002314	JOHNSON PROPERTY	114 STAGE COACH TRAIL	GREENSBORO	Eval. Pending
NONCD0002314 NONCD0003187	KOURY ENTERPRISES COMPANY LLC	1029 WINSTON ST	GREENSBORO	SPL
NONCD0003187	KURTZ PROPERTY, STEPHEN	7000 KIVETTE HOUSE RD	GIBSONVILLE	Eval. Pending
NONCD0001974	LACY ALLRED FARM SUBDIVISION	ANITA LN.	GREENSBORO	Eval. Pending
NONCD0002001	LEWIS PROPERTY, MAE	7182 SOCKWELL ROAD	ELON COLLEGE	Eval. Pending
NCD003232030	LILLY CO., INC.	1717 ENGLISH ROAD	HIGH POINT	NFA
NONCD0002007	LIMITORQUE FACILITY	7615 BOEING DRIVE	GREENSBORO	NFA
NONCD0002016	LONGVIEW GOLF COURSE	6321 BALLINGER ROAD	GREENSBORO	Eval. Pending
NONCD0000080	LOT #5 TANKS - 3880 IMMANUEL RD	3880 IMMANUEL ROAD	GREENSBORO	NFA
NONCD0002187	LWY GROOMESTOWN ECKERD	3611 GROOMETOWN RD	GREENSBORO	Eval. Pending
NCN000403952	MARKET STREET STORAGE	3939 W MARKET ST	GREENSBORO	Eval. Pending
NCD107885188	MEADOWLARK SOARING SCHOOL	6504 BURLINGTON RD HWY 70	WHITSETT	NFA
NONCD0000027	MEADOWVIEW ROAD	MEADOWVIEW ROAD	GREENSBORO	SPL
NCD053486395	METAL PLATING & FABRICATING INC.	1539 W FAIRFIELD RD	HIGH POINT	NFA
NONCD0002784	MGM TRANSPORT CORP	1264 JACKSON LAKE RD	HIGH POINT	NFA
NCD003215621	MILLER DESK, INC.	1212 LINCOLN DR	HIGH POINT	NFA
NONCD0002622 NONCD0002088	MOCK JUDSON VOEHRINGER MILL MODEL LINEN SERVICE - B	2610 OAKLAND AVE 120 W. LEWIS STREET	GREENSBORO GREENSBORO	Eval. Pending Eval. Pending
NONCD0002088	MODERN GARBAGE SERVICE	4102 W WENDOVER	GREENSBORO	Eval. Pending
NCD990883001	MONARCH FURNITURE CORPORATION	301 SCIENTIFIC ST	JAMESTOWN	SPL
NCD071572036	MORFLEX CHEMICAL CO. INC/PFIZER	2110 HIGH POINT RD	GREENSBORO	NFA
NONCD0002109	MYATT PROPERTY	1822 ENGLISH RD.	HIGH POINT	Eval. Pending
NONCD0002030	MYERS BROTHERS RECYCLING (FORMER)	3303 SPRING GARDEN ST	GREENSBORO	Eval. Pending
NONCD0002114	NAI MAXWELL PROPERTY	612 INDUSTRIAL AVENUE	GREENSBORO	Eval. Pending
NONCD0002120	NATIONS BANK - MACKAY RD.	5013 MACKAY RD.	GREENSBORO	Eval. Pending
NONCD0002135	NCDOT - SITE #10 JAMESTOWN ASPHALT	5730 RIVERDALE DR.	JAMESTOWN	Eval. Pending
NONCD0002139	NCDOT - SITE #25 MARTIN MARIETTA GBORO	825 MARIETTA RD.	GREENSBORO	Eval. Pending
NONCD0002148	NCDOT - SITE #61 NORFOLK SOUTHERN/THOMS	PS1124 S. HOLDEN ROAD	GREENSBORO	Eval. Pending
NONCD0002149	NCDOT - SITE #72 LARCO/SLOAN	1330 OLD JACKSON LAKE ROAD	HIGH POINT	NFA
NONCD0002133	NCDOT - SITE #8 STOKESDALE ASPHALT	6826 US HWY 158	STOKESDALE	Eval. Pending
NONCD0002197	NEW GENERATION YARN	1248 SPRINGWOOD CHURCH RD	GIBSONVILLE	Eval. Pending
NCD980503064	NORTH BUFFALO POLLUTION CONTROL	WHITE STREET	GREENSBORO	NFA
NCD991278839	NORTH STATE CHEMICALS	6211 HUNT RD	PLEASANT GARDE	
NONCD0002231	OHENRY CLEANERS	3210 SUMMIT AVENUE	GREENSBORO	Eval. Pending

31031070000000	OLIO ARIC PROPILOTO	ALSO DE LA CANTE CARDEN	CREENICRORO	***********
NONCD0002236 NONCD0002911	OLYMPIC PRODUCTS ONE HOUR MARTINIZING	4100 PLEASANT GARDEN 2519 HIGH POINT RD	GREENSBORO GREENSBORO	Voluntary (AA) Eval. Pending
NONCD0002911 NONCD0002257	PANEL CONCEPTS	415 WESTCLIFF RD.	GREENSBORO	NFA
NONCD0002286	PARKS SUZUKI/PARKS HOLDINGS	2307 & 2309 N MAIN ST	HIGH POINT	Eval. Pending
NONCD0002999	PARRIS & N MAIN ST SOLVENTS	2300 BLOCK N MAIN STREET	HIGH POINT	SPL
NONCD0002880	PATCHES BODY SHOP	1903 E GREEN ST	HIGH POINT	SPL
NONCD0001937	PATRICIAN FURNITURE-RAVINE	1105-1107 W MARKET CENTER DR	HIGH POINT	NFA w/ Restr.
NCD980503098	PFIZER INC/SKATE STADIUM	4500 BLOCK OF HIGH POINT	GREENSBORO	NFA.
NONCD0002865	PIEDMONT TRIAD AIRPORT-AIR CARGO	6415 AIRPORT PKWY	GREENSBORO	Eval. Pending
NONCD0002313	PITTILLO PROPERTY, C.V B	1007CLEBURNE ST.	GREENSBORO	Eval. Pending
NONCD0002251	PLEASANT GARDEN RD CONTAMINATION	PLEASANT GARDEN RD & LAUREL	PLEASANT GARD	
NCN000410797	PLEASANT GARDEN RD PCE @ 4710	4710 PLEASANT GARDEN RD	PLEASANT GARD	ENEval. Pending
NONCD0001020	PRECISION FABRICS GROUP, INC	301 MEADOWVIEW ROAD	GREENSBORO	Voluntary (AA)
NONCD0002979	PRICE-SMITH PROPERTY	6116 HICKORY CREEK RD	HIGH POINT	Eval. Pending
NCD980557599	PRIVATE FARM	ROUTE 1	STOKESDALE	NFA
NONCD0002332	PROCTOR & GAMBLE - WEIGH SCALES	6200 BRYAN PARK ROAD	BROWNS SUMMIT	F Eval. Pending
NONCD0002336	PROPERTY SHOP OF THE TRIAD, INC.	5443 FERGUSON ROAD	LIBERTY	NFA
NCD003219433	PUGH METAL FINISHING CORP	802 WEST GATE CITY BOULEVARD	GREENSBORO	NFA
NONCD0002355	R. W. MCCOLLUM CO., INC B	107 W. MEADOWVIEW RD.	GREENSBORO	Eval. Pending
NONCD0002479	RAILYARD PARKING LOT	120 BARNHARDT ST	GREENSBORO	Eval. Pending
NONCD0002391	REXAM CORPORATION - B	2619 PHOENIX DRIVE	GREENSBORO	Voluntary (AA)
NCD986180891	ROSS AVENUE PROPERTY	604 ROSS AVENUE	GREENSBORO	NFA
NCD003521960	ROYAL DEVELOPMENT CO., INC.	1417 COURTESY RD	HIGH POINT	NFA
NCD991277898	ROYAL DEVELOPMENT CO., INC.	325 KETTERING DR	HIGH POINT	NFA
NONCD0003139	RTC HILL BLDG	862 N RALEIGH ST	GREENSBORO	Eval. Pending
NONCD0002440	SAM'S MART #788	3101 SUMMIT AVE.	GREENSBORO	Eval. Pending
NCD980600449 NCD980712038	SED, INC. RADAR ROAD	500 RADAR ROAD	GREENSBORO GREENSBORO	SPL SPL
NONCD0002457	SED, INC. SWING COURT SHERFIELD RD WELLS	SWING COURT SHEFIELD ROAD	COLFAX	
NCD071561864	SHERWIN WILLIAMS COMPANY	113 STAGECOACH TRAIL	GREENSBORO	Eval. Pending Eval. Pending
NONCD0003172	SHOWROOM PROPERTIES	S ELM ST & W RUSSELL AVE	HIGH POINT	Eval. Pending
NONCD0002473	SIERRA PROPERTY	725 S. ELM STREET	GREENSBORO	Eval. Pending
NCD980503114	SMITH FARM COLFAX #3	SR 2007	COLFAX	NFA
NONCD0002478	SMITH RESIDENCE, LUCY	215 STAGECOACH TRAIL	GREENSBORO	Eval. Pending
NONCD0002491	SOUTH SEA RATTAN	200 E. SENECA RD.	GREENSBORO	Voluntary (AA)
NONCD0002492	SOUTH SEA RATTAN - FAIRFAX ROAD	1702 & 1708 FAIRFAX ROAD	GREENSBORO	SPL
NCN000410316	SOUTHERN MEADOWS SUBDIVISION	SOUTHERN MEADOWS DRIVE	STOKESDALE	Eval. Pending
NONCD0002501	SOUTHERN PLASTICS ENGINEERING	4643 N.HWY 29	GREENSBORO	Eval. Pending
NONCD0002532	STAPLES, L.P.	105 RAGSDALE RD.	JAMESTOWN	Eval. Pending
NONCD0002534	STARMOUNT CO-GREEN VALLEY RD	702-800 GREEN VALLEY RD	GREENSBORO	Eval. Pending
NONCD0002537	STATE STREET PROPERTIES	STATE ST.	GREENSBORO	NFA
NONCD0001365	STEVECOKNIT FABRICS COMPANY-B	2602 S ELM ST	GREENSBORO	Eval. Pending
NCD003220670	STRANDBERG ENGINEERING LABS	HIGHWAY 73 WEST	GREENSBORO	NFA
NCD024600579	SUPERIOR PRODUCTS COMPANY	4801 BURLINGTON RD	GREENSBORO	SPL
NONCD0002590	THOMAS BUILT BUSES - NONUST	412-RI RIDGEWAY PLACE	HIGH POINT	Eval. Pending
NONCD0002828	TP SHERWOOD LLC PROPERTY	2001 SHERWOOD ST	GREENSBORO	Eval. Pending
NCN000407333	TRIAD USED AUTO SALES	1520 ALAMANCE CHURCH RD	GREENSBORO	SPL
NONCD0002641	TZ OSBORNE WASTEWATER PLANT	HUFFINE MILL RD	GREENSBORO	Eval. Pending
NCD003216959	UNION CAMP CORPORATION	100 RAGSDALE RD	JAMESTOWN	NFA
NCD991278300	UNITED DRUM T/A RELIANCE UNIV.	214 BERKLEY ST	HIGH POINT	SPL Voluntary (AA)
NONCD0002871 NCD061795696	UNITED METAL FINISHING UNITEX CHEMICALS	133 BLUE BELL RD 520 BROOME RD	GREENSBORO GREENSBORO	SPL
NCD081793696 NCD089903983	UNIVAR USA. INC	3600 WEST WENDOVER AVE	GREENSBORO	Eval. Pending
NONCD002655	UNIVERSITY SQUARE	830 WEST MARKET STREET	GREENSBORO	Eval. Pending
NONCD0002658	US AIRWAYS MAINTENANCE HANGAR-B	815 RADAR ROAD	GREENSBORO	Eval. Pending
NC9210021755	USA RESERVE XVIII AIRBORNE CORPS	1120 CHURCH ST	GREENSBORO	NFA
NC3210022486	USA RESERVE XVIII AIRBORNE CORPS	156 PARRIS AVE	HIGH POINT	NFA
NCD041415019	VALSPAR CORPORATION	1647 ENGLISH RD	HIGH POINT	Eval. Pending
NONCD0002667	VALSPAR MIRROR COATINGS	3125 SPRING GARDEN STREET	GREENSBORO	Eval. Pending
NONCD0002680	W & C INVESTMENTS - C	815-825 W GATE CITY BLVD	GREENSBORO	Eval. Pending
NONCD0002684	W.L. AUTO SERVICE	129 MONTLIEU AVENUE	GREENSBORO	Eval. Pending
NONCD0002357	WALKER AVE CURB MARKET (FRMR)	437-441 SPRING GARDEN ST	GREENSBORO	Eval. Pending
NONCD0002694	WAR MEMORIAL STADIUM	510 YANCEYVILLE STREET	GREENSBORO	Eval. Pending
NCD045179504	WESTINGHOUSE ELEC/GREENSBORO	406 BANNER AVE	GREENSBORO	NFA
NONCD0002859	WILCO #301	3610 W WENDOVER AVE	GREENSBORO	Eval. Pending
NCD982156812	WYSONG & MILES	4820 US HWY 29 N	GREENSBORO	Voluntary (AA)
NONCD0001436	YORKSHIRE DRIVE	2100 YORKSHIRE DR	GREENSBORO	Eval. Pending

NONCD0001007	ZIMMERMAN AND ASSOCIATES	5512 WEST MARKET STREET	GREENSBORO	NFA
HALIFAX				
NONCD0002916	COASTAL LUMBER	1772 TRUEBLOOD RD	WELDON	Eval. Pending
NONCD0001071	DOE-SPUN	GIBBS AVE	HOLLISTER	NFA
NONCD0001666 NONCD0001682	ECKERD DRUG STORE	1845 E. 10 TH STREET SR 1615	ROANOKE RAPIDS	
NCD067187302	ENDERS RESIDENCE, FRANK FULFLEX	500 AIR BOSS PKWY	DARLINGTON SCOTLAND NECK	Eval. Pending
NCSFN0406953	G&B/FARMER PROPERTY	DOUG HILL FARM RD (SR 1100)	SCOTLAND NECK	
NCD000773507	GA-PACIFIC CORP/HDWD SAW	S DENNIS ST EXTENSION	ENFIELD NECK	NFA w/ Restr.
NCD000773499	GA-PACIFIC CORP/TIMBER	SOUTH DENNIS STREET EXT.	ENFIELD	NFA W Kesu.
NCD980483275	HELENA CHEMICAL COMPANY	DENNIS STREET EXTENSION	ENFIELD	SPL
NCD000645705	KENNAMETAL, INC.	BECKER INDUSTRIAL PARK	ROANOKE RAPIDS	
NCD057248759	PATCH RUBBER POND	GRACE BOULEVARD	ROANOKE RAPIDS	
NONCD0002855	PATTERSON PROPERTY	900 JEFFERSON ST	ROANOKE RAPIDS	
NCD980602163	PCB SPILLS	210 MILES OF NC HIGHWAY	ROANOKE RAPIDS	
NONCD0002350	QUALITY FOREST PRODUCTS	HWY 301	ENFIELD	Voluntary (AA)
NCD062664883	REINCO CHEMICAL COMPANY	EAST 11 ST	ROANOKE RAPIDS	
NONCD0003156	ROSEMARY COMPLEX	1200 HENRY ST	ROANOKE RAPIDS	Eval. Pending
NONCD0001248	UNITED SALVAGE	BUTTERCUP LANE	ROANOKE RAPIDS	SPL
NONCD0002124	WELDON MILL (FRMR)	E 11TH ST & SYCAMORE ST	WELDON	SPL
NONCD0002706	WEST SIDE FOOD MART (FORMER)	GLENVIEW RD	ENFIELD	Eval. Pending
HARNETT				
NONCD0002367	BETSY JOHNSON REGIONAL HOSPITAL	800 TILGHMAN DR	DUNN	Eval. Pending
NONCD0003097	CFI READY MIX_FRMR	306 E MCNEIL ST	LILLINGTON	Eval. Pending
NCD986188498	DURA-BUILT ENGINES CO	OFF HWY 55	COATS	NFA
NONCD0001683	ENERGY CONVERSION SYSTEMS	1 MORGANITE DRIVE	DUNN	Voluntary (AA)
NONCD0001687	ERWIN MILLS/BURLINGTON IND.	SOUTH BURLINGTON ST.	ERWIN	Eval. Pending
NONCD0001010	HARDEE SEPTAGE FARM	MITCHELL RD	BUIES CREEK	NFA
NCD981027915	J STREET FLYASH DISPOSAL SITE	SR 1769	ERWIN	SPL
NONCD0001093	KIDDE FIRE FIGHTING	141 JUNNY RD	ANGIER	NFA SPL
NCD981863814	LANCASTER PLATING	802 EDWARDS ROAD	LILLINGTON	
NONCD0002165 NONCD0001425	NCDOT ASPHALT SITE #32/JOHNSON BROS PETERBILT OF DUNN "A" PARCEL	P.O. BOX 415 1185 SADLER RD	LILLINGTON DUNN	Eval. Pending
NONCD0001423	PETERBILT OF DUNN "B" PARCEL	1365 SADLER RD	DUNN	Voluntary (AA) Eval. Pending
NONCD0001419	POPE PROPERTY	800 S WILSON AVE	DUNN	SPL
NONCD0003105	SAAB BARRACUDA FACILITY	608 E MCNEIL ST	LILLINGTON	SPL
HAYWOOD		OUD E MONETO		
NC0000195701	A.C. LAWRENCE LEATHER CO	100 WEST MAIN STREET	HAZELWOOD	NFA
NCD986171445	BENFIELD CHEMICALS	OLD CANTON CLYDE HWY	CANTON	SPL
NCD986188001	CHAMPION INTERNATIONAL LANDFILL NO 1	SR 1571 & 1573	CANTON	SPL
NCD003148889	CHAMPION INTERNATIONAL CANTON MILL	NEWFOUND STREET	CANTON	SPL
NCD986188019	CHAMPION LANDFILL NO 2	SR 1539	CANTON	SPL
NCD986188027	CHAMPION LANDFILL NO 3	SR 1550 I40	CANTON	SPL
NONCD0001473	CHAMPION-PIGEON RIVER SEEP	CANTON MILL	CANTON	Eval. Pending
NONCD0000059	DAYCO COCHRAN LANDFILL	RT 1 HYATT CREEK ROAD	WAYNESVILLE	SPL
NCD003148798	DAYCO CORP	BALSAM RD	WAYNESVILLE	SPL
NCD982119463	DAYCO LANDFILL CRYME COVE ROAD	SR 1134	WAYNESVILLE	SPL
NONCD0002956	FIE TOP ROAD SALT SITE	FIE TOP RD	MAGGIE VALLEY	-
NCD081333858	HOLSTON ENERGY INC/HOLSTON FUEL	19119 GREAT SMOKEY MTN EXPWAY		NFA
NONCD0000096	MASON DRUM STORAGE	42 FIBERVILLE STREET	CANTON	SPL
NONCD0002262	PANTRY 421 FORMER	P. O. BOX 1410	CANTON	Eval. Pending
NCD024852675	SCHULHOFFER JUNKYARD	HOWELL MILL ROAD	WAYNESVILLE	Eval. Pending
NONCD0002469 NCD986231520	WR BOYD INVESTMENTS ZOE LABS	90 HOWELL MILL RD HIGHWAY 19/23	WAYNESVILLE CANTON	Eval. Pending NFA
HENDERSON	ZUE LABS	HIGHWAT 19/25	CANTON	NFA
NONCD0002569	ARVIN MERITOR, INC	1000 ROCKWELL DR	FLETCHER	Eval. Pending
NCD024617524	BELDING CORTICELLI THREAD CO.	US 64 W	HENDERSONVILLE	
	CAROLINA LOG BLDGS, INC.	HOWARD GAP RD	FLETCHER	NFA
	CHRISMAN'S GARAGE	6352 B HENDERSONVILLE ROAD	FLETCHER	Eval. Pending
NCD003150539	CRANSTON PRINT WORKS COMPANY	US 25	FLETCHER	NFA
NONCD0001603	DIAMOND BRAND CANVAS PRODUCTS	HIGHWAY 25	NAPLES	Eval. Pending
NONCD0001663	EATON FACILITY (FORMER)	LANE CREEK INDUSTRIAL PK.		Eval. Pending
NCD003155405	FEDERAL PAPER BOARD CO., INC.	200 TABOR RD, SR 1809	EAST FLAT ROCK	
NONCD0001722	FLETCHER PUBLIC WORKS SITE	21 HOWARD GAP RD.	FLETCHER	Eval. Pending
	HIGHWAY 26 EAST WEIGHT STATION	HIGHWAY 26 EAST 15 MILE MARK		Eval. Pending
	HOOPERS CREEK ROAD VOCS	HOOPERS CREEK ROAD	FLETCHER	Eval. Pending
NONCD0003087	MAIN ST SOLVENT CONTAMINATION_500 BLOG	CK510 TO 520 S MAIN STREET	HENDERSONVILLE	Eval. Pending

NONCD0002471	NAPLES ASHEVILLE HWY PCE	US 25 & I 26	NAPLES	Eval. Pending
NONCD0001090	OLD MILL BLDG	301 FOURTH AVE EAST	HENDERSONVILLE	
NCD986185411	OLD WESTERN NC FAIRGROUNDS	BTWN US 176 & SOUTHER RR	EAST FLAT ROCK	
NONCD0003130	ROBINSON TERRACE VOCS	810 ROBINSON TERRACE	HENDERSONVILLE	
NCD986180917	SPANN PROPERTY	US HIGHWAY 25	HENDERSONVILLE	
NCD062572391	STEELCASE, INCORPORATED	CANE CREEK IND PARK	FLETCHER	NFA
NONCD0002617	TRACY LIPE	31 KINGWOOD HILLS DR.	FLETCHER	Eval. Pending
NCD093334209	WILSON, RALPH PLASTICS	CANE CREEK IND PARK	FLETCHER	Voluntary (AA)
HERTFORD				
NCD045924487	CAROLINA ALUMINUM/EASCO/ALFINITY	600 METCALF STREET	WINTON	SPL
NCD065288847	CF NITROGEN, INCORPORATED	HWY 45	WINTON	SPL
NONCD0001488	COLLEGE TEXACO (FRMR)	301 W MAIN ST	MURFREESBORO	
NONCD0001685	EAST MAIN STREET PCE	EAST MAIN ST	MURFREESBORO	
NONCD0002368	EASTERN CAR CARE (FRMR)	703 E MAIN ST	MURFREESBORO	
NONCD0001677	ELECTRIC MOTOR SERVICE	2103 US HYW 13 SOUTH	AHOSKIE	SPL
NCD097724306	GA-PACIFIC CORP CHIP-N-SAW	HARRELLSVILLE HWY 561	AHOSKIE	NFA
NONCD0001952	KERR FACILITY - AHOSKIE	228JOHNNY MITCHELL RD.	AHOSKIE	SPL
NCD981929185	MIDNIGHT DUMPING	NC 11 & SR 1106	AHOSKIE	NFA
NONCD0001176	MURFREESBORO VENEER	307 N 2 ND ST	MURFREESBORO	SPL
NONCD0002180	NCDOT FACILITY-UNION	NCSR 1130	UNION	Eval. Pending
NONCD0001029	R & D LAMINATORS INC	HOLLOMAN ROAD (SR 1187)	AHOSKIE	SPL
NONCD0002623	RED APPLE MARKETS #40 (FMR)	925 E MEMORIAL DR	AHOSKIE	SPL
NCN000410290	RIVERSIDE CHEMICAL	110 NC42 WEST	AHOSKIE	Eval. Pending
NONCD0001204	SOUTHERN STATES-AHOSKIE SERVICE	1383 MEMORIAL DR	AHOSKIE	Eval. Pending
NCN000407205	TRI-COUNTY AIRPORT	NC 561	AULANDER	SPL
NCD050412923	WEST POINT PEPPERELL AHOSKIE	MITCHEL ROAD	AHOSKIE	NFA
HOKE				
NONCD0002834	BURLINGTON INDUSTRIES	1000 TURNPIKE RD	RAEFORD	Eval. Pending
NONCD0003193	FARM CHEMICALS RAEFORD	2274 ST. PAULS HWY	RAEFORD	Eval. Pending
NCD981021546	KOPPERS BORROW PIT	RT. 211	ASHLEY HEIGHTS	
NONCD0001998	LEONARD THOMPSON (GROVES SALVAGE)	T C JONES ROAD	RAEFORD	Eval. Pending
NC0001279710	WOODY WILSON BATTERY/ASHLEY HEIGHTS	HWY 211	ASHLEY HEIGHTS	
NONCD0000005	WOODY WILSON-MCCAIN	SR1215 & SR1219	MCCAIN	Eval. Pending
HYDE				
NONCD0001886	HYDE COUNTY COURTHOUSE	30 OYSTER CREEK RD	SWAN QUARTER	SPL
IREDELL	1011011100			
NONCD0001230	AG LIQUIDS	2504 DAVIE AVENUE	STATESVILLE	Eval. Pending
NCD048462881	ARMOLOY CO OF NC/HI-TECH	1603 SALISBURY ROAD	STATESVILLE	SPL
NONCD0000070	BENFIELD SANITATION SERVICE	1809 W FRONT ST	STATESVILLE	SPL
NONCD0001339	BENFIELDS PAINT AND BODY SHOP	SR 2308	STATESVILLE	Eval. Pending
NCD097362594	BERNHART FURNITURE CO. PLANT #8	HWY 21	TROUTMAN	NFA
NONCD0001402	BURLINGTON INDUSTRIES	476 SOUTH MAIN STREET	MOORESVILLE	Eval. Pending
NONCD0001481	CHARLOTTE HIGHWAY WELLS	CHARLOTTE HIGHWAY AND CORNEL		Eval. Pending
NCD081434219	CLARK EQUIPMENT COMPANY/AXLE DIV. COMMERCIAL VEHICLE GROUP, INC	140 & 177 2227 OLD SALISBURY HWY (US 70)	STATESVILLE	NFA
NCD986230688		,	STATESVILLE	Voluntary (AA)
NONCD0001580	D&G MART SOLVENTS	792 BRAWLEY SCHOOL ROAD	MOORESVILLE	Eval. Pending
NONCD0001761	GENERAL STORE SOLVENTS	849 OAKRIDGE FARM ROAD	MOORESVILLE	Eval. Pending
NCD980600530	GTE PRODUCTS CORPORATION	SR 2350	TROUTMAN STATESVILLE	NFA
NCD003215696	HUNT MANUFACTURING	2301 SPEEDBALL ROAD		Voluntary (AA)
NONCD0001902 NONCD0000094	INGERSOLL RAND REDELL COUNTY FIRE TRAINING GRNDS	800-A BEATY RD. MURDOCK ROAD	DAVIDSON TROUTMAN	Voluntary (AA) NFA
NONCD000094 NONCD0001918	JANTZEN WELL- G.L.WILSON	WILSON PARK ROAD	STATESVILLE	
	JOHN BOYLE FACILITY			Eval. Pending Eval. Pending
NONCD0001931 NONCD0002034	MARTIN PROPERTY #2	STATESVILLE 2328 DAVIE AVE	STATESVILLE STATESVILLE	Eval. Pending Eval. Pending
NONCD0002892	MERCHANTS METALS (MMI PRODUCTS)	165 FANJOY RD	STATESVILLE	Eval. Pending
NONCD0002892	NCDOT ASPHALT SITE #66/APAC	164 BOSTIAN BRIDGE DR (OFF BUF	STATESVILLE	Eval. Pending
NCD003235413	NIEMAND INDUSTRIES	2500 WEST FRONT STREET	STATESVILLE	NFA
NONCD0002213	NORTEX INTERNATIONAL, INC	523 PATTERSON AVE	MOORESVILLE	NFA
NONCD0002214	NORTH AMERICAN PRODUCTS	1053 CRAWFORD RD		Eval. Pending
NONCD0002214		606 MECHAM ROAD		Eval. Pending
NONCD0002220	O W STANE GLASS WELL		WASHING VILLEY	LVIII. F WHILLIER
NONCD0002031	O W SLANE GLASS WELL OLD MOUNTAIN & RUSEAU O SHOALS RDS WELL			Eval Donding
	OLD MOUNTAIN & BUFFALO SHOALS RDS WELL	LSBUFFALO SHOALS & OLD MOUNTAI	NSTATESVILLE	Eval. Pending
NCD003520301	OLD MOUNTAIN & BUFFALO SHOALS RDS WELL OLD MOUNTAIN RD WATER SUPPLY WELLS	LSBUFFALO SHOALS & OLD MOUNTAL OLD MOUNTAIN RD & N MAIN ST	NSTATESVILLE TROUTMAN	Eval. Pending
NCD003520301 NONCD0002733	OLD MOUNTAIN & BUFFALO SHOALS RDS WELL OLD MOUNTAIN RD WATER SUPPLY WELLS OVERCASH MACHINE SHOP, INC.	LSBUFFALO SHOALS & OLD MOUNTAI OLD MOUNTAIN RD & N MAIN ST 863 CONNOR STREET	NSTATESVILLE TROUTMAN STATESVILLE	Eval. Pending SPL
NONCD0002733	OLD MOUNTAIN & BUFFALO SHOALS RDS WELL OLD MOUNTAIN RD WATER SUPPLY WELLS OVERCASH MACHINE SHOP, INC. PERTH ROAD PCE SITE	LSBUFFALO SHOALS & OLD MOUNTAI OLD MOUNTAIN RD & N MAIN ST 863 CONNOR STREET 1136 PERTH RD	NSTATESVILLE TROUTMAN STATESVILLE TROUTMAN	Eval. Pending SPL Eval. Pending
NONCD0002733 NONCD0002804	OLD MOUNTAIN & BUFFALO SHOALS RDS WELL OLD MOUNTAIN RD WATER SUPPLY WELLS OVERCASH MACHINE SHOP, INC. PERTH ROAD PCE SITE PETRO EXPRESS #31	LSBUFFALO SHOALS & OLD MOUNTAI OLD MOUNTAIN RD & N MAIN ST 865 CONNOR STREET 1156 PERTH RD 131 TURNERSBURG HWY (HWY21)	NSTATESVILLE TROUTMAN STATESVILLE TROUTMAN STATESVILLE	Eval. Pending SPL Eval. Pending Eval. Pending
NONCD0002733 NONCD0002804 NONCD0002307	OLD MOUNTAIN & BUFFALO SHOALS RDS WELL OLD MOUNTAIN RD WATER SUPPLY WELLS OVERCASH MACHINE SHOP, INC. PERTH ROAD PCE SITE PETRO EXPRESS #31 PILCH, INC (FORMERLY PEARTREE RD)	LSBUFFALO SHOALS & OLD MOUNTAI OLD MOUNTAIN RD & N MAIN ST 865 CONNOR STREET 1156 PERTH RD 131 TURNERSBURG HWY (HWY21) PILCH RD	NSTATESVILLE TROUTMAN STATESVILLE TROUTMAN STATESVILLE TROUTMAN	Eval. Pending SPL Eval. Pending Eval. Pending Eval. Pending
NONCD0002733 NONCD0002804	OLD MOUNTAIN & BUFFALO SHOALS RDS WELL OLD MOUNTAIN RD WATER SUPPLY WELLS OVERCASH MACHINE SHOP, INC. PERTH ROAD PCE SITE PETRO EXPRESS #31	LSBUFFALO SHOALS & OLD MOUNTAI OLD MOUNTAIN RD & N MAIN ST 865 CONNOR STREET 1156 PERTH RD 131 TURNERSBURG HWY (HWY21)	NSTATESVILLE TROUTMAN STATESVILLE TROUTMAN STATESVILLE	Eval. Pending SPL Eval. Pending Eval. Pending

NONCD0002342	PUBLIC SERVICE COMPANY OF NORTH CARO		STATESVILLE	Eval. Pending
NONCD0002427 NONCD0002465	ROYSTER-CLARK FERTILIZER FACILITY SHELBY WILLIAMS - STATESVILLE PLANT	3210 TAYLORSVILLE HIGHWAY	STATESVILLE STATESVILLE	Eval. Pending
NONCD0002463 NONCD0002481	SMITHS DRY CLEANERS #2	401 MEACHAM ROAD 225 GORDON AVENUE	STATESVILLE	Eval. Pending
NCD042269134	SOUTHERN SCREW/FARLEY METALS	1225 BARKLEY RD	STATESVILLE	Eval. Pending SPL
NONCD0000033	SPRINGS IND/UNIGLASS IND.	535 CONNER ST.	STATESVILLE	Eval. Pending
NCD986197291	STATESVILLE COAL GAS PLANT	615 SOUTH CENTER STREET	STATESVILLE	Voluntary (AA)
NONCD0002596	THONET PROPERTY #2	WISE STREET AND MEETING STREET		Eval. Pending
NONCD0002530	TROUTMAN PULPWOOD #2	116 WHITE MILL RD	STATESVILLE	Eval. Pending
NONCD0002649	UNITED ENGRAVING	320 MEACHAM ROAD	STATESVILLE	Eval. Pending
NCD003236841	WARLICK PAINT COMPANY	945 MONROE ST	STATESVILLE	SPL
NONCD0002722	WILDWOOD LOOP	133 - 137 WILDWOOD LOOP	STATESVILLE	Eval. Pending
JACKSON				
NONCD0001630	DOT-ASPHALT TESTING SITE #18	SR 1377	DILLSBORO	Eval. Pending
JOHNSTON				
NONCD0003113	3C PACKAGING	1000 CC DRIVE	CLAYTON	Eval. Pending
NCD000770032	AMERICAN PETROFINA MKTG	SR 1929	SELMA	NFA
NONCD0001208	APAC-PRINCETON ASPHALT PLANT	1288 RAINS MILL RD	PRINCETON	NFA
NCD042888230	ASM CORPORATION	1211 S FIRST ST	SMITHFIELD	NFA
NONCD0001340	BENSON NEWSPAPER PRINTING	611 CHICOPEE ROAD	BENSON	Eval. Pending
NCD075559526 NONCD0001405	BP OIL/GULF PRODUCTS DIVISION BURLINGTON INDUSTRIES-SMITHFIELD	WILSON'S MILL RD SR 1003 1305 GRAM STREET, PO BOX 691	SELMA SMITHFIELD	NFA
NONCD0001463	CASTLEBERRY PROPERTY	451 EAST MAIN STREET	CLAYTON	Eval. Pending Eval. Pending
NCD080892441	CHAMPION PRODUCTS INC	350 ATKINSON ST	CLAYTON	Eval. Pending Eval. Pending
NONCD0002852	CLAYTON FARMS	1833 LOOP RD	CLAYTON	SPL
NCD054417308	COASTAL CHEMICAL CORP.	NC 42	CLAYTON	SPL
NCD086330412	DATA GENERAL CORPORATION	NC 42 E	CLAYTON	NFA
NONCD0002853	EATON MANUFACTURING	1100 E PRESTON ST	SELMA	Voluntary (AA)
NCD003528825	FIELDCREST MILLS INC.	WALPAT RD	SMITHFIELD	SPL
NCD009305699	GTE SYLVANIA, INC.	INDUSTRIAL PARK DR	SMITHFIELD	SPL
NCN000410293	GURMICO CHEMICALS	9710 HWY 70 E	PRINCETON	Eval. Pending
NONCD0003079	KINDER MORGAN SELMA SPILL	2200 W OAK ST	SELMA	Eval. Pending
NONCD0002076	MILLERS AUTO SALES	13513 US HIGHWAY 70	CLAYTON	NFA
NONCD0002897	NC DOT BRIDGE #71	BUFFALO CRK & NC96 BRIDGE	SELMA	Eval. Pending
NONCD0002186	NCDOT SELMA PLANT P-11	PEEDIN STREETA.G. LEE TRUCK ST	SELMA	Eval. Pending
NCD986171338	PEELE CO. PESTICIDE DISPOSAL	NC 42 EAST	CLAYTON	SPL
NONCD0002376	RAY'S GARAGE	8535 HIGHWAY 301 SOUTH	FOUR OAKS	Eval. Pending
NONCD0002447	SAUCEDO PROP. / NCDOT SITE #69	US HWY. 701	NEWTON GROVE	
NCD991278730	SQUIBB E R & SONS	FLOWERS RD 524 BROGDEN RD	KENLY SMITHFIELD	SPL SPL
NCD003183480 NONCD0001148	UNION CAMP CORPORATION UNION CARBIDE	HWY 42	CLAYTON	SPL
NONCD0001148	WEST CLAYTON MOBILE VILLAGE	OLD US 70 WEST	CLAYTON	NFA
JONES	WEST CERTIFON MODILE VILLAGE	02D 05 70 W231	CLITTON	
NONCD0001270	ANDRE DIXON	125 GIBBS LANE	TRENTON	Eval. Pending
LEE				
NONCD0001030	BLR	2911 LEE AVENUE	SANFORD	SPL
NCD982119588	BUCKHORN ROAD	2427 BUCKHORN ROAD	SANFORD	NFA
NONCD0000049	C. E. SMITH PROPERTY	1400 TRAMWAY ROAD	SANFORD	NFA
NCD981929813	CARBONTON ROAD DRUM SITE	2816 CARBONTON ROAD	SANFORD	NFA
NONCD0001456	CARRIER RENTAL SYSTEMS	4300 OAK PARK	SANFORD	Eval. Pending
NONCD0003085	COCA COLA SANFORD	1605 HAWKINS AVE	SANFORD	Eval. Pending
NCD003218161		2652 DALYRUMPLE STREET	SANFORD	SPL
	COX MILL ROAD PLATING CP PROPERTIES	3723 COX MILL ROAD 2350 BROWN ROAD	SANFORD SANFORD	NFA SPL
	EATON CORPORATION - SANFORD	3020 LEE AVENUE	SANFORD	Voluntary (AA)
	LEE AVE PCE CONTAMINATION	2820 LEE AVENUE	SANFORD	Eval. Pending
NONCD0003104 NONCD0001988	LEE PAVING / NCDOT SITE #31	SR 1179 (ROCKY FORK CH.RD.)	SANFORD	Eval. Pending
NONCD0002013	LOCK ON	1506 LANDIS STREET	SANFORD	Eval. Pending
NONCD0002027	MAKEPEACE PROPERTY	1214 HAWKINS AVENUE	SANFORD	Eval. Pending
	MOEN - SANFORD	2609 COX MILL RD.	SANFORD	NFA w/ Restr.
	NCDOT SITE #44/QUAIL RIDGE	QUAIL RIDGE DR.	SANFORD	Eval. Pending
	PANTRY 219	1413 BROADWAY	SANFORD	Eval. Pending
NONCD0002944	PANTRY 385	3420 WICKER ST	SANFORD	Eval. Pending
NCD057037178	PFIZER INC/COTY DIVISION	COX MILL RD & HWY 42 E	SANFORD	SPL
NCN000409854	ROMATIC MANUFACTURING	402 E ROSE ST	SANFORD	SPL
	SAIDEN TECHNOLOGIES	5618 CLYDE RHYNE DRIVE	SANFORD	Eval. Pending
NCD981021652	SAN LEE PARK	PUMPING STATION RD-NC1510	SANFORD	NFA

NCD000281832	SANFORD PLATING COMPANY	SR 1466	SANFORD	SPL
NONCD0002446	SAPONA MILLS	311 EAST ROSE STREET	SANFORD	Eval. Pending
NCD067428821	SIEMENS-ALLIS, INC/SWITCHGEAR DIV	5000 WOMACK ROAD	SANFORD	SPL
NCD053490462	SINGER CO/FURNITURE DIV SANFORD	133 CHARLOTTE AVE	SANFORD	NFA
NONCD0002512	SPANCO INDUSTRIES	1604 BOON TRAIL RD.	SANFORD	Eval. Pending
NCD067427922	STANADYNE, INC.	COX MILL RD	SANFORD	NFA
NONCD0002531	STANLEY FASTENING	2903 LEE AVE	SANFORD	SPL
NONCD0002843	TRION, INC	101 MCNEILL RD	SANFORD	Voluntary (AA)
NCN000409783	WHITIN ROBERTS PLANT #2	202 MAPLE AVE	SANFORD	SPL
NONCD0002998	WICKER ST NAPTHALENE	229 WICKER ST	SANFORD	Eval. Pending
LENOIR				
NONCD0002576	CASWELL CENTER RESEARCH FARM	2415 W VERNON AVE	KINSTON	Eval. Pending
NONCD0001521	COASTAL LUMBER COMPANY - KINSTON SAWN		KINSTON	Eval. Pending
NONCD0001524	COCA COLA WAREHOUSE	4191 W VERNON AVE	KINSTON	NFA
NONCD0002004	COLONIAL ICE COMPANY (FRMR)	405 E KING ST	KINSTON	Eval. Pending
NCN000410174	DALY-HERRING COMPANY/PRILLAMAN	NEUSE RD	KINSTON	Eval. Pending
NONCD0002818	DUPONT-KENTEC	BRAXTON RD (SR 1802)	GRIFTON	Voluntary (AA)
NONCD0001877	HUGH D. WALLER-TRAVELERS	224 E WASHINGTON ST	LA GRANGE	Eval. Pending
NCD986197366	KINSTON COAL GAS PLANT	SOUTH & HERITAGE STREETS	KINSTON	Voluntary (AA)
NONCD0003031	KINSTON SHIRT FACTORY	501 E CASWELL ST	KINSTON	Eval. Pending
NCD986214989	KINSTON TORNADO SITE	STATE ROAD 1921	KINSTON	NFA
NONCD0002028	MALLARD GRIFFIN LUMBER	1304 W VERNON AVE	KINSTON	SPL
NONCD0002886	SALE FORD	1145 US HWY 258	KINSTON	NFA
NONCD0002915	SUTTON PROPERTY	223 E WASHINGTON ST	LA GRANGE	Eval. Pending
NCN000407582	WEST PHARMACEUTICAL SERVCES	2525 ROUSE RD EXT	KINSTON	Voluntary (AA)
NONCD0002755	WOODS SERVICE STATION - FORMER	108 W. WASHINGTON STREET	LA GRANGE	Eval. Pending
LINCOLN				
NONCD0001827	ABERNETHY TEXACO PCE	5781 E HWY 150	LINCOLNTON	Eval. Pending
NONCD0001883	ASPEN STREET PCE	N ASPEN ST	LINCOLNTON	Eval. Pending
NONCD0001526	COCHRANE FURN. DIV #15	402 SOUTH EDWARDS ST	LINCOLNTON	Eval. Pending
NONCD0001577	CULP, INC. (FORMERLY ARTEE INDUSTRIES)	1808 INDIAN CREEK ROAD	LINCOLNTON	Eval. Pending
NONCD0003059	EAST LINCOLN FIRE STATION (FRMR)	7654 NC HWY 73	STANLEY	Eval. Pending
NONCD0002673	ENVIRONETICS BURN SITE	ASHBURY CHURCH RD	IRONTON	Eval. Pending
NONCD0001703	FAIRLAND LANE	125 FAIRLAND LANE	LINCOLNTON	Eval. Pending
NCD981929367	FURNACE ROAD ABANDONED DRUMS	SR 1355	LINCOLNTON	NFA
NONCD0001069	GENERAL MARBLE COMPANY	350 NORTH GENERALS BLVD	LINCOLNTON	Eval. Pending
NCD049772023	H & S PROCESSORS, INC.	NC HIGHWAY 150 WEST	LINCOLNTON	SPL
NONCD0001838	HELMER WELL HERNDON CHAPEL CHURCH LANE	5420 BIG CREEK HOLLAR	ALEXIS	Eval. Pending
NONCD0002914	HULL SERVICE STATION/PHILLIPS 66	225&235 HERNDON CHAPEL CHURCH		Eval. Pending SPL
NCD083674713		HIGHWAY 274 SOUTH	VALE	
NONCD0002386 NONCD0002396	REINHARDT CIRCLE TCE SITE RHYNE MILLS, INC.	REINHARDT CIRCLE	IRON STATION LINCOLNTON	Eval. Pending
NONCD0002396 NONCD0001154		HWY 150, LINCOLNTON 129 LEGIONAIRE RD	LINCOLNTON	Eval. Pending
NONCD0001134 NCN000410439	ROBERT BOSCH TOOL CORP SOUTHSIDE ROAD INCIDENT	SOUTHSIDE RD & SOUTHFORK RD	LINCOLNTON	Voluntary (AA)
NONCD0002587	TEXTILE PIECE DYEING	HIGHWAY 321, NORTH BYPASS	LINCOLNTON	Eval. Pending Eval. Pending
NONCD0002387	TREND LINE FURNITURE CORP.	321 INDUSTRIAL PARK ROAD	LINCOLNTON	NFA
NONCD000009	US \$2.50 CLEANERS	7558 HWY 73	DENVER.	Eval. Pending
NCD990745242	VERMONT AMERICAN CORPORATION	MAIDEN HWY 321 N	LINCOLNTON	NFA
NONCD0002696	WARLICKS GROCERY	2673 PLATEAU ROAD	VALE	Eval. Pending
MACON	WALLICKS GROCEKI	2073 PERTERO ROAD	VALL	Eval. Fedding
NONCD0001737	FRANKLIN QUARRY-NCDOT-SITE #15	HIGHWAY 64	FRANKLIN	Eval. Pending
NONCD0002967	PARRISH PROPERTY-DESOTO TRAIL	3370 BRYSON CITY RD	FRANKLIN	Eval. Pending
MADISON	PARAGETT PER 1 PER 10 TICLE	3370 Bictoon citt in	I ICENILLI	Evan Penning
NONCD0002955	ANDREWS AVE SOLVENT RELEASE	172 S ANDREWS AVE	HOT SPRINGS	Eval. Pending
	COOKS FARM AND GARDEN	4050 NC HIGHWAY 208	MARSHALL	Eval. Pending
NCN000410861	DERRINGER DRIVE	DERRINGER DRIVE	MARSHALL	Eval. Pending
NCD062571658	HONEYWELL MICRO SWITCH DIV.	1 HICKORY DRIVE	MARS HILL	SPL
NONCD0001884	HWY 23 ACETIC ACID SPILL	HIGHWAY 23	MARS HILL	Eval. Pending
NCD980848782	MADISON COUNTY CYANIDE SITE	7735 NC 63 HWY	LEICESTER	SPL
MARTIN	ALLE DON COOM I CIAMBE SHE	7,22,110 03 11W 1	LEDESTER	
NONCD0001235	ALAMAC KNITS (DYERSBURG CORP.)	NC HWY 125	HAMILTON	Eval. Pending
NONCD000013	CAROLINA HARDWOODS	158 FACTORY STREET	WILLIAMSTON	SPL
NONCD000013	LIBERTY FABRICS (FORMER)	US 64	JAMESVILLE	SPL
NCD000623223		E MAIN ST US 17	WILLIAMSTON	SPL
	MARTIN MANUFACTURING PROPERTIES			
	MARTIN MANUFACTURING PROPERTIES MUSIC CLUB PESTICIDE SITE			
NCD981030893	MUSIC CLUB PESTICIDE SITE	SE QUADRANT OF INT US 17	WILLIAMSTON	SPL
		SE QUADRANT OF INT US 17		

NONCD0001016	ROYSTER-CLARK FERTILIZER PLANT	1598 HINES RD	OAK CITY	SPL
NONCD0002798	TOWN AND COUNTRY CLEANERS	617 WASHINGTON ST	WILLIAMSTON	SPL
NCD981744618	UNITED ORGANICS		WILLIAMSTON	NFA
NCD003184520	WEST POINT PEPPERELL HAMILTON	HWY 125	HAMILTON	NFA
MCDOWELL				
NCD003157377	AMERICAN THREAD/SEVIER PLANT	630 AMERICAN THREAD RD	MARION	NFA w/ Restr.
NONCD0002389	APACHE WELLS	640 APACHE PATH	MARION	Eval. Pending
NCN000410250	ETHAN ALLEN FURNITURE	HWY 70	OLD FORT	NFA
NCD074510728	ETHAN ALLEN PORMITORE ETHAN ALLEN INC/BLUE RIDGE DIV.	COMMERCE STREET	OLD FORT	NFA
NONCD0001075	HIGGINS TOWNSHIP FIRING RANGE	NC 226	MARION	NFA
	MCDOWELL FIREMAN ASSOCIATION SITE			
NCD980838551		SR 1214 GREENLEE ROAD	MARION	SPL
NCN000410289	METAL INDUSTRIES	HWY 70 WEST	MARION	Eval. Pending
NONCD0002435	MY FAVORITE MARTIN TRUCK ACCIDENT	US 221 S RT OF WAY	MARION	Eval. Pending
NONCD0001128	RESOLUTION PACKAGING	468 CAROLINA AVE	MARION	SPL
NCD986232676	ROCK-TENN MARION FOLDING	33 BURGIN ST	MARION	SPL
NCD059140764	TRAVENOL LABS, INCORPORATED	HWY 221 N	MARION	NFA
NONCD0000010	UNITED MERCHANTS/OLD FORT PLANT	NORTH OF INTERSTATE 40	OLD FORT	Eval. Pending
MECKLENBURG				
NONCD0001211	200 NORTH TRYON STREET	200 N. TRYON STREET	CHARLOTTE	Eval. Pending
NCD002571438	ABC ENGRAVERS	724 NORTH I-85	CHARLOTTE	SPL
NCD024462327	ACADEMY STEEL DRUM	3213 RIDGE RD	MATTHEWS	NFA w/ Restr.
NCD045451473	ACE CHEMICAL CORPORATION	9801 S TRYON ST	CHARLOTTE	SPL
NONCD0001231	AIR LIOUIDE	2414 SOUTH BOULEVARD	CHARLOTTE	Eval. Pending
NONCD0001251	ALPHAGARY CORP	9635 INDUSTRIAL DRIVE	PINEVILLE	Eval. Pending
NCD085082311	AMERICAN COLORS INCORPORATED	831 MORETZ AVE	CHARLOTTE	NFA
NONCD0001255	AMERICAN FENCE SOLVENTS	3605 SOUTH TRYON STREET	CHARLOTTE	Eval. Pending
NONCD0001257	AMERICAN TRUETZSCHLER	12300 MOORES CHAPEL ROAD	CHARLOTTE	Voluntary (AA)
NCD119168813	ANILOX ROLL COMPANY	4840 WALLACE NEAL RD	CHARLOTTE	NFA
NCD047257472	APPLIED RESEARCH GROUP, INC.	2221 N. DAVIDSON STREET	CHARLOTTE	SPL
NCD074511361	AQUAIR CORPORATION	13300 SAM NEELY RD	CHARLOTTE	SPL
NONCD0001282	ARATEX FACILITY (ARAMARK)	2321 WILKINSON BLVD	CHARLOTTE	Eval. Pending
NONCD0001174	ARROW LAUNDRY	4735 MONROE RD	CHARLOTTE	SPL
NONCD0001992	ATANDO AVE SOLVENT CONTAMINATION	527 ATANDO AVE	CHARLOTTE	Eval. Pending
NONCD0003185	AUTO TOP MANUFACTURING	1532 S TRYON ST	CHARLOTTE	Eval. Pending
NONCD0001301	AUTO VERKS	1800 COMMONWEALTH AVENUE	CHARLOTTE	Eval. Pending
NONCD0002019	AZALEA LANE CONTAMINATION	HARTLEY ST & AZALEA LN	CHARLOTTE	Eval. Pending
NONCD0001132	BALDOR ELECTRIC COMPANY	3821 BARRINGER RD	CHARLOTTE	Eval. Pending
NONCD0002934	BANCROFT ST GROUNDWATER CONTAMINATI	ON1906 BANCROFT ST	CHARLOTTE	Eval. Pending
NONCD0003184	BANK ST TCE	3331 GRIFFITH ST	CHARLOTTE	Eval. Pending
NONCD0000068	BARON-BLAKESLEE DIVISION	1225 ATANDO AVE	CHARLOTTE	NFA
NCD003149705	BASE WAYNDOTTE CORPORATION	4330 CHESAPEAKE DR	CHARLOTTE	Voluntary (AA)
NONCD0001326	BEACHAM PROPERTY	420 W TREMONT AVENUE	CHARLOTTE	Eval. Pending
NONCD0003075	BEATTIES FORD RD PCE CONTAMINATION	BEATTIES FORD RD	CHARLOTTE	Eval. Pending
NONCD0001334	BELLSOUTH WORK CENTER SOLVENTS	24 TH STREET	CHARLOTTE	Eval. Pending
NONCD0001334 NONCD0001958	BELTON STREET SOLVENTS	BELTON ST & GREYSTONE RD	CHARLOTTE	Eval. Pending
NONCD0001338	BENDEL CORPORATION	4823 NORTH GRAHAM STREET	CHARLOTTE	-
				Eval. Pending
NCD083673590	BENDIX CORPORATION	701 NORTH I-85 ACCESS RD	CHARLOTTE	Eval. Pending
NCN000410558	BENNETT STREET (316) CONTAMINATION	316 BENNETT ST	CHARLOTTE	Eval. Pending
NONCD0001352	BIRNAMWOOD LANE	14624 BIRNAMWOOD LANE	CHARLOTTE	Eval. Pending
NONCD0003158	BLAND STREET CONTAMINATION	322 W. BLAND ST	CHARLOTTE	Eval. Pending
NONCD0003029	BLOCK 42	500 N COLLEGE ST	CHARLOTTE	Eval. Pending
NONCD0003199	BLYTHE BLVD HOSPITAL PROPERTY	1130 BLYTHE BLVD	CHARLOTTE	Eval. Pending
NONCD0001360	BLYTHE CONSTRUCTION-PINEVILLE	10500 OLD NATIONS FORD ROAD	PINEVILLE	Eval. Pending
NONCD0001366	BONDS DISTRIBUTING - SOLVENTS	10227 MALLARD CREEK ROAD	CHARLOTTE	Eval. Pending
NCD049774375	BORDEN CHEMICAL PRINTING INK	3013 GRIFFITH ST	CHARLOTTE	NFA
NONCD0001372	BOXER TEXTILE MACHINERY CO	1000 WEST MOREHEAD STREET	CHARLOTTE	Eval. Pending
NONCD0002796	BRENNTAG SOUTHEAST	11750 FRUEHAUF DR	CHARLOTTE	Eval. Pending
NONCD0002860	BREVARD & 4TH STS CONTAMINATION	BREVARD AND 4TH STS	CHARLOTTE	Eval. Pending
NONCD0001380	BRIDGESTONE/FIRESTONE RETAIL SERVICES	530 S TRYON STREET	CHARLOTTE	Eval. Pending
NONCD0001387	BROOKWOOD DEVELOPMENT	301 SOUTH COLLEGE STREET	CHARLOTTE	Eval. Pending
NCD055165005	BUDD LEE PAVING COMPANY	8521 MT. HOLLY RD	CHARLOTTE	NFA
NONCD0001413	C BAKER WELL	6505 WISTERIA DRIVE	CHARLOTTE	Eval. Pending
NCD981022288	C&T REFINERY	4800 SOUTH BOULEVARD	CHARLOTTE	SPL
NONCD0002634	CAMDEN, KINGSTON, & PARK SOLVENTS	W KINGSTON AVE & CAMDEN RD	CHARLOTTE	Eval. Pending
		301 DEPOT ST		
NONCD0003035 NCD003150208	CAROLINA ASBESTOS CORP	711 PRESSLEY RD	DAVIDSON CHARLOTTE	Eval. Pending NFA
	CAROLINA COATINGS, INC.			
NONCD0001104	CATO FARMS	11415 TOM SHORT ROAD	CHARLOTTE	Eval. Pending

NONCD0001067	CC DICKSON	1524 SOUTH BOULEVARD	CHARLOTTE	SPL
NCD000608117	CELANESE CORPORATION/FIBERS TECH	2300 ARCHDALE DR	CHARLOTTE	Voluntary (AA)
NONCD0003129	CENTRAL AVE METALS	1400 CENTRAL AVE	CHARLOTTE	Eval. Pending
NONCD0003195	CENTRAL AVE PESTICIDES AND VOCS	3512 & 3534 CENTRAL AVE	CHARLOTTE	Eval. Pending
NCD046148540	CENTRAL TRANSPORT COMPANY	600 MELYNDA ROAD	CHARLOTTE	SPL
NONCD0003012	CHADBOURN GOTHAM, INC	JORDAN PL & DAVIDSON ST	CHARLOTTE	Eval. Pending
NONCD0001478	CHARLOTTE AIRCRAFT #3	7705 EAST W.T. HARRIS BLVD	CHARLOTTE	Eval. Pending
NONCD0001150	CHARLOTTE BATTERY	2926 YOUNGBLOOD ST	CHARLOTTE	SPL
NCD986188811	CHARLOTTE COAL GAS PLANT NO. 1	200 SOUTH COLLEGE STREET	CHARLOTTE	Eval. Pending
NCD986188803	CHARLOTTE COAL GAS PLANT NO. 2	1400 SOUTH BOULEVARD	CHARLOTTE	Voluntary (AA)
NONCD0001480	CHARLOTTE DOUGLAS AIRPORT 7	5501 JOSH BIRMINGHAM PARKWAY	CHARLOTTE	Eval. Pending
NCD024468597	CHARLOTTE STEEL DRUM	2900 WEST TRADE STREET	CHARLOTTE	SPL
NCD981861214	CHARLOTTE TRANSPORTATION TERMINAL	2246 OLD STEELE CREEK RD	CHARLOTTE	Voluntary (AA)
NONCD0001487	CHEMATRON	5216 HOVIS ROAD	CHARLOTTE	Eval. Pending
NONCD0002907	CHEM-TEX (FRMR) AKA CLASSIC COFFEE	1016 & 1024 MONTANA DR	CHARLOTTE	Eval. Pending
NCD980799019	CHEROKEE OIL	1201 BERRYHILL ROAD	CHARLOTTE	SPL
NCD986190239	CHEROKEE OIL	925 SOUTH SUMMIT AVE	CHARLOTTE	SPL
NONCD0002806	CHILDRESS DRY CLEANING/GREYLYN BUS PK		CHARLOTTE	Eval. Pending
NONCD0001499	CHT FACILITY M-2 WAREHOUSE	5046 OLD PINEVILLE ROAD	CHARLOTTE	Eval. Pending
NONCD0000041	CIBA-GEIGY CIRCLE K 5111 - SOLVENTS	WESTINGHOUSE BLVD	CHARLOTTE	Voluntary (AA)
NONCD0001501		2833 FREEDOM DRIVE	CHARLOTTE	Eval. Pending
NONCD0001206	CITY OF CHARLOTTE DOT STREET MAINTENA		CHARLOTTE	Eval. Pending
NONCD0002805	CITY OF CHARLOTTE-SCALEYBARK SITE	3610 SOUTH BLVD & CLANTON RD	CHARLOTTE	Eval. Pending Eval. Pending
NONCD0001507	CITY PLUMBING & HEATING CO CLAIRE MANUFACTURING	211 TUCKASEEGEE ROAD 2120 NORTH CHURCH STREET	CHARLOTTE	
NONCD0001509 NONCD0002994			CHARLOTTE	Voluntary (AA)
NONCD0002994 NONCD0002845	CLARKSON STREET CONTAMINATION	908 S CLARKSON ST 108 WEST PARK RD	CHARLOTTE CHARLOTTE	Eval. Pending
	CLAWSON RADIATOR (FORMER)	7101 MACFARLANE BLVD		Eval. Pending
NONCD0001515	CLINIPAD CLOROX CHEMICAL		CHARLOTTE	Eval. Pending
NCN000407830 NONCD0001531	COMMERCE BUSINESS PARK	800 GESCO ST S. COMMERCE BLVD.	CHARLOTTE CHARLOTTE	SPL Fool Donding
	COMMONWEALTH AVENUE DRY CLEANERS	1809 COMMONWEALTH AVE		Eval. Pending
NONCD0003103 NCD003162500	CONSOLIDATED ENGRAVERS CORP.	311 E 12TH ST	CHARLOTTE	Eval. Pending
NCD130708126	CONSOLIDATED WAREHOUSE	8300 MOORES CHAPEL RD	CHARLOTTE	SPL SPL
NONCD0001097	COPES-VULCAN, INC	601 W SUMMIT AVE	CHARLOTTE	
NONCD0001097	CORNELIUS ARTS CENTER	21328 - 21348 CATAWBA AVE	CORNELIUS	Voluntary (AA)
NONCD0003060 NONCD0003179	CRAYTON PRINTING	2301, 2321, 2327 DISTRIBUTION	CHARLOTTE	Eval. Pending Eval. Pending
NONCD0003179	CRESCENT EMC - CORNELIUS #2	18014 STATESVILLE ROAD	CORNELIUS	Eval. Pending
NCD044447639	CROWN CENTRAL PETROLEUM CORP.	7720 MOUNT HOLLY ROAD	CHARLOTTE	SPL
NONCD0001572	CSX RAILROAD	SOUTH CEDAR STREET	CHARLOTTE	Eval. Pending
NONCD0001372	CUMMINS ATLANTIC-DISTRIBUTORSHIP	3700 JEFF ADAMS DR	CHARLOTTE	NFA w/ Restr.
NONCD0001181	CUMMINS ATLANTIC-DISTRIBUTORSHIP CUMMINS ATLANTIC-GENERAL OFFICE BLDG	11101 NATIONS FORD RD	CHARLOTTE	Voluntary (AA)
NONCD0001182	DANA TRANSPORT FACILITY (FORMER)	7254 MT HOLLY RD	CHARLOTTE	Eval. Pending
NCN000405052	DAVIDSON ASBESTOS	DEPOT, EDEN, SLOAN, WATSON&CRAY		Eval. Pending
NONCD0003002	DELBURG STREET SOLVENTS	DELBURG ST 200-300 BLOCK	DAVIDSON	Eval. Pending
NCD003149283	DELMAR COMPANY	3300 MONROE ROAD	CHARLOTTE	NFA
NONCD0003117	DENBUR DRIVE PCE	DENBUR DRIVE	CHARLOTTE	Eval. Pending
NCD062567623		3300 WESTINGHOUSE BLVD	CHARLOTTE	NFA
NONCD0001066	DIMETRICS INC	404 ARMOUR STREET	DAVIDSON	Eval. Pending
NONCD0001607	DIRTY LAUNDRY CLEANERS (FORMER NIXON)		CHARLOTTE	Eval. Pending
NONCD0001608	DISCOVERY PLACE	301 N. TRYON STREET	CHARLOTTE	Eval. Pending
NONCD0001610	DIVERSEY WATER TECHNOLOGIES	1201 SOUTH GRAHAM STREET	CHARLOTTE	Eval. Pending
NONCD0001617	DIXIE TRUCKING - SOLVENTS	3606 NORTH GRAHAM STREET	CHARLOTTE	Eval. Pending
NCD074518671	DOW CHEMICAL CORP/ALLIED CHEMICAL	202 E WOODLAWN RD, BLDG 2	CHARLOTTE	NFA
NCD981014517	DYNATECH	TOOMEY AVE	CHARLOTTE	SPL
NONCD0003146	EAST 36TH ST LEAD CONTAMINATION	430 E 36TH ST	CHARLOTTE"	Eval. Pending
NONCD0001657	EAST GIBBON ROAD	2727 AND 2731 EAST GIBBON ROAD	CHARLOTTE	Eval. Pending
NONCD0002960	EASTWAY DRIVE & THE PLAZA SOLVENTS	EASTWAY DR & THE PLAZA	CHARLOTTE	Eval. Pending
NCD024740433	EC MANUFACTURING	413 N. POLK STREET	PINEVILLE	SPL
NONCD0001119	EDWARDS PROPERTY FOUNDRY SAND	10209 ROZZELLE'S FERRY RD	CHARLOTTE	SPL
	ELECTO-MEK	1412 WEST CRAIGHEAD ROAD	CHARLOTTE	Eval. Pending
NONCD0001943	ELECTROLUX/WHITE CONSOLIDATED	MERRIMAN AVE	CHARLOTTE	Eval. Pending
NONCD0003183	ELIZABETH AVE PCE	1609 ELIZABETH AVE	CHARLOTTE	Eval. Pending
NONCD0001678	ELMWOOD CIRCLE	ELMWOOD CIRCLE	CHARLOTTE	Eval. Pending
NONCD0001679	ELOX CORPORATION FACILITY	GRIFFITH STREET	DAVIDSON	Eval. Pending
NCD091258806	ESB EXIDE CHARLOTTE SERVICE CTR.	3300 PIPER LN	CHARLOTTE	NFA
NONCD0001696	EXXON 4-3524 SOLVENTS	11208 INDEPENDENCE BLVD	CHARLOTTE	Eval. Pending
NONCD0001698	F T WILLIAMS TRUCKING FACILITY	3001/3009 ROZZELLES FERRY ROAD		Eval. Pending
				•

NONCD0001702	FAIRFAX PROPERTIES (FORMER REEVES)	8900 RESEARCH DRIVE	CHARLOTTE	Eval. Pending
NONCD0000029	FLEET AEROSPACE CORP/AERONCA	BROOKFORD STREET	CHARLOTTE	NFA w/ Restr.
NCD062553490	FLEET TRANSPORT CO., INC.	6712 FREEDOM DRIVE	CHARLOTTE	Eval. Pending
NCD003154960	FLEMING LABORATORIES	2215 THRIFT ROAD	CHARLOTTE	SPL
NCD093340487	FLORIDA STEEL CORPORATION	LAKEVIEW RD	CHARLOTTE	NFA w/ Restr.
NONCD0000075	FOAMEX/REEVES BROTHERS	18801 OLD STATESVILLE RD	CORNELIUS	SPL
NCN000409865	FORSHAW CHEMICALS	650 STATE ST	CHARLOTTE	SPL
NCD024473423	FROEHLING AND ROBERTSON, INC.	208 N GRAHAM ST	CHARLOTTE	NFA
NCD001871854	FRUEHAUF TRAILER CORPORATION	310 DALTON	CHARLOTTE	SPL
NONCD0001741 NONCD0001747	FULTON WELL	8501 OLD CONCORD ROAD	CHARLOTTE	Eval. Pending
NONCD0001747 NONCD0001755	GAMBLE PALLET CO. (FORMER) GATEWAY VILLAGE	3320 GIBBON ROAD (FORMER ADDRI WEST TRADE STREET & N CEDAR	CHARLOTTE	Eval. Pending Eval. Pending
NONCD0001758	GEE'S FOOD STORE - SOLVENTS	3600 TUCKASEEGEE ROAD	CHARLOTTE	Eval. Pending
NCD051322980	GENERAL ELECTRIC CO.	2328 THRIFT RD	CHARLOTTE	Voluntary (AA)
NCD081430258	GENERAL LATEX & CHEM CORP (OF NC)	2321 N. DAVIDSON ST	CHARLOTTE	NFA
NONCD0001229	GENERAL STEEL DRUM CORP	4500 SOUTH BLVD	CHARLOTTE	Eval. Pending
NCD043679349	GENERAL TIRE & RUBBER CO	1900 CONTINENTAL BLVD	CHARLOTTE	Eval. Pending
NONCD0001764	GENUINE PARTS COMPANY 1	124 ATANDO AVENUE	CHARLOTTE	Eval. Pending
NONCD0001769	GERRARD TIRE	11252 LAWYERS ROAD	CHARLOTTE	Eval. Pending
NCD980848766	GIBBS ELECTROPLATING	5210/5216 HOVIS ROAD	CHARLOTTE	SPL
NONCD0001022 NONCD0001776	GIBBS ELECTROPLATING - OLD LOCATION GLEN CLARENCE CLINE PROP (SOLVENTS)	2229 N DAVIDSON 11431 US HWY 29	CHARLOTTE	SPL NFA
NONCD0001776 NONCD0001782	GM TRAINING CENTER	5500 N TRYON STREET	CHARLOTTE	Eval. Pending
NONCD0001782 NONCD0001792	GRANITEVILLE TWO SITE	2508 LUCENA STREET	CHARLOTTE	Eval. Pending
NONCD0002948	GREEN CROSS DRY CLEANERS	9101 MONROE RD: STE 100	CHARLOTTE	Eval. Pending
NONCD0003110	GREENSBORO ST TCE	4101 GREENSBORO ST.	CHARLOTTE	Eval. Pending
NONCD0001803	GRINNELL SUPPLY SALES 2	1431 W MOREHEAD ST	CHARLOTTE	Eval. Pending
NONCD0000073	H. M. WADE FURNITURE	SOUTH GRAHAM STREET	CHARLOTTE	SPL
NONCD0001823	HANSARD DRIVE	132 HANSARD DRIVE & 109 LEE DR	CHARLOTTE	Eval. Pending
NONCD0001219	HARLEE AVENUE CONTAMINATION	3701 HARLEE AVE	CHARLOTTE	Eval. Pending
NONCD0000093	HARPER CORP. OF AMERICA	311 CROMPTON STREET	CHARLOTTE	NFA
NONCD0000087	HARPER CRAWFORD BAG CO.	401 PARKWOOD AVE	CHARLOTTE	NFA
NONCD0001835 NONCD0001023	HEATH WELL HEAVY EQUIPMENT SCHOOL	2231 BELLMEADE ROAD	CHARLOTTE	Eval. Pending SPL
NONCD0001023	HEFNER WELL	HEAVY EQUIPMENT ROAD 509 W. SUGAR CREEK	CHARLOTTE	Eval. Pending
NONCD0001839	HENDERSON WELL	9744 IDLEWILD ROAD	CHARLOTTE	Eval. Pending
NCD990715062	HENKEL CORPORATION	600 E SUGAR CREEK RD	CHARLOTTE	NFA
NONCD0001479	HERTRON INTERNATIONAL	306 CLANTON RD	CHARLOTTE	Eval. Pending
NONCD0001864	HOMESTEAD	OLD MT HOLLY RD/WEST AVE	CHARLOTTE	Eval. Pending
NCD986171957	HOSKINS MILL	201 S. HOSKINS MILL ROAD	CHARLOTTE	NFA
NONCD0003143	HOVIS RD SOIL CONTAMINATION	5205 HOVIS RD	CHARLOTTE"	Eval. Pending
NONCD0001878	HUGHS SUPPLY #0939	1927 SOUTH TRYON STREET	CHARLOTTE	Eval. Pending
NONCD0001881	HUNTER AVENUE	HUNTER AVENUE	CHARLOTTE	Eval. Pending
NONCD0001019 NONCD0001018	HUTTIG SASH AND DOOR COMPANY HWY 49 BATTERY DUMP	1018 JAY STREET NC HIGHWAY 49	CHARLOTTE CHARLOTTE	NFA SPL
NCD000623165	IBM CORPORATION	1001 W.T. HARRIS BLVD	CHARLOTTE	NFA
NCD053010724	ICI - AMERICAS, INC.	2130 N TRYON	CHARLOTTE	SPL
NONCD0002757	IDLEWILD RD CARBON TETRACHLORIDE	13101 IDLEWILD RD	MINT HILL	Eval. Pending
NONCD0002006	INDEPENDENCE PROPERTY	3030 E INDEPENDENCE BLVD	CHARLOTTE	Eval. Pending
NONCD0001893	INDUSTRIAL & TEXTILE SUPPLY	1300 S. MINT STREET	CHARLOTTE	Eval. Pending
NONCD0001894	INDUSTRIAL DRIVE	1121 INDUSTRIAL DRIVE	MATTHEWS	Eval. Pending
NONCD0001895	INDUSTRIAL DYNAMICS CORP. (IDC)	536 JETTON ST	DAVIDSON	Eval. Pending
NCD990868168	INMONT CORP/BASE CORPORATION	1701 W WESTINGHOUSE BLVD	CHARLOTTE	SPL
NONCD0001909	INTERSTATE N. BUS. PRK	2200 & 2233 INTERSTATE N. DRIV	CHARLOTTE	Eval. Pending
NCD081332900 NCD980518211	INX (FORMER) FACILITY IRT/IBM CORPORATION	3200 & 3210 CULLMAN AVE 4101 S I-85	CHARLOTTE	SPL SPL
NONCD0001917	JAMGOTCH WELL	4640 RANDOLPH ROAD	CHARLOTTE	Eval. Pending
NONCD0002794	JET LINE PRODUCTS, INC	720 MATTHEWS MINT HILL RD	MATTHEWS	NFA
NONCD0001932	JOHN PLUMIDES	4642 SHARON VIEW ROAD	CHARLOTTE	Eval. Pending
NONCD0000085	JONES & PRESNELL STUDIO	433 LAWTON ROAD	CHARLOTTE	SPL
NCD002462414	JONES CHEMICALS INC. OF NORTH CAROLI	610 MCNINCH STREET	CHARLOTTE	NFA
NONCD0001938	JONES ELECTRIC REPAIR CO	4251 GOLF ACRES DR	CHARLOTTE	Eval. Pending
NONCD0001946	KAISER FLUID TECHNOLOGIES	530 EAST SUGAR CREEK ROAD	CHARLOTTE	Eval. Pending
NONCD0003069	KALE BINDEX INC	HAWKINS AND DOGGETT STREETS	CHARLOTTE	Eval. Pending
NCD980729545 NONCD0001954	KELLY ROAD/BAILEY PROPERTY KFC - UNIVERSITY PARK SHOPPING CENTER	2905 KELLY RD 2121 BEATTIES FORD ROAD	CHARLOTTE CHARLOTTE	NFA Eval. Pending
NCD981927908	KIDD LANE BATTERY DISPOSAL	3607 KIDD LANE	CHARLOTTE	SPL
	The second second second	The state of the s		

21021070001044			CTIANT COTT	
NONCD0001956	KILDARE DRIVE SITE	KILDARE DRIVE	CHARLOTTE	Eval. Pending
NCD097361018 NONCD0001962	KIN PROPERTIES ABANDONED DRUMS KITTY DRIVE	920 EASTWAY DRIVE 4126 KITTY DRIVE	CHARLOTTE	Voluntary (AA) Eval. Pending
NONCD0001962 NONCD0001665	KMART AUTO SERVICE FACILITY (FRMER)	2609 FREEDOM DR	CHARLOTTE	Eval. Pending
NCD093344133	KOPPERS COMPANY, INC/KOCH ASPHALT	8030 OLD MOUNT HOLLY RD	PAW CREEK	NFA
NONCD0001973	KYSOR-MICH, FLEET DIVISION	5019 HOVIS ROAD	CHARLOTTE	Eval. Pending
NC0001329507	LAKE WYLIE PARTNERS, LLC	MALLARANNY & OUTWELL ROAD	CHARLOTTE	NFA
NONCD0003169	LAKEFILL ROAD CONTAMINATION	LAKEFILL RD	CHARLOTTE	Eval. Pending
NONCD0001982	LAWYERS ROAD WELLS	12315 LAWYERS ROAD	CHARLOTTE	Eval. Pending
NONCD0001983	LB FOSTER (FORMER)	1625 & 1701 STARITA ROAD	CHARLOTTE	Eval. Pending
NONCD0002009	LINDE GASES, FORMÉR	2810 WEST TRADE STREET	CHARLOTTE	Eval. Pending
NONCD0002011	LITTON-AIRTRON	1201 CONTINENTAL BLVD.	CHARLOTTE	Eval. Pending
NONCD0002012	LIVINGSTONE COATINGS CORPORATION	240 RHYNE ROAD	CHARLOTTE	Eval. Pending
NONCD0002584	LYNX LIGHT RAIL LINE/CHARLOTTE TRANSP	210 E TRADE ST	CHARLOTTE	Eval. Pending
NONCD0002022	LYONS RESIDENCE	3800 GLENWOOD DRIVE	CHARLOTTE	Eval. Pending
NONCD0002024	MAGLA PRODUCTS 1	404 NORTH CHURCH STREET	HUNTERSVILLE	Eval. Pending
NCD062552989	MALLARD CREEK RD/UNION OIL CO OF CA	14700 MALLARD CREEK RD	CHARLOTTE	Voluntary (AA)
NONCD0001144	MAMMOTH OAKS WATER SUPPLY WELL	MAMMOTH OAKS DR	CHARLOTTE	Eval. Pending
NONCD0002300	MARGARET WALLACE ROAD SITE	3534 MARGARET WALLACE RD	MATTHEWS	Eval. Pending
NONCD0000095	MARKEM CORPORATION	11401 WILMAR BOULEVARD	CHARLOTTE	NFA
NONCD0001498	MARSHALL AVE PCE	3616 MARSHALL AVENUE	CHARLOTTE	Eval. Pending
NONCD0001151	MATTHEWS BLDG SUPPLY/ESTUL TOOL	215 AMES ST	MATTHEWS	SPL
NONCD0002046 NONCD0002055	MATTHEWS COUNTRY CLUB	465 SAM NEWELL ROAD	MATTHEWS CHARLOTTE	Eval. Pending
	MCKELVEY NITRATES	6148 ST JOHNS LANE		Eval. Pending
NONCD0002056	MCLEAN ROAD MECKLENBURG CO. OIL SPILL BASIN CREE	2532 MCLEAN ROAD 626 MILLER STREET	CHARLOTTE	Eval. Pending NFA
NCD986189983 NONCD0002820	MELATEX INC (FORMER MELODY CHEMICALS)		CHARLOTTE	Eval. Pending
NONCD0002062	MERIDIAN CORPORATE CENTER	8501 IBM DRIVE	CHARLOTTE	NFA
NCD086861770	METAL IMPROVEMENT COMPANY	10000 OLD PINEVILLE RD	PINEVILLE	NFA
NONCD0001106	MICROTRON ABRASIVES, INC	10424 RODNEY ST	PINEVILLE	SPL
NONCD0001175	MIDTOWN SOUARE VALET DRY CLEANERS	401 S INDEPENDENCE BLVD	CHARLOTTE	SPL
NONCD0003094	MINT ST TCE CONTAMINATION	1500 BLOCK S MINT ST	CHARLOTTE	Eval. Pending
NONCD0001041	MITCHELL & BECKER	1928 SOUTH BOULEVARD	CHARLOTTE	NFA
NONCD0003134	MONROE RD ORGANICS	4726 MONROE RD	CHARLOTTE	Eval. Pending
NONCD0002574	MONROE RD PCE CONTAMINATION	4102 MONROE ROAD	CHARLOTTE	Eval. Pending
NONCD0003109	MONROE RD VOCS	3412 MONROE RD	CHARLOTTE	Eval. Pending
NCD024481848	MORELAND MCKESSON COMPANY	7901 BROOKSHIRE BOULEVARD	CHARLOTTE	NFA
NONCD0002807	MORNINGSIDE VILLAGE APTS	1418/1420 IRIS DR.	CHARLOTTE	Eval. Pending
NONCD0002101	MOUNT HOPE FACILITY	2000 DONALD ROSS ROAD	CHARLOTTE	NFA w/ Restr.
NONCD0002111	MYERS WELL	14217 SPRINGWATER DRIVE	MATTHEWS	Eval. Pending
NONCD0003124	N COLLEGE ST METALS IN GW	300 N COLLEGE ST	CHARLOTTE	Eval. Pending
NONCD0002112	N. TRYON MALL (CLEANING)	451 E SUGAR CREEK RD	CHARLOTTE	Eval. Pending
NONCD0002490	NATIONAL FLEET SUPPLY	6613 STATESVILLE RD	CHARLOTTE	Eval. Pending
NONCD0002119	NATIONAL TRANSPORT #2	601 JOHNSON ROAD	CHARLOTTE	Eval. Pending
NONCD0002121	NATIONS BANK - SOLVENT	201 NORTH TRYON STREET	CHARLOTTE	Eval. Pending
NONCD0002159	NCDOT ASPHALT SITE #14	OLD NATIONS FORD RD	PINEVILLE	Eval. Pending
NONCD0002160 NONCD0002161	NCDOT ASPHALT SITE #17/BLYTHE DEVELOPME NCDOT ASPHALT SITE #2 (CROWDER CONST)	CROWDER CONST. HWY 16, 6433 BR	PINEVILLE CHARLOTTE	Eval. Pending Eval. Pending
NONCD0002101	NCDOT ASPHALT SITE #5 (REA CONSTRUCTION)		CHARLOTTE	Eval. Pending
NONCD0002170	NCDOT ASPHALT SITE #56/BLYTHE IND.	2911 NORTH GRAHAM STREET	CHARLOTTE	Eval. Pending
NONCD0002171	NCDOT ASPHALT SITE #37 - REA CONSTRUCTIO		CHARLOTTE	Eval. Pending
		11333 REAMES ROAD	CHARLOTTE	Eval. Pending
NONCD0002158	NCDOT ASPHALT SITE NO 13 REA CONTSR		CHARLOTTE	Eval. Pending
		GRAHAM STREET BRIDGE OVER RR T		Eval. Pending
NONCD0002179		1119 E SUGAR CREEK RD	CHARLOTTE	Eval. Pending
NONCD0002324	NCDOT PROPERTY-PARCEL 7B	510 W 4TH ST	CHARLOTTE	Eval. Pending
NONCD0003154	NEBEL KNITTING	121 WEST BLVD	CHARLOTTE	Eval. Pending
NONCD0002204	NIVENS PROPERTY	3022 GRIFFITH STREET	CHARLOTTE	Eval. Pending
NONCD0003034	NORFOLK SOUTHERN INTERMODAL	325 PARKWOOD AVE	CHARLOTTE	Eval. Pending
NONCD0002211	NORFOLK SOUTHERN RAILWAY-SOLVENT-UNIC		CHARLOTTE	Eval. Pending
NONCD0003083		4227 N GRAHAM ST	CHARLOTTE	Eval. Pending
		9943 PACKARD ST	PINEVILLE	Eval. Pending
NCD986172518		OLD MT HOLLY RD & FREEDOM DR		SPL
NONCD0001333	OMNISOURCE SE/ATLANTIC SCRAP & PROCESS		CHARLOTTE	Eval. Pending
		ORR ROAD	CHARLOTTE	Eval. Pending
	OZONIC INTERNATIONAL P-3800 CHARLOTTE RAIL MULTIMODAL STATIO	2033 SOUTH BOULEVARD	CHARLOTTE	NFA Eval. Pending
NONCD0001604	P-3000 CHARLOTTE RAIL MULTIMODAL STATIO	MALL W TRADE ST	CHARLOTTE	Eval. Fellung

NCD000828905	PACKAGE PRODUCTS COMPANY	1930 CAMDEN RD	CHARLOTTE	NFA
NONCD0002256	PALOMINO CLUB	9607 ALBEMARLE ROAD	CHARLOTTE	Eval. Pending
NONCD0002260	PANTRY 824 SOLVENTS	8925 NATIONS FORD ROAD	CHARLOTTE	Eval. Pending
NONCD0002270	PARKER NALL WELL	8702-B STATESVILLE RD	CHARLOTTE	Eval. Pending
NCD053010732	PARKS-CRAMER COMPANY	2000 S BLVD	CHARLOTTE	SPL
NONCD0002976	PARKWOOD STATION	1721 N CALDWELL ST	CHARLOTTE	Eval. Pending
NONCD0002506	PAWLEY DRIVE CONTAMINATION	312 PAWLEY DRIVE	CHARLOTTE	Eval. Pending
NCD055162069 NONCD0002287	PELTON & CRANE PLANT (FORMER) PEOPLES CLEANERS	200 CLANTON ROAD 1930 BEATTIES FORD ROAD	CHARLOTTE CHARLOTTE	Voluntary (AA) Eval. Pending
NONCD0002287	PEP BOYS 150	9415 E INDEPENDENCE BLVD	MATTHEWS	NFA
NONCD0002293	PERFECTING SERVICE DIVISION	332 ATANDO AVENUE	CHARLOTTE	Eval. Pending
NONCD0003044	PERFECTION DRY CLEANER & LAUNDRY	1423 E 4TH ST	CHARLOTTE	Eval. Pending
NONCD0002294	PERIGON	107 INDUSTRIAL DRIVE	MATTHEWS	Eval. Pending
NONCD0002296	PETROLEUM TANK SERVICE #2	7335 ORR ROAD	CHARLOTTE	Eval. Pending
NONCD0003005	PHILEMON AVE SITE	E CRAIGHEAD RD & PHILEMON AVE	CHARLOTTE	Eval. Pending
NCD980558779	PHOENIX RESOURCES, INC.	1373 E MOREHEAD STREET	CHARLOTTE	NFA
NCD059144188	PHOTO CORPORATION OF AMERICA	801 CRESTDATEL AVE	MATTHEWS	NFA
NCD066309113	PIEDMONT HEAT TREATING CORP	3311 GRIFFITH STREET	CHARLOTTE	NFA
NONCD0002310	PINE ISLAND DRIVE	10135 LITTLE FIELD RD	CHARLOTTE	Eval. Pending
NONCD0000069	PLANK ROAD/UNION CARBIDE	OLD PLANK RD	CHARLOTTE	NFA
NONCD0002327	POWELL LUMBER COMPANY PRAYAIR SURFACE TECHNOLOGIES	CROMPTON STREET	CHARLOTTE	Eval. Pending
NCD000613273 NONCD0002331		8501 OLD STATESVILLE RD 1901 SOUTH TRYON STREET	CHARLOTTE	Eval. Pending
NONCD0002331 NONCD0002912	PRIME EQUIPMENT COMPANY PRIMROSE AVE PCE CONTAMINATION	2310 OLD STEELE CREEK RD	CHARLOTTE	Eval. Pending Eval. Pending
NONCD0001912	PRINTING TECHNOLOGY	1009 CARPET STREET	CHARLOTTE	NFA
NONCD0002348	OUALEX	2519 DISTRIBUTION STREET	CHARLOTTE	Eval. Pending
NONCD0002991	OUARLES PETROLEUM-WEST CRAIGHEAD RD	1509 W CRAIGHEAD RD	CHARLOTTE	Eval. Pending
NCD079045027	QUEENS PROPERTY	RESEARCH DRIVE	CHARLOTTE	NFA
NONCD0003074	R AND R CLEANERS	3601 S TRYON ST	CHARLOTTE	Eval. Pending
NONCD0002356	R.H. BOULIGNY #2	2320 NORTH DAVIDSON STREET	CHARLOTTE	Eval. Pending
NCD003149663	RADIATOR SPECIALTY COMPANY	1900 WILKINSON BLVD	CHARLOTTE	SPL
NONCD0002369	RAMSEY PRODUCTS	3701 PERFORMANCE ROAD	CHARLOTTE	Eval. Pending
NONCD0002373	RANGER TRANSPORT WELL	6624 LAKEVIEW RD	CHARLOTTE	Eval. Pending
NONCD0001201	REEVES BROTHERS-BAILEY RD DUMP	BAILEY RD	CORNELIUS	NFA w/ Restr.
NCD000773663 NONCD0002099	REICHHOLD CHEMICAL, INC. REVERDY LANE SOLVENTS	DORMAN ROAD REVERDY LANE	PINEVILLE MATTHEWS	NFA NFA
NONCD0002390	REXAM FACILITY, FORMER	700 CRESTDALE ROAD	MATTHEWS	Eval. Pending
NONCD0002390	REYNOLDS & SON CONSTRUCTION	11401 LAWYERS ROAD	MINT HILL	Eval. Pending
NONCD0002397	RHYNE ROAD	RHYNE ROAD	CHARLOTTE	Eval. Pending
NCN000410302	RIDGE LANE RD DIELDRIN CONTAMINATION	RIDGE LANE RD	CHARLOTTE	Eval. Pending
NONCD0002593	RJS/STS, LLC PROPERTY-PARCEL 32	1320 S GRAHAM ST	CHARLOTTE	Eval. Pending
NONCD0002419	ROHM & HAAS	215 LAWTON ROAD	CHARLOTTE	Eval. Pending
NONCD0002423	ROUNTREE PLANTATION GARDEN CENTER	517 ROUNTREE ROAD	CHARLOTTE	Eval. Pending
NCD980838379	ROWE CORP PROPERTY/BOULIGNY SITE	433 W MOREHEAD ST	CHARLOTTE	SPL
NONCD0003170	ROZZELLES FERRY RD PCE	BUNGALOW & ROZZELLES FERRY RI		Eval. Pending
NONCD0002433	RYERSON FACILITY, FORMER	5435 HOVIS ROAD	CHARLOTTE	Eval. Pending
NONCD0002295 NCD000609859	SAINT FRANCES DRIVE CONTAMINATION SCA CHEMICAL SERVICES, INC.	5916 SAINT FRANCES DRIVE WAS NEVER BUILT	CHARLOTTE	Eval. Pending NFA
NCN000410441	SCERCY WELL/ROBINWOOD DR	5101 ROBINWOOD DRIVE	CHARLOTTE	Eval. Pending
NCD093338119	SCM CORP. GLIDDEN COATINGS & RESINS	3926 GLENWOOD DRIVE	CHARLOTTE	SPL
NONCD0002456	SEARS 8075 SOLVENTS	11407 GRANITE ST	CHARLOTTE	Eval. Pending
NONCD0002472	SIDES RESIDENCE	336 FIELDING ROAD	CHARLOTTE	Eval. Pending
NONCD0001002	SIGNART		CHARLOTTE	NFA
NCD083678631	SINCLAIR AND VALENTINE CO.	515 S TURNER AVE	CHARLOTTE	NFA w/ Restr.
NCD024488025	SMITH METAL & IRON COMPANY	712 W 3 RD ST	CHARLOTTE	NFA
NONCD0002488	SONOCO CARTON FACILITY, FORMER	8800 SOUTH BOULEVARD	CHARLOTTE	NFA
NONCD0001994	SOUTH BOULEVARD SOLVENT CONTAMINATION		CHARLOTTE	Eval. Pending
NONCD0003163	SOUTH TRYON STREET PCE	4500 SOUTH TRYON STREET	CHARLOTTE	Eval. Pending
NCD024488355 NCD980728620	SOUTHEASTERN EXTERMINATING CO. SOUTHEASTERN POLLUTION CONTROL	4037 E INDEPENDENCE BLVD	CHARLOTTE PINEVILLE	NFA NFA
NONCD0002497	SOUTHERN CAST	801 PECAN AVENUE	CHARLOTTE	Eval. Pending
NCD990715658	SOUTHERN MANUFACTURING, INC.	1000 SEABOARD ST	CHARLOTTE	SPL
NONCD0002500	SOUTHERN METALS - SOLVENTS	2200 DONALD ROSS ROAD	CHARLOTTE	Eval. Pending
NONCD0003152	SOUTHERN RESOURCES SCRAP METAL	3826 RALEIGH STREET	CHARLOTTE	Eval. Pending
NONCD0001003	SOUTHLAND	4450 SOUTH BOULEVARD	CHARLOTTE	NFA
NONCD0001076	SOUTHSIDE INVESTMENTS LLC	2222 SOUTH BLVD	CHARLOTTE	SPL
NCD986205953	SOUTHWOOD CORPORATION	4700 WESTINGHOUSE BLVD	CHARLOTTE	Eval. Pending
				_

NONCD0002520	SPEIZMAN PROPERTY	4801 SILABERT AVENUE	CHARLOTTE	Eval. Pending
NONCD0001384	STANDARD UNIFORM	600 PHILLIP DAVIS DR	CHARLOTTE	Eval. Pending
NONCD0002540	STEELE CREEK AND SAM NEELY RDS	STEELE CREEK & SAM NEELY RDS	CHARLOTTE	Eval. Pending
NONCD0001549	STORK PRINT AMERICANA	3201 ROTARY DR	CHARLOTTE	Eval. Pending
NCD083669952	STORY BURIAL AREAS/UNION CHEMICAL	6101 ORR ROAD	CHARLOTTE	Voluntary (AA)
NONCD0001101	STRONGHAVEN WAREHOUSE	433 EAST JOHNS ST	MATTHEWS	Voluntary (AA)
NCD980503155	SUMMIT AVENUE SITE	420 SOUTH SUMMIT AVE	CHARLOTTE	NFA
NONCD0002560 NONCD0002325	SUNOCO #4-1475 - SOLVENTS SUNSET DRIVE SOLVENTS	1138 N TRYON STREET SUNSET DR	CHARLOTTE MINT HILL	Eval. Pending Eval. Pending
NONCD0002525	SUPERIOR INK COMPANY	4820 ROZZELLS FERRY ROAD	CHARLOTTE	Eval. Pending
NONCD0002568	SWARTZ & SONS (SMITH METAL & IRON W	W. 3 RD AND CEDAR	CHARLOTTE	Eval. Pending
NONCD0001354	SWEDEN RD PCE	4710 & 4746 SWEDEN RD	CHARLOTTE	Eval. Pending
NCD981921083	SWIFT ADHESIVES	9724 INDUSTRIAL DRIVE	PINEVILLE	SPL
NCD980557763	SWIFT ADHESIVES & COATINGS/CHARLOTTE	2917 YOUNGBLOOD STREET	CHARLOTTE	NFA
NONCD0002583	TAYLOR SALT & CHEMICAL 2	3915 GLENWOOD DRIVE	CHARLOTTE	Eval. Pending
NONCD0002585	TEMCO (FORMER VENTRA)	2711 WILKINSON BLVD	CHARLOTTE	Eval. Pending
NONCD0001927	TENNECO ALBEMARLE & LAWYERS RD CT/PCE		CHARLOTTE	Eval. Pending
NONCD0001504	TERMINEX OF CHARLOTTE	2001 S TRYON ST	CHARLOTTE	Eval. Pending
NONCD0000011	TERRELL MACHINE SHOP	3000-3030 SOUTH BLVD	CHARLOTTE	SPL
NCD046148318	TEXACO INC/PAW CREEK	410 SADLER RD	CHARLOTTE	SPL
NCD000770016	TEXAS CITY REFINING COMPANY	7325 OLD MT HOLLY RD GRAHAM STREET	PAW CREEK	Eval. Pending
NONCD0000074 NONCD0002589	TEXTILE CHEMICAL FACILITY THIRD AND CHURCH STREET	THIRD AND CHURCH STREET	CHARLOTTE	SPL Fool Dooding
NONCD0002589 NONCD0002591	THOMAS CONCRETE	3701 N GRAHAM STREET	CHARLOTTE	Eval. Pending Eval. Pending
NCD095470332	THONIT A SIMMONS COMPANY	11900 STEELE CREEK ROAD	CHARLOTTE	SPL
NONCD0002600	TILLETT CHEMICAL, INC.	316 COLLEGE STREET	PINEVILLE	Eval. Pending
NCD981478480	TODDVILLE OPERATIONS/DUKE POWER	610 TODDVILLE ROAD	CHARLOTTE	NFA
NCD986231967	TOM SADLER ROAD WELLS	TOM SADLER RD	CHARLOTTE	SPL
NONCD0002609	TOMMYS AUTOMOTIVE - SOLVENTS	6000 THE PLAZA	CHARLOTTE	Eval. Pending
NONCD0002611	TOWN CENTER PROJECT	20101 N MAIN ST	CORNELIUS	Eval. Pending
NONCD0002618	TRADEMART ASSOC UNITED PROP	500 BLOCK S COLLEGE STREET	CHARLOTTE	Eval. Pending
NONCD0002620	TRANE SERVICE FIRST	4500 MORRIS FIELD DRIVE	CHARLOTTE	Eval. Pending
NONCD0000088	TRANS TECHNOLOGY	5535 WILKINSON BLVD	CHARLOTTE	SPL
NONCD0003142	TRYON AND MATHESON PCE CONTAMINATION		CHARLOTTE	Eval. Pending
NONCD0003128 NC0001290667	TRYON STREET TCE TRYON STREET U-HAUL	2321 SOUTH TRYON ST 1224 NORTH TRYON STREET	CHARLOTTE CHARLOTTE	Eval. Pending NFA
NCD980844336	UNION CARBIDE BATTERY	5400 HOVIS ROAD	CHARLOTTE	SPL
NCD000623207	UNION CARBIDE-LINDE DIVISION	6017 BELHAVEN BLVD	CHARLOTTE	NFA
NCD000609982	UNION OIL CO. SE TERM/PAW CREEK	7300 OLD MT HOLLY RD	PAW CREEK	Eval. Pending
NONCD0002895	UNITED SCRAP, INC.	3600 PRIMROSE AVE	CHARLOTTE	Eval. Pending
NONCD0002654	UNIVERSAL STAINLESS	10801 NATIONS FORD ROAD	PINEVILLE	Eval. Pending
NONCD0002656	UNOCAL - GOODRICH	12040 GOODRICH DRIVE	CHARLOTTE	Eval. Pending
NONCD0002657	US AIRWAYS MAINTENANCE FACILITY	5020 HANGAR ROAD	CHARLOTTE	Eval. Pending
NC3210021330	USA RESERVE XVIII AIRBORNE CORPS	1412 WESTOVER DR	CHARLOTTE	NFA
NC6210022905	USA RESERVE XVIII AIRBORNE CORPS	1300 WESTOVER DR	CHARLOTTE	NFA
NONCD0000003 NONCD0003132	VAN WATERS & ROGERS VERMEER ALL ROADS	ATANDO INDUSTRIAL PARK 201 CROMPTON ST	CHARLOTTE	SPL Fool Pooling
NONCD0003132 NONCD0002674	VIRGINIA CAROLINA FREIGHT LINES #2	710 CALVERT STREET	CHARLOTTE	Eval. Pending Eval. Pending
NONCD0002675	VIRKLER CO. PLANT	1022 PRESSLEY ROAD	CHARLOTTE	Eval. Pending
NONCD0002686	WAHLRAB RESIDENCE	3040 SHAMROCK DRIVE	CHARLOTTE	Eval. Pending
NONCD0002690	WALDON ROAD	WALDON ROAD & KIKER ROAD	CHARLOTTE	Eval. Pending
NONCD0002697	WARREN ROAD	WARREN ROAD - NEAR CHAR-DOUG	ACHARLOTTE	Eval. Pending
NONCD0001037	WEST BLVD	224 & 228 WEST BLVD	CHARLOTTE	Eval. Pending
NONCD0003145	WEST CARSON GROUNDWATER CONTAMINATION		CHARLOTTE"	Eval. Pending
NONCD0002705	WEST LIDDELL ST	235 WEST LIDDELL STREET	CHARLOTTE	Eval. Pending
NONCD0003090	WEST MOREHEAD ST GROUNDWATER PCE CON			Eval. Pending
NONCD0003093	WEST MOREHEAD ST GROUNDWATER TCE CON		CHARLOTTE	Eval. Pending
NONCD0001091		147 W MOREHEAD ST	CHARLOTTE	NFA
NONCD0003111 NONCD0002708		511 AND 527 WEST TREMONT AVE WESTINGHOUSE BV & CORDAGE ST V	CHARLOTTE	Eval. Pending Eval. Pending
NONCD0002708		2001 W MOREHEAD ST	CHARLOTTE	NFA
NONCD000020 NONCD0002709		1506 - 1550 WEST BOULEVARD	CHARLOTTE	Eval. Pending
NONCD0002724		10102 ALBEMARLE ROAD	CHARLOTTE	Eval. Pending
NONCD0002725		ALBEMARLE RD	CHARLOTTE	Eval. Pending
NONCD0003131	WILKINSON BLVD METALS	3015 WILKINSON BLVD	CHARLOTTE	Eval. Pending
NONCD0003126	WILKINSON BLVD PCE	2601 AND 2613 WILKINSON BLVD	CHARLOTTE	Eval. Pending
NCD003151651	WILLARD SMELTING CO.	101 NEWBERN ST	CHARLOTTE	SPL

Eval. Pending — Evaluations Pending NFA — No Further Action

SPL — Sites Priority List NFA w/ Restr. — No Further Action with property-use restrictions

Voluntary (AA) — Voluntary Action Non-Haz Site — Non-hazardous substance site

NONCD0003161	WINONA STREET CONTAMINATION	131 WINONA ST	CHARLOTTE	Eval. Pending
NCD024477556	WINSTON CONTAINER COMPANY	4732 MORRIS FIELD RD	CHARLOTTE	SPL
NONCD0002753	WOODLAWN CENTER PROPERTY	1600 WOODLAWN ROAD	CHARLOTTE	Eval. Pending
NONCD0002756	WOODWARD NITRATES	19714 STOUGH FARM ROAD	CORNELIUS	Eval. Pending
NONCD0002760	WORTH CHEMICAL	818 TUCKASEEGEE ROAD	CHARLOTTE	Eval. Pending
NONCD0002890	YARDS AT NODA	400 E 33 RD ST	CHARLOTTE	Eval. Pending
NONCD0002771	YELLOW FREIGHT SYSTEM 3	11001 REAMES ROAD	CHARLOTTE	Eval. Pending
NONCD0001051	YUASA-EXIDE DISTRIBUTION CTR	3713 N. DAVIDSON ST.	CHARLOTTE	NFA
MITCHELL				
NONCD0000028	CAROLINA P&L CO. SPRUCE PINE	MOUNTAIN LAUREL DR	SPRUCE PINE	NFA
NCD986188795	CARTERS RIDGE ROAD SITE	CARTER'S RIDGE ROAD	SPRUCE PINE	NFA
NCD986171171	ETHAN ALLEN-SPRUCE PINE	200 ETHAN ALLEN DRIVE	SPRUCE PINE	NFA
NCD024817827	HENREDON FURNITURE	ALTAPASS ROAD	SPRUCE PINE	SPL
NCD981929375	HUMPBACK MOUNTAIN ROAD DRUM	4 MI EAST OF SPRUCE PINE	SPRUCE PINE	NFA
NCD991277724	MITCHELL SYSTEMS, INC.	ALTAPASS RD	SPRUCE PINE	SPL
NONCD0002950	UNIMIN CRYSTAL PLANT	136 CRYSTAL DR	SPRUCE PINE	Eval. Pending
MONTGOMERY NONCD0002862	ALCOA SHOOTING RANGE	TUCKERTOWN RD		NFA
NONCD0002862	ALCOA SHOOTING KANGE ALCOA-NARROWS POWERHOUSE	PINE STREET		NFA
NONCD0001081	CHAPPEL FARM SITE	228 SULFER SPRINGS RD	CANDOR	Eval. Pending
NONCD0001476 NONCD0002106	MULLINEX GROCERY	3079 HIGHWAY 109	TROY	Eval. Pending
NONCD0003177	MT GILEAD COTTON OIL CO	299 INDUSTRY DR	MT GILEAD	Eval. Pending
NCD054284518	STANDARD PACKAGING CORPORATION	HWY 73 W	MT GILEAD	SPL
MOORE	STANDARD PACKAGENG CONTOINTION	1141 73 4	MI GEERE	SPL
NONCD0002857	ABERDEEN FLORIST & GARDEN CENTER	500 S SANDHILLS BLVD	ABERDEEN	SPL
NONCD0003115	BREWERS REPAIR SHOP	8325 NC HWY 705	EAGLE SPRINGS	Eval. Pending
NCD048181218	CAROLINA GALVANIZING CORP.	HWY 221 E	ABERDEEN	SPL
NONCD0001528	COLONIAL ABRASIVES	312 SOUTH PINE STREET	ABERDEEN	Eval. Pending
NONCD0001716	FIRST BANK PROPERTY-OLD DUMP	OFF HWY 211	PINEHURST	Eval. Pending
NCD060291051	HOW ENTERPRISES	TAYLOR STREET	ABERDEEN	NFA
NCD144192606	PARKER-ZENITH	TAYLOR STREET	ABERDEEN	SPL
NCD060306727	RICHARDS, WC COMPANY, INC.	101 EAST MAPLE STREET	ABERDEEN	SPL
NONCD0000064	ROY F. BURT ENTERPRISES	HWY 15/501	CARTHAGE	NFA
NCD003234549	SCM PROCTOR SILEX/WEAREVER	575 YADKIN RD	SOUTHERN PINES	Voluntary (AA)
NONCD0002461	SEVEN LAKES WELL # 3	NC 211	SEVEN LAKES	Eval. Pending
NCD049845266	STANLEY CASE GOODS (FORMER)	HWY 211	WEST END	SPL
NCN000407188	US 1-15/501 ABERDEEN	517 S SANDHILLS BLVD	ABERDEEN	SPL
NCD981929391	VASS TRUCK WRECK	US 1	VASS	NFA
NASH				
NCD990733180	ABBOTT LABS	HWY 301 N	ROCKY MOUNT	Eval. Pending
NCD040042426	AEROQUIP	8171 PLANER MILL RD	MIDDLESEX	SPL
NONCD0001247	ALLIED SIGNAL/FMR BENDIX	HWY301/SR1540,WESLEYLAN BLVD N		Eval. Pending
NONCD0001258	AMERLINK SPILL	PO BOX 669	BATTLEBORO	Eval. Pending
NONCD0001047	BAILEY SUBSTATION	NC 581 SOUTH	BAILEY	NFA
NONCD0001345	BOBBY MURRAY TOYOTA	387 WESLEYAN BLVD		Eval. Pending
NONCD0001073	BONE FARM PESTICIDE AREA	HWY 58/SR 1717	NASHVILLE	NFA
NONCD0001445 NONCD0001511	CAROLINA FREIGHT-ROCKY MOUNT CLAY STRICKLAND/LITTLE RIVER	1431 WESLEYAN BLVD	ROCKY MOUNT	Eval. Pending
NONCD0001311	CLEAN-CLEAN DRY CLEANERS/VIP CLEANERS	1216 MACEDONIA ROAD (ST. HWY 1	ROCKY MOUNT	Eval. Pending SPL
NONCD0001170	CS HENRY TRANSFER #2.3	2440 N. CHURCH ST.		Eval. Pending
NCD067178707	FAWN PLASTICS CO., INC.	10235 US 264A	MIDDLESEX	SPL
NCD990867855	FAWN PLASTICS CO., INC.	401 JEFFREYS ROAD	ROCKY MOUNT	SPL
NONCD0001730	FONTAINE FIFTH WHEEL (FORMER)	3883 SOUTH CHURCH STREET		NFA w/ Restr.
NONCD0001762	GENTEX PRINTING	1021 THORPE ROAD	ROCKY MOUNT	
NONCD0001784			BATTLEBORO	Eval. Pending
	GOLD KOCK TEXACO	KT I BOX 161	DATILEDUNU	
NONCD0003040	GOLD ROCK TEXACO GOODYEAR 2056	RT 1 BOX 161 2088 STONE ROSE DRIVE		
	GOODYEAR 2056 GRIFFIN FERTILIZER SPILL	2088 STONE ROSE DRIVE	ROCKY MOUNT	Eval. Pending NFA
NONCD0003040	GOODYEAR 2056		ROCKY MOUNT ROCKY MOUNT	Eval. Pending
NONCD0003040 NONCD0001800	GOODYEAR 2056 GRIFFIN FERTILIZER SPILL	2088 STONE ROSE DRIVE GREEN HILLS ROAD	ROCKY MOUNT ROCKY MOUNT ROCKY MOUNT	Eval. Pending NFA
NONCD0003040 NONCD0001800 NONCD0001831	GOODYEAR 2056 GRIFFIN FERTILIZER SPILL HAYNES RUBBER & SUPPLY COMPANY	2088 STONE ROSE DRIVE GREEN HILLS ROAD 942 NORTH CHURCH STREET	ROCKY MOUNT ROCKY MOUNT ROCKY MOUNT	Eval. Pending NFA NFA
NONCD0003040 NONCD0001800 NONCD0001831 NCD980838478	GOODYEAR 2056 GRIFFIN FERTILIZER SPILL HAYNES RUBBER & SUPPLY COMPANY HONEYWELL INTERNATIONAL INC	2088 STONE ROSE DRIVE GREEN HILLS ROAD 942 NORTH CHURCH STREET 3475 N WESLEYAN BLVD	ROCKY MOUNT ROCKY MOUNT ROCKY MOUNT ROCKY MOUNT	Eval. Pending NFA NFA Eval. Pending
NONCD0003040 NONCD0001800 NONCD0001831 NCD980838478 NONCD0001896 NC0000195743 NCD055359079	GOODYEAR 2056 GRIFFIN FERTILIZER SPILL HAYNES RUBBER & SUPPLY COMPANY HONEYWELL INTERNATIONAL INC INDUSTRIAL ELECTRIC/HALE	2088 STONE ROSE DRIVE GREEN HILLS ROAD 942 NORTH CHURCH STREET 3475 N WESLEYAN BLVD HWY 97 W.	ROCKY MOUNT ROCKY MOUNT ROCKY MOUNT ROCKY MOUNT ROCKY MOUNT NASHVILLE SPRING HOPE	Eval. Pending NFA NFA Eval. Pending Eval. Pending NFA Voluntary (AA)
NONCD0003040 NONCD0001800 NONCD0001831 NCD980838478 NONCD0001896 NC0000195743 NCD055359079 NCD042891663	GOODYEAR 2056 GRIFFIN FERTILIZER SPILL HAYNES RUBBER & SUPPLY COMPANY HONEYWELL INTERNATIONAL INC INDUSTRIAL ELECTRIC/HALE JIMMY GREEN METALS MASONITE CORP. FIBERBOARD DIV. MITCHELL ENGR CO/CECO BLDG. DIV.	2088 STONE ROSE DRIVE GREEN HILLS ROAD 942 NORTH CHURCH STREET 3475 N WESLEYAN BLVD HWY 97 W. BARN HILL CHURCH ROAD HWY 64 & SR 1306 BYPASS 301	ROCKY MOUNT ROCKY MOUNT ROCKY MOUNT ROCKY MOUNT ROCKY MOUNT NASHVILLE SPRING HOPE ROCKY MOUNT	Eval. Pending NFA NFA Eval. Pending Eval. Pending NFA Voluntary (AA) NFA w/ Restr.
NONCD0003040 NONCD0001800 NONCD0001831 NCD980838478 NONCD0001896 NC0000195743 NCD055359079	GOODYEAR 2056 GRIFFIN FERTILIZER SPILL HAYNES RUBBER & SUPPLY COMPANY HONEYWELL INTERNATIONAL INC INDUSTRIAL ELECTRIC/HALE JIMMY GREEN METALS MASONITE CORP. FIBERBOARD DIV.	2088 STONE ROSE DRIVE GREEN HILLS ROAD 942 NORTH CHURCH STREET 3475 N WESLEYAN BLVD HWY 97 W. BARN HILL CHURCH ROAD HWY 64 & SR 1306	ROCKY MOUNT ROCKY MOUNT ROCKY MOUNT ROCKY MOUNT ROCKY MOUNT NASHVILLE SPRING HOPE ROCKY MOUNT	Eval. Pending NFA NFA Eval. Pending Eval. Pending NFA Voluntary (AA)
NONCD0003040 NONCD0001800 NONCD0001831 NCD980838478 NONCD0001996 NC0000195743 NCD055359079 NCD042891663 NCD986197325 NCD986197317	GOODYEAR 2056 GRIFFIN FERTILIZER SPILL HAYNES RUBBER & SUPPLY COMPANY HONEYWELL INTERNATIONAL INC INDUSTRIAL ELECTRIC/HALE JIMMY GREEN METALS MASONITE CORP. FIBERBOARD DIV. MITCHELL ENGR CO/CECO BLDG. DIV. ROCKY MOUNT COAL GAS PLANT NO. 1 ROCKY MOUNT COAL GAS PLANT NO. 2	2088 STONE ROSE DRIVE GREEN HILLS ROAD 942 NORTH CHURCH STREET 3475 N WESLEYAN BLVD HWY 97 W. BARN HILL CHURCH ROAD HWY 64 & SR 1306 BYPASS 301 WYE STREET 100 EAST VIRGINIA STREET	ROCKY MOUNT ROCKY MOUNT ROCKY MOUNT ROCKY MOUNT ROCKY MOUNT NASHVILLE SPRING HOPE ROCKY MOUNT ROCKY MOUNT ROCKY MOUNT	Eval. Pending NFA NFA Eval. Pending Eval. Pending NFA Voluntary (AA) NFA w/ Restr. Voluntary (AA) Voluntary (AA)
NONCD0003040 NONCD0001800 NONCD0001831 NCD980838478 NONCD0001896 NC0000195743 NCD055359079 NCD042891663 NCD986197325 NCD986197317 NCD981933096	GOODYEAR 2056 GRIFFIN FERTILIZER SPILL HAYNES RUBBER & SUPPLY COMPANY HONEYWELL INTERNATIONAL INC INDUSTRIAL ELECTRIC/HALE JIMMY GREEN METALS MASONITE CORP. FIBERBOARD DIV. MITCHELL ENGR CO/CECO BLDG. DIV. ROCKY MOUNT COAL GAS PLANT NO. 1 ROCKY MOUNT COAL GAS PLANT NO. 2 ROCKY MOUNT, OLD AIRPORT	2088 STONE ROSE DRIVE GREEN HILLS ROAD 942 NORTH CHURCH STREET 3475 N WESLEYAN BLVD HWY 97 W. BARN HILL CHURCH ROAD HWY 64 & SR 1306 BYPASS 301 WYE STREET 100 EAST VIRGINIA STREET US 301 BUSINESS	ROCKY MOUNT ROCKY MOUNT ROCKY MOUNT ROCKY MOUNT ROCKY MOUNT NASHVILLE SPRING HOPE ROCKY MOUNT ROCKY MOUNT ROCKY MOUNT ROCKY MOUNT ROCKY MOUNT	Eval. Pending NFA NFA Eval. Pending Eval. Pending NFA Voluntary (AA) NFA w/ Restr. Voluntary (AA) NFA w/ Restr.
NONCD0003040 NONCD0001800 NONCD0001831 NCD980838478 NONCD0001996 NC0000195743 NCD055359079 NCD042891663 NCD986197325 NCD986197317	GOODYEAR 2056 GRIFFIN FERTILIZER SPILL HAYNES RUBBER & SUPPLY COMPANY HONEYWELL INTERNATIONAL INC INDUSTRIAL ELECTRIC/HALE JIMMY GREEN METALS MASONITE CORP. FIBERBOARD DIV. MITCHELL ENGR CO/CECO BLDG. DIV. ROCKY MOUNT COAL GAS PLANT NO. 1 ROCKY MOUNT COAL GAS PLANT NO. 2	2088 STONE ROSE DRIVE GREEN HILLS ROAD 942 NORTH CHURCH STREET 3475 N WESLEYAN BLVD HWY 97 W. BARN HILL CHURCH ROAD HWY 64 & SR 1306 BYPASS 301 WYE STREET 100 EAST VIRGINIA STREET	ROCKY MOUNT ROCKY MOUNT ROCKY MOUNT ROCKY MOUNT ROCKY MOUNT NASHVILLE SPRING HOPE ROCKY MOUNT ROCKY MOUNT ROCKY MOUNT	Eval. Pending NFA NFA Eval. Pending Eval. Pending NFA Voluntary (AA) NFA w/ Restr. Voluntary (AA) Voluntary (AA)

NONCD0002582	TAU VALLEY APARTMENTS	237 WINSTEAD AVENUE	ROCKY MOUNT	Eval. Pending
NCD072028251	TORPEDO WIRE & STRIP, INC.	INSTRUMENT DR	ROCKY MOUNT ROCKY MOUNT	NFA
NONCD0002712 NEW HANOVER	WESTRIDGE VILLAGE SHP CTR/CLEAN CLEAN	1205 WINSTEAD AVE	KOCKI MOUNI	Eval. Pending
NONCD0002781	ADAMS PAINTING SERVICE	722 WELLINGTON AVE	WILMINGTON	SPL
NCD981929557	ALANDALE DR 4008 CHEMICALS	4008 ALANDALE DRIVE	WILMINGTON	NFA
NONCD0002888	ALDERMAN PROPERTY (FRMR) POINT HARBOR		WILMINGTON	NFA
NONCD0001922	ALKALI SCREEN PRINTING	6420 AMSTERDAM WAY	WILMINGTON	SPL
NONCD0002564	ALLENS FARM SUPPLY	511 N 3RD ST	WILMINGTON	SPL
NONCD0001250	ALMONT SHIPPING	929 N FRONT STREET	WILMINGTON	SPL
NONCD0001253	AMERICAN CRANE CORPORATION	202 RALFIGH ST.	WILMINGTON	Eval. Pending
NONCD0002779	APAC-CASTLE HAYNE ASPHALT PLANT	4909 N COLLEGE RD	CASTLE HAYNE	SPL
NONCD0001306	B&K AUTO SERVICES	5932 CAROLINA BEACH ROAD	WILMINGTON	NFA
NONCD0001330	BECKER BUILDERS SUPPLY COMPANY	4614 MARKET STREET	WILMINGTON	SPL
NONCD0003073	BOB KING PONTIAC	5115 NEW CENTRE DR	WILMINGTON	Eval. Pending
NONCD0001391	BROWNS RADIATOR SERVICE	2136 WRIGHTSVILLE AVE	WILMINGTON	SPL
NONCD0001429	CAPE FEAR AUTO	4222 OLEANDER DR	WILMINGTON	Eval. Pending
NCD986171965	CARO-KNIT	SMITH CREEK PKWY & 23RD	WILMINGTON	Voluntary (AA)
NONCD0002961	CARTER COIN LAUNDRY & CLEANERS	1018 N 3RD ST	WILMINGTON	Eval. Pending
NONCD0000015	CENTRAL TRANSPORT COMPANY	215 SAMPSON ST	WILMINGTON	SPL
NONCD0001200	COASTLINE INN PROPERTY	503 NUTT ST	WILMINGTON	SPL
NONCD0002851	COCA-COLA BOTTLING FACILITY CONTAINER PRODUCTS CORP.	1002 PRINCESS ST 1223 N. 23RD STREET	WILMINGTON	NFA NFA
NCD980557813 NONCD0003101	CORBETT FARMING FACILITY	2501 BLUE CLAY RD	WILMINGTON WILMINGTON	Eval. Pending
NCD003938586	CORNING GLASS WORKS	310 NORTH COLLEGE ROAD	WILMINGTON	SPL
NONCD0001550	COTTMAN TRANSMISSION	145-147 S. COLLEGE ROAD	WILMINGTON	SPL
NONCD0001557	CP&L TRANSFORMER SITE	HWY 421 N., NEXT TO SUTTON PLA	WILMINGTON	Eval. Pending
NONCD0001564	CRIBBS HOBBY	6225 CAROLINA BEACH RD.	WILMINGTON	SPL
NONCD0001185	CSX-NUTT ST	515 NUTT ST	WILMINGTON	SPL
NCD981476708	CTI OF NC, INC	1002 S FRONT ST	WILMINGTON	SPL
NONCD0001579	CYPRESS GROVE SUBDIVISION	LEIUTENANT CONGLETON ROAD	WILMINGTON	Eval. Pending
NCD006991210	DEPOORTERE CORPORATION	240 CASTLE HAYNE RD	WILMINGTON	NFA
NONCD0001138	DEUTSCH RELAYS	2021 GARDNER DR	WILMINGTON	SPL
NCD042890525	DIAMOND SHAMROCK CORP/MARIETTA	SR 1002	CASTLE HAYNE	Eval. Pending
NCD057454670	DIAMOND SHAMROCK CORP/OCCIDENTAL	SR 1002	CASTLE HAYNE	Voluntary (AA)
NONCD0001628	DORTHY B. JOHNSON SCHOOL YARD	1100 MCRAY STREET	WILMINGTON	Eval. Pending
NCD980557821	DOW CHEMICAL PLANT CAPE FEAR	MOTSU BUFFER ZONE	CAPE FEAR	NFA
NONCD0003112	EW GODWIN PROPERTY	1233 CASTLE HAYNE RD	WILMINGTON	Eval. Pending
NONCD0001697	EXXON CORPORATION	3340 RIVER ROAD	WILMINGTON	SPL
NONCD0003064	EXXON WOOSTER ST FRMR	315 WOOSTER ST	WILMINGTON	Eval. Pending
NONCD0001723 NCD050409150	FLINT HILLS RESOURCES-CMT SITE GENERAL ELECTRIC CONVILMINGTON	3330 RIVER ROAD 3901 CASTLE HAYNE RD	WILMINGTON WILMINGTON	SPL SPL
NONCD0003127	HANOVER CENTER METALS	1301 INDEPENDENCE BLVD	WILMINGTON	Eval. Pending
NCD990734055	HERCOFINA/CAPE INDUSTRIES	4600 HWY 421 N	WILMINGTON	SPL
NONCD0001856	HILTON HOTEL	301 NORTH WATER STREET	WILMINGTON	Eval. Pending
NCD980557839	IDEAL BASIC INDS/PLANT MARL QUARRY	5635 HOLLY SHELTER ROAD	CASTLE HAYNE	NFA
NONCD0002962	JEFF FOUNTAIN TIRE SALES & SERVICE	4400 OLEANDER DR	WILMINGTON	Eval. Pending
NONCD0001490	KINDER MORGAN/CHEMSERV	2005 N 6TH STREET	WILMINGTON	SPL
NONCD0002884	KING'S SCOOTERS	501 N 3RD ST	WILMINGTON	Eval. Pending
NONCD0002797	KOCH NORTH PARAXYLENE	3225 RIVER RD	WILMINGTON	SPL
NONCD0003088	MARKET ST GROUNDWATER PCE CONTAMINAT	TON7984 MARKET ST	WILMINGTON	Eval. Pending
NONCD0002052	MCCARTHY COMPLAINT	1411 AIRLIE ROAD	WILMINGTON	NFA
NONCD0002074	MILLER & TALENT RADIATOR SERVICE	1815 CASTLE STREET	WILMINGTON	Eval. Pending
NCD000772046	MOBIL OIL CORP/KOCH REFINING	3334 RIVER RD	WILMINGTON	SPL
NONCD0002951	MUDDY WATERS PROPERTY	105 & 125 BATTLESHIP RD	WILMINGTON	Eval. Pending
NONCD0001875	NCDOT MAINTENANCE STATION (FRMR)	124 DIVISION DR	WILMINGTON	Eval. Pending
NONCD0002194 NONCD0003120	NCSPA BLDG C-1 NEUWIRTH MOTORS	2202 BURNETT BLVD 219 S COLLEGE RD	WILMINGTON WILMINGTON	Eval. Pending Eval. Pending
NCD981021157	NEW HANOVER COUNTY AIRPORT BURN	GARDNER DRIVE	WILMINGTON	NFA
NCD986186518	OLD ATC REFINERY	801 SURRY STREET	WILMINGTON	SPL
NONCD0002277	PAZIUK WAREHOUSE	710 SUNNYVALE DRIVE	WILMINGTON	SPL
NONCD0002280	PCS NITROGEN, FMRLY ARCADIAN	2830 HWY 421 NORTH	WILMINGTON	SPL
NONCD0002281	PEARSON PROPERTY-AST OVERFILL	2402 JEFFERSON STREET	WILMINGTON	Eval. Pending
NONCD0002322			SCOTTS HILL	Eval. Pending
NCD075562074	PORTERS NECK ROAD UNKNOWN SOURCE INCI			
210207220207	POTTER'S SEPTIC TANK SERVICE	MASONBORO LOOP RD	WILMINGTON	NFA
NONCD0002835				-
	POTTER'S SEPTIC TANK SERVICE	MASONBORO LOOP RD	WILMINGTON	NFA SPL

Eval. Pending — Evaluations Pending NFA — No Further Action

SPL — Sites Priority List NFA w/ Restr. — No Further Action with property-use restrictions

Voluntary (AA) — Voluntary Action Non-Haz Site — Non-hazardous substance site

NONCD0002426	ROYSTER TRANSPORT CO., INC.	206 SHIPYARD BLVD.	WILMINGTON	Eval. Pending
NC0000102228	SHACKLEFORD BANKS DRUMS		WILMINGTON	NFA
NCD980801484	SHEPARD CHEMICAL WORKS	320 EASTWOOD RD (HWY 74)	WILMINGTON	NFA
NONCD0002489	SOUTH ATLANTIC SERVICES, INC	3527 HWY 421 N	WILMINGTON	Eval. Pending
NONCD0002842	SOUTH COLLEGE RD PCP SPILL	145-147 S COLLEGE RD	WILMINGTON	Eval. Pending
NONCD0002498	SOUTHERN GRAPHICS SYSTEMS	2406 N. 23RD STREET	WILMINGTON	SPL
NCN000407584	SOUTHERN METALS RECYCLING, INC	13 WRIGHT ST	WILMINGTON	SPL
NCD058517467	SOUTHERN WOOD PIEDMONT COMPANY	GREENFIELD ST	WILMINGTON	Voluntary (AA)
NONCD0002544	STEVE BRAILSFORD COMPLAINT	216 PINE GROVE DRIVE	WILMINGTON	Eval. Pending
NONCD0002561	SUNOCO BULK TERMINAL	RIVER ROAD	WILMINGTON	SPL
NONCD0002575	TAKEDA - BASF	101 VITAMIN DRIVE	WILMINGTON	Voluntary (AA)
NONCD0001432	THE CAPE GOLF COURSE TOWN OF CAROLINA BEACH	535 THE CAPE BLVD	WILMINGTON CAROLINA BEACH	SPL
NONCD0002612	UNIFIRST	406 S. DOW ROAD		
NONCD0002645 NC0210021929	USA RESERVE XVIII AIRBORNE CORPS	1821 DAWSON STREET 2144 LAKESHORE DR	WILMINGTON WILMINGTON	Voluntary (AA) NFA
NONCD0001475	USCG LORAN STATION CAROLINA BEACH	9001 RIVER RD	WILMINGTON	NFA
NONCD0001473	WACCAMAW TRANSPORT (FORMER)	1106 S 2ND ST	WILMINGTON	SPL
NONCD0002838	WETSIG YACHTS	4022 MARKET STREET	WILMINGTON	SPL
NONCD0002789	WHITE RESIDENCE	406 LINDEN LANE	WILMINGTON	NFA
NCD986188910	WILMINGTON COAL GAS PLANT	CASTLE & SURRY STS	WILMINGTON	Voluntary (AA)
NONCD0002734	WILMINGTON FERTILIZER COMPANY	1702 NORTH 6TH STREET	WILMINGTON	SPL
NCN000407302	WILMINGTON GUN CLUB (FORMER)	MILITARY CUTOFF ROAD	WILMINGTON	NFA w/ Restr.
NONCD0001179	WILMINGTON IRON WORKS (FORMER)	S WATER, S FRONT, & ORANGE STS	WILMINGTON	NFA
NONCD0002908	WILMINGTON MATERIALS PLANT #1	3612 N 421 HWY	WILMINGTON	SPL
NONCD0002735	WILMINGTON RESOURCES	2200 US HWY 421 N	WILMINGTON	Eval. Pending
NONCD0002736	WILMINGTON SHIPYARD (FORMER)	1500 POINT HARBOR RD.	WILMINGTON	SPL
NONCD0001042	WILMINGTON SOUTH LINE & SERVICE YD	6854 CAROLINA BEACH ROAD	WILMINGTON	NFA
NONCD0002750	WK HOBBS BP SITE	2461 CAROLINA BEACH ROAD	WILMINGTON	Eval. Pending
NONCD0002799	WRIGHTSVILLE AVE	2501-2509 WRIGHTSVILLE AVE	WILMINGTON	Eval. Pending
NORTHAMPTON				-
NCD044388015	GA-PACIFIC CORP HDBD	AMPAC RD	CONWAY	Eval. Pending
NCD980559975	GA-PACIFIC CORP/RESIN DIV	AMPAC RD	CONWAY	NFA
NONCD0002333	PRODUCER SERVICE & SUPPLY	HWY 186	SEABOARD	Eval. Pending
NONCD0002977	RESINALL CORPORATION	302 WATER ST	SEVERN	SPL
NCD986227965	STOLLER CHEMICAL - SEVERN	HIGHWAY 35	SEVERN	NFA
ONSLOW				
NCN000410765	AOPC 10 CAMP LEJEUNE ALTERNATE OFF-BASE		JACKSONVILLE	Eval. Pending
NONCD0002420	APAC MAINTENANCE SHOP (FRMR)	240 CENTER ST	JACKSONVILLE	SPL
NONCD0001079	BELGRADE POND PESTICIDE DRUMS	OFF BELGRADE-SWANSBORO RD	MAYSVILLE	NFA
NCD982119554	BOSTIC DRUM	US HWY 17	HOLLY RIDGE	NFA
NONCD0002624 NONCD0001876	DODSON EXTERMINATORS/US CELLULAR HUBERT PARKER POND	2861 RICHLANDS HWY 145 HUMPHREY RD.	JACKSONVILLE JACKSONVILLE	Eval. Pending Eval. Pending
NONCD0001876	LENOIR AUTO PARTS	804 NEW BRIDGE ST.	JACKSONVILLE	Eval. Pending
NONCD0001393	NCDOT ASPHALT MATERIAL TEST LAB NO 52	6190 NEW BERN HWY	MAYSVILLE	SPL
NONCD0002150	NCDOT MARINE BLVD & US 17	MARINE BLVD & US 17	JACKSONVILLE	SPL
NONCD0002503	PADGETT PROPERTIES, LLC	2043 LEJEUNE BLVD	JACKSONVILLE	Eval. Pending
NCD980728687	RENROH	HIGHWAY 50 AND LLOYD ST	HOLLY RIDGE	NFA
NCD084167444	STANADYNE, INC/DIESEL SYSTEMS	405 WHITE ST	JACKSONVILLE	SPL
NONCD0002910	STANCIL PROPERTY	540 RICHLANDS HWY	JACKSONVILLE	Eval. Pending
NONCD0000004	STURGEON CITY SITE (NON-PRLF PORTION)	4 COURT STREET	JACKSONVILLE	SPL
NONCD0002608	TOMMY POLLARD PROPERTY, PARCEL 901	INTERSECTION OF HWY, 24 & 53	JACKSONVILLE	
ORANGE				
NONCD0002203	ALLEN LANE CONTAMINATED WELLS	3000 US 70 BYPASS	HILLSBOROUGH	Eval. Pending
NONCD0001356	BLUE CROSS BLUE SHIELD (DURHAM SERVICE	CHIGHWAY 15-501	CHAPEL HILL	NFA
NONCD0001186	CARR MILL MALL	200 N GREENSBORO ST	CARRBORO	Voluntary (AA)
NONCD0001486	CHAPEL HILL POLICE DEPT	828 MARTIN LUTHER KING JR BLVD	CHAPEL HILL	Eval. Pending
NONCD0001570	CROWN HONDA AND VOLVO	1730 NORTH FORDHAM BOULEVARD	CHAPEL HILL	NFA
NCN000410563	EUBANKS RD CONTAMINATED WELL	1621 EUBANKS RD	CHAPEL HILL	Eval. Pending
NONCD0003053	FLYNT FABRICS MILL	202 S NASH ST	HILLSBOROUGH	
NCD057037194	GENERAL ELECTRIC CO/MEBANE OPER	6801 INDUSTRIAL DR	MEBANE	NFA
NONCD0001961	KIRSCHNER, GEORGE PROPERTY	6806 MILLHOUSE ROAD	CHAPEL HILL	Eval. Pending
NONCD0003095	NC HWY 86 METALS CONTAMINATION	1908 TO 2032 NC HWY 86	HILLSBOROUGH	
NCD991277757	NC MEMORIAL HOSPITAL	MANNING DRIVE	CHAPEL HILL	NFA
NONCD0003091	NORTH MERRITT MILL RD PCE CONTAMINATIO			Eval. Pending
NONCD0002918	OAKWOOD ST EXT WELL CONTAMINATION	818 OAKWOOD STEXT	MEBANE	Eval. Pending
NCD986205839 NONCD0002247	ORANGE COUNTY SCHOOL BUS GARAGE OWASA - NELLO TEER QUARRY	231 HOLMAN DR HIGHWAY 54	HILLSBOROUGH CARBORRO	NFA
NONCESOUSE 1	OWASA-NEEDO TEERQUARRI	IIIGIIWAI A	CALBUILLO	MA

NONCD0002254	PAK-LITE	6508 EAST WASHINGTON ST.	MEBANE	Eval. Pending
NCD084172188	ROGERS-TRIEM INC/AMETEK INC LAMB	501 S GREENSBORO ST	CARRBORO	NFA
NONCD0002577	TALBERTS FOOD MART #3 (OLD)	RT 1	CHAPEL HILL	Eval. Pending
NONCD0002610	TOMMYS COLONIAL 66 (SEE COMMENTS)	137 NORTH CHURTON STREET	HILLSBOROUGH	Eval. Pending
NCR000010272	UNC-COGENERATION FACILITY	575 W CAMERON AVE	CHAPEL HILL	Voluntary (AA)
NONCD0002408	UNC-PHILLIPS HALL	120 E CAMERON AVE	CHAPEL HILL	Eval. Pending
NCD980557623	UNIVERSITY OF NC/ARPT WASTE DISP	AIRPORT RD	CHAPEL HILL	Voluntary (AA)
NCD003203213	UNIVERSITY OF NORTH CAROLINA	B-5 VENABLE HALL	CHAPEL HILL	NFA
NONCD0002552	USA DUTCH, INC.	3604 SOUTHERN DR	EFLAND	Eval. Pending
NONCD0002538	WEST HAMPTON SUBDIVISION LOT #9	205 WESTHAMPTON WAY	CHAPEL HILL	NFA
NCD003185816	WHITE FURNITURE CO.	HIGHWAY 70A EAST	HILLSBOROUGH	NFA
PAMLICO	WHITE FORNITORE CO.	HIGHWAI /VA EASI	nillsbokouGn	NFA
NONCD0001614	DIXIE CHEMICALS	13495 NC 55 HWY	ALLIANCE	Front Bonding
NONCD0001614 NONCD0002482				Eval. Pending
	PIRICZKY/PRICE SERVICE STATION	8287 HWY 306 S	ARAPAHOE	Eval. Pending
PASQUOTANK	CT. TT. 17 CT. 17 L. 17 CT. 17 C. 17 C. 17 CT. 17 C	1310 1110 111		
NONCD0001166	CENTRAL GRAIN-MORGANS CORNER	1312 HASSELL RD	ELIZABETH CITY	
NONCD0001493	CHESAPEAK WOOD PRODUCTS COMPANY	WOOD TREATING PLANT	ELIZABETH CITY	
NCD981929318	ELIZABETH CITY ABANDONED DRUMS	5 BRIDGES RD SR 1223	ELIZABETH CITY	
NCD986197267	ELIZABETH CITY COAL GAS	WARD AND FOURTH STREETS	ELIZABETH CITY	Voluntary (AA)
NONCD0002958	ELIZABETH CITY SHIPYARD	722 RIVERSIDE AVE	ELIZABETH CITY	
NCD982157067	FORTRESS WOOD PRODUCTS	889 FOREMAN BUNDY RD	ELIZABETH CITY	
NCD986166163	JENNINGS (DON) PROPERTY	215 SMALL DRIVE	ELIZABETH CITY	
NONCD0000047	MEADS AIRFIELD PESTICIDES	SR 1100	WEEKSVILLE	SPL
NONCD0002129	NCDOT - ATL 16-6	OFF NCSR 1387, NEAR ELIZ. CITY	ELIZABETH CITY	
NONCD0002155	NCDOT ASPHALT LAB SITE NO.71	NORTHSIDE ROAD(HWY-158)	ELIZABETH CITY	Eval. Pending
NCD986175610	POPLAR DRIVE DRUM DUMP	POPLAR DRIVE	ELIZABETH CITY	NFA
NONCD0002565	SWAIN PROPERTY	2733 PEARTREE ROAD	ELIZABETH CITY	Eval. Pending
NONCD0002745	WINSLOW MEMORIAL HOME	1700 WEST EHRINGHUAS STREET	ELIZABETH CITY	NFA
NONCD0002905	Y-9 DITCH ELIZABETH STREET	400 E ELIZABETH ST & 501 PEARL	ELIZABETH CITY	NFA
PENDER				
NONCD0001996	AMERICAN SKIN FOOD GROUP	140 INDUSTRIAL DR	BURGAW	NFA w/ Restr.
NCD062677273	CHEMICAL LEAMAN TANK LINES, INC.	120 COWPEN LANDING	NEAR WILMINGT	
NONCD0001775	DURWOOD GROCERY	23585 US HWY 421	WILLARD	Eval. Pending
NONCD0001058	ELECTRONICS COMPONENT CORPORATION	200 ELECTRONICS PARKWAY	BURGAW	SPL
NCD986195154	PENDER PLATING COMPANY	110 W HAYES ST.	BURGAW	SPL
NONCD0003077	PHOENIX 308 TRAVEL CENTER	13493 NC HWY 210	ROCKY POINT	Eval. Pending
NONCD0001143	PRESTIGE LABELS	151 INDUSTRIAL DR	BURGAW	SPL
	ROCKY POINT TRADING POST TCE DISCOV	8160 US HWY 117S, ROCKY POINT		SPL
NONCD0002413 NONCD0002451	SCHOONMAKERS-DECORATIVE TIN BUSIN.	725 CAMP KIRKWOOD RD	BURGAW WATHA	NFA
NONCD0002913	WALLACE AIRPORT	250 HENDERSON FIELD RD	WALLACE	Eval. Pending
NCN000407564	WATHA FIRING RANGE	3311 SHILOH RD	WATHA	SPL
NONCD0002681	WOOD TREATERS, INC	224 SAW DUST RD	ROCKY POINT	Eval. Pending
PERQUIMANS				
NONCD0001167	CENTRAL GRAIN-CHAPANOKE	647 CHAPANOKE RD	HERTFORD	Eval. Pending
NONCD0001173	LEBANON CHEMICAL	ALBERMARLE ST	HERTFORD	Voluntary (AA)
NONCD0002931	RIVER ROAD	RIVER RD	HERTFORD	NFA
NONCD0003043	SOUTHERN SCRAP DISPOSAL AREA	2835 HARVEY POINT RD	HERTFORD	NFA
NONCD0002893	TOWERS RD DISPOSAL AREA	2835 HARVEY POINT RD	HERTFORD	NFA
PERSON				
NCD003194271	ALUMARK CORP/HUNTER DOUGLAS, INC	HWY 501 S	ROXBORO	NFA
NCD033978396	ATEC INDUSTRIES	PERKINS DRIVE	ROXBORO	SPL
NONCD0003054	BROMMA INC	2285 DURHAM RD	ROXBORO	Eval. Pending
NCN000410375	COUNTRY CLUB LANE CONTAMINATION	192 COUNTRY CLUB LANE	ROXBORO	Eval. Pending
NCD004520136	EATON CORPORATION	ROUTE 501 SOUTH	ROXBORO	Voluntary (AA)
NONCD0002848	LOXCREEN	RT 501 S	ROXBORO	NFA
NONCD0002848 NONCD0001116		RT 501 S 312 JACK SHERMAN RD	ROXBORO ROUGEMONT	NFA SPL
	LOXCREEN			
NONCD0001116	LOXCREEN			
NONCD0001116	LOXCREEN REPUBLIC SERVICES OF NC	312 JACK SHERMAN RD	ROUGEMONT	SPL SPL
NONCD0001116 PITT NCSFN0407143	LOXCREEN REPUBLIC SERVICES OF NC AMERICAN ELEMENTS	312 JACK SHERMAN RD 500 WALLACE ST	ROUGEMONT FARMVILLE	SPL
NONCD0001116 PITT NCSFN0407143 NONCD0003021 NCD003186178	LOXCREEN REPUBLIC SERVICES OF NC AMERICAN ELEMENTS AYDEN DIESEL COASTAL CHEMICAL CORP.	312 JACK SHERMAN RD 500 WALLACE ST 3890 JOLLY RD	ROUGEMONT FARMVILLE AYDEN GREENVILLE	SPL SPL Eval. Pending SPL
NONCD0001116 PITT NCSFN0407143 NONCD0003021 NCD003186178 NCD980600951	LOXCREEN REPUBLIC SERVICES OF NC AMERICAN ELEMENTS AYDEN DIESEL COASTAL CHEMICAL CORP. EAST CAROLINA MEDICAL SCHOOL	312 JACK SHERMAN RD 500 WALLACE ST 3890 JOLLY RD EVANS ST EXT	ROUGEMONT FARMVILLE AYDEN GREENVILLE GREENVILLE	SPL SPL Eval. Pending SPL NFA
NONCD0001116 PITT NCSFN0407143 NONCD0003021 NCD003186178 NCD980600951 NCD000827832	LOXCREEN REPUBLIC SERVICES OF NC AMERICAN ELEMENTS AYDEN DIESEL COASTAL CHEMICAL CORP. EAST CAROLINA MEDICAL SCHOOL ELECTRICAL UTILITIES/CO BB&T	312 JACK SHERMAN RD 500 WALLACE ST 3890 JOLLY RD EVANS ST EXT 309 ANDERSON AVE	ROUGEMONT FARMVILLE AYDEN GREENVILLE GREENVILLE FARMVILLE	SPL SPL Eval Pending SPL NFA SPL
NONCD0001116 PITT NCSFN0407143 NONCD0003021 NCD003186178 NCD980600951 NCD000827832 NONCD0001681	LOXCREEN REPUBLIC SERVICES OF NC AMERICAN ELEMENTS AYDEN DIESEL COASTAL CHEMICAL CORP. EAST CAROLINA MEDICAL SCHOOL ELECTRICAL UTILITIES/CO BB&T EMPIRE BRUSH FACILITY	312 JACK SHERMAN RD 500 WALLACE ST 3890 JOLLY RD EVANS ST EXT 309 ANDERSON AVE 105 STATON ROAD	ROUGEMONT FARMVILLE AYDEN GREENVILLE GREENVILLE FARMVILLE GREENVILLE	SPL SPL Eval. Pending SPL NFA SPL Voluntary (AA)
NONCD0001116 PITT NCSFN0407143 NONCD0003021 NCD0003186178 NCD980600951 NCD000827832 NONCD0001681 NCD980557854	LOXCREEN REPUBLIC SERVICES OF NC AMERICAN ELEMENTS AYDEN DIESEL COASTAL CHEMICAL CORP. EAST CAROLINA MEDICAL SCHOOL ELECTRICAL UTILITIES/CO BB&T EMPIRE BRUSH FACILITY FMC/NIAGARA PESTICIDES	312 JACK SHERMAN RD 500 WALLACE ST 3890 JOLLY RD EVANS ST EXT 309 ANDERSON AVE 105 STATON ROAD 3595 OLD NC 11	ROUGEMONT FARMVILLE AYDEN GREENVILLE GREENVILLE FARMVILLE GREENVILLE AYDEN	SPL SPL Eval Pending SPL NFA SPL Voluntary (AA) SPL
NONCD0001116 PITT NCSFN0407143 NONCD0003021 NCD003186178 NCD980600951 NCD000827832 NONCD0001681 NCD980557854 NCD981468622	LOXCREEN REPUBLIC SERVICES OF NC AMERICAN ELEMENTS AYDEN DIESEL COASTAL CHEMICAL CORP. EAST CAROLINA MEDICAL SCHOOL ELECTRICAL UTILITIES/CO BB&T EMPIRE BRUSH FACILITY FMC/NIAGARA PESTICIDES FORK SWAMP/GRADY WHITE BOAT	312 JACK SHERMAN RD 500 WALLACE ST 3890 JOLLY RD EVANS ST EXT 309 ANDERSON AVE 105 STATON ROAD 3595 OLD NC 11 SR 1725	ROUGEMONT FARMVILLE AYDEN GREENVILLE GREENVILLE FARMVILLE GREENVILLE AYDEN AYDEN	SPL SPL Eval. Pending SPL NFA SPL Voluntary (AA) SPL NFA
NONCD0001116 PITT NCSFN0407143 NONCD0003021 NCD003186178 NCD980600951 NCD000827832 NONCD0001681 NCD980557854 NCD981468622 NONCD000055	LOXCREEN REPUBLIC SERVICES OF NC AMERICAN ELEMENTS AYDEN DIESEL COASTAL CHEMICAL CORP. EAST CAROLINA MEDICAL SCHOOL ELECTRICAL UTILITIES/CO BB&T EMPIRE BRUSH FACILITY FMC/NIAGARA PESTICIDES FORK SWAMP/GRADY WHITE BOAT GLISSON ENTERPRISES	312 JACK SHERMAN RD 500 WALLACE ST 3890 JOLLY RD EVANS ST EXT 309 ANDERSON AVE 105 STATON ROAD 3595 OLD NC 11 SR 1725 HWY 903	ROUGEMONT FARMVILLE AYDEN GREENVILLE GREENVILLE FARMVILLE GREENVILLE AYDEN AYDEN GREENVILLE	SPL SPL Eval. Pending SPL NFA SPL Voluntary (AA) SPL NFA SPL NFA SPL
NONCD0001116 PITT NCSFN0407143 NONCD0003021 NCD003186178 NCD980600951 NCD000827832 NONCD0001681 NCD980557854 NCD981468622	LOXCREEN REPUBLIC SERVICES OF NC AMERICAN ELEMENTS AYDEN DIESEL COASTAL CHEMICAL CORP. EAST CAROLINA MEDICAL SCHOOL ELECTRICAL UTILITIES/CO BB&T EMPIRE BRUSH FACILITY FMC/NIAGARA PESTICIDES FORK SWAMP/GRADY WHITE BOAT	312 JACK SHERMAN RD 500 WALLACE ST 3890 JOLLY RD EVANS ST EXT 309 ANDERSON AVE 105 STATON ROAD 3595 OLD NC 11 SR 1725	ROUGEMONT FARMVILLE AYDEN GREENVILLE GREENVILLE FARMVILLE GREENVILLE AYDEN AYDEN	SPL SPL Eval. Pending SPL NFA SPL Voluntary (AA) SPL NFA

NCD986171296	GRAY FARM SITE	SR 1545	STOKES	NFA
NCD986188886	GREENVILLE COAL GAS PLANT	PLANT STREET	GREENVILLE	Voluntary (AA)
NONCD0003026	HARRIS & ROGERS TOBACCO SALES	PITT ST	GREENVILLE	Eval. Pending
NCD095119210	MCGRAW EDISON COMPANY	251 INDUSTRIAL BLVD	GREENVILLE	NFA
NONCD0002874	MOHAWK-KARASTAN	2007 DICKINSON AVE	GREENVILLE	SPL
NONCD0002896	NC DOT BRIDGE #80	BLACK CRK & STATONSBURG RD BR		Eval. Pending
NONCD0002901	PITT COUNTY SCHOOL BUS GARAGE	901 MALL DRIVE	GREENVILLE	NFA
NCD980557672	PITT COUNTY UTILITY LANDFILL	PORT TERMINAL RD	GREENVILLE	SPL
NCD072020399	PROCTER & GAMBLE PAPER PRODS CO.	1029 OLD CREEK ROAD	GREENVILLE	NFA
NONCD0002836	RABO CLEANERS	701 HOOKER RD	GREENVILLE	SPL
NCD075575191	REED NATIONAL CORPORATION	S FIELDS ST	FARMVILLE	NFA
NONCD0001157	ROBERT BOSCH TOOL CORP	310 STATON RD	GREENVILLE	Voluntary (AA)
NONCD0001113	SOUTHERN STATES (FORMER)	125 LINE AVE	GREENVILLE	SPL
NONCD0001785	SOUTHERN STATES COOP	3648 SOUTH FIELDS ST	FARMVILLE	Eval. Pending
NONCD0000042	SOUTHMET, INC.	NORTH GREENE STREET	GREENVILLE	NFA
NCD003185311	STARLING DAVID PROPERTY	HWY 258 N	FARMVILLE	NFA
NONCD0002455	STATON ROAD SOLVENT CONTAMINATION	STATON RD	GREENVILLE	Eval. Pending
NONCD0000008	UNION CARBIDE (FORMER)	14TH AND COTANCHE STREETS	GREENVILLE	NFA
NCD003184249	UNION CARBIDE CORP/EVEREADY BATTERY	264 BYPASS-EVANS ST EXTN	GREENVILLE	SPL
NONCD0003055	UNX PROPERTY	200 W 9TH ST	GREENVILLE	Eval. Pending
NC8210022044	USA RESERVE XVIII AIRBORNE CORPS	1391 N MEM DR	GREENVILLE	NFA
NCD093132207	VOICE OF AMERICA RELAY STATION	COUNTY ROAD 1212	GREENVILLE	SPL
NONCD0003017	WINNER CHEVROLET	6246 NC 11 SOUTH	AYDEN	Eval. Pending
NCD003183571	WINTERVILLE MACHINE WORKS, INC.	2672 MILL ST	WINTERVILLE	SPL
POLK				
NCD991278045	RECON DRUM COMPANY	ROUTE 1	COLUMBUS	NFA
NONCD0001212	WOODLAND MILLS CORP	4021 HWY 108 E	MILL SPRING	Eval. Pending
RANDOLPH				
NONCD0003042	BALFOUR BP	1553 N FAYETTEVILLE ST	ASHEBORO	Eval. Pending
NONCD0002529	BASSETT FURNITURE-WEIMAN PLANT	1603 LEONARD ST	RAMSEUR	SPL
NCD982108433	BEAMAN CORP.	6306 N.OLD HWY 421	LIBERTY	Eval. Pending
NCD000822064	BURLINGTON INDUSTRIES, INC.	229 W. CENTRAL AVENUE	ASHEBORO	NFA
NONCD0002065	CARBON BLACK HOUSE	1900 S FAYETTEVILLE ST	ASHEBORO	NFA
NCN000040532	CARL DRIVE TIRE FIRE	2242 CARL DRIVE	ASHEBORO	Eval. Pending
NONCD0001470	CENTRAL TRANSPORT - SOLVENTS	2829 UWHARRIE ROAD	ARCHDALE	Eval. Pending
NONCD0001541	CONITRON	WINOLA RD.	TRINITY	Eval. Pending
NONCD0001555	COX MOBILE HOME PARK	ROCKY KNOLL RD.	ASHEBORO	NFA
NONCD0001136	EASTSIDE GROCERY	1339 E SALISBURY ST	ASHEBORO	NFA
NC0001351212	GRAVE'S PROPERTY	FORT CREEK MILL ROAD	SEAGROVE	NFA
NCD982124646	GREGSON FUNITURE INDUSTRIES	206 E FRAIZER AVENUE	LIBERTY	NFA
NONCD0002814	HANCOCK COUNTRY HAMS	3484 NC HWY 22 N	FRANKLINVILLE	
NCD000822130	HARRELSON RUBBER COMPANY	HWY 220 SOUTH	ASHEBORO	SPL
NCD051739209	HARRELSON RUBBER COMPANY	408 TELEPHONE AVE	ASHEBORO	Voluntary (AA)
NCD003225620	HIGH POINT FURNITURE INDUSTRIES	1121 CORPORATION DRIVE	ARCHDALE	NFA
NONCD0001011	JUNG CORPORATION	718-720 INDUSTRIAL PARK AVE	ASHEBORO	SPL
NONCD0001948	KAYSER-ROTH - ASHEBORO	515 W. BALFOUR AVE.	ASHEBORO	Voluntary (AA)
NCD003213568	LIBERTY FURNITURE CORP/CHROMCRAFT	330 N GREENSBORO ST	LIBERTY	SPL
NCN000410733	LIBERTY, TOWN OF - PUBLIC WELL	BUTLER AVE.	LIBERTY	Eval. Pending
NCN000407301	LOFLIN GOLD MINE	LOFLIN HILL RD	TRINITY	NFA
NONCD0002142	NCDOT - SITE #42 APAC ASPHALT PLANT	PINE VIEW ROAD	ASHEBORO	Eval. Pending
NONCD0002143	NCDOT - SITE #43 RILEY PAVING ASPHALT	HWY 421	LIBERTY	Eval. Pending
NONCD0002292	PERDUE FARMS - LIBERTY - SOLVENTS	2607 OLD HIGHWAY 421	STALEY	Eval. Pending
NONCD0003150	POWERSECURE MANUFACTURING INC	1410 COLTRANE MILL RD	RANDELMAN	Voluntary (AA)
	RANDOLPH ELECTRIC	HWY 42 @ PATTON STREET	ASHEBORO	NFA
NONCD0002372	RANDOLPH SCH. – BUS GARAGE-B	2234-AENTERPRISE ST.	ASHEBORO	Eval. Pending
NCN000410534	STALEY PCE/BROWN'S GROCERY	6488 WHITES CHAPEL RD	STALEY	Eval. Pending
NCD003226560	STEVENS JP AND COMPANY, INC.	NAOMI STREET	RANDELMAN	NFA
	STOUT CHAIR FACILITY	204 EAST KIME AVE	LIBERTY	Eval. Pending
NONCD0003051	SWAIM METALS	414 BERKLEY ST	HIGH POINT	Eval. Pending
NONCD0002633	TRINITY AMERICAN CORP.	5275 GLENOLA IND. DR	GLENOLA	Voluntary (AA)
NCD981864614	ULAH BATTERY/BATTERY PILES	SR 1219/DINAH RD	ASHEBORO	NFA w/ Restr.
NCD000822957	UNION CARBIDE CORP/EVEREADY BATTERY	ART BRYAN DR	ASHEBORO	Voluntary (AA)
NCD003216462	UNION CARBIDE CORP/EVEREADY BATTERY	800 ALBEMARLE RD	ASHEBORO	SPL
NONCD0002676	VITAFOAM, INC.	2222 SURRETT DRIVE	HIGH POINT	Voluntary (AA)
NONCD0002766	WRIGHT OF THOMASVILLE - NONUST	SR 1619	THOMASVILLE	Eval. Pending
RICHMOND	A TEMPERONI OF CONTRACTOR	100 4 TUDISON OT	WANTET	F1 P2
NONCD0002867	ATKINSON ST CONTAMINATION	109 ATKINSON ST	HAMLET	Eval. Pending

NCD071061147	CLARK EQUIPMENT COMPANY	HIGHWAY 74 WEST	ROCKINGHAM	NFA
NONCD0001420	CSX HAMLET DIESEL SHOP	NC 177	HAMLET	Voluntary (AA)
NCD000616219	GA-PACIFIC CORP	HWY 177 S	HAMLET	SPL
NONCD0002832	HWY 177 TCE	1061 HWY 177	HAMLET	Eval. Pending
NONCD0002164	NCDOT ASPHALT SITE #3/BROWN PAVING	INTERSECTION OF SR 1305 AND HW		Eval. Pending
NONCD0002104	RICHMOND APPAREL/FRUIT OF THE LOOM	HWY 74 WEST	ROCKINGHAM	Eval. Pending
NCD980602791	SALVAGE OIL OF AMERICA	1227 MCLEOD STREET	ROCKINGHAN	SPL
NONCD0001712	SOLENE INDUSTRIAL LUBRICANTS	709 AIRPORT RD	ROCKINGHAM HAMLET	NFA SPL
NCD000828566	TARTAN MARINE PROPERTY	NC HIGHWAY 77 & SR 2032	DAMLET	SPL
ROBESON				
NCD982078271	BARNES PROPERTY	ROUTE 2	FAIRMONT	NFA
NCD097728000	CAMPBELL SOUP	HIGHWAY 71 NORTH	MAXTON	NFA
NCD986209575	CARDINAL CHEMICAL WAREHOUSE FIRE	NC 211 & NC 72	LUMBERTON	SPL
NONCD0001540	CONGENTRIX-LUMBERTON	HESTERTOWN ROAD (SR 2202)	LUMBERTON	Eval. Pending
NCD061099248	CONVERSE CHUCK TAYLOR SITE	4019 NC 72 WEST	LUMBERTON	Eval. Pending
NCD067200949	CROFT METALS	HWY 71 S	LUMBER BRIDGE	
NONCD0001232	INDUSTRIAL & AGRICULTURAL CHEMICALS	2042 BUIE-PHILADELPUS RD	RED SPRINGS	Eval. Pending
NONCD0001947	KAYSER-ROTH	3707 W. 5 TH ST	LUMBERTON	Eval. Pending
NONCD0001862	LUMBERTON DYE CO	FIRST AND TOWN COMMON STS	LUMBERTON	Eval. Pending
NONCD0001135	LUMBERTON MUNICIPAL AIRPORT	163 AIRPORT BLVD	LUMBERTON	Eval. Pending
NONCD0002049	MAXTON OIL & FERT. CO PLANT	207 N MCNAIR ST	MAXTON	Eval. Pending
NONCD0002869	NCDOT ASPHALT TESTING SITE #70	HWY 74	LUMBERTON	Eval. Pending
NONCD0002988	PEMBROKE FARM HOME & GARDEN	302 W 3RD ST	PEMBROKE	SPL
NCD057454571	ROYAL DEVELOPMENT CO., INC.	HWY 71 W	RED SPRINGS	NFA
NONCD0002444	SANFATEX	HIGHWAY 211	RED SPRINGS	Eval. Pending
NONCD0001014	SOUTHERN STATES-LUMBERTON FERTILIZER	875 OLD WHITEVILLE RD	LUMBERTON	Eval. Pending
NONCD0002542	STEVENS CLEANERS	IONA AND MAIN STREET	FAIRMONT	SPL
NC9210022043	USA RESERVE XVIII AIRBORNE CORPS	1400 CARTHAGE RD	LUMBERTON	NFA
NCD045924032	WEST POINT PEPPERELL ALAMAC	1885 ALAMAC RD	LUMBERTON	SPL
ROCKINGHAM	WEST TO STATE STAT	10071212121012		
NONCD0001256	AMERICAN TOBACCO CO NONUST	301 N.SCALES STREET	REIDSVILLE	Eval. Pending
NCD061786000	BETA FUELING SYSTEMS	1209 FREEWAY DR	REIDSVILLE	Eval. Pending
NONCD0001348	BIG APPLE FARM SUPPLY - SOLVENTS	407 SW MARKET STREET	REIDSVILLE	Eval. Pending
NONCD0001390	BROWN, FRANCES AND LARRY SOMERS WELLS		REIDSVILLE	Eval. Pending
NONCD0001390	BURLINGTON HOUSE REIDSVILLE PLANT	2362 HOLIDAY LOOP ROAD	REIDSVILLE	Voluntary (AA)
NCD024762668	BUSH BROTHERS PLATING INC/GREER	107 NE MARKET ST	REIDSVILLE	SPL
NONCD0002850	BUSICK ROAD TCE	BUSICK RD	REIDSVILLE	
NONCD0003123	EAST MEADOW ROAD PCP	863 EAST MEADOW RD	EDEN	Eval. Pending
NONCD0003123	FIELDCREST BLANKET MILL	WAREHOUSE STREET	EDEN	Eval. Pending
	FIELDCREST MILLS INC.		EDEN	Eval. Pending
NCD003218203		326 STADIUM DRIVE		NFA
NCD003530078	GTE PRODUCTS CORPORATION MILLER BREWING CO/CONT DIV	1704 BARNES STREET 1900 BARNES ST	REIDSVILLE REIDSVILLE	NFA SPL
NCD089914311	MILLER BREWING CO/CONT DIV			NFA
NCD085438810		863 E MEADOW RD	EDEN	
NONCD0002147	NCDOT - SITE #59 WENTWORTH ASPHALT	HWY 65/87	WENTWORTH	Eval. Pending
NONCD0001087	REIDSVILLE COAL GAS PLANT	825 WAY STREET	REIDSVILLE	Voluntary (AA)
NONCD0002385	REIDSVILLE INDUSTRIAL PARK	US HIGHWAY 29 BYPASS & REIDSVI		Eval. Pending
NONCD0003000	REIDSVILLE MCDONALD'S	665 S SCALES ST	REIDSVILLE	Eval. Pending
NONCD0002388	RENTZ OIL COKENAN TRANSPORT	2502 RICHARDSON DR.	REIDSVILLE	Eval. Pending
NONCD0002553	STONEVILLE FURNITURE COMPANY	525 SOUTH HENRY STREET	STONEVILLE	SPL
NONCD0002879	TAYLOR ROAD WELLS	801 TAYLOR RD	STONEVILLE	Eval. Pending
NONCD0002346	-	2920 VANCE ST	REIDSVILLE	Eval. Pending
NCD093783876	VANIER GRAPHICS CORPORATION	655 MEADOW RD	EDEN	SPL
	VFW ROAD CONTAMINATION	VFW ROAD	REIDSVILLE	Eval. Pending
ROWAN				
NONCD0000058	ABEX CORP.	US 29 SOUTH	SALISBURY	NFA
NONCD0000036	BALFOUR ROAD BATTERY	BALFOUR ROAD	GRANITE QUARRY	/NFA
NCD003213881	BENDIX CORPORATION	I-85 INNES ST EXIT	SALISBURY	SPL
NONCD0001427	CANNON BLVD SOLVENT SITE	2800 BLOCK CANNON BLVD	KANNAPOLIS	Eval. Pending
NCD003218492	CAROLINA RUBBER HOSE COMPANY	1801 SOUTH RAILROAD	SALISBURY	SPL
NCN000410518	CHAPEL STREET BATTERY DUMP	CHAPEL STREET	KANNAPOLIS	NFA
NONCD0001494	CHEVRON	1825 JAKE ALEXANDER BLVD WEST	SALISBURY	NFA
NONCD0003192	CHINA GROVE INDUSTRIAL COMPLEX	308 E THOM ST	CHINA GROVE	Eval. Pending
NONCD0002921	CHINA GROVE TOWN MAINTENANCE AREA	618 SALISBURY ST	CHINA GROVE	Eval. Pending
	CRESS PROPERTY/BOSTIAN HEIGHTS SOLVENT	S8207 OLD CONCORD ROAD	SALISBURY	Eval. Pending
NONCD0001588	DAUGHERTY ROAD	DAUGHERTY ROAD	LANDIS	Eval. Pending
NONCD0001601	DERRICK TRUCK STOP #2	PEELER ROAD AND I-85	SALISBURY	Eval. Pending
NONCD0001626	DOMINION YARN - CORLIN PLANT	414 NORTH MARIAH STREET	LANDIS	Eval. Pending

NONCD0001658	EAST RIDGE ROAD EBENEZER LUTHERAN CHURCH	155 EAST RIDGE ROAD JCT OF OLD BEATTY FORD RD AND	SALISBURY ROCKWELL	Eval. Pending
NONCD0001664 NONCD0002920	FCX CHEMICALS (FRMR)	KLUMAC RD	SALISBURY	Eval. Pending Eval. Pending
NCD041414780	FIELDCREST MILLS INC./NC FINISHING	US 29/70 N	SPENCER	SPL
NCD066327313	FINETEX. INC.	500 HINKLE LANE	SALISBURY	NFA
NCD081322117	GENERAL ELECTRIC CO/SALISBURY	1114 OLD CONCORD RD	SALISBURY	NFA
NCD980843460	GRANT CREEK WWTP	CRUSE ROAD	SALISBURY	SPL
NCD021388939	HARRIS BATTERY AND METAL CO.	300 W CEMETARY ST	SALISBURY	NFA
NCD108702606	HARTSOE BATTERY	2513 LINA AVE	KANNAPOLIS	SPL
NONCD0001872	HOT SPOT SOLVENTS	MIDWAY DRIVE AND SOUTH MAIN S	TSALISBURY	Eval. Pending
NCD981471873	HWY 801 BARBER	SR 1958 (100 FT. S OF SR1	BARBER	NFA
NONCD0001027	JAKE ALEXANDER BLVD SITE	1709 JAKE ALEXANDER BLVD S	SALISBURY	Eval. Pending
NCD982095093	JAYS CLEANERS	1803 N MAIN ST	KANNAPOLIS	SPL
NONCD0001936	JOHNSON WELL	135 DILLON STREET	CHINA GROVE	Eval. Pending
NCD986228054	KANNAPOLIS PCE SPILL	ENOCHVILLE ROAD	KANNAPOLIS	SPL
NONCD0001951	KERN POLYMERIC	465 AIRPORT ROAD	SALISBURY	Voluntary (AA)
NCD000653576	KERN RUBBER CO. URETHANE PLANT	1415 JAKE ALEXANDER RD S	SALISBURY	Voluntary (AA)
NONCD0003155	KESLER MILL	423 N. MARTIN LUTHER KING JR A	SALISBURY	Eval. Pending
NONCD0002073	MILFORD HILLS PCE SITE	SPRING AND COLONIAL DRIVES	SALISBURY	Eval. Pending
NONCD0002095	MOORES RENTAL #2	625 NORTH MAIN STREET	SALISBURY	Eval. Pending
NONCD0002110	MYERS BROTHERS GIN SOLVENTS	3165 WOODLEAF ROAD	SALISBURY ROCKWELL	Eval. Pending
NONCD0002166	NCDOT ASPHALT SITE #35 OAK HAVEN MHP	500 INDUSTRIAL AVE		Eval. Pending NFA
NCN000410468 NCD980557755	OMENS ILL/SALISBURY BOX PLT	775 AIRPORT RD OLD US 29 NORTH	SALISBURY SPENCER	NFA NFA
NCD980503080	PAUL LOVE'S PIT	OLD 03 29 NORTH	SPENCER.	NFA
NONCD0002616	PEACH ORCHARD LANE	PEACH ORCHARD LN & HARDER ST		Eval. Pending
NCD048469993	PROCTOR CHEMICAL CO INC/NATIONAL STA	237 LUMBER STREET	SALISBURY	Eval. Pending
NONCD0002410	ROCKWELL WELL 003	HWY 52	ROCKWELL	Eval. Pending
NONCD0002424	ROWLAND WELL	1703 DANIEL STREET	KANNAPOLIS	Eval. Pending
NONCD0001145	SALISBURY ASPHALT PLANT/SITE #45	JAKE ALEXANDER BLVD	SALISBURY	Eval. Pending
NCD986197283	SALISBURY COAL GAS PLANT #1	324 EAST LIBERTY STREET	SALISBURY	Voluntary (AA)
NONCD0002868	STATESVILLE BLVD CONTAMINATION	2620 STATESVILLE BLVD	SALISBURY	Eval. Pending
NONCD0002562	SUNSHINE MFG - PCE	HIGHWAY 52 SOUTH	ROCKWELL	Eval. Pending
NCD980843528	TOWN CREEK REGIONAL WWTP	HEILIGTOWN ROAD	SALISBURY	SPL
NCD079054979	UNITED HOUSE OF PRAYER DRUM SITE	501 OLD CONCORD ROAD	SALISBURY	NFA
NC5210022047	USA RESERVE XVIII AIRBORNE CORPS	1825 WOODLEAF RD	SALISBURY	NFA
NONCD0000048	WALKER DRUM DISPOSAL	WYATTS CHURCH GROVE ROAD	GOLD HILL	NFA
NONCD0002898	WOODLEAF & RIDGE PCE	3150 WOODLEAF RD	SALISBURY	Eval. Pending
NONCD0002754	WOODLEAF ROAD SOLVENT SITE	2021 WOODLEAF ROAD	SALISBURY	Eval. Pending
RUTHERFORD				
NONCD0002597	BURLINGTON INDUSTRIES	1181 OLD CAROLEEN RD	FOREST CITY	Eval. Pending
NCD986166411	CAMPBELL PROPERTY DRUM CHERRY MT STREET DRUM	STATE ROAD 1181 602 CHERRY MOUNTAIN	RUTHERFORDTON FOREST CITY	SPL
NCD981473150 NONCD0001107	CONE MILLS - FLORENCE PLANT	FLORENCE & DEPOT RDS	FOREST CITY	SPL
NONCD0001107 NONCD0001562	CRELLIN CORP.	PINE ST.	ALEXANDER MILI	
NCD003162971	ELMORE, CORP THE	204 OAK STREET	SPINDALE	NFA
NCD981003957	HENSON LANDFILL	US HIGHWAY 221 SOUTH	FOREST CITY	NFA w/ Restr.
NONCD0002237	OMC FACILITY (FORMER)	160 EXECUTIVE DRIVE	RUTHERFORDTON	
NCD066307851	POLYSAR INC RESINS DIV	688 VANCE ST	FOREST CITY	NFA
NCD083673616	REEVES BROTHERS	RAILROAD AVE	RUTHERFORDTON	
NONCD0002551	STONECUTTER MILLS CORPORATION	300 DALLAS STREET	SPINDALE	Eval. Pending
NONCD0002603	TIMKEN US CORP.	1510 HIGHWAY 221 SOUTH	RUTHERFORDTON	Eval. Pending
NONCD0002954	WATTS INDUSTRIES	100 WATTS RD	SPINDALE	Eval. Pending
NONCD0000060	WATTS REGULATOR-GENERAL AIDES SITE	WITHROW ROAD	FOREST CITY	SPL
SAMPSON				
NONCD0001851		510 COMMERCE ST	CLINTON	Eval. Pending
	CORNER COTTON GIN	151 MINGO CHURCH RD	MINGO	SPL
	HAMILTON BEACH-PROCTOR SILEX	100-A FONTANA STREET	CLINTON	Eval. Pending
	INTERPANE GLASS COMPANY	520 EAST RAILROAD STREET	CLINTON	Eval. Pending
	RENTAL UNIFORM SERVICES	117 W ELIZABETH STREET	CLINTON	Voluntary (AA)
NCD981929797	SAMPSON COUNTY TRASH DUMPSTER	NEAR SPIVEY'S CORNER	DUNN	NFA
	SOUTHERN STATES COOP SPILL VANN CROSSROADS	SR 1130 LUNDY RD ROANOKE AND CHURCH ROADS	CLINTON	Non-Haz NFA Eval. Pending
NCD000613364	WEST POINT PEPPERELL CLINTON	HWY 421	CLINTON	NFA
NCD000013304	WEST FORM I PEPPEREEL CENTON	11W 1 721	CLINION	MA
SCOTLAND				
NONCD0000040	ABBOTT LABORATORIES	HWYS 401 AND 15-501	LAURINBURG	Voluntary (AA)
				74-7

	LELICER COLC BURNERS COLUMNS	CT. 177 D. 17 1704		
NCD082358854	ARMSTRONG RUBBER COMPANY	STATE ROAD 1304	LAUREL HILL	NFA
NONCD0001574	CSX-GIBSON TRAIN DERAILMENT	HIGHWAY 79	GIBSON	NFA
NONCD0001661	EATON CORPORATION	HWY 401 BYPASS NORTH	LAURINBURG	Voluntary (AA)
NCD982119620	GIBSON MIDNIGHT DUMPING SITE	OFF HIGHWAY 391	GIBSON	NFA
NCD082363102	HELENA CHEMICAL COMPANY	17321 HARRY MALLOY RD	LAURINBURG	SPL
NONCD0000056	JAMES LANDFILL	HWY 74 & SR 1369	LAURINBURG	NFA w/ Restr.
NONCD0002995	JOHNS MANVILLE LDFL	SKYWAY CHURCH RD	MAXTON	SPL
NONCD0002050	MAXTON OIL & FERT. CO SHAW FARM	SR 1424	WAGRAM	Eval. Pending
NCD986172500	MCLEAN BROTHERS FARM	SR 1415	WAGRAM	SPL
NCD982080152	PEE DEE TIMBER CO	230 W BIZZELL ST	LAURINBURG	SPL
NONCD0002308	PILKINGTON-LIBBY OWEN FORD	US HIGHWAY 74 EAST	LAURINBURG	Eval. Pending
NCD000605022	PLANT MANAGERS PROPERTY	SR 1614	LAURINBURG	NFA
NONCD0002748	RAIL ROAD FRICTION PRODUCTS	13601 AIRPORT RD	MAXTON	Eval. Pending
NONCD0002418	ROGOSIN CONVERTERS (KORDSA USA)	10461 OLD WIRE ROAD	LAUREL HILL	Eval. Pending
NONCD0002949	SCOTLAND COUNTY PRISON (FRMR)	22600 WAGRAM RD	WAGRAM	Eval. Pending
NCD037160439	TOASTMASTER, INCORPORATED	17160 PLANT RD	LAURINBURG	SPL
NONCD0002833	UMICORE CSM NA	17180 AIRPORT RD	MAXTON	Voluntary (AA)
NONCD0001153	UNITED AGRI PRODUCTS DISTRIBUTION	17221 OLD MAXTON RD	LAURINBURG	Eval. Pending
NONCD0002685	WAGRAM INTENTIONAL DUMP	OFF 401	WAGRAM	Eval. Pending
NONCD0002711	WESTPOINT STEVENS	AIRPORT ROAD	WAGRAM	SPL
STANLY				
NONCD0001238	ALBEMARLE CITY HALL EXPANSION	144 NORTH SECOND STREET	ALBEMARLE	Eval. Pending
NONCD0001177	ALCOA-PINE RD RAVINE DISPOSAL	PINE RD		SPL
NONCD0001177	ALLISON MANUFACTURING CO	930 OLD CHARLOTTE ROAD	ALBEMARLE	SPL
NONCD0001034	AREY/TAYLOR WELLS		ALBEMARLE	Eval. Pending
		24459 HIGHWAY 52		
NONCD0001063	ARROWOOD, INC	13183 INDIAN MOUND ROAD	NORWOOD	NFA
NONCD0001319	BAREFOOT-CAROLINA OIL	850 SOUTH SECOND STREET	ALBEMARLE	Eval. Pending
NONCD0001388	BROOKWOOD INDUSTRIAL	CHARTER ROAD	ALBERMARLE	Eval. Pending
NONCD0000053	CAROLINA MARBLE CO.	INDIAN MOUND ROAD	ALBEMARLE	SPL
NONCD0001536	CONCORD TELEPHONE	250 N 1 ST ST	ALBEMARLE	NFA
NONCD0002936	CONCRETE SUPPLY COMPANY	115 AQUADALE DR	ALBERMARLE	Eval. Pending
NONCD0001120	EATON AEROQUIP, INC (FORMER)	680 LANIER RD	NORWOOD	Eval. Pending
NONCD0001137	FABCO FASTENING SYSTEMS/DIXIE YARNS	614 NC HWY 200 S	STANFIELD	Voluntary (AA)
NONCD0002242	FLAME REFRACTORIES, INC	152 AMERICAN DR	OAKBORO	Eval. Pending
NONCD0001888	HYDROLABS, INC. (ALLIED COLLOIDS)	2028 KINGSLEY DRIVE	ALBEMARLE	Voluntary (AA)
NONCD0001955	KIKER HOSIERY	BROWNS HILL RD	LOCUST	Eval. Pending
NONCD0002018	LOVE LUMBER COMPANY #3	301 WEST STANLY STREET	STANFIELD	Eval. Pending
NONCD0002026	MAIN STREET SOLVENT SITE	WEST MAIN STREET	LOCUST	Eval. Pending
NONCD0002098	MORGAN MILLS (DAWSON PLANT #6)	200 HWY 24/27	ALBEMARLE	Eval. Pending
NONCD0002100	MORTON RESIDENCE	HWY 200, S OF STANFIELD	STANFIELD	Eval. Pending
NONCD0002358	OLD SALISBURY ROAD WELLS	OLD SALISBURY RD	ALBEMARLE	Eval. Pending
NCD000773655	OLDOVER CORP/CAROLINA SOLITE	RT 2 - SR 2001	NORWOOD	NFA
NONCD0002812	RANDALLS FERRY RD SUPPLY WELLS	17586 RANDALLS FERRY RD	NORWOOD	Eval. Pending
NONCD0002384	REEVES BROTHERS, INC.	1135 MONTGOMERY AVE	ALBEMARLE	Eval. Pending
NONCD0000001	STANLY NEWS & PRESS	237 W NORTH STREET	ALBEMARLE	SPL
NONCD0002223	STANLY STATION SHOPPING CENTER	636 NC HWY 27 E	ALBERMARLE	Eval. Pending
NONCD0002651	UNITED SCREEN PRINTERS, INC.	BROWNS HILL ROAD	LOCUST	Eval. Pending
NC6210022046	USA RESERVE XVIII AIRBORNE CORPS	1816 E MAIN ST	ALBEMARLE	NFA
NONCD0002749	WISCASSETT MILLS	233 MONTGOMERY AVENUE	ALBEMARLE	Eval. Pending
				_
NONCD0002770	YADKIN BRICK COMPANY	44266 MOSS LANE	NEW LONDON	Eval. Pending
STOKES				
NONCD0001654	DEAN'S 76	3390 US HWY 311 N	PINE HALL	Eval. Pending
NONCD0000091	DUKE POWER/WALNUT COVE	POWER HOUSE ROAD	WALNUT COVE	SPL
NONCD0001789	OAKLEY'S GROCERY	6148 NC 66 SOUTH	KING	NFA
NONCD0002330	PRIDDY PROPERTY, WINIFRED	4707 HIGHWAY 8 N.	LAWSONVILLE	Eval. Pending
NCD980250450	REYNOLDS, RJ TOBACCO CO/BROOK COVE	BROOKE COVE STREET SR1941	GERMANTOWN	NFA
NONCD0002872	WALNUT COVE TIRE CENTER, INC	1293 US HWY 311	WALNUT COVE	Eval. Pending
NONCD0002692	WALNUT COVE, TOWN OF/PUBLIC SUPPLY WEL	LMAIN STREET	WALNUT COVE	Eval. Pending
NONCD0001786	WATT STEVENS	4461 NC HWY 8 N	DANBURY	Eval. Pending
SURRY				
NONCD0001226	ADAMS-MILLIS PLANT 2/33 - NONUST	838 S. MAIN ST.	MOUNT AIRY	Voluntary (AA)
NONCD00001220	CMC LANDFILL	EAST MAIN STREET	ELKIN	SPL
NONCD000016 NONCD0002987	CMI DRUM CLEANING AREA	200 BLANKET LANE	ELKIN	NFA w/ Restr.
NONCD0001082	CMI FLYASH DISPOSAL (PARCEL 2)	HWY 268	ELKIN	NFA w/ Restr.
NONCD0000065	CMI INDUSTRIES	304 EAST MAIN STREET	ELKIN	SPL
NONCD0001092	CMI WWTP (PARCEL1)	HWY 268	ELKIN	SPL
NONCD0001719	FLAVOR-O-RICH	1607 WEST PINE STREET	MT. AIRY	Eval. Pending
First Pand	ing _ Evaluations Pending NF	A - No Further Action		

NONCD0001748	GANT STATION, FORMER	102 WEST LEBANON STREET	MOUNT AIRY	Eval. Pending
NONCD0001821	HANNA SHOEMAKER RESIDENCE	194 ARARAT LONGHILL ROAD	PILOT MOUNTAIN	Eval. Pending
NCD003233673	HOOVER REPAIR SHOP	461 N SOUTH STREET SR1669	MT AIRY	SPL
NONCD0001446	INTERSTATE SIGN CO	1990 ROCKFORD ST	MOUNT AIRY	Eval. Pending
NONCD0002044	KAPP ST FERTILIZER SPILL	515 W KAPP ST	DOBSON	Eval. Pending
NONCD0002125	NC FOAM INDUSTRIES - NONUST	511 CARTER ST.	MOUNT AIRY	Eval. Pending
NONCD0002151	NCDOT - SURRY COUNTY	HWY 601 NORTH	DOBSON	Eval. Pending
NONCD0002306	PIKE ELECTRIC, INC.	418 SMITH STREET	MT. AIRY	Eval. Pending
NCD986166379	PILOT MOUNTAIN TIRE FIRE	DAVENPORT ROAD	PILOT MOUNTAIN	SPL
NONCD0002311	PINE STATE KNITWEAR - C	630 INDEPENDENCE BL	MOUNT AIRY	Eval. Pending
NONCD0003188	RENFRO CORPORATION	611 LINVILLE ROAD	MOUNT AIRY	Eval. Pending
NCD003229358	SCM PROCTOR-SILEX/WEAREVER	HAY ST	MOUNT AIRY	SPL
NONCD0002536	STATE ROAD GROCERY	1930 US 21	STATE ROAD	Eval. Pending
NCD986171254	SURRY COUNTY TIRE FIRE	HWY 268	DOBSON	NFA
NONCD0002588	THE STORE - SILOAM	3069 SILOAM ROAD	SILOAM	Eval. Pending
NONCD0002791	THE TRIBUNE	214 E MAIN ST	ELKIN	Eval. Pending
NONCD0002652	UNITED TECHNOLOGIES AUTOMOTIVE	511 HAY ST.	MOUNT AIRY	Eval. Pending
NCD003464765	VAUGHAN-BASSETT FURNITURE CO.	ROUTE 268 EAST	ELKIN	SPL
NONCD0002632	WHITE SWANS RENTALS	204 E MARKET ST	ELKIN	Eval. Pending
NONCD0002772	YOCO RENTAL PROPERTY	110 QUAKER ROAD	MT. AIRY	Eval. Pending
SWAIN				
NONCD0002190	NCDOT SITE #49	HEWITTS RD	NANTAHALA	NFA
NCD098765506	SINGER CO/FURNITURE DIV BRYSON	BRYSON WALK	BRYSON CITY	SPL
TRANSYLVANIA				
NCD980502827	BROWN #1	SR 1504 VANDERBILT RD	PISGAH FOREST	NFA w/ Restr.
NCD980729537	CAMP STRAUSS	BOLVESTON HIGHWAY SR 276	BREVARD	NFA
NONCD0001523	COATS AMERICAN-SYLVAN PLANT	OLD US 64	ROSMAN	Eval. Pending
NCD980729677	KNOB CREEK FLYASH DISPOSAL	SR 1540	BREVARD	Voluntary (AA)
NCD055167324	MITCHELL-BISSELL PLANT	HWY US 64	ROSMAN	Eval. Pending
NONCD0002182	NCDOT ROSMAN-SALT STORAGE	SR 1388	ROSMAN	Non-Haz Site
NCD980728745	OSHIELDS FLY ASH	SR 1510	BREVARD	SPL
NCD980503072	OWENS LANDFILL/OLIN	OSBORNE ROAD	BREVARD	NFA
NONCD0002985	TOTAL AUTO REPAIR & SERVICE	325 ROSMAN HWY	BREVARD	Voluntary (AA)
NONCD0001083	TOXAWAY TANNING CO	MAIN ST	ROSMAN	Eval. Pending
NONCD0002621	TRANSAMERICA MEDICAL BUILDING	158 MCCLEAN ROAD	BREVARD	Eval. Pending
NCN000410007	TRANSYLVANIA TANNING CO	SILVERSTEEN AVENUE	BREVARD	Eval. Pending
NC7210022045	USA RESERVE XVIII AIRBORNE CORPS	E FRENCH BROAD ST	BREVARD	NFA
TYRRELL				
NONCD0001505	CITY MOTOR PARTS	HWY 64	COLUMBIA	Eval. Pending
NONCD0001638	SOUTHERN STATES COOP	US 64 & TRAVIS RD	COLUMBIA	Eval. Pending
NONCD0002677	VOLIVA OIL COMPANY SITE	201 WATER STREET	COLUMBIA	Eval. Pending
UNION				_
NONCD0001225	ADA MCGEE	5212 LEE MASSEY RD	WAXHAW	NFA
NONCD0001355	BLOOMSBURG MILLS PLANT - SOLVENT	3000 STITT ST	MONROE	Eval. Pending
NONCD0001516	CLONTZ RESIDENCE	5304 LANDSFORD RD	MARSHVILLE	Eval. Pending
NONCD0001945	COMAR INDUSTRIES/MELVILLE KNITWARE	915 CURTIS ST	MONROE	Eval. Pending
NONCD0002395	CONCRETE SERVICE CO/CEMEX/READY MIX	4206 W UNIONVILLE INDIAN TRAIL	INDIAN TRAIL	NFA
NONCD0002923	COOPER TOOLS, LLC	3012 MASON ST	MONROE	Eval. Pending
NONCD0001717	FIRST CITIZENS BANK	2743 W. ROOSEVELT BLVD	MONROE	Eval. Pending
NCD086872082	GENCORP PRINTWORLD INC	2011 ROCKY RIVER ROAD	MONROE	NFA
NONCD0003178	LUDWIG MUSSER FACILITY	2804 & 2806 MASON ST	MONROE	Eval. Pending
NONCD0002039	MASON RESIDENCE	409 BIVENS RD	MONROE	Eval. Pending
NCD982145690	MCGEE BROSCARRIKER RD - SOLVENT	4608 CARRIKER RD	MONROE	NFA
NONCD0002092	MONROE ICE AND FUEL (SOLVENTS)	601 NORTH CHARLOTTE AVE	MONROE	Eval. Pending
NONCD0002093	MONROE MUNICIPAL SERVICE	2401 WALKUP AVE	MONROE	Eval. Pending
NONCD0002122	MORGAN MILL RD CONTAMINATION	5613 MORGAN MILL RD	MONROE	Eval. Pending
NONCD0002157	NCDOT ASPHALT SITE NO 12_BOGGS	2318 CONCORD HWY	MONROE	Eval. Pending
	OLD CHARLOTTE HWY PCE 3600 BLOCK	3600 BLOCK OLD CHARLOTTE HWY		Eval. Pending
NONCD0002329	PRICES PHILLIPS 66	1601 ROOSEVELT AVE	MONROE	Eval. Pending
NCD986176030	RHODERIA DRIVE WELLS	LAKEWOOD & RHODERA DRIVE	STALLINGS	SPL
NONCD0002919	ROCKY RIVER RD PCE	3501 N ROCKY RIVER RD	MONROE	Eval. Pending
NCD981863228	SCHERER, R.P.	2021 E. ROOSEVELT BLVD.	MONROE	SPL
NCD095458709	SCHRADER AUTOMOTIVE PRODUCTS DIV.	1609 AIRPORT ROAD	MONROE	Eval. Pending
NCD003155587	SCOTT AVIATION OF MONROE/TOOL SERV	309 W. CROWELL ST	MONROE	SPL
NCD000616516	SCOVILL INC/SECURITY PRODUCTS	HWY 74 E	MONROE	SPL Fool Pooling
	SKYWAY DR PCE	1012 SKYWAY DR	MONROE	Eval. Pending
NONCD0002527	SQUARE D - CATCH BASIN	1809 AIRPORT RD	MONROE	Eval. Pending

NCSFN0406894	STALLINGS SALVAGE	SECREST AVE	MONROE	SPL
NCD986191484	STOUT INTERNATIONAL OF NC, INC	HIGHWAY 74 EAST	MONROE	Eval. Pending
NCD986232213	SUMMIT RESOURCE MANAGEMENT	3501 GRIBBLE ROAD	STALLINGS	SPL
NONCD0002380	SUTTON PARK GROCERY	2701 WALKUP AVE	MONROE	Eval. Pending
NCD070619911	TELEDYNE ALLVAC MONROE PLANT	2020 ASHCRAFT AVE	MONROE	SPL
NCD981930217	UNION COUNTY DRUM	SOUTHERLIN AVENUE	MONROE	NFA
NCN000410585	UNIONVILLE-INDIAN TRAIL DRUM	RIDGE RD & UNIONVILLE-INDIAN	MONROE	Eval. Pending
NCD981030836	WAXHAW STORAGE TANKS	NW CORNER S PROVIDENCE ST	WAXHAW	NFA
VANCE				
NONCD0001371	BOWMAN BODY SHOP(FREDS)	ST. ANDREWS CHURCH RD	HENDERSON	Eval. Pending
NONCD0001397	BURKART CAROLINA	DABNEY DRIVE	HENDERSON	SPL
NONCD0001527	COFFEY, SARA PROPERTY	339 WEST YOUNG AVENUE	HENDERSON	Eval. Pending
NONCD0001084	HENDERSON COAL GAS PLANT	YADKIN STREET	HENDERSON	Voluntary (AA)
NONCD0003201	HENDERSON LAUNDRY	341 N CHESTNUT ST	HENDERSON	Eval. Pending
NCD986215697	KRAJACK TRUCK SPILL	PARHAM ROAD	HENDERSON	NFA
NCD053528170	LAURENS GLASS/BALL-INCON GLASS PACK	US 1 SOUTH	HENDERSON	NFA
NONCD0000054	MOORES COMPANY	US 1 BUSINESS & SR 1001	HENDERSON	SPL
NONCD0002222	NOVAK, GENE	1259 OAK RIDGE AVE	HENDERSON	Eval. Pending
NCD982115040	PERRY BUILDERS - MOBILE TRACT	NICHOLAS ST & SKENES AVE	HENDERSON	SPL
NCD981863277	PERRY BUILDERS - RALEIGH RD	2846 RALEIGH RD	HENDERSON	SPL
NONCD0002526	SPUR STATION #1286	404 N. GARNETT ST.	HENDERSON	Eval. Pending
NONCD0001062	SWAIM'S TRUCK PARTS & SERVICE	WELCOME AVENUE	HENDERSON	NFA
NONCD0002973	TONYS AUTOMOTIVE	2396 N GARNETT ST	HENDERSON	SPL
NCD082362989	TUNGSTEN QUEEN MINE/ATLAS MINE	SR 1348	TOWNSVILLE	Voluntary (AA)
NC0001122142	VANCE COUNTY DRUM FIRE	HWY 39 N	HENDERSON	NFA
WAKE				
NONCD0002558	319 S WEST ST DEVELOPMENT	319 WEST ST	RALEIGH	SPL
NONCD0001033	AMERICAN CONTRACT COATINGS	HWY 55	APEX	SPL
NONCD0003022	AMETHYST RIDGE DRIVE SOLVENTS	AMETHYST RIDGE DR	RALEIGH	Eval. Pending
NONCD0001266	AMPLE STORAGE	3450 BUSH STREET	RALEIGH	Eval. Pending
NONCD0002946	APEX VILLAGE	500-610 WILLIAMS ST	APEX	Eval. Pending
NONCD0001170	ARROW DRIVE-CRABTREE CREEK	ARROW DR & GLENWOOD AVE	RALEIGH	NFA
NCD981929615	AUBURN CHURCH ROAD DRUM	AUBURN CHURCH ROAD	RALEIGH	NFA
NCD051853547	AUSTIN FOODS	E CHATHAM ST	CARY	SPL
NONCD0003038	AVERETTE ROAD SOLVENTS	900 AVERETTE ROAD	WAKE FOREST	Eval. Pending
NONCD0003191	BAILEY PROPERTY	9101 FALLS OF NEUSE RD	RALEIGH	Eval. Pending
NCD986166155	BAKER (MAGGIE) PROPERTY	1209 TRINITY ROAD	RALEIGH	NFA
NONCD0001311	BAKER ROOFING	655 MAYWOOD AVE	RALEIGH	Eval. Pending
NONCD0001322	BARWELL ROAD WELLS	CHARLES ST & ANN AVE	RALEIGH	Eval. Pending
NONCD0003099	BASF	7308 ROUSE RD	HOLLY SPRINGS	2 4 7
NONCD0001325	BAZEMORE WAKE LLC SITE	9440 DURANT ROAD	RALEIGH	NFA
NONCD0001223	BROOKS STREET TCE	BROOKS ST	WAKE FOREST	Eval. Pending
NONCD0001399	BURKE'S HARDWARE	5227 HILLSBOROUGH STREET	RALEIGH	Eval. Pending
NCD980557664	BURLINGTON INDUSTRIES, INC.	US 1 NORTH	RALEIGH	NFA
NCD982098774	CAL-TONE PAINTS	5115 NEW BERN AVE	RALEIGH RALEIGH	SPL
NONCD0002969	CAPITAL DIN	1625 CAPITAL BLVD		SPL
NCN000407686 NCD991278284	CARALEIGH PHOSPHATE AND FERTILIZER CAROLINA P&L CO. HARRIS NUCLEAR PL	1601 LAKE WHEELER ROAD SR 1134	RALEIGH NEW HILL	SPL NFA
	CAROLINA PINES AVE CONTAMINATION	405 CAROLINA PINES AVE	RALEIGH	
NONCD0003080 NONCD0001057	CARPENTER BATTERY DUMP		CARY	Eval. Pending
NONCD0001037 NONCD0001460	CARY KEYBOARD/MAYNARD PLAZA	CARPENTER FIRE STATION ROAD 1401 S. E. MAYNARD ROAD	CARY	NFA Eval. Pending
NONCD0001460	CARY VILLAGE 66	1101 WALNUT ST.	CARY	
NONCD0001461 NONCD0001468	CC MANGUM-HIGHWAY 54	6105 CHAPEL HILL ROAD		Eval. Pending Eval. Pending
NCD080894645	CHLORIDE AUTOMOTIVE BATTERIES	2525 AND 2539 NOBLIN RD	RALEIGH RALEIGH	Eval. Pending
NONCD0003014	CITY OF RALEIGH VEHICLE MAINT.	901 CAPITAL BLVD	RALEIGH	Eval. Pending
NONCD0003014	C-MINI MART	8035 CHAPEL HILL ROAD	CARY	NFA
NONCD0002821	COMPLETE AUTO CENTER	909 CAPITAL BLVD	RALEIGH	SPL
NCD982116477	CONAGRA FOODS, INC	4851 JONES SAUSAGE RD	GARNER	Voluntary (AA)
NONCD0002875	CONTEMPORARY ART MUSEUM	409 W MARTIN ST	RALEIGH	Eval. Pending
NONCD0002953	CORNELL DUBLIER ELECTRONICS (FRMR)	118 E JONES ST	FUQUA-VARINA	
NCD003195161	CORNING GLASS WORKS	3900 ELECTRONICS DRIVE	RALEIGH	Voluntary (AA)
NONCD0001061	CP&L NORTHERN DIVISION COMPLEX	902 WITHERS RD: SR 1466	GARNER	Voluntary (AA)
NONCD0001061 NONCD0001418	CROSLAND PROPERTY	HIGH HOUSE RD & DAVIS DR	CARY	NFA
NONCD0001418	DEHAVEN	413 AIRPORT BLVD.	MORRISVILLE	SPL
NONCD0001338	DELL MOORE PROPERTY	5815 HILLSBOROUGH ST	RALEIGH	SPL
NONCD0001430	DOROTHEA DIX PROPERTY	UMSTEAD DR	RALEIGH	Eval. Pending
NONCD0001575		1512 OLD GARNER ROAD	RALEIGH	Eval. Pending

NONCD0002289	DUNN, R.F. PROPERTY	6425 GLENWOOD AVE	RALEIGH	Eval. Pending
NONCD0000037 NCD040047466	DURANT PARK EAST CAROLINA METAL TREAT, INC.	DURANT ROAD 1010 S. SAUNDERS STREET	RALEIGH RALEIGH	NFA NFA
NONCD0003147	EAST MARTIN ST SOLVENT CONTAMINATION	215 SOUTH PERSON ST	RALEIGH	Eval. Pending
NCN000409811	ELECTRIC MOTOR & TRANSFORMER	1900 S SAUNDERS ST	RALEIGH	SPL
NCD075563932	ESB INC/EXIDE CORPORATION	2510 NORTH BOULEVARD	RALEIGH	NFA
NONCD0001709	FAST FARE 581	2721 MCNEIL STREET	RALEIGH	Eval. Pending
NONCD0001703	FORMER CONOCO PHILLIPS 66	6000 GLENWOOD AVENUE	RALEIGH	Eval. Pending
NONCD0003153	FORMER UNION 76 STATION	6101 GLENWOOD AVENUE	RALEIGH	Eval. Pending
NCD981929243	GILLCREST ROAD DRUM MIDNIGHT	GILLCREST ROAD	WAKE FOREST	NFA
NONCD0001780	GLENWOOD AVENUE	413 SOUTH GLENWOOD AVENUE	RALEIGH	Eval. Pending
NONCD0002822	GRAY & CREECH (FRMR)	8024 GLENWOOD AVE	RALEIGH	Voluntary (AA)
NCD986232379	GRESHAMS LAKE INDUSTRIAL PARK	3220 NORTHSIDE DRIVE	RALEIGH	SPL
NONCD0001064	GUILFORD MILLS PLANT	200 DICKENS ROAD	FUQUAY-VARINA	
NONCD0001811	HADLEY PROPERTY (FORMER)	209 LORD BERKLEY ROAD	RALEIGH	Eval. Pending
NONCD0001303	HARRELL SIGN COMPANY	512 PERSHING RD	RALEIGH	Eval. Pending
NONCD0002290	HILLIARD FOREST	7503 GREEN HOPE SCHOOL RD	CARY	Eval. Pending
NONCD0003100	HILLTOP RD CONTAMINATION	5801 HILLTOP RD	RALEIGH	Eval. Pending
NONCD0001744	HODGE RD & SATTERWHITE DR WELLS	HODGE RD & SATTERWHITE DR	KNIGHTDALE	NFA
NONCD0001865	HOMESTEAD VILLAGE MOBILE HM PK	7434 CAPITAL BLVD.	RALEIGH	NFA
NONCD0002984	HWY 70 W 1100 BLOCK SOLVENTS	US HWY 70 WEST	GARNER	Eval. Pending
NONCD0003200	INDUSTRIAL DRIVE TCE	430 INDUSTRIAL DR	WENDELL	Eval. Pending
NCD003186004	INTERNATIONAL PAPER/RICHMOND GRAVURE		RALEIGH	SPL
NONCD0001021	ISLEY ESTATE	5640 WESTGATE ROAD	RALEIGH	NFA
NCD000616276	ITT CORPORATION	1208 FRONT ST BLDG K	RALEIGH	NFA
NCD000616284	ITT CORPORATION	3004 INDUSTRIAL DR BDG D	RALEIGH	NFA
NCN000410369	JAMES AUSTIN RD TCE	7834 JAMES AUSTIN ROAD	WILLOW SPRINGS	
NONCD0001980	LAN-O-SHEEN, INC.	201 DICKENS RD	FUQUAY-VARINA	
NONCD0003067	LEITH CHRYSLER JEEP	5500 CAPITAL BLVD	RALEIGH	Eval. Pending
NONCD0002992	MCCULLERS WALK PROPERTY	SR 1010 & OLD MCCULLERS RD	RALEIGH	Voluntary (AA)
NONCD0003063	MCNEILS GROCERY	2237 OLD US HWY 1	APEX	Eval. Pending
NONCD0002069 NONCD0002082	MICROWAVE LABORATORIES, INC.	8917 GLENWOOD AVE.	RALEIGH ZEBULON	NFA
NONCD0002082 NONCD0002108	MITCHELL PROPERTY (FORMER) MURRAY, CHARLES - N. BLVD	3601 DOYLE ROAD 3204 NORTH BLVD.	RALEIGH	NFA
NONCD0002108	NAPA/LOCKAMY'S BODY SHOP (FORMER)	1301 HIGHWAY 70 WEST	GARNER	Eval. Pending Eval. Pending
NCD991277856	NCDA PESTICIDE LAB STORAGE	BLUE RIDGE ROAD	RALEIGH	NFA
NONCD0002191	NCDOT SITE-C.C. MANGUM US 64E	5201 OLD US 64 EAST	RALEIGH	Eval. Pending
NONCD0003049	NCDOT-1301 BLUE RIDGE RD	1301 BLUE RIDGE RD	RALEIGH	Eval. Pending
NONCD0002882	NEEDMORE GENERAL STORE	1921 BASS LAKE RD	FUQUAY-VARINA	
NONCD0002201	NEWS & OBSERVER MECH BLV-SPILL	1400 MECHANICAL BLVD.	GARNER	SPL
NONCD0000077	OLD STATE LAB	950 E. CHATHAM STREET	CARY	NFA
NONCD0001989	PEDEN FAMILY, LLC	1859 CAPITAL BLVD	RALEIGH	Eval. Pending
NCD000831065	PHOTO CHEMICAL SYSTEMS, INC	105 FOREST DRIVE	KNIGHTDALE	NFA
NCD986229359	PHOTO CHEMICAL SYSTEMS, INC.	11 N. PINE STREET	WENDELL	NFA
NCD986166171	PIERCE (LYNN) PROPERTY	ROUTE 5	APEX	NFA
NONCD0001393	PILOT MILLS	1121 HAYNES ST	RALEIGH	Eval. Pending
NONCD0002943	POOLE ROAD PCE	POOLE RD	RALEIGH	Eval. Pending
NONCD0001659	POWERHOUSE SQUARE	JONES & WEST STREETS	RALEIGH	Eval. Pending
NCD982153280	PRECISION ALLOYS	1040 CORPORATION PKWY	RALEIGH	NFA
NCD986188894	RALEIGH COAL GAS PLANT NO. 1	S MCDOWELL & W CABARRUS STS	RALEIGH	Voluntary (AA)
NCD986188902	RALEIGH COAL GAS PLANT NO. 2	600 WEST CABARRUS STREET	RALEIGH	Voluntary (AA)
NCD045915568	RALEIGH METAL PROCESSORS	2310 GARNER RD	RALEIGH	Eval. Pending
NCD991278920	RALEIGH NEUSE RIVER WWTP	BATTLE-BRIDGE RD SR 2552	RALEIGH	Eval. Pending
NONCD0001125	RALEIGH TTA-DILLON PARCEL A	102 S WEST ST	RALEIGH	SPL
NONCD0001126	RALEIGH TTA-DILLON PARCEL B	S WEST ST	RALEIGH	SPL
NONCD0001127	RALEIGH TTA-DILLON PARCEL C RALEIGH TTA-SE PARCEL	510 & 602 W MARTIN ST	RALEIGH RALEIGH	SPL SPL
NONCD0001123 NONCD0001124	RALEIGH TTA-WILSON PARCEL	S WEST ST & MORGAN ST 200 S WEST ST	RALEIGH	SPL
NONCD0001124 NONCD0002365	RALEIGH WELDING WORKS (FORMER)	414 SOUTH EAST STREET	RALEIGH	Eval. Pending
NONCD0002374	RAY PAVING (FORMER) 98 FOOD MART	995 DURHAM RD	WAKE FOREST	Eval. Pending
NONCD0002377	RC MOTOR COMPANY	6921 CAPITAL BLVD	RALEIGH	Eval. Pending
NONCD0002379	REA CONSTRUCTION-WEST RALEIGH	5801 CHAPEL HILL ROAD	RALEIGH	SPL
NONCD0003166	ROBB PROPERTIES	1300-1318 CAPITAL BOULEVARD	RALEIGH	Eval. Pending
NONCD0002416	ROGERS REALTY PROPERTY	502 W MORGAN ST	RALEIGH	Eval. Pending
NONCD0001203	ROYAL/CROWN PONTIAC	2501 CAPITAL BLVD	RALEIGH	NFA
NONCD0003125	SALISBURY STREET CONTAMINATION	616 SOUTH SALISBURY ST	RALEIGH	Eval. Pending
NONCD0003171	SANITARY LAUNDRY	417 S MCDOWELL ST	RALEIGH	Eval. Pending
				_

NONCD0002448	CDI DA CO CONT	IN TACE PRICE IN		
	SBI FACILITY	121 EAST TRYON RD	RALEIGH	Eval. Pending
NONCD0000019	SIR WALTER GUN CLUB	US 64	RALEIGH	SPL
NONCD0002475	SIRCHIE FINGERPRINT LAB	5825 TRIANGLE DR.	RALEIGH	Eval. Pending
NONCD0003001	SMOKEY HOLLOW	WEST AND PEACE STREETS	RALEIGH	Eval. Pending
NONCD0003018	SOUTH BLOUNT STREET SOLVENTS	S BLOUNT & S PERSON STS	RALEIGH	Eval. Pending
NCN000402583	STACKPOLE COMPOENTS/ARK-LES LABS	3400 YONKERS ROAD	RALEIGH	Eval. Pending
NONCD0002546	STOCK BUILDING SUPPLY	1701 NORTH SALEM STREET	APEX	Eval. Pending
NONCD0003006	STORAGE MAX VI	1932 WAKE FOREST RD	RALEIGH	Eval. Pending
NONCD0002947	SURTRONICS ELECTROPLATING	4001 BERYL RD	RALEIGH	Eval. Pending
NCD981028236	TAYLOR'S POND TOWNHOUSES	115 BRIGHTLEAF COURT	CARY	NFA
NCD086326741	TEXACO INC/APEX	2232 TEN TEN RD	APEX	NFA
NCN000410936	TRAWICK RD/BOND ST	TRAWICK RD	RALEIGH	Eval. Pending
	TRI POINT-CAROLINA FREIGHTLINER			
NONCD0002981		3500 YONKERS RD	RALEIGH	SPL
NONCD0003010	TRIANGLE RENT-A-CAR	5401 HILLSBOROUGH ST	RALEIGH	Eval. Pending
NONCD0002629	TRIANGLE RESEARCH & DEVELOPMEN	2602 S ELM ST	RALEIGH	Eval. Pending
NONCD0003140	TRYON HILL DR SOLVENT CONTAMINATION	905 TRYON HILL DR	RALFIGH	Eval. Pending
NONCD0002831	TWIN LAKES SUBDIVISION	223 ROPE WALK COURT	MORRISVILLE	NFA
NC9210020732	USA RESERVE XVIII AIRBORNE CORPS	3115 WESTERN BLVD	RALEIGH	NFA
NC4210022907	USA RESERVE XVIII AIRBORNE CORPS	2017 W GARNER ST	GARNER	NFA
NONCD0003198	W MARTIN STREET TCE	313 W MARTIN ST	RALEIGH	Eval. Pending
NONCD0003186	W SOUTH ST TCE	611 W SOUTH ST	RALEIGH	Eval. Pending
NONCD0002683	W.E. GARRISON COMPANY	5820 FAYETTEVILLE ROAD	RALEIGH	Eval. Pending
NONCD0000066			RALEIGH	•
	WAKE AUTO PARTS (FORMER)	3520 TRYON RD		SPL
NONCD0002688	WAKE COUNTY HOMELESS SHELTER (MONTGON		RALEIGH	Eval. Pending
NONCD0002689	WAKE COUNTY SCHOOLS-NOBLE ROAD FORME		RALEIGH	Eval. Pending
NONCD0002672	WAKE ENTERPRISES, INC	3333 AIR PARK RD	FUQUAY-VARINA	
NONCD0001403	WAKEFIELD CITGO	23 SUNNYBROOK RD	RALEIGH	Eval. Pending
NCD065302267	WASTE INDUSTRIES	4900 CRAFTSMAN DRIVE	RALEIGH	NFA
NCD980843106	WEATHERSFIELD PLACE CONDOMINIUM	774 WEATHERGREE DRIVE	RALEIGH	NFA
NONCD0002701	WEAVEXX CORPORATION	11120 CAPITOL BOULEVARD	WAKE FOREST	NFA
NONCD0002707	WESTGATE PROPERTY	8720 FLEET SERVICE DRIVE	RALEIGH	NFA
NCD003195963	WESTINGHOUSE ELEC METER & LIGHT	USIN	RALEIGH	SPL
NONCD0002728	WILLIAMS, E. W. FACILITY	8200 AND 8250 FAYETTEVILLE RD	RALEIGH	SPL
		9008 WOODLIEF RD	WAKE FOREST	
NCN000404408	WOODLIEF ROAD TCE			Eval. Pending
NCD991277807	WOOLFOLK CHEMICAL WORKS	WILSON ROAD	WENDELL	NFA
NONCD0002773	ZEMA CORP.	6514 CHAPEL HILL RD.	RALEIGH	Eval. Pending
NCR000135418	ZNR, INC	1020 CORPORATION PKWY	RALFIGH	SPL
WARREN				
W. ALBERTA				
NONCD0002363	BOYD'S CLEANERS	295 MASON DREWERY RD	MANSON	Eval. Pending
	BOYD'S CLEANERS CAROLINA TELEPHONE-WARREN COUN	295 MASON DREWERY RD US HWY 158	MANSON WARRENTON	
NONCD0002363 NONCD0001449	CAROLINA TELEPHONE-WARREN COUN	US HWY 158		Eval. Pending
NONCD0002363 NONCD0001449 NONCD0002830				
NONCD0002363 NONCD0001449 NONCD0002830 WASHINGTON	CAROLINA TELEPHONE-WARREN COUN CSX RAILWAY, NORLINA TO LITTLETON	US HWY 158 RR TRACK NORLINA TO LITTLETON	WARRENTON	Eval. Pending Eval. Pending
NONCD0002363 NONCD0001449 NONCD0002830 WASHINGTON NCD981015803	CAROLINA TELEPHONE-WARREN COUN CSX RAILWAY, NORLINA TO LITTLETON CAROLINA ALUMINUM STATE RD 1126 DUMP	US HWY 158 RR TRACK NORLINA TO LITTLETON SR 1126 1.7 MILES SOUTH O	WARRENTON CRESWELL	Eval. Pending Eval. Pending NFA
NONCD0002363 NONCD0001449 NONCD0002830 WASHINGTON NCD981015803 NCD981015746	CAROLINA TELEPHONE-WARREN COUN CSX RAILWAY, NORLINA TO LITTLETON CAROLINA ALUMINUM STATE RD 1126 DUMP CAROLINA ALUMINUM/HERBERT TAYLOR	US HWY 158 RR TRACK NORLINA TO LITTLETON SR 1126 1.7 MILES SOUTH O SR 1125	WARRENTON CRESWELL ROPER	Eval. Pending Eval. Pending NFA SPL
NONCD0002363 NONCD0001449 NONCD0002830 WASHINGTON NCD981015803 NCD981015746 NONCD0001632	CAROLINA TELEPHONE-WARREN COUN CSX RAILWAY, NORLINA TO LITTLETON CAROLINA ALUMINUM STATE RD 1126 DUMP CAROLINA ALUMINUM/HERBERT TAYLOR DOWNING RESIDENCE	US HWY 158 RR TRACK NORLINA TO LITTLETON SR 1126 1.7 MILES SOUTH O SR 1125 511 MONROE STREET	WARRENTON CRESWELL ROPER PLYMOUTH	Eval. Pending Eval. Pending NFA SPL Eval. Pending
NONCD0002363 NONCD0001449 NONCD0002830 WASHINGTON NCD981015803 NCD981015746 NONCD0001632 NCD000813592	CAROLINA TELEPHONE-WARREN COUN CSX RAILWAY, NORLINA TO LITTLETON CAROLINA ALUMINUM STATE RD 1126 DUMP CAROLINA ALUMINUM/HERBERT TAYLOR DOWNING RESIDENCE GA-PACIFIC CORP/HDWD SAW	US HWY 158 RR TRACK NORLINA TO LITTLETON SR 1126 1.7 MILES SOUTH O SR 1125 511 MONROE STREET PLYWOOD DR	WARRENTON CRESWELL ROPER PLYMOUTH PLYMOUTH	Eval. Pending Eval. Pending NFA SPL Eval. Pending SPL
NONCD0002363 NONCD0001449 NONCD0002830 WASHINGTON NCD981015803 NCD981015746 NONCD0001632 NCD000813592 NONCD0001985	CAROLINA TELEPHONE-WARREN COUN CSX RAILWAY, NORLINA TO LITTLETON CAROLINA ALUMINUM STATE RD 1126 DUMP CAROLINA ALUMINUM/HERBERT TAYLOR DOWNING RESIDENCE GA-PACIFIC CORP/HDWD SAW LEBANON CHEMICAL CORPORATION	US HWY 158 RR TRACK NORLINA TO LITTLETON SR 1126 1.7 MILES SOUTH O SR 1125 511 MONROE STREET PLYWOOD DR 1665 HIGHWAY 64 EAST	WARRENTON CRESWELL ROPER PLYMOUTH PLYMOUTH PLYMOUTH	Eval. Pending Eval. Pending NFA SPL Eval. Pending SPL SPL SPL
NONCD0002363 NONCD0001449 NONCD0002830 WASHINGTON NCD981015803 NCD981015746 NONCD0001632 NCD000813592 NONCD0001985 NCD000605055	CAROLINA TELEPHONE-WARREN COUN CSX RAILWAY, NORLINA TO LITTLETON CAROLINA ALUMINUM STATE RD 1126 DUMP CAROLINA ALUMINUM/HERBERT TAYLOR DOWNING RESIDENCE GA-PACIFIC CORP/HDWD SAW LEBANON CHEMICAL CORPORATION PLYMOUTH SHOPPING CENTER	US HWY 158 RR TRACK NORLINA TO LITTLETON SR 1126 1.7 MILES SOUTH O SR 1125 511 MONROE STREET PLYWOOD DR 1665 HIGHWAY 64 EAST HIGHWAY 64 & 32	WARRENTON CRESWELL ROPER PLYMOUTH PLYMOUTH PLYMOUTH PLYMOUTH PLYMOUTH	Eval. Pending Eval. Pending NFA SPL SPL SPL NFA
NONCD0002363 NONCD0001449 NONCD0002830 WASHINGTON NCD981015803 NCD981015746 NONCD0001632 NCD000813592 NONCD0001985	CAROLINA TELEPHONE-WARREN COUN CSX RAILWAY, NORLINA TO LITTLETON CAROLINA ALUMINUM STATE RD 1126 DUMP CAROLINA ALUMINUM/HERBERT TAYLOR DOWNING RESIDENCE GA-PACIFIC CORP/HDWD SAW LEBANON CHEMICAL CORPORATION	US HWY 158 RR TRACK NORLINA TO LITTLETON SR 1126 1.7 MILES SOUTH O SR 1125 511 MONROE STREET PLYWOOD DR 1665 HIGHWAY 64 EAST	WARRENTON CRESWELL ROPER PLYMOUTH PLYMOUTH PLYMOUTH	Eval. Pending Eval. Pending NFA SPL Eval. Pending SPL SPL SPL
NONCD0002363 NONCD0001449 NONCD0002830 WASHINGTON NCD981015803 NCD981015746 NONCD0001632 NCD000813592 NONCD0001985 NCD000605055	CAROLINA TELEPHONE-WARREN COUN CSX RAILWAY, NORLINA TO LITTLETON CAROLINA ALUMINUM STATE RD 1126 DUMP CAROLINA ALUMINUM/HERBERT TAYLOR DOWNING RESIDENCE GA-PACIFIC CORP/HDWD SAW LEBANON CHEMICAL CORPORATION PLYMOUTH SHOPPING CENTER	US HWY 158 RR TRACK NORLINA TO LITTLETON SR 1126 1.7 MILES SOUTH O SR 1125 511 MONROE STREET PLYWOOD DR 1665 HIGHWAY 64 EAST HIGHWAY 64 & 32	WARRENTON CRESWELL ROPER PLYMOUTH PLYMOUTH PLYMOUTH PLYMOUTH PLYMOUTH	Eval. Pending Eval. Pending NFA SPL Eval. Pending SPL SPL SPL SPL SPL SPL SPL SPL
NONCD0002363 NONCD0001449 NONCD0002830 WASHINGTON NCD981015803 NCD981015746 NONCD0001632 NCD000813592 NONCD0001985 NCD000605055 NCD075570820 WATAUGA	CAROLINA TELEPHONE-WARREN COUN CSX RAILWAY, NORLINA TO LITTLETON CAROLINA ALUMINUM STATE RD 1126 DUMP CAROLINA ALUMINUM/HERBERT TAYLOR DOWNING RESIDENCE GA-PACIFIC CORP/HDWD SAW LEBANON CHEMICAL CORPORATION PLYMOUTH SHOPPING CENTER PLYMOUTH WOOD TREATING COMPANY	US HWY 158 RR TRACK NORLINA TO LITTLETON SR 1126 1.7 MILES SOUTH O SR 1125 511 MONROE STREET PLYWOOD DR 1665 HIGHWAY 64 EAST HIGHWAY 64 & 32	WARRENTON CRESWELL ROPER PLYMOUTH PLYMOUTH PLYMOUTH PLYMOUTH PLYMOUTH	Eval. Pending Eval. Pending NFA SPL Eval. Pending SPL SPL SPL SPL SPL SPL SPL SPL
NONCD0002363 NONCD0001449 NONCD0002830 WASHINGTON NCD981015803 NCD981015746 NONCD0001632 NCD000813592 NONCD0001985 NCD000605055 NCD000605055 NCD075570820 WATAUGA NONCD0001088	CAROLINA TELEPHONE-WARREN COUN CSX RAILWAY, NORLINA TO LITTLETON CAROLINA ALUMINUM STATE RD 1126 DUMP CAROLINA ALUMINUM/HERBERT TAYLOR DOWNING RESIDENCE GA-PACIFIC CORP/HDWD SAW LEBANON CHEMICAL CORPORATION PLYMOUTH SHOPPING CENTER PLYMOUTH WOOD TREATING COMPANY BOONE KAWASAKI POLARIS (FRMR)	US HWY 158 RR TRACK NORLINA TO LITTLETON SR 1126 1.7 MILES SOUTH O SR 1125 511 MONROE STREET PLYWOOD DR 1665 HIGHWAY 64 EAST HIGHWAY 64 & 32 N HWY 45 524 E KING ST	WARRENTON CRESWELL ROPER PLYMOUTH PLYMOUTH PLYMOUTH PLYMOUTH PLYMOUTH PLYMOUTH BOONE	Eval. Pending Eval. Pending NFA SPL Eval. Pending SPL SPL NFA SPL Eval. Pending SPL Eval. Pending
NONCD0002363 NONCD0001449 NONCD0002830 WASHINGTON NCD981015803 NCD981015746 NONCD0001632 NCD000613592 NONCD0001985 NCD000605055 NCD00665055 NCD075570820 WATAUGA NONCD0001088 NONCD0001825	CAROLINA TELEPHONE-WARREN COUN CSX RAILWAY, NORLINA TO LITTLETON CAROLINA ALUMINUM STATE RD 1126 DUMP CAROLINA ALUMINUM/HERBERT TAYLOR DOWNING RESIDENCE GA-PACIFIC CORP/HDWD SAW LEBANON CHEMICAL CORPORATION PLYMOUTH SHOPPING CENTER PLYMOUTH WOOD TREATING COMPANY BOONE KAWASAKI POLARIS (FRMR) HARMON RESIDENCE, LARRY	US HWY 158 RR TRACK NORLINA TO LITTLETON SR 1126 1.7 MILES SOUTH O SR 1125 511 MONROE STREET PLYWOOD DR 1665 HIGHWAY 64 EAST HIGHWAY 64 & 32 N HWY 45 524 E KING ST 5195 OLD HIGHWAY 321	WARRENTON CRESWELL ROPER PLYMOUTH PLYMOUTH PLYMOUTH PLYMOUTH PLYMOUTH BOONE SUGAR GROVE	Eval. Pending Eval. Pending NFA SPL Eval. Pending SPL SPL NFA SPL Eval. Pending Eval. Pending
NONCD0002363 NONCD0001449 NONCD0002830 WASHINGTON NCD981015803 NCD981015746 NONCD0001632 NCD000813592 NONCD0001985 NCD000605055 NCD0075570820 WATAUGA NONCD0001088 NONCD0001825 NONCD0001907	CAROLINA TELEPHONE-WARREN COUN CSX RAILWAY, NORLINA TO LITTLETON CAROLINA ALUMINUM STATE RD 1126 DUMP CAROLINA ALUMINUM/HERBERT TAYLOR DOWNING RESIDENCE GA-PACIFIC CORP/HDWD SAW LEBANON CHEMICAL CORPORATION PLYMOUTH SHOPPING CENTER PLYMOUTH WOOD TREATING COMPANY BOONE KAWASAKI POLARIS (FRMR) HARMON RESIDENCE, LARRY INTERNATIONAL RESISTIVE CORP.	US HWY 158 RR TRACK NORLINA TO LITTLETON SR 1126 1.7 MILES SOUTH O SR 1125 511 MONROE STREET PLYWOOD DR 1665 HIGHWAY 64 EAST HIGHWAY 64 & 32 N HWY 45 524 E KING ST 5195 OLD HIGHWAY 321 736 GREENWAY RD.	WARRENTON CRESWELL ROPER PLYMOUTH PLYMOUTH PLYMOUTH PLYMOUTH PLYMOUTH BOONE SUGAR GROVE BOONE	Eval. Pending Eval. Pending NFA SPL Eval. Pending SPL SPL NFA SPL Eval. Pending SPL Eval. Pending SPL Eval. Pending
NONCD0002363 NONCD0001449 NONCD0002830 WASHINGTON NCD981015803 NCD981015746 NONCD0001632 NCD000813592 NCD000605055 NCD000605055 NCD075570820 WATAUGA NONCD0001088 NONCD0001825 NONCD0001825 NONCD0001907 NCD986228757	CAROLINA TELEPHONE-WARREN COUN CSX RAILWAY, NORLINA TO LITTLETON CAROLINA ALUMINUM STATE RD 1126 DUMP CAROLINA ALUMINUM/HERBERT TAYLOR DOWNING RESIDENCE GA-PACIFIC CORP/HDWD SAW LEBANON CHEMICAL CORPORATION PLYMOUTH SHOPPING CENTER PLYMOUTH WOOD TREATING COMPANY BOONE KAWASAKI POLARIS (FRMR) HARMON RESIDENCE, LARRY INTERNATIONAL RESISTIVE CORP. KAPLAN ETHYL ETHER DRUMS	US HWY 158 RR TRACK NORLINA TO LITTLETON SR 1126 1.7 MILES SOUTH O SR 1125 511 MONROE STREET PLYWOOD DR 1665 HIGHWAY 64 EAST HIGHWAY 64 & 32 N HWY 45 524 E KING ST 5195 OLD HIGHWAY 321 736 GREENWAY RD. 1410 BEECH MOUNTAIN PKWY.	WARRENTON CRESWELL ROPER PLYMOUTH PLYMOUTH PLYMOUTH PLYMOUTH PLYMOUTH BOONE SUGAR GROVE BOONE BEECH MOUNTAIN	Eval. Pending Eval. Pending NFA SPL Eval. Pending SPL SPL NFA SPL Eval. Pending Eval. Pending Eval. Pending Eval. Pending
NONCD0002363 NONCD0001449 NONCD0002830 WASHINGTON NCD981015803 NCD981015746 NONCD0001632 NCD000813592 NONCD0001985 NCD000605055 NCD075570820 WATAUGA NONCD0001088 NONCD0001825 NONCD0001825 NONCD0001907 NCD986228757 NONCD0001095	CAROLINA TELEPHONE-WARREN COUN CSX RAILWAY, NORLINA TO LITTLETON CAROLINA ALUMINUM STATE RD 1126 DUMP CAROLINA ALUMINUM/HERBERT TAYLOR DOWNING RESIDENCE GA-PACIFIC CORPHDWD SAW LEBANON CHEMICAL CORPORATION PLYMOUTH SHOPPING CENTER PLYMOUTH WOOD TREATING COMPANY BOONE KAWASAKI POLARIS (FRMR) HARMON RESIDENCE, LARRY INTERNATIONAL RESISTIVE CORP. KAPLAN ETHYL ETHER DRUMS MOSES CONE MEMORIAL PARK	US HWY 158 RR TRACK NORLINA TO LITTLETON SR 1126 1.7 MILES SOUTH O SR 1125 511 MONROE STREET PLYWOOD DR 1665 HIGHWAY 64 EAST HIGHWAY 64 & 32 N HWY 45 524 E KING ST 5195 OLD HIGHWAY 321 736 GREENWAY RD. 1410 BEECH MOUNTAIN PKWY. BLUE RIDGE PKWY	WARRENTON CRESWELL ROPER PLYMOUTH PLYMOUTH PLYMOUTH PLYMOUTH PLYMOUTH BOONE SUGAR GROVE BOONE BEECH MOUNTAIN BLOWING ROCK	Eval. Pending Eval. Pending NFA SPL Eval. Pending SPL SPL NFA SPL Eval. Pending
NONCD0002363 NONCD0001449 NONCD0001449 NONCD0002830 WASHINGTON NCD981015803 NCD981015746 NONCD0001632 NCD00813392 NONCD0001985 NCD000605055 NCD075570820 WATAUGA NONCD0001088 NONCD0001825 NONCD0001825 NONCD0001907 NCD986228757 NONCD0001095 NONCD0001086	CAROLINA TELEPHONE-WARREN COUN CSX RAILWAY, NORLINA TO LITTLETON CAROLINA ALUMINUM STATE RD 1126 DUMP CAROLINA ALUMINUM/HERBERT TAYLOR DOWNING RESIDENCE GA-PACIFIC CORP/HDWD SAW LEBANON CHEMICAL CORPORATION PLYMOUTH SHOPPING CENTER PLYMOUTH WOOD TREATING COMPANY BOONE KAWASAKI POLARIS (FRMR) HARMON RESIDENCE, LARRY INTERNATIONAL RESISTIVE CORP. KAPLAN ETHYL ETHER DRUMS MOSES CONE MEMORIAL PARK NAPA AUTO REPAIR-TODD GREENE PROPERTY	US HWY 158 RR TRACK NORLINA TO LITTLETON SR 1126 1.7 MILES SOUTH O SR 1125 511 MONROE STREET PLYWOOD DR 1665 HIGHWAY 64 EAST HIGHWAY 64 & 32 N HWY 45 524 E KING ST 5195 OLD HIGHWAY 321 736 GREENWAY RD. 1410 BEECH MOUNTAIN PKWY. BLUE RIDGE PKWY 578 E KING ST	WARRENTON CRESWELL ROPER PLYMOUTH PLYMOUTH PLYMOUTH PLYMOUTH PLYMOUTH BOONE SUGAR GROVE BOONE BEECH MOUNTAIN BLOWING ROCK BOONE	Eval. Pending Eval. Pending NFA SPL SPL SPL NFA SPL Eval. Pending SPL Voluntary (AA) NFA SPL Eval. Pending
NONCD0002363 NONCD0001449 NONCD0001449 NONCD0002830 WASHINGTON NCD981015803 NCD981015746 NONCD0001632 NCD00813592 NONCD0001985 NCD00605055 NCD075570820 WATAUGA NONCD0001825 NONCD0001825 NONCD0001825 NONCD0001907 NCD986228757 NONCD0001095 NONCD0001086 NONCD0001086 NONCD0001086	CAROLINA TELEPHONE-WARREN COUN CSX RAILWAY, NORLINA TO LITTLETON CAROLINA ALUMINUM STATE RD 1126 DUMP CAROLINA ALUMINUM/HERBERT TAYLOR DOWNING RESIDENCE GA-PACIFIC CORP/HDWD SAW LEBANON CHEMICAL CORPORATION PLYMOUTH SHOPPING CENTER PLYMOUTH WOOD TREATING COMPANY BOONE KAWASAKI POLARIS (FRMR) HARMON RESIDENCE, LARRY INTERNATIONAL RESISTIVE CORP. KAPLAN ETHYL ETHER DRUMS MOSES CONE MEMORIAL PARK NAPA AUTO REPAIR-TODD GREENE PROPERTY NCDOT - SITE #38 BROWN BROTHERS ASPHALT	US HWY 158 RR TRACK NORLINA TO LITTLETON SR 1126 1.7 MILES SOUTH O SR 1125 511 MONROE STREET PLYWOOD DR 1665 HIGHWAY 64 EAST HIGHWAY 64 & 32 N HWY 45 524 E KING ST 5195 OLD HIGHWAY 321 736 GREENWAY RD. 1410 BEECH MOUNTAIN PKWY. BLUE RIDGE PKWY 578 E KING ST HWY 105	WARRENTON CRESWELL ROPER PLYMOUTH PLYMOUTH PLYMOUTH PLYMOUTH PLYMOUTH BOONE SUGAR GROVE BOONE BEECH MOUNTAD BLOWING ROCK BOONE BOONE BOONE	Eval. Pending Eval. Pending NFA SPL Eval. Pending SPL SPL NFA SPL Eval. Pending
NONCD0002363 NONCD0001449 NONCD0001449 NONCD0002830 WASHINGTON NCD981015803 NCD981015746 NONCD0001632 NCD000813592 NONCD0001985 NCD000605055 NCD075570820 WATAUGA NONCD0001825 NONCD0001825 NONCD0001907 NCD986228757 NONCD0001095 NONCD0001095 NONCD0001086 NONCD0001112	CAROLINA TELEPHONE-WARREN COUN CSX RAILWAY, NORLINA TO LITTLETON CAROLINA ALUMINUM STATE RD 1126 DUMP CAROLINA ALUMINUM/HERBERT TAYLOR DOWNING RESIDENCE GA-PACIFIC CORP/HDWD SAW LEBANON CHEMICAL CORPORATION PLYMOUTH SHOPPING CENTER PLYMOUTH WOOD TREATING COMPANY BOONE KAWASAKI POLARIS (FRMR) HARMON RESIDENCE, LARRY INTERNATIONAL RESISTIVE CORP. KAPLAN ETHYL ETHER DRUMS MOSES CONE MEMORIAL PARK NAPA AUTO REPAIR-TODD GREENE PROPERTY NCDOT - SITE #38 BROWN BROTHERS ASPHALT OLD JOHN'S RIVER ROAD DUMP	US HWY 158 RR TRACK NORLINA TO LITTLETON SR 1126 1.7 MILES SOUTH O SR 1125 511 MONROE STREET PLYWOOD DR 1665 HIGHWAY 64 EAST HIGHWAY 64 & 32 N HWY 45 524 E KING ST 5195 OLD HIGHWAY 321 736 GREENWAY RD. 1410 BEECH MOUNTAIN PKWY. BLUE RIDGE PKWY 578 E KING ST HWY 105 MILE MARKER 296.1, BR PKWY	WARRENTON CRESWELL ROPER PLYMOUTH PLYMOUTH PLYMOUTH PLYMOUTH PLYMOUTH BOONE SUGAR GROVE BOONE BEECH MOUNTAD BLOWING ROCK BOONE BOONE BOONE BOONE BOONE BOONE	Eval. Pending Eval. Pending NFA SPL Eval. Pending SPL SPL NFA SPL Eval. Pending Eval. Pending Eval. Pending Eval. Pending Eval. Pending Voluntary (AA) NFA SPL Eval. Pending Eval. Pending Eval. Pending Eval. Pending
NONCD0002363 NONCD0001449 NONCD0001449 NONCD0002830 WASHINGTON NCD981015803 NCD981015746 NONCD0001632 NCD000813592 NONCD0001985 NCD0075570820 WATAUGA NONCD0001088 NONCD0001825 NONCD0001825 NONCD0001907 NCD986228757 NONCD0001095 NONCD0001086 NONCD0001086 NONCD0001112 NONCD0001112	CAROLINA TELEPHONE-WARREN COUN CSX RAILWAY, NORLINA TO LITTLETON CAROLINA ALUMINUM STATE RD 1126 DUMP CAROLINA ALUMINUM/HERBERT TAYLOR DOWNING RESIDENCE GA-PACIFIC CORP/HDWD SAW LEBANON CHEMICAL CORPORATION PLYMOUTH SHOPPING CENTER PLYMOUTH WOOD TREATING COMPANY BOONE KAWASAKI POLARIS (FRMR) HARMON RESIDENCE, LARRY INTERNATIONAL RESISTIVE CORP. KAPLAN ETHYL ETHER DRUMS MOSES CONE MEMORIAL PARK NAPA AUTO REPAIR-TODD GREENE PROPERTY NCDOT - SITE #38 BROWN BROTHERS ASPHALT OLD JOHN'S RIVER ROAD DUMP PANTRY 141	US HWY 158 RR TRACK NORLINA TO LITTLETON SR 1126 1.7 MILES SOUTH O SR 1125 511 MONROE STREET PLYWOOD DR 1665 HIGHWAY 64 EAST HIGHWAY 64 & 32 N HWY 45 524 E KING ST 5195 OLD HIGHWAY 321 736 GREENWAY RD. 1410 BEECH MOUNTAIN PKWY. BLUE RIDGE PKWY 578 E KING ST HWY 105 MILE MARKER 296.1, BR PKWY 771 BLOWING ROCK RD	WARRENTON CRESWELL ROPER PLYMOUTH PLYMOUTH PLYMOUTH PLYMOUTH PLYMOUTH BOONE SUGAR GROVE BOONE BEECH MOUNTAD BLOWING ROCK BOONE	Eval. Pending Eval. Pending NFA SPL Eval. Pending SPL NFA SPL Eval. Pending Eval. Pending Eval. Pending Eval. Pending Eval. Pending Voluntary (AA) INFA SPL Eval. Pending Eval. Pending Eval. Pending Eval. Pending Eval. Pending Eval. Pending
NONCD0002363 NONCD0001449 NONCD0001449 NONCD0002830 WASHINGTON NCD981015803 NCD981015746 NONCD0001632 NCD00013592 NONCD0001985 NCD005555 NCD075570820 WATAUGA NONCD0001088 NONCD0001825 NONCD0001825 NONCD0001907 NCD986228757 NONCD0001907 NCD986228757 NONCD0001086 NONCD0001086 NONCD0001112 NONCD0001112 NONCD000130 NONCD000130 NONCD000130	CAROLINA TELEPHONE-WARREN COUN CSX RAILWAY, NORLINA TO LITTLETON CAROLINA ALUMINUM STATE RD 1126 DUMP CAROLINA ALUMINUM/HERBERT TAYLOR DOWNING RESIDENCE GA-PACIFIC CORPHDWD SAW LEBANON CHEMICAL CORPORATION PLYMOUTH SHOPPING CENTER PLYMOUTH WOOD TREATING COMPANY BOONE KAWASAKI POLARIS (FRMR) HARMON RESIDENCE, LARRY INTERNATIONAL RESISTIVE CORP. KAPLAN ETHYL ETHER DRUMS MOSES CONE MEMORIAL PARK NAPA AUTO REPAIR-TODD GREENE PROPERTY NCDOT - SITE #38 BROWN BROTHERS ASPHALT OLD JOHN'S RIVER ROAD DUMP PANTRY 141 RANDALL HONEYCUTT	US HWY 158 RR TRACK NORLINA TO LITTLETON SR 1126 1.7 MILES SOUTH O SR 1125 511 MONROE STREET PLYWOOD DR 1665 HIGHWAY 64 EAST HIGHWAY 64 & 32 N HWY 45 524 E KING ST 5195 OLD HIGHWAY 321 736 GREENWAY RD. 1410 BEECH MOUNTAIN PKWY. BLUE RIDGE PKWY 578 E KING ST HWY 105 MILE MARKER 296.1, BR PKWY 771 BLOWING ROCK RD 1045 HUNTING HILLS LANE	WARRENTON CRESWELL ROPER PLYMOUTH PLYMOUTH PLYMOUTH PLYMOUTH PLYMOUTH BOONE SUGAR GROVE BOONE BEECH MOUNTAIN BLOWING ROCK BOONE BOONE BOONE BOONE BOONE BOONE BOONE BLOWING ROCK BOONE BOONE BOONE BOONE	Eval. Pending Eval. Pending NFA SPL Eval. Pending SPL SPL NFA SPL Eval. Pending Eval. Pending Eval. Pending Eval. Pending Eval. Pending NFA SPL Eval. Pending SPL Eval. Pending Eval. Pending NFA Eval. Pending Eval. Pending
NONCD0002363 NONCD0001449 NONCD0001449 NONCD0002830 WASHINGTON NCD981015803 NCD981015746 NONCD0001632 NCD00013592 NONCD0001985 NCD005555 NCD075570820 WATAUGA NONCD0001088 NONCD0001825 NONCD0001825 NONCD0001907 NCD986228757 NONCD0001907 NCD986228757 NONCD0001086 NONCD0001086 NONCD0001112 NONCD0001112 NONCD000130 NONCD000130 NONCD000130	CAROLINA TELEPHONE-WARREN COUN CSX RAILWAY, NORLINA TO LITTLETON CAROLINA ALUMINUM STATE RD 1126 DUMP CAROLINA ALUMINUM/HERBERT TAYLOR DOWNING RESIDENCE GA-PACIFIC CORP/HDWD SAW LEBANON CHEMICAL CORPORATION PLYMOUTH SHOPPING CENTER PLYMOUTH WOOD TREATING COMPANY BOONE KAWASAKI POLARIS (FRMR) HARMON RESIDENCE, LARRY INTERNATIONAL RESISTIVE CORP. KAPLAN ETHYL ETHER DRUMS MOSES CONE MEMORIAL PARK NAPA AUTO REPAIR-TODD GREENE PROPERTY NCDOT - SITE #38 BROWN BROTHERS ASPHALT OLD JOHN'S RIVER ROAD DUMP PANTRY 141	US HWY 158 RR TRACK NORLINA TO LITTLETON SR 1126 1.7 MILES SOUTH O SR 1125 511 MONROE STREET PLYWOOD DR 1665 HIGHWAY 64 EAST HIGHWAY 64 & 32 N HWY 45 524 E KING ST 5195 OLD HIGHWAY 321 736 GREENWAY RD. 1410 BEECH MOUNTAIN PKWY. BLUE RIDGE PKWY 578 E KING ST HWY 105 MILE MARKER 296.1, BR PKWY 771 BLOWING ROCK RD	WARRENTON CRESWELL ROPER PLYMOUTH PLYMOUTH PLYMOUTH PLYMOUTH PLYMOUTH BOONE SUGAR GROVE BOONE BEECH MOUNTAD BLOWING ROCK BOONE	Eval. Pending Eval. Pending NFA SPL Eval. Pending SPL NFA SPL Eval. Pending Eval. Pending Eval. Pending Eval. Pending Eval. Pending Voluntary (AA) INFA SPL Eval. Pending Eval. Pending Eval. Pending Eval. Pending Eval. Pending Eval. Pending
NONCD0002363 NONCD0001449 NONCD0001449 NONCD0002830 WASHINGTON NCD981015803 NCD981015746 NONCD0001632 NCD00013592 NONCD0001985 NCD000605055 NCD075570820 WATAUGA NONCD0001088 NONCD0001825 NONCD0001825 NONCD0001907 NCD986228757 NONCD0001997 NCD986228757 NONCD0001086 NONCD0001095 NONCD0001112 NONCD0001112 NONCD0001130 NONCD0001205	CAROLINA TELEPHONE-WARREN COUN CSX RAILWAY, NORLINA TO LITTLETON CAROLINA ALUMINUM STATE RD 1126 DUMP CAROLINA ALUMINUM/HERBERT TAYLOR DOWNING RESIDENCE GA-PACIFIC CORPHDWD SAW LEBANON CHEMICAL CORPORATION PLYMOUTH SHOPPING CENTER PLYMOUTH WOOD TREATING COMPANY BOONE KAWASAKI POLARIS (FRMR) HARMON RESIDENCE, LARRY INTERNATIONAL RESISTIVE CORP. KAPLAN ETHYL ETHER DRUMS MOSES CONE MEMORIAL PARK NAPA AUTO REPAIR-TODD GREENE PROPERTY NCDOT - SITE #38 BROWN BROTHERS ASPHALT OLD JOHN'S RIVER ROAD DUMP PANTRY 141 RANDALL HONEYCUTT	US HWY 158 RR TRACK NORLINA TO LITTLETON SR 1126 1.7 MILES SOUTH O SR 1125 511 MONROE STREET PLYWOOD DR 1665 HIGHWAY 64 EAST HIGHWAY 64 & 32 N HWY 45 524 E KING ST 5195 OLD HIGHWAY 321 736 GREENWAY RD. 1410 BEECH MOUNTAIN PKWY. BLUE RIDGE PKWY 578 E KING ST HWY 105 MILE MARKER 296.1, BR PKWY 771 BLOWING ROCK RD 1045 HUNTING HILLS LANE	WARRENTON CRESWELL ROPER PLYMOUTH PLYMOUTH PLYMOUTH PLYMOUTH PLYMOUTH BOONE SUGAR GROVE BOONE BEECH MOUNTAIN BLOWING ROCK BOONE BOONE BOONE BOONE BOONE BOONE BOONE BLOWING ROCK BOONE BOONE BOONE BOONE	Eval. Pending Eval. Pending NFA SPL Eval. Pending SPL SPL NFA SPL Eval. Pending Eval. Pending Eval. Pending Eval. Pending Eval. Pending NFA SPL Eval. Pending Eval. Pending NFA Eval. Pending Eval. Pending Eval. Pending Eval. Pending
NONCD0002363 NONCD0001449 NONCD0001449 NONCD0002830 WASHINGTON NCD981015803 NCD981015746 NONCD0001632 NCD00013592 NONCD0001985 NCD000605055 NCD075570820 WATAUGA NONCD0001088 NONCD0001825 NONCD0001825 NONCD0001907 NCD986228757 NONCD0001995 NONCD0001095 NONCD0001095 NONCD0001112 NONCD0001112 NONCD0001130 NONCD0001205 NONCD0001205 NONCD0001305	CAROLINA TELEPHONE-WARREN COUN CSX RAILWAY, NORLINA TO LITTLETON CAROLINA ALUMINUM STATE RD 1126 DUMP CAROLINA ALUMINUM/HERBERT TAYLOR DOWNING RESIDENCE GA-PACIFIC CORPHDWD SAW LEBANON CHEMICAL CORPORATION PLYMOUTH SHOPPING CENTER PLYMOUTH WOOD TREATING COMPANY BOONE KAWASAKI POLARIS (FRMR) HARMON RESIDENCE, LARRY INTERNATIONAL RESISTIVE CORP. KAPLAN ETHYL ETHER DRUMS MOSES CONE MEMORIAL PARK NAPA AUTO REPAIR-TODD GREENE PROPERTY NCDOT - SITE #38 BROWN BROTHERS ASPHALT OLD JOHN'S RIVER ROAD DUMP PANTRY 141 RANDALL HONEYCUTT TOYOTA OF BOONE	US HWY 158 RR TRACK NORLINA TO LITTLETON SR 1126 1.7 MILES SOUTH O SR 1125 511 MONROE STREET PLYWOOD DR 1665 HIGHWAY 64 EAST HIGHWAY 64 & 32 N HWY 45 524 E KING ST 5195 OLD HIGHWAY 321 736 GREENWAY RD. 1410 BEECH MOUNTAIN PKWY. BLUE RIDGE PKWY 578 E KING ST HWY 105 MILE MARKER 296.1, BR PKWY 771 BLOWING ROCK RD 1045 HUNTING HILLS LANE 665 E KING ST	WARRENTON CRESWELL ROPER PLYMOUTH PLYMOUTH PLYMOUTH PLYMOUTH PLYMOUTH BOONE SUGAR GROVE BOONE BEECH MOUNTAIN BLOWING ROCK BOONE	Eval. Pending Eval. Pending NFA SPL SPL SPL NFA SPL Eval. Pending Eval. Pending Eval. Pending Eval. Pending Eval. Pending Voluntary (AA) NNFA SPL Eval. Pending
NONCD0002363 NONCD0001449 NONCD0001449 NONCD0002830 WASHINGTON NCD981015803 NCD981015746 NONCD0001632 NCD00013592 NONCD0001985 NCD000605055 NCD075570820 WATAUGA NONCD0001088 NONCD0001825 NONCD0001825 NONCD0001907 NCD986228757 NONCD0001995 NONCD0001095 NONCD0001095 NONCD0001112 NONCD0001112 NONCD0001130 NONCD0001205 NONCD0001205 NONCD0001305	CAROLINA TELEPHONE-WARREN COUN CSX RAILWAY, NORLINA TO LITTLETON CAROLINA ALUMINUM STATE RD 1126 DUMP CAROLINA ALUMINUM/HERBERT TAYLOR DOWNING RESIDENCE GA-PACIFIC CORPHDWD SAW LEBANON CHEMICAL CORPORATION PLYMOUTH SHOPPING CENTER PLYMOUTH WOOD TREATING COMPANY BOONE KAWASAKI POLARIS (FRMR) HARMON RESIDENCE, LARRY INTERNATIONAL RESISTIVE CORP. KAPLAN ETHYL ETHER DRUMS MOSES CONE MEMORIAL PARK NAPA AUTO REPAIR-TODD GREENE PROPERTY NCDOT - SITE #38 BROWN BROTHERS ASPHALT OLD JOHN'S RIVER ROAD DUMP PANTRY 141 RANDALL HONEYCUTT TOYOTA OF BOONE VERMONT AMERICAN	US HWY 158 RR TRACK NORLINA TO LITTLETON SR 1126 1.7 MILES SOUTH O SR 1125 511 MONROE STREET PLYWOOD DR 1665 HIGHWAY 64 EAST HIGHWAY 64 & 32 N HWY 45 524 E KING ST 5195 OLD HIGHWAY 321 736 GREENWAY RD. 1410 BEECH MOUNTAIN PKWY. BLUE RIDGE PKWY 578 E KING ST HWY 105 MILE MARKER 296.1, BR PKWY 771 BLOWING ROCK RD 1045 HUNTING HILLS LANE 665 E KING ST	WARRENTON CRESWELL ROPER PLYMOUTH PLYMOUTH PLYMOUTH PLYMOUTH PLYMOUTH BOONE SUGAR GROVE BOONE BEECH MOUNTAD BLOWING ROCK BOONE BOONE BLOWING ROCK BOONE	Eval. Pending Eval. Pending NFA SPL SPL SPL NFA SPL Eval. Pending Eval. Pending Eval. Pending Eval. Pending Eval. Pending Voluntary (AA) NNFA SPL Eval. Pending
NONCD0002363 NONCD0001449 NONCD0001449 NONCD0002830 WASHINGTON NCD981015803 NCD981015746 NONCD0001632 NCD000813592 NONCD0001985 NCD000605055 NCD075570820 WATAUGA NONCD0001825 NONCD0001825 NONCD0001825 NONCD0001907 NCD986228757 NONCD0001907 NCD986228757 NONCD0001095 NONCD0001095 NONCD0001112 NONCD0001112 NONCD0001112 NONCD0001205 NONCD0001205 NONCD0001205 NONCD0001139 NONCD0001139 NONCD0001131 WAYNE	CAROLINA TELEPHONE-WARREN COUN CSX RAILWAY, NORLINA TO LITTLETON CAROLINA ALUMINUM STATE RD 1126 DUMP CAROLINA ALUMINUM/HERBERT TAYLOR DOWNING RESIDENCE GA-PACIFIC CORP/HDWD SAW LEBANON CHEMICAL CORPORATION PLYMOUTH SHOPPING CENTER PLYMOUTH WOOD TREATING COMPANY BOONE KAWASAKI POLARIS (FRMR) HARMON RESIDENCE, LARRY INTERNATIONAL RESISTIVE CORP. KAPLAN ETHYL ETHER DRUMS MOSES CONE MEMORIAL PARK NAPA AUTO REPAIR-TODD GREENE PROPERTY NCDOT - SITE #38 BROWN BROTHERS ASPHALT OLD JOHN'S RIVER ROAD DUMP PANTRY 141 RANDALL HONEYCUTT TOYOTA OF BOONE VERMONT AMERICAN VERMONT AMERICAN VERMONT AMERICAN VERMONT AMERICAN	US HWY 158 RR TRACK NORLINA TO LITTLETON SR 1126 1.7 MILES SOUTH O SR 1125 511 MONROE STREET PLYWOOD DR 1665 HIGHWAY 64 EAST HIGHWAY 64 & 32 N HWY 45 524 E KING ST 5195 OLD HIGHWAY 321 736 GREENWAY RD. 1410 BEECH MOUNTAIN PKWY. BLUE RIDGE PKWY 578 E KING ST HWY 105 MILE MARKER 296.1, BR PKWY 771 BLOWING ROCK RD 1045 HUNTING HILLS LANE 665 E KING ST STATE FARM RD	WARRENTON CRESWELL ROPER PLYMOUTH PLYMOUTH PLYMOUTH PLYMOUTH PLYMOUTH BOONE SUGAR GROVE BOONE BEECH MOUNTAIN BLOWING ROCK BOONE	Eval. Pending Eval. Pending NFA SPL Eval. Pending SPL SPL NFA SPL Eval. Pending
NONCD0002363 NONCD0001449 NONCD0002830 WASHINGTON NCD981015803 NCD981015746 NONCD0001632 NCD00013592 NONCD0001985 NCD000605055 NCD075570820 WATAUGA NONCD0001825 NONCD0001825 NONCD0001907 NCD986228757 NONCD0001907 NCD986228757 NONCD0001086 NONCD0001086 NONCD0001112 NONCD0001112 NONCD0001112 NONCD0001130 NONCD000139 NONCD0001139 NONCD0001013 WAYNE NCD045924339	CAROLINA TELEPHONE-WARREN COUN CSX RAILWAY, NORLINA TO LITTLETON CAROLINA ALUMINUM STATE RD 1126 DUMP CAROLINA ALUMINUM/HERBERT TAYLOR DOWNING RESIDENCE GA-PACIFIC CORP/HDWD SAW LEBANON CHEMICAL CORPORATION PLYMOUTH SHOPPING CENTER PLYMOUTH WOOD TREATING COMPANY BOONE KAWASAKI POLARIS (FRMR) HARMON RESIDENCE, LARRY INTERNATIONAL RESISTIVE CORP. KAPLAN ETHYL ETHER DRUMS MOSES CONE MEMORIAL PARK NAPA AUTO REPAIR-TODD GREENE PROPERTY NCDOT - SITE #38 BROWN BROTHERS ASPHALT OLD JOHN'S RIVER ROAD DUMP PANTRY 141 RANDALL HONEYCUTT TOYOTA OF BOONE VERMONT AMERICAN VERMONT AMERICAN VERMONT AMERICAN CORPORATION	US HWY 158 RR TRACK NORLINA TO LITTLETON SR 1126 1.7 MILES SOUTH O SR 1125 511 MONROE STREET PLYWOOD DR 1665 HIGHWAY 64 EAST HIGHWAY 64 & 32 N HWY 45 524 E KING ST 5195 OLD HIGHWAY 321 736 GREENWAY RD. 1410 BEECH MOUNTAIN PKWY. BLUE RIDGE PKWY 578 E KING ST HWY 105 MILE MARKER 296.1, BR PKWY 771 BLOWING ROCK RD 1045 HUNTING HILLS LANE 665 E KING ST STATE FARM RD HWY 117	WARRENTON CRESWELL ROPER PLYMOUTH PLYMOUTH PLYMOUTH PLYMOUTH PLYMOUTH BOONE SUGAR GROVE BOONE	Eval. Pending Eval. Pending NFA SPL Eval. Pending SPL SPL NFA SPL Eval. Pending
NONCD0002363 NONCD0001449 NONCD0001449 NONCD0002830 WASHINGTON NCD981015803 NCD981015746 NONCD0001632 NCD000813592 NONCD0001985 NCD005557 NCD005555 NCD005557 NCD005555 NCD005557 NCD005557 NCD0075570820 WATAUGA NONCD0001088 NONCD0001825 NONCD0001907 NCD986228757 NONCD0001095 NONCD0001095 NONCD0001086 NONCD0001112 NONCD0001112 NONCD0001112 NONCD0001130 NONCD0001030 NONCD0001031 WAYNE NCD045924339 NONCD0003023	CAROLINA TELEPHONE-WARREN COUN CSX RAILWAY, NORLINA TO LITTLETON CAROLINA ALUMINUM STATE RD 1126 DUMP CAROLINA ALUMINUM/HERBERT TAYLOR DOWNING RESIDENCE GA-PACIFIC CORP/HDWD SAW LEBANON CHEMICAL CORPORATION PLYMOUTH SHOPPING CENTER PLYMOUTH WOOD TREATING COMPANY BOONE KAWASAKI POLARIS (FRMR) HARMON RESIDENCE, LARRY INTERNATIONAL RESISTIVE CORP. KAPLAN ETHYL ETHER DRUMS MOSES CONE MEMORIAL PARK NAPA AUTO REPAIR-TODD GREENE PROPERTY NCDOT - SITE #38 BROWN BROTHERS ASPHALT OLD JOHN'S RIVER ROAD DUMP PANTRY 141 RANDALL HONEYCUTT TOYOTA OF BOONE VERMONT AMERICAN VERMONT AMERICAN VERMONT AMERICAN CORPORATION AIRBORO TEXACO (FRMR)	US HWY 158 RR TRACK NORLINA TO LITTLETON SR 1126 1.7 MILES SOUTH O SR 1125 511 MONROE STREET PLYWOOD DR 1665 HIGHWAY 64 EAST HIGHWAY 64 & 32 N HWY 45 524 E KING ST 5195 OLD HIGHWAY 321 736 GREENWAY RD. 1410 BEECH MOUNTAIN PKWY. BLUE RIDGE PKWY 578 E KING ST HWY 105 MILE MARKER 296.1, BR PKWY 771 BLOWING ROCK RD 1045 HUNTING HILLS LANE 665 E KING ST STATE FARM RD HWY 117 1619 S SLOCUMB ST	WARRENTON CRESWELL ROPER PLYMOUTH PLYMOUTH PLYMOUTH PLYMOUTH PLYMOUTH BOONE SUGAR GROVE BOONE BEECH MOUNTAIN BLOWING ROCK BOONE	Eval. Pending Eval. Pending NFA SPL Eval. Pending SPL SPL NFA SPL Eval. Pending Eval. Pending Eval. Pending Eval. Pending Voluntary (AA) UNFA SPL Eval. Pending Eval. Pending Eval. Pending NFA Eval. Pending
NONCD0002363 NONCD0001449 NONCD0001449 NONCD0002830 WASHINGTON NCD981015803 NCD981015746 NONCD0001632 NCD000813592 NONCD0001985 NCD005557 NCD005555 NCD005557 NCD005555 NCD005557 NCD005557 NCD0075570820 WATAUGA NONCD0001088 NONCD0001825 NONCD0001907 NCD986228757 NONCD0001095 NONCD0001095 NONCD0001086 NONCD0001112 NONCD0001112 NONCD0001112 NONCD0001130 NONCD0001030 NONCD0001031 WAYNE NCD045924339 NONCD0003023	CAROLINA TELEPHONE-WARREN COUN CSX RAILWAY, NORLINA TO LITTLETON CAROLINA ALUMINUM STATE RD 1126 DUMP CAROLINA ALUMINUM/HERBERT TAYLOR DOWNING RESIDENCE GA-PACIFIC CORP/HDWD SAW LEBANON CHEMICAL CORPORATION PLYMOUTH SHOPPING CENTER PLYMOUTH WOOD TREATING COMPANY BOONE KAWASAKI POLARIS (FRMR) HARMON RESIDENCE, LARRY INTERNATIONAL RESISTIVE CORP. KAPLAN ETHYL ETHER DRUMS MOSES CONE MEMORIAL PARK NAPA AUTO REPAIR-TODD GREENE PROPERTY NCDOT - SITE #38 BROWN BROTHERS ASPHALT OLD JOHN'S RIVER ROAD DUMP PANTRY 141 RANDALL HONEYCUTT TOYOTA OF BOONE VERMONT AMERICAN VERMONT AMERICAN VERMONT AMERICAN CORPORATION AIRBORO TEXACO (FRMR)	US HWY 158 RR TRACK NORLINA TO LITTLETON SR 1126 1.7 MILES SOUTH O SR 1125 511 MONROE STREET PLYWOOD DR 1665 HIGHWAY 64 EAST HIGHWAY 64 & 32 N HWY 45 524 E KING ST 5195 OLD HIGHWAY 321 736 GREENWAY RD. 1410 BEECH MOUNTAIN PKWY. BLUE RIDGE PKWY 578 E KING ST HWY 105 MILE MARKER 296.1, BR PKWY 771 BLOWING ROCK RD 1045 HUNTING HILLS LANE 665 E KING ST STATE FARM RD HWY 117	WARRENTON CRESWELL ROPER PLYMOUTH PLYMOUTH PLYMOUTH PLYMOUTH PLYMOUTH BOONE SUGAR GROVE BOONE	Eval. Pending Eval. Pending NFA SPL Eval. Pending SPL SPL NFA SPL Eval. Pending

NCN000404504	BEST SAND & GRAVEL MAINT, SHOP	117 BEST SAND AND GRAVEL ROAD	GOLDSBORO	Eval. Pending
NCD000830661	CAROLINA P&L CO. LEE STEAM ELEC	SR 1007	GOLDSBORO	NFA
NONCD0001690	CITY OF GOLDSBORO MAINTENANCE COMPLEX	C1601 N CLINGMAN ST	GOLDSBORO	SPL
NONCD0002598	COOPER BUSSMAN	210 DIXIE TRAIL	GOLDSBORO	NFA
NONCD0001491	COUSINS PERSONAL MINI-STORAGE	723 HWY 117 N BYPASS	GOLDSBORO	SPL
NONCD0001558	DANIELS PROPERTY	200 N MALLORY ST	GOLDSBORO	Eval. Pending
NCD000813683	GA-PACIFIC CORP CHIP-N-SAW	OLD MOUNT OLIVE HIGHWAY	DUDLEY	NFA
NCD000813659	GA-PACIFIC CORP COMPLY	OLD MOUNT OLIVE HIGHWAY	DUDLEY	NFA
NCD003198967	GENERAL ELECTRIC CO/CAROLINA	900 N GEORGE ST	GOLDSBORO	SPL
NCD986197309	GOLDSBORO COAL GAS PLANT#1	VIRGINIA AND VINE STREETS	GOLDSBORO	Voluntary (AA)
NONCD0000043	GOLDSBORO IRON & METAL	801 N JOHN ST	GOLDSBORO	Eval. Pending
NONCD0002891	GOLDSBORO MILLING-MILL #1 & #2	938 MILLERS CHAPEL RD	GOLDSBORO	Voluntary (AA)
NCD039102959	HEVI-DUTY FLECTRIC/GENERAL SIG	2701 HWY 117 S	GOLDSBORO	NFA w/ Restr.
NONCD0003036	HOLCOMBE HERBICIDE FIRE	1717 NC HWY 581	PIKEVILLE	Eval. Pending
NONCD0000018	ICI AMERICAS (FORMER)	703 NOR-AM ROAD	PIKEVILLE	NFA
NCD980557631	LIVEWIRE ELEC CO/CALIFORNIA SPRAY	1004 SOUTH GEORGE STREET	GOLDSBORO	SPL
NONCD0000052	NC CONSOLIDATED HIDE CO.	BRICK ROAD	GOLDSBORO	NFA
NCD024577421	NORTH CAROLINA SALVAGE CO.	HWY 117 SOUTH	GOLDSBORO	SPL
NONCD0001053	PARAMOUNT CHEVROLET	3300 HWY 70 BYPASS EAST	GOLDSBORO	NFA
NONCD0002839	PERRY AUTO/YOUNG RESIDENCE	4172 US 117 SOUTH	DUDLEY	NFA
NCD986188043	PINEWOOD DUMP SITE	302 NEW HOPE ROAD	GOLDSBORO	NFA
NONCD0002795	RD PATE ESTATE	101 E MAIN ST	PIKEVILLE	Eval. Pending
NONCD0002421	ROHR CHEMICAL, INC.	694 SHERIDAN FORREST RD.	GOLDSBORO	Eval. Pending
NCD065295495	TEXFI IMPRESSIONS	401 PATETOWN RD	GOLDSBORO	SPL
NONCD0002646	UNIFIRST CORPORATION (FRMR TEXTILEASE)	800 SOUTH JOHN STREET	GOLDSBORO	Voluntary (AA)
NCN000409779	WAYNE AGRICULTURAL WORKS	700 S JOHN ST	GOLDSBORO	SPL
WILKES				
NONCD0000039	ABITIBI-PRICE CORPORATION	US 268	ROARING RIVER	NFA
NONCD0001254	AMERICAN DREW PLANT 12	1101 WEST D STREET	NORTH WILKESBO	ROEval.Pending
NONCD0001750	ARTHUR LOWE JUNK YARD	1502 RIVER LIBERTY CHURCH GRV	NORTH WILKESBO	ORO NFA
NCD048184451	BURLINGTON HOME CHAIR	HIGHWAY 268	RONDA	SPL
NCD003221462	GARDNER MIRROR CORPORATION	HWY 268 E	NORTH WILKESBO	ORO NFA
NONCD0000050	HWY 268 MIRROR WASTE DUMP	HWY 268	NORTH WILKESBO	ORO NFA w/ Rostr.
NONCD0002474	SINK PROPERTY, CHARLES	VANCE STREET	NORTH WILKESBO	ROEval.Pending
NCD986211274	STONEY FORK CREEK DRUM DUMP SITE	MT. ZION ROAD	DEEP GAP	SPL
NONCD0002719	WILBORN PROPERTY, GARFIELD	2366 RED, WHITE AND BLUE ROAD	ROARING RIVER	Eval. Pending
WILSON				-
NONCD0000038	AYCOCK PROPERTY	SR 1162 & 1103	WILSON	SPL
NONCD0002515	BOYETTE PROPERTY	403 FOREST HILLS RD	WILSON	Eval. Pending
NCD980845119	BUCKHORN PESTICIDES	NC 581 & NC 42	WILSON	SPL
NONCD0002815	CAROLINA CHEMICAL CORP (FORMER)	6600 WARD BLVD	WILSON	SPL
NONCD0001447	CAROLINA TELEPHONE-ELM CITY	105 S RAILROAD ST	ELM CITY	Eval. Pending
NONCD0001554	COX DODGE (FORMER)	1501 LIPSCOMB ROAD	WILSON	SPL
NONCD0001297	CRADY COURT SITE	7769 CRADY CT	STANTONSBURG	NFA
NONCD0001686	ERSHIGS, INC.	300 LAYTON ST.	WILSON	NFA
NCD067191262	FIRESTONE TIRE AND RUBBER COMPANY	HWY 301	WILSON	SPL
NONCD0001735	FOSTER FORBES GLASS	2200 FIRESTONE PARKWAY	WILSON	Eval. Pending
NONCD0001109	FRIENDLY CLEANERS	605 S. PENDER ST	WILSON	SPL
NCD003182805	HACKNEY BROTHERS BODY CO.	HERRING AVE & PENDER ST	WILSON	Eval. Pending
NONCD0000089		A AND THE CO. PLANS C	WILSON	Eval. Pending
	JOHN MORRELL & CO	2401 WILCO BLVD S		
NCD040052854	JOHN MORRELL & CO KAISER AGRICULTURAL CHEMICALS (FRMR)	510 E BARNES ST	WILSON	Eval. Pending
NCD040052854 NONCD0001118 NCD982084113	KAISER AGRICULTURAL CHEMICALS (FRMR) KIDDE TECHNOLOGIES LINAMAR FORGINGS/CAROLINA FORGE	510 E BARNES ST 4200 AIRPORT DR 2401 STATONSBURG RD SOUTHEAST	WILSON WILSON WILSON	Eval. Pending Voluntary (AA) Voluntary (AA)
NCD040052854 NONCD0001118 NCD982084113 NONCD0002023	KAISER AGRICULTURAL CHEMICALS (FRMR) KIDDE TECHNOLOGIES LINAMAR FORGINGS/CAROLINA FORGE M&A AMOCO (STOP & SHOP)	510 E BARNES ST 4200 AIRPORT DR 2401 STATONSBURG RD SOUTHEAST WARD BLVD (U.S. HWY. 301)	WILSON WILSON WILSON WILSON	Eval. Pending Voluntary (AA) Voluntary (AA) Eval. Pending
NCD040052854 NONCD0001118 NCD982084113	KAISER AGRICULTURAL CHEMICALS (FRMR) KIDDE TECHNOLOGIES LINAMAR FORGINGS/CAROLINA FORGE M&A AMOCO (STOP & SHOP) NATIONAL PIN	510 E BARNES ST 4200 AIRPORT DR 2401 STATONSBURG RD SOUTHEAST WARD BLVD (U.S. HWY. 301) SR 1572/7776 CRADY COURT	WILSON WILSON WILSON WILSON SARATOGA	Eval. Pending Voluntary (AA) Voluntary (AA) Eval. Pending NFA
NCD040052854 NONCD0001118 NCD982084113 NONCD0002023 NCD982174492 NONCD0002268	KAISER AGRICULTURAL CHEMICALS (FRMR) KIDDE TECHNOLOGIES LINAMAR FORGINGS/CAROLINA FORGE M&A AMOCO (STOP & SHOP) NATIONAL PIN PARKER HANNIFIN-WILSON	510 E BARNES ST 4200 AIRPORT DR 2401 STATONSBURG RD SOUTHEAST WARD BLVD (U.S. HWY. 301) SR 1572/7776 CRADY COURT 2600 WILCO BLVD.	WILSON WILSON WILSON WILSON SARATOGA WILSON	Eval. Pending Voluntary (AA) Voluntary (AA) Eval. Pending NFA NFA w/ Restr.
NCD040052854 NONCD0001118 NCD982084113 NONCD0002023 NCD982174492 NONCD0002268 NONCD0002128	KAISER AGRICULTURAL CHEMICALS (FRMR) KIDDE TECHNOLOGIES LINAMAR FORGINGS/CAROLINA FORGE M&A AMOCO (STOP & SHOP) NATIONAL PIN PARKER HANNIFIN-WILSON PURINA MILLS	510 E BARNES ST 4200 AIRPORT DR 2401 STATONSBURG RD SOUTHEAST WARD BLVD (U.S. HWY. 301) SR 1572/7776 CRADY COURT 2600 WILCO BLVD. HWY 301 SOUTH	WILSON WILSON WILSON WILSON SARATOGA WILSON WILSON	Eval. Pending Voluntary (AA) Voluntary (AA) Eval. Pending NFA NFA w/ Restr. Voluntary (AA)
NCD040052854 NONCD0001118 NCD982084113 NONCD002023 NCD982174492 NONCD0002268 NONCD0002128 NCD981468960	KAISER AGRICULTURAL CHEMICALS (FRMR) KIDDE TECHNOLOGIES LINAMAR FORGINGS/CAROLINA FORGE M&A AMOCO (STOP & SHOP) NATIONAL PIN PARKER HANNIFIN-WILSON PURINA MILLS ROCK QUARRY FARM DRUM BURIAL	510 E BARNES ST 4200 AIRPORT DR 2401 STATONSBURG RD SOUTHEAST WARD BLVD (U.S. HWY. 301) SR 1572/7776 CRADY COURT 2600 WILCO BLVD. HWY 301 SOUTH 1/3MI SW SR1400/1402 INT	WILSON WILSON WILSON WILSON WILSON SARATOGA WILSON WILSON ELM CITY	Eval. Pending Voluntary (AA) Voluntary (AA) Eval. Pending NFA NFA w/ Restr. Voluntary (AA) NFA
NCD040052854 NONCD0001118 NCD982084113 NONCD0002023 NCD982174492 NONCD0002268 NONCD0002128 NCD981468960 NONCD0002265	KAISER AGRICULTURAL CHEMICALS (FRMR) KIDDE TECHNOLOGIES LINAMAR FORGINGS/CAROLINA FORGE M&A AMOCO (STOP & SHOP) NATIONAL PIN PARKER HANNIFIN-WILSON PURINA MILLS ROCK QUARRY FARM DRUM BURIAL SOUTHERN STATES COOP-WILSON SERVICE	510 E BARNES ST 4200 AIRPORT DR 2401 STATONSBURG RD SOUTHEAST WARD BLVD (U.S. HWY. 301) SR 1572/7776 CRADY COURT 2600 WILCO BLVD. HWY 301 SOUTH 1/3MI SW SR1400/1402 INT 6601 WARD BLVD	WILSON WILSON WILSON WILSON SARATOGA WILSON WILSON ELM CITY WILSON	Eval. Pending Voluntary (AA) Voluntary (AA) Eval. Pending NFA NFA w/ Restr. Voluntary (AA) NFA Eval. Pending
NCD040052854 NONCD0001118 NCD982084113 NONCD0002023 NCD982174492 NONCD0002268 NONCD0002128 NCD981468960 NONCD0002265 NONCD0002528	KAISER AGRICULTURAL CHEMICALS (FRMR) KIDDE TECHNOLOGIES LINAMAR FORGINGS/CAROLINA FORGE M&A AMOCO (STOP & SHOP) NATIONAL PIN PARKER HANNIFIN-WILSON PURINA MILLS ROCK QUARRY FARM DRUM BURIAL SOUTHERN STATES COOP-WILSON SERVICE ST WOOTEN ASPHALT /P-27	510 E BARNES ST 4200 AIRPORT DR 2401 STATONSBURG RD SOUTHEAST WARD BLVD (U.S. HWY. 301) SR 1572/7776 CRADY COURT 2600 WILCO BLVD. HWY 301 SOUTH 1/3MI SW SR1400/1402 INT 6601 WARD BLVD SR 1301 (GREEN POND RD.)	WILSON WILSON WILSON WILSON SARATOGA WILSON WILSON ELM CITY WILSON SIMS	Eval. Pending Voluntary (AA) Voluntary (AA) Eval. Pending NFA NFA w/ Restr. Voluntary (AA) NFA Eval. Pending Eval. Pending
NCD040052854 NONCD0001118 NCD982084113 NONCD0002023 NCD982174492 NONCD0002268 NONCD0002128 NCD981468960 NONCD0002265 NONCD0002528 NCD986166700	KAISER AGRICULTURAL CHEMICALS (FRMR) KIDDE TECHNOLOGIES LINAMAR FORGINGS/CAROLINA FORGE M&A AMOCO (STOP & SHOP) NATIONAL PIN PARKER HANNIFIN-WILSON PURINA MILLS ROCK QUARRY FARM DRUM BURIAL SOUTHERN STATES COOP-WILSON SERVICE ST WOOTEN ASPHALT /P-27 TOISNOT SWAMP	510 E BARNES ST 4200 AIRPORT DR 2401 STATONSBURG RD SOUTHEAST WARD BLVD (U.S. HWY. 301) SR 1572/7776 CRADY COURT 2600 WILCO BLVD. HWY 301 SOUTH 1/3MI SW SR1400/1402 INT 6601 WARD BLVD SR 1301 (GREEN POND RD.) PINE STREET	WILSON WILSON WILSON WILSON SARATOGA WILSON WILSON ELM CITY WILSON SIMS WILSON	Eval. Pending Voluntary (AA) Voluntary (AA) Eval. Pending NFA NFA w/ Restr. Voluntary (AA) NFA Eval. Pending Eval. Pending NFA w/ Restr.
NCD040052854 NONCD0001118 NCD982084113 NONCD0002023 NCD982174492 NONCD0002268 NONCD0002128 NCD981468960 NONCD0002528 NCD980166700 NONCD0001005	KAISER AGRICULTURAL CHEMICALS (FRMR) KIDDE TECHNOLOGIES LINAMAR FORGINGS/CAROLINA FORGE M&A AMOCO (STOP & SHOP) NATIONAL PIN PARKER HANNIFIN-WILSON PURINA MILLS ROCK QUARRY FARM DRUM BURIAL SOUTHERN STATES COOP-WILSON SERVICE ST WOOTEN ASPHALT /P-27 TOISNOT SWAMP TRANSEASTERN CORP.	510 E BARNES ST 4200 AIRPORT DR 2401 STATONSBURG RD SOUTHEAST WARD BLVD (U.S. HWY. 301) SR 1572/7776 CRADY COURT 2600 WILCO BLVD. HWY 301 SOUTH 1/3MI SW SR1400/1402 INT 6601 WARD BLVD SR 1301 (GREEN POND RD.) PINE STREET 509 S LODGE ST	WILSON WILSON WILSON WILSON SARATOGA WILSON WILSON ELM CITY WILSON SIMS WILSON WILSON WILSON WILSON	Eval. Pending Voluntary (AA) Voluntary (AA) Eval. Pending NFA NFA w/ Restr. Voluntary (AA) NFA Eval. Pending Eval. Pending NFA w/ Restr. SPL
NCD040052854 NONCD0001118 NCD982084113 NONCD0002023 NCD982174492 NONCD0002268 NONCD0002128 NCD981468960 NONCD000255 NONCD0002528 NCD986166700 NONCD0001005 NONCD0000081	KAISER AGRICULTURAL CHEMICALS (FRMR) KIDDE TECHNOLOGIES LINAMAR FORGINGS/CAROLINA FORGE M&A AMOCO (STOP & SHOP) NATIONAL PIN PARKER HANNIFIN-WILSON PURINA MILLS ROCK QUARRY FARM DRUM BURIAL SOUTHERN STATES COOP-WILSON SERVICE ST WOOTEN ASPHALT /P-27 TOISNOT SWAMP TRANSEASTERN CORP. TRITON, INC	510 E BARNES ST 4200 AIRPORT DR 2401 STATONSBURG RD SOUTHEAST WARD BLVD (U.S. HWY. 301) SR 1572/7776 CRADY COURT 2600 WILCO BLVD. HWY 301 SOUTH 1/3MI SW SR1400/1402 INT 6601 WARD BLVD SR 1301 (GREEN POND RD.) PINE STREET 509 S LODGE ST 1610 SOUTH WARD BLVD	WILSON WILSON WILSON WILSON WILSON SARATOGA WILSON WILSON ELM CITY WILSON SIMS WILSON WILSON WILSON WILSON WILSON WILSON WILSON	Eval. Pending Voluntary (AA) Voluntary (AA) Eval. Pending NFA NFA w/ Restr. Voluntary (AA) NFA Eval. Pending Eval. Pending NFA w/ Restr. SPL SPL
NCD040052854 NONCD0001118 NCD982084113 NONCD0002023 NCD982174492 NONCD0002268 NONCD0002128 NCD981468960 NONCD0002528 NCD980166700 NONCD0001005	KAISER AGRICULTURAL CHEMICALS (FRMR) KIDDE TECHNOLOGIES LINAMAR FORGINGS/CAROLINA FORGE M&A AMOCO (STOP & SHOP) NATIONAL PIN PARKER HANNIFIN-WILSON PURINA MILLS ROCK QUARRY FARM DRUM BURIAL SOUTHERN STATES COOP-WILSON SERVICE ST WOOTEN ASPHALT /P-27 TOISNOT SWAMP TRANSEASTERN CORP.	510 E BARNES ST 4200 AIRPORT DR 2401 STATONSBURG RD SOUTHEAST WARD BLVD (U.S. HWY. 301) SR 1572/7776 CRADY COURT 2600 WILCO BLVD. HWY 301 SOUTH 1/3MI SW SR1400/1402 INT 6601 WARD BLVD SR 1301 (GREEN POND RD.) PINE STREET 509 S LODGE ST	WILSON WILSON WILSON WILSON SARATOGA WILSON WILSON ELM CITY WILSON SIMS WILSON WILSON WILSON WILSON	Eval. Pending Voluntary (AA) Voluntary (AA) Eval. Pending NFA NFA w/ Restr. Voluntary (AA) NFA Eval. Pending Eval. Pending NFA w/ Restr. SPL
NCD040052854 NONCD0001118 NCD982084113 NONCD0002023 NCD982174492 NONCD0002268 NONCD0002128 NCD981468960 NONCD0002265 NONCD0002528 NCD986166700 NONCD0001005 NONCD0000081 NONCD00002740	KAISER AGRICULTURAL CHEMICALS (FRMR) KIDDE TECHNOLOGIES LINAMAR FORGINGS/CAROLINA FORGE M&A AMOCO (STOP & SHOP) NATIONAL PIN PARKER HANNIFIN-WILSON PURINA MILLS ROCK QUARRY FARM DRUM BURIAL SOUTHERN STATES COOP-WILSON SERVICE ST WOOTEN ASPHALT /P-27 TOISNOT SWAMP TRANSEASTERN CORP. TRITON, INC	510 E BARNES ST 4200 AIRPORT DR 2401 STATONSBURG RD SOUTHEAST WARD BLVD (U.S. HWY. 301) SR 1572/7776 CRADY COURT 2600 WILCO BLVD. HWY 301 SOUTH 1/3MI SW SR1400/1402 INT 6601 WARD BLVD SR 1301 (GREEN POND RD.) PINE STREET 509 S LODGE ST 1610 SOUTH WARD BLVD	WILSON WILSON WILSON WILSON WILSON SARATOGA WILSON WILSON ELM CITY WILSON SIMS WILSON WILSON WILSON WILSON WILSON WILSON WILSON	Eval. Pending Voluntary (AA) Voluntary (AA) Eval. Pending NFA NFA w/ Restr. Voluntary (AA) NFA Eval. Pending Eval. Pending NFA w/ Restr. SPL SPL
NCD040052854 NONCD0001118 NCD982084113 NONCD0002023 NCD982174492 NONCD0002268 NONCD0002128 NCD981468960 NONCD000255 NONCD0002528 NCD986166700 NONCD0001005 NONCD0000081	KAISER AGRICULTURAL CHEMICALS (FRMR) KIDDE TECHNOLOGIES LINAMAR FORGINGS/CAROLINA FORGE M&A AMOCO (STOP & SHOP) NATIONAL PIN PARKER HANNIFIN-WILSON PURINA MILLS ROCK QUARRY FARM DRUM BURIAL SOUTHERN STATES COOP-WILSON SERVICE ST WOOTEN ASPHALT /P-27 TOISNOT SWAMP TRANSEASTERN CORP. TRITON, INC	510 E BARNES ST 4200 AIRPORT DR 2401 STATONSBURG RD SOUTHEAST WARD BLVD (U.S. HWY. 301) SR 1572/7776 CRADY COURT 2600 WILCO BLVD. HWY 301 SOUTH 1/3MI SW SR1400/1402 INT 6601 WARD BLVD SR 1301 (GREEN POND RD.) PINE STREET 509 S LODGE ST 1610 SOUTH WARD BLVD	WILSON WILSON WILSON WILSON WILSON SARATOGA WILSON WILSON ELM CITY WILSON SIMS WILSON WILSON WILSON WILSON WILSON WILSON WILSON	Eval. Pending Voluntary (AA) Voluntary (AA) Eval. Pending NFA NFA w/ Restr. Voluntary (AA) NFA Eval. Pending Eval. Pending NFA w/ Restr. SPL SPL

Eval. Pending — Evaluations Pending NFA — No Further Action

SPL — Sites Priority List NFA w/ Restr. — No Further Action with property-use restrictions

Voluntary (AA) — Voluntary Action Non-Haz Site — Non-hazardous substance site

NONCD0001873	HOWARD STREET WELL	165 HOWARD STREET	BOONVILLE	Eval. Pending
NONCD0003037	PARRISH TIRE	547 WINSTON ROAD	JONESVILLE	Eval. Pending
YANCEY				
NONCD0001305	AVONDALE MILLS/HIGH FIVE	700 WEST MAIN STREET	BURNSVILLE	Eval. Pending
NONCD0000021	CRABTREE MEADOWS DUMP	BLUE RIDGE PKWY MP 340.2		NFA
NCD003158094	GLEN RAVEN MILLS	EAST MAIN STREET	BURNSVILLE	SPL
NONCD0002866	OMC/BOMBARDIER	1 OMC DRIVE	BURNSVILLE	Eval. Pending
NONCD0001004	TIPTON HILL SCHOOL	TIPTON HILL SCHOOL ROAD	BURNSVILLE	NFA

E. Inactive Hazardous Sites Inventory – Pre-Regulatory Landfills

COUNTY: ALAMANCE Site ALAMANCE GARBAGE SERVICE CIVIC CENTER AREA DURHAM ST LDFL ELON COLLEGE LDFL - AMICK RD GIBSONVILLE PROPERTIES GRAHAM DISPOSAL HANOVER RD LDFL MEBANE DUMP OLD CITY OF BURLINGTON SOLID WASTE DISPOSAL PORTER AVENUE LDFL S MEBANE ST LDFL STONE QUARRY RD LDFL Number of Sites: 12	ID NONCD0000102 NONCD0000726 NONCD0000723 NONCD0000730 NONCD0000819 NONCD0000104 NONCD0000722 NONCD0000101 NONCD0000101 NONCD0000106 NONCD0000727 NONCD0000724 NONCD0000721	City BURLINGTON GRAHAM BURLINGTON ELON COLLEGE GIBSONVILLE GRAHAM BURLINGTON MEBANE BURLINGTON GRAHAM BURLINGTON GRAHAM BURLINGTON BURLINGTON BURLINGTON	Street Address FREELAND TRAIL GOLEY STREET DURHAM STREET EXT. AMICK RD ALAMANCE STREET AT COOPER RD (SR 2109) HANOVER RD CORRIGIDOR ROAD ANTHONY ROAD PORTER AVENUE S MEBANE ST STONE QUARRY RD
COUNTY: ALEXANDER Site BETHLEHEM COMMUNITY DUMP OLD ALEXANDER COUNTY LF (SR 1608) ROGERS PROPERTY SANITARY PICK-UP SERVICE TAYLORSVILLE DUMP Number of Sites: 5	ID	City	Street Address
	NONCD0000108	BETHLEHEM	SHILOH CHURCH RD
	NONCD0000111	TAYLORSVILLE	WARREN ACRES LANE
	NCD981021090	HIDDENITE	256 JEFF WALKER LANE
	NONCD0000109	TAYLORSVILLE	46 WARREN RD
	NONCD0000112	TAYLORSVILLE	CARSON CHAPEL RD
COUNTY: ALLEGHANY Site OLD ALLEGHANY COUNTY LF SPARTA REFUSE DISPOSAL Number of Sites: 2	ID	City	Street Address
	NONCD0000113	SPARTA	SOUTHSIDE DR
	NONCD0000114	SPARTA	271 GRANDVIEW AVE
COUNTY: ANSON Site BRONSON SAND & GRAVEL LANDFILL MORVEN DUMP PEACHLAND DUMP POLKTON DUMP W R BONSAL #1 W R BONSAL #2 WADESBORO LANDFILL Number of Sites: 7	ID NONCD0000119 NONCD0000116 NONCD0000118 NONCD0000115 NONCD0000772 NONCD0000774 NONCD0000117	City LILESVILLE MORVEN PEACHLAND POLKTON LILESVILLE LILESVILLE WADESBORO	Street Address CLARK MOUNTAIN ROAD ROSEHAVEN ROAD GERMAN HILL ROAD BILL CURLEE ROAD (SR 1415) HAILEY'S FERRY ROAD HAILEY'S FERRY ROAD MAPLE LANE
COUNTY: ASHE Site ASHE COUNTY LANDFILL Number of Sites: 1	ID	City	Street Address
	NONCD0000120	JEFFERSON	WADE BARE RD
COUNTY: AVERY Site CROSSNORE REFUSE DUMP ELK PARK DUMP GREEN VALLEY DUMP NEWLAND REFUSE DUMP Number of Sites: 4	ID	City	Street Address
	NONCD0000122	CROSSMORE	HORTON RD
	NONCD0000123	ELK PARK	N65-19E
	NONCD0000121	SPRUCE PINE	BRUSHY CREEK RD
	NONCD0000124	NEWLAND	HICKORY NUT GAP

	$\overline{}$	•	т		7	т	_			_	•	_
- 1			H	•		В		_	- 1		ж	

Site	ID	City	Street Address
AURORA DUMP	NONCD0000126	-	SR 1921, 1 MILE EAST OF
BATH DUMP	NONCD0000128	BATH	POSSUM HILL ROAD (SR 1743)
BELHAVEN DUMP	NONCD0000131	BELHAVEN	BUSINESS US 264 AND
CHOCOWINITY DUMP	NONCD0000127	CHOCOWINITY	OLD US 17 HIGHWAY SOUTH
OLD BEAUFORT COUNTY LF	NCD986166734	WASHINGTON	FLANDERS FILTER ROAD
PANTEGO DUMP	NONCD0000130	BELHAVEN	OLD COUNTRY ROAD (SR 1706)
PANTEGO REFUSE DISPOSAL	NONCD0000133	PANTEGO	25179 US HIGHWAY 264 EAST
PUNGO DUMP	NONCD0000132	PANTEGO	NC HIGHWAY 99 NORTH
SUBURBAN SANITATION SERVICE DUMP	NONCD0000125	WASHINGTON	OLD BATH HIGHWAY
TOWN OF WASHINGTON PARK DUMP	NONCD0000135	WASHINGTON	KEYSVILLE CHURCH RD. (SR
WASHINGTON DUMP	NONCD0000129	WASHINGTON	PLYMOUTH STREET
WASHINGTON PARK DUMP	NONCD0000134	WASHINGTON	RIVER ROAD (SR 1300)
Number of Sites: 12			

COUNTY: BERTIE

Site	ID	City	Street Address
COLERAIN REFUSE DISPOSAL	NONCD0000142	COLERAIN	NC 42 EAST
KELFORD DUMP	NONCD0000136	KELFORD	HARRELLS SIDING ROAD (SR.
LEWISTON REFUSE DISPOSAL	NONCD0000140	LEWISTON	551 BLACK JACK ROAD (SR
ROXOBEL REFUSE DISPOSAL	NONCD0000139	KELFORD	HARRELLS SIDING ROAD (SR.
WINDSOR REFUSE DISPOSAL AREA	NONCD0000141	WINDSOR	EAST ELM STREET
Number of Sites: 5			

COUNTY: BLADEN

Site	ID	City	Street Address
BLADENBORO REFUSE DISPOSAL	NONCD0000148	BLADENBORO	WEST BLADEN STREET
CLARKTON REFUSE DISPOSAL	NONCD0000147	CLARKTON	BROWN MARSH ROAD (SR
DUBLIN REFUSE DUMP	NONCD0000144	DUBLIN	RICE POND ROAD
ELIZABETHTOWN REFUSE DISPOSAL	NONCD0000145	ELIZABETHTOWN	QUEEN STREET
TAR HEEL REFUSE DISPOSAL	NONCD0000143	TAR HEEL	TAR HEEL FERRY ROAD (SR
WHITE LAKE REFUSE DUMP	NONCD0000146	WHITE LAKE	EAST WILLIAMS STREET
Number of Sites: 6			

COUNTY: BRUNSWICK

Site	ID	City	Street Address
BOILING SPRINGS LAKES DUMP	NONCD0000160	BOILING SPRINGS	INTERSECTION OF LUBEE
BOLIVIA REFUSE DISPOSAL	NONCD0000149	BOLIVIA	161 DANFORD RD. SE (SR 1513)
GRISSETTOWN LANDFILL	NONCD0000150	SEASIDE	ANGEL'S CLUB DRIVE
LONG BEACH REFUSE DISPOSAL	NONCD0000155	LONG BEACH	4110 AIRPORT ROAD
OCEAN ISLE DUMP	NONCD0000656	OCEAN ISLE	HALE SWAMP ROAD
SHALLOTTE REFUSE DUMP	NONCD0000159	SHALLOTTE	NC 130
SHALLOTTE SANITARY LANDFILL	NONCD0000152	SHALLOTTE	2930 POCONO TRAIL, SW
SUNNY POINT BASE LANDFILL	NONCD0000810	SOUTHPORT	SUNNY POINT ROAD
WINNABOW LANDFILL	NONCD0000151	WINNABOW	5719 BELMONT ROAD NE
YAUPON BEACH DUMP	NONCD0000158	OAK ISLAND	MCGLAMMERY STREET
Number of Sites: 10			

COU	 		 IDE.

Site	ID	City	Street Address
AZALEA ROAD LANDFILL	NONCD0000773	OTEEN	HARDESTY RD
BLACK MOUNTAIN	NONCD0000166	BLACK MOUNTAIN	11 TOM BROWN RD
BUNCOMBE CO LF/E CANTON LF/OLD CHANDLER LF	NONCD0000682	ENKA	LITTLE PINEY RD
CANDLER REFUSE DISPOSAL AREA	NONCD0000162	CANDLER	103 DANIEL RIDGE RD
ELK MOUNTAIN LDFL/ASHVILLE CITY LF	NCD980558019	ASHEVILLE	ELK PARK DR
FAIRVIEW LANDFILL	NCD980557946	FAIRVIEW	HOLLYWOOD RD.
FISHBURNE LANDFILL	NCD980557953	ARDEN	39 BRADLEY BRANCH RD.
FISHBURNE REFUSE DUMP	NONCD0000163	ARDEN	BRADLEY BRANCH RD
GROVE STONE LF	NCD980557912	BLACK MOUNTAIN	842 OLD US HWY 70
HOMINY CREEK LF	NCD980558035	ASHEVILLE	190 HOMINY CREEK RD.
MONEY-WORTH, INC.	NCD008839276	SWANNANOA	US 70 EAST
PEARSON BRIDGE DUMP	NONCD0000811	ASHEVILLE	690 RIVERSIDE DR
POND ROAD LF #2	NCD980558027	ASHEVILLE	79 AND 80 POND RD.
SWANNANOA LANDFILL	NCD980557987	SWANNANOA	MOUNTAIN RIDGE RD.
WEAVERVILLE LANDFILL	NONCD0000161	WEAVERVILLE	LAKESHORE RD

COUNTY: BURKE

Number of Sites: 15

Site	ID	City	Street Address
BRISTOL CREEK COMM. DUMP	NONCD0000168	CHESTERFIELD	1180 SUNDANCE LANE
DREXEL DUMP	NONCD0000172	DREXEL	524 BRYANT RD
DYSARTSVILLE DUMP	NONCD0000169	DYSARTSVILLE	5391 MORNING STAR CHURCH
GLEN ALPINE DUMP	NONCD0000173	GLEN ALPINE	2414 CONLEY BUMGARNER RD
HENRY RIVER COMM. DUMP	NONCD0000171	HILDEBRAN	4300 HENERY RIVER RD
HICKORY LANDFILL	NONCD0000651	HICKORY	CITY OF HICKORY REGIONAL
HILDEBRAN DISPOSAL AREA	NONCD0000170	HILDEBRAN	TEX'S FISH CAMP RD
MORGANTOWN DUMP	NONCD0000177	MORGANTON	VINE ARDEN RD
VALDESE REFUSE DUMP	NONCD0000174	VALDESE	1400 FALLS RD NW

Number of Sites: 9

COUNTY: CABARRUS

Site	ID	City	Street Address
ARTHUR ALLMAN DUMP	NONCD0000799	CONCORD	3224 POPLAR TENT RD.
CABARRUS DISPOSAL DUMP	NCD980502850	CONCORD	ZION CHURCH RD.
CHARLOTTE MOTOR SPEEDWAY LF#1	NONCD0000182	CONCORD	LOWES MOTOR SPEEDWAY
CONCORD LANDFILL	NONCD0000180	CONCORD	850 WARREN COLEMAN BLVD.
EARNHARDT ROAD DUMP	NONCD0000178	KANNAPOLIS	DICKENS PLACE
FISHERTOWN DUMP	NONCD0000179	KANNAPOLLIS	ROME ST.
FRANK JAMES DUMP	NONCD0000797	KANNAPOLIS	6210 HILLTOP AVE.
GURLEY DRIVE LDFL	NONCD0001028	CONCORD	292 GURLEY DR.
LES MYERS PARK	NONCD0000802	CONCORD	338 LAWNDALE AVENUE
LINKER PROPERTIES	NONCD0000818	CONCORD	5225 FIREBRICK LANE
MOUNT PLEASANT DUMP	NONCD0000181	MOUNT PLEASANT	MOUNT PLEASANT RD. (SR.

Number of Sites: 11

COUNTY: CALDWELL

Site	ID	City	Street Address
BLOWING ROCK LF	NONCD0000194	BLOWING ROCK	PACK HILL RD
CHARLIE LITTLE RD LDFL	NONCD0000716	GRANITE FALLS	DUDLEY SHOALS RD
CHESTER REFUSE DISPOSAL	NONCD0000187	LENOIR	DAVE CHESTER DR
DUDLEY SHOALS LDFL 2	NONCD0000770	DUDLEY SHOALS	621 DUDLEY SHOALS
DUDLEY SHOALS RD LDFL	NONCD0000769	DUDLEY SHOALS	DUDLEY SHOALS RD
GARNES REFUSE DUMP	NONCD0000188	LENOIR	2250 GARNES PLACE
GRANITE FALLS DUMP	NONCD0000186	GRANITE FALLS	QUARRY RD
HELTON REFUSE DUMP	NONCD0000191	GRANITE FALLS	5351 CANNON DR
LENOIR DUMP	NONCD0000193	LENOIR	BEARD COLLETTSVILLE RD
RHODHISS DUMP	NONCD0000190	RHODHISS	PARK PLACE
SHEW REFUSE DISPOSAL	NONCD0000195		SR 1143 W
WALSH REFUSE DUMP	NONCD0000189	LENOIR	2171 PINEY GROVE CIRCLE

Number of Sites: 12

COUNTY: CAMDEN

Site ID City Street Address
NEWBY'S TRASH SERVICE DUMP NONCD0000196 CAMDEN SOUTH MILL DAM ROAD

Number of Sites: 1

COUNTY: CARTERET

Site ID City Street Address ATLANTIC REFUSE DUMP NONCD0000199 ATLANTIC CORE SOUND LOOP ROAD BEAUFORT REFUSE DUMP NONCD0000200 BEAUFORT FREEDOM PARK ROAD NONCD0000213 HOLLAND POINT ROAD CAPE CARTERET DUMP CAPE CARTERET CARTERET COUNTY LF - MOUNT RUSSEL NONCD0000209 NEWPORT LANDFILL RD. EMERALD ISLE DUMP NONCD0000212 EMERALD ISLE 6712 EMERALD DRIVE HARKERS ISLAND REFUSE DISPOSAL NONCD0000207 HARKERS ISLAND WHALERS RIDGE SUBDIVISION MARSHALLBERG DUMP NONCD0000203 MARSHALLBERG SR 1348 MILL CREEK REFUSE DUMP NONCD0000204 MILL CREEK MILL CREEK ROAD (SR 1154)

MOREHEAD CITY REFUSE DUMP NONCD0000205 MOREHEAD CITY 25TH STREET

OTWAY COMMUNITY REFUSE DUMP NONCD0000198 OTWAY 574 FIRE TOWER ROAD (SR 1325)
RAYNOR GARBAGE DISPOSAL DUMP NONCD0000211 BOGUE 264 BOGUE LOOP ROAD

STACY REFUSE DUMP NONCD0000206
WINSTON HILL LF NONCD0000210 ATLANTIC WINSTON DRIVE

Number of Sites: 13

COUNTY: CASWELL

 Site
 ID
 City
 Street Address

 CASWELL LF
 NONCD0000216
 MILTON
 SLAUGHTER RD. (SR 1555)

 MILES GARBAGE DUMP
 NONCD0000215
 YANCEYVILLE
 HIGHWAY 62

Number of Sites: 2

COUNTY: CATAWBA

Site ID City Street Address CATAWBA DUMP NONCD0000217 CLAIRMONT OLD CATAWBA RD. (SR 1722) CONOVER DUMP NONCD0000218 CONOVER 208 HERMAN SIPE RD. LONG VIEW REFUSE DUMP NONCD0000219 HICKORY US HIGHWAY 70 MAIDEN DUMP NONCD0000220 MAIDEN SOUTH F STREET NEWTON LANDFILL NONCD0000221 NEWTON BOSTON RD. OLD HICKORY LANDFILL NONCD0000794 HICKORY US HIGHWAY 70 SWEETWATER ROAD DUMP NONCD0000793 HICKORY 15TH AVE. SE

Number of Sites: 7

COUNTY: CHATHAM

Site ID City Street Address BYNUM DUMP NONCD0000224 BYNUM EDDIE PERRY ROAD GOLDSTON DUMP NONCD0000227 GOLDSTON ST. LUKE CHURCH ROAD PITTSBORO PITTSBORO DUMP NONCD0000742 PITTSBORO FIRE TOWER ROAD SILER CITY SILER CITY DUMP NONCD0000225 WATER PLANT ROAD

Number of Sites: 4

COUNTY: CHEROKEE

 Site
 ID
 City
 Street Address

 ANDREWS DUMP
 NONCD0000231
 ANDREWS
 CONNAHETA AVENUE

 LAKE HIWASSEE RESORT DUMP
 NONCD0000228
 MURPHY
 NC 294 WEST

 MURPHY REFUSE DUMP
 NONCD0000230
 MURPHY
 TEXANA ROAD

Number of Sites: 3

COUNTY: CHOWAN

 Site
 ID
 City
 Street Address

 EDENTON LANDFILL
 NONCD0000233
 EDENTON
 OFF POPLAR NECK ROAD

 J.W. BRADLEY DUMP
 NONCD0000232
 EDENTON
 206 OAK GROVE ROAD

 PERQUIMANS-CHOWAN LF
 NONCD0000234
 TYNER
 600 SANDY RIDGE ROAD

Number of Sites: 3

COUNTY: CLEVELAND			
Site	ID	City	Street Address
BOILING SPRINGS DUMP	NONCD0000241	BOILING SPRINGS	CLEARWATER RD.
CHERRYVILLE DUMP	NONCD0000250	CHERRYVILLE	THOMPSON DR.
CITY OF SHELBY LANDFILL (STUBBS)	NONCD0000699	STUBBS	AIRPORT RD.
CITY OF SHELBY LF	NCD986176451	SHELBY	WEST GROVE STREET
E.Z. SANITATION DUMP	NONCD0000236	LATTIMORE	PLATO LEE RD. (SR 1315)
KINGS MOUNTAIN LANDFILL	NONCD0000675	KINGS MOUNTAIN	200 POTTS CREEK RD.

KINGS MOUNTAIN LANDFILL #2 NONCD0000803 KINGS MOUNTAIN NORTH CANSLER STREET KINGS MTN. DUMP NONCD0000239 KINGS MOUNTAIN INDUSTRIAL DR. (SR 2312) LATTIMORE DUMP NONCD0000237 LATTIMORE 3847 ARTEE RD. (SR 1314) PATTERSON SPRINGS DUMP NONCD0000249 EARL JETER RD. (SR 2212) POLKVILLE POLKVILLE DUMP NONCD0000248 2606 W. STAGGECOASH TRAIL NONCD0000238 BUCK HAVEN COURT UPPER CLEVELAND DUMP FALLSTON WACO DUMP NONCD0000243 WACO 143 STROUP RD.

Number of Sites: 13

COUNTY: COLUMBUS

City Street Address BOLTON DUMP NONCD0000252 BOLTON TRAM ROAD CHADBOURN CHADBOURN DUMP NONCD0000254 BROWN STREET (NC 410) LAKE WACCAMAW DUMP NONCD0000253 LAKE WACCAMAW DUPREE LANDING ROAD RHONE ANDERSON LDFL NONCD0000715 WHITEVILLE OAK TREE LANE RIEGELWOOD DUMP NONCD0000251 RIEGELWOOD SAND HOLE ROAD (SR 1846)

TABOR CITY DUMP NONCD0000257 TABOR CITY HINSON TRAIL
WHITEVILLE DUMP NONCD0000256 WHITEVILLE MILL STREET

COUNTY: CRAVEN

Number of Sites: 7

 Site
 ID
 City
 Street Address

 BELLTOWN ROAD DUMP
 NONCD0000780
 HAVELOCK
 302 BELLTOWN RD.

 CRAVEN COUNTY
 NONCD0000261
 HAVELOCK
 US HWY 70

 DOVER REFUSE DUMP
 NONCD0000259
 DOVER
 13530 OLD US 70

MATTHEWS POINT DUMP NONCD0000781 HAVELOCK

NEW BERN SANITARY DUMP NONCD0000263 NEW BERN US HWY. 70 AND PEMBROKE VANCEBORO DUMP NONCD0000260 VANCEBORO SR 1637

VANCEBORO LANDFILL NONCD0000262 VANCEBORO OLD LANDFILL ROAD

Number of Sites: 7

COUNTY: CUMBERLAND

City Street Address CITY OF FAYETTEVILLE LANDFILL NONCD0000739 FAYETTEVILLE SHAW MILL RD. CITY OF FAYETTEVILLE LANDFILL #2 FAYETTEVILLE WILKES RD. (SR 2210) NONCD0000740 CUMBERLAND COUNTY LANDFILL NONCD0000741 HOPE MILLS SMOKEY CANYON DR. AUTRYVILLE CUMBERLAND COUNTY LANDFILL - BEAVER DAM NONCD0000736 NC 210 CUMBERLAND COUNTY LANDFILL - BONES CREEK NONCD0000733 FAYETTEVILLE WINWARD COVE RD. CUMBERLAND COUNTY LANDFILL - TRAILER TOWN NONCD0000734 FAYETTEVILLE DISTRIBUTION DR. CUMBERLAND COUNTY/CLIFFDALE LF NCD980502900 FAYETTEVILLE WINWARD COVE RD. FAYETTEVILLE FAYETTEVILLE CITY LF NONCD0000267 CLAUDE LEERD FAYETTEVILLE LDFL NCD980502934 FAYETTEVILLE NORTH EASTERN BLVD.

HOPE MILLS DUMP NONCD0000264 HOPE MILLS CECILY CIRCLE
HOPE MILLS LANDFILL NCD980502983 HOPE MILLS 1 MILE SOUTH OF SR 1003
LEWIS CHAPEL SCHOOL RUBBLE STUMP SITE NONCD0000725 FAYETTEVILLE SKIBO RD. (US 401 BYPASS)

 LIEBER SANITATION DUMP
 NONCD0000266
 FAYETTEVILLE
 SHAW MILL RD.

 MILAN YARD LANDFILL
 NCD980503031
 FAYETTEVILLE
 MILAN RD.

 STEDMAN DUMP
 NONCD0000265
 STEDMAN
 NC 210

 STEDMAN LANDFILL
 NONCD0000375
 STEDMAN
 PAGE ROAD

Number of Sites: 16

COUNTY: CURRITUCK

Site ID City Street Address

INDEPENDENT TRASH SERVICE DUMP NONCD0000269 MAMIE SR 1112

Number of Sites: 1

COUNTY: DARE			
Site BUXTON DUMP BUXTON DUMP TWO DARE COUNTY DUMP JENNETTE'S DUMP KILL DEVILS HILLS DUMP MANTEO DUMP Number of Sites: 6	ID NCD981750425 NONCD0000765 NONCD0000272 NONCD0000273 NONCD0000271 NONCD0000270	City BUXTON BUXTON MANTEO BUXTON KILL DEVIL HILLS MANTEO	Street Address 47646 BUXTON BACK ROAD 47371 BUXTON BACK ROAD 138 S. CALIFORNIA LANE NC HWY. 12 1541 COLINGTON ROAD SIR WALTER RALEIGH STREET
Site DENTON DUMP DENTON LANDFILL DENTON-GRUBB DR LANDFILL N DAVIDSON CO LDFL NICOMA PARK SCARLETT LANDFILL W DAVIDSON CO LDFL WHEELERS SAND ROCK PIT DUMP Number of Sites: 8	ID NONCD0000275 NONCD0000276 NONCD0000277 NONCD0000737 NONCD0000791 NONCD0000509 NONCD0000676 NONCD0000652	City DENTON DENTON DENTON MIDWAY DENTON HOLLY GROVE LEXINGTON HIGH POINT	Street Address GRUBB DR SUMMVERVILLE CHURCH RD GRUBB DR 287 SPRY RD NICOMA SUBDIVISION LANDFILL RD 3104 HORSESHOE NECK ROAD 1001 WESTOVER DR
COUNTY: DAVIE			
Site CLEMENT REFUSE DUMP DALTON REFUSE DUMP	ID NONCD0000280 NONCD0000279	City MOCKSVILLE MOCKSVILLE	Street Address WALKER ROAD DALTON ROAD (SR 1605)
Number of Sites: 2			
Site BEULAVILLE DUMP FAISON DUMP KENANSVILLE DUMP MAGNOLIA DUMP ROSE HILL DUMP WALLACE DUMP WARSAW DUMP Number of Sites: 7	ID NONCD0000283 NONCD0000287 NONCD0000282 NONCD0000286 NONCD0000281 NONCD0000288 NONCD0000285	City BEULAVILLE FAISON KENANSVILLE MAGNOLIA ROSE HILL WALLACE WARSAW	Street Address HWY 111 TAYLOR TOWN ROAD (SR 1354) CHURCH STREET NASH JOHNSON'S POND RD LAKE TUT ROAD (SR 1146) WASTE TREATMENT PLANT RD WORKS FARM ROAD (SR1346)
COUNTY: DURHAM Site DURHAM COUNTY LANDFILL DURHAM LAND DISPOSAL AREA MARBERY MITCHELL FARM OLD DURHAM COUNTY LF ROCKY KNOLL SCHOOL SITE W. C. BECK PROPERTY Number of Sites: 7	ID NONCD0000289 NONCD0000291 NONCD0000786 NONCD0000785 NONCD0000290 NONCD0000787 NONCD0000805	City OAK GROVE DURHAM DURHAM DURHAM DURHAM DURHAM DURHAM DURHAM	Street Address 1245 WREN RD 1833 CAMDEN AVE BEN BOW RD. CHEEK RD ELECTRA ROAD BEN BOW ROAD AMBERLEY DRIVE
COUNTY: EDGECOMBE Site CONETOE REFUSE DISPOSAL AREA EDGECOMBE COUNTY LANDFILL MACCLESFIELD DUMP OLD ROCKY MOUNT LF PINETOPS REFUSE DUMP PRINCEVILLE DUMP ROCKY MOUNT LDFL (LIEBERS) TARBORO LANDFILL Number of Sites: 8	ID NONCD0000295 NONCD0000653 NONCD0000296 NONCD0000299 NONCD0000297 NONCD0000297 NONCD0000710 NCD980559389	City CONETOE TARBORO MACCLESFIELD ROCKY MOUNT PINETOPS TARBORO ROCKY MOUNT TARBORO	Street Address NC HIGHWAY 42 COLONIAL ROAD (SR 1601) SOUTH FOUNTAIN ROAD (SR LEGGETT ROAD TEMPERANCE HALL ROAD (SR JENKINS STREET (SR 1622) GAY ROAD (SR1268) BAKER STREET EXTENSION (SR

COUNTY: FORSYTH			
Site AIRPORT LANDFILL BECKEL ROAD DUMP BUDDY ROBINS LANDFILL BUILDING RUBBLE LF CENTRAL PARK LDFL CITY OF WINSTON-SALEM CITY OF WINSTON-SALEM CITY OF WINSTON-SALEM LF COUNTY GARBAGE LANDFILL KERNERSVILLE DUMP KERNERSVILLE RUBBLE DUMP Number of Sites: 11	ID NONCD0000307 NONCD0000302 NONCD0000306 NONCD0000782 NONCD0000743 NONCD0000744 NONCD0000744 NONCD0000308 NONCD0000301 NONCD0000303 NCD980503189	City WINSTON-SALEM WINSTON-SALEM WINSTON-SALEM WINSTON-SALEM WINSTON-SALEM WINSTON-SALEM WINSTON-SALEM WINSTON-SALEM RURAL HALL KERNERSVILLE	Street Address AIRPORT RD 4974 BECKEL RD 3459 THOMASVILLE RD 918 HAZELWOOD DR S MAIN & SALEM AVE OVERDALE RD 2000 SILAS CREEK PKWY EBERT ST 645 MONTROYAL RD 720 MCKAUHAN ST GREEN ST
COUNTY: FRANKLIN			
Site BUNN DUMP FRANKLINTON DUMP J.H. WINSTON DUMP LOUISBURG DUMP LOUISBURG SITE #2 LOUISBURG SITE #3 Number of Sites: 6	ID NONCD0000312 NONCD0000310 NONCD0000311 NONCD0000315 NONCD0000655 NONCD0000657	City BUNN FRANKLINTON YOUNGSVILLE LOUISBURG LOUISBURG LOUISBURG	Street Address HOWARD TANT ROAD PARKERS WAY LONGMILL ROAD (SR-1134) EAST RIVER RD (SR 1600) EAST JOHNSON STREET SEABORD ST
COUNTY: GASTON			
Site BESSEMER CITY DUMP BRUCES COUNTY LANDFILL GASTON CO. LF (MT. HOLLY LF) GASTONIA REFUSE DUMP HARDIN REFUSE DUMP HICKORY GROVE ROAD TCE HIGH SHOALS DUMP LOWELL REFUSE DUMP MCADENVILLE DUMP MILLER STREET SIMS LEGION PARK LF STANLEY REFUSE DUMP WESTGATE PARK LANDFILL Number of Sites: 13	ID NONCD0000325 NONCD0000320 NONCD0000321 NONCD000058 NONCD0000317 NCO00098344 NONCD0000319 NONCD0000323 NONCD0000318 NONCD0000318 NONCD0000345 NONCD0000316 NONCD0000316 NONCD0000317	City BESSEMER CITY GASTONIA MT. HOLLY GASTONIA DALLAS MCADENVILLE DALLAS LOWELL MCADENVILLE GASTONIA GASTONIA GASTONIA STANLEY CHERRYVILLE	Street Address 521 S. PINCHBACK AVE 4604 S YORK RD OLD HWY NC 27 ATUEN RD 129 DAYTON RD 201 MCKINNEY CIR. 701 S. LINCOLN ST 1101 LOWELL SPENCER MTN MCADENVILLE RD 937 MILLER ST MARIETTA ST 524 BLACKSNAKE ROAD 1109 W. CARROLL STREET
COUNTY: GATES Site GATESVILLE DUMP Number of Sites: 1	ID NONCD0000326	City GATESVILLE	Street Address 257 CARTERS ROAD
COUNTY: GRAHAM Site ROBBINSVILLE DUMP USFS-MASSEY BRANCH Number of Sites: 2	ID NONCD0000329 NONCD0000247	City ROBBINSVILLE ROBBINSVILLE	Street Address 569 OLD TALLULAH RD MASSEY BRANCH RD
COUNTY: GRANVILLE Site CITYOF OXFORD LF CREEDMORE DUMP OXFORD DUMP STOVALL DUMP Number of Sites: 4	ID NONCD0000593 NONCD0000333 NONCD0000331 NONCD0000330	City OXFORD CREEDMOOR OXFORD STOVALL	Street Address EAST INDUSTRY DRIVE PARK AVE EAST INDUSTRY DRIVE CRAWFORD CURRIN ROAD (SR

COUNTY: GREENE

NONCD0000335 HOOKERTON
NONCD0000337 SNOW HILL
NONCD0000334 WALSTONRIBG Street Address BEHIND HOOKERTON WWTP HOOKERTON DUMP SNOW HILL DUMP DANIEL RD. WALSTONBURG DUMP NC HIGHWAY 121

Number of Sites: 3

COUNTY: GUILFORD

City Site Street Address BINGHAM PARK NONCD0000244 GREENSBORO 400 BINGHAM ST BUD HOLDING COMPANY NONCD0000673 GREENSBORO SHARP'S AIRPARK CT NCD980557607 GLASS EH COUNTY LF GREENSBORO 1103 NEALTOWN RD GREENSBORO CITY LANDFILL NCD991279027 GREENSBORO 2199 WHITE STREET NONCD0000820 HIGH POINT JACKSON LAKE ROAD LANDFILL 1315 JACKSON LAKE ROAD

Number of Sites: 5

COUNTY: HALIFAX

City Street Address Site NONCD0000340 ENFIELD HWY 301 N ENFIELD REFUSE DISPOSAL HALIFAX DUMP NONCD0000343 HALIFAX DOBBS STREET LITTLETON DUMP NONCD0000339 LITTLETON HACKETT STREET ROANOKE RAPIDS CITY LF NONCD0000347 THELMA HWY 158 ROANOKE RAPIDS LANDFILL NONCD0000341 ROANOKE RAPIDS GODLEY STREET (SR 1452) ROANOKE RAPIDS LF (HINSON ST) NONCD0000790 ROANOKE RAPIDS HINSON ST SCOTLAND NECK MARY CHAPEL ROAD (SR 1117) SCOTLAND NECK DUMP NONCD0000344 STRICKLAND CIRCLE LF NONCD0000789 ROANOKE RAPIDS STRICKLAND CIRCLE & NONCD0000346 WELDON NONCD0000342 WELDON 1128 COUNTY ROAD (SR 1600)

WELDON CITY LANDFILL WELDON REFUSE DISPOSAL

Number of Sites: 10

COUNTY: HARNETT

City Street Address ANGIER ANGIER REFUSE DUMP NONCD0000349 RAELS CHURCH ROAD (SR. NONCD0000348 BUIES CREEK KEITH HILLS ROAD BUIES CREEK DUMP COATS MODIFIED LDFL NONCD0000745 COATS MCGEE BAREFOOT ROAD COATS COATS REFUSE DISPOSAL NONCD0000353 NC HWY 27 DUNN-ERWIN DUMP NONCD0000352 ERWIN OLD HAMILTON ROAD JOHNSONVILLE JOHNSONVILLE MODIFIED LDFL NONCD0000749 CAMERON HILL RD LILLINGTON LILLINGTON DUMP EAST DUNCAN STREET NONCD0000350 LILLINGTON MODIFIED LDFL NONCD0000746 LILLINGTON US HWY 401

MASON'S STORE MODIFIED LDFL

Number of Sites:

COUNTY: HAYWOOD

ID City Street Address HAZELWOOD DUMP NONCD0000355 WAYNESVILLE HYATT CREEK RD. (SR 1160) HOGLEN REFUSE DISPOSAL WAYNESVILLE NONCD0000800 160 WHITE RIDGE (SR 1338) NONCD0000813 REYNOLD'S SCHOOL ROAD CANTON REYNOLD'S SCHOOL ROAD NONCD0000356 WAYNESVILLE TOWN OF WAYNESVILLE DUMP BIBLE BAPTIST RD.

NONCD0000747 MAMERS

Number of Sites: 4

COUNTY: HENDERSON

City Site Street Address HENDERSON CO. LANDFILL NCD980557961 HENDERSONVILLE STONEY MOUNTAIN RD. HENDERSONVILLE HENDERSON DUMP NONCD0000359 WILLIAMS ST. NONCD0000761 HENERSONVILLE MISTY VIEW DRILE MISTY VIEW DR LINCOLN CIRCLE MUD CREEK DUMP NONCD0000798 HENDERSONVILLE SALUDA REFUSE DUMP NONCD0000505 SALUDA CHESTNUT ST.

Number of Sites: - 5 HWY 301 S

TIM CURRIN ROAD

CO	IINT	v.	HF	RТ	$\mathbf{F}($)RT

Site	ID	City	Street Address
AHOSKIE DUMP	NONCD0000361	AHOSKIE	LEE JERNIGAN ROAD (SR 1101)
AULANDER REFUSE DISPOSAL	NONCD0000138	AULANDER	SR 1112
HERTFORD CO LDFL	NONCD0000718	UNION	SR 1189
MURFREESBORO DUMP	NONCD0000362	MURFREESBORO	OLD US 258
POWELLSVILLE REFUSE DISPOSAL	NONCD0000137	AHOSKIE	406 MOORETOWN ROAD
WINTON DUMP	NONCD0000360	WINTON	SR 1174
Number of Sites: 6			

COUNTY: HOKE

Site	ID	City	Street Address
CLYDE LEACH DUMP	NONCD0000363	ARABIA	ASPEN LOOP
RAEFORD DUMP	NONCD0000364	RAEFORD	VASS RD. (SR 1300)
RAEFORD DUMP #2	NONCD0000801	RAEFORD	US-401 BYPASS (FAYETTEVILLE
Number of Sites: 3			

COUNTY: HYDE

Site	ID	City	Street Address
ENGLEHARD DUMP	NONCD0000367	ENGLEHARD	US HWY. 264 EAST
FAIRFIELD DUMP	NONCD0000365	FAIRFIELD	NC HWY 94
NEW HOLLAND DUMP	NONCD0000368	SWAN QUARTER	20577 US HWY. 264 EAST
OCRACOKE DUMP	NONCD0000369	OCRACOKE	SR 1358
SOUND SHORES LOTS 18 & 19	NONCD0000775	OCRACOKE	SOUND SHORES
SWAN QUARTER DUMP	NONCD0000366	SWAN QUARTER	SR 1127
Number of Sites: 6			

COUNTY: IREDELL

Site	ID	City	Street Address
ALBERT MCCLURE BALL FIELD	NONCD0000623	STATESVILLE	1230 MUSEUM RD
COUNTY GARBAGE	NONCD0000372	STATESVILLE	TWIN OAKS RD
HARMONY REFUSE DISPOSAL	NONCD0000370	HARMONY	TOMLIN RD
MARBLE ROAD DISPOSAL	NONCD0001129	STATESVILLE	MARBLE & TAYLORSVILLE
MOORESVILLE DUMP	NONCD0000376	MOORESVILLE	439 RINEHARDT RD
MOORESVILLE LANDFILL	NONCD0000374	MOORESVILLE	2586 CHARLOTTE HWY
OLD LOVE VALLEY DUMP	NONCD0000167	LOVE VALLEY	M&M LANE
STATESVILLE DUMP	NONCD0000371	STATESVILLE	402 SIGNAL HILL DR
Number of Sites: 8			

COUNTY: JACKSON

Site	ID	City	Street Address
CASHIER'S REFUSE DISPOSAL	NONCD0000377	CASHIERS	NC HWY. 107
SYLVA DUMP	NONCD0000378	SYLVA	GUNSMOKE RD.
WOODFIN CREEK DUMP	NONCD0000796	SYLVA	MARIAH DR.
Number of Sites: 3			

COUNTY: JOHNSTON

Site	ID	City	Street Address
BENSON REFUSE DUMP	NONCD0000384	BENSON	MASSENGILL FARM ROAD
CLAYTON BALL FIELD	NCD980844732	CLAYTON	CITY ROAD
FOUR OAKS DUMP	NONCD0000379	FOUR OAKS	123 CIVITAN RD
KENLY DUMP	NONCD0000380	KENLY	S. RAILROAD STREET
NEWTON GROVE DUMP	NONCD0000559	NEWTON GROVE	HARPERS HOUSE ROAD (SR
OLD SMITHFIELD LANDFILL	NONCD0000777	SMITHFIELD	E. HUNTLEY ST.
PINE LEVEL DUMP	NONCD0000382	PINE LEVEL	7714 RAINS CROSSROADS
PRINCETON DUMP	NONCD0000383	PRINCETON	PROGRESSIVE CHURCH ROAD
SELMA REFUSE DUMP	NONCD0000381	SELMA	1661 NC HWY 96 N.
SMITHFIELD REFUSE DUMP	NONCD0000385	SMITHFIELD	E. HUNTLEY ST
Number of Sites: 10			

COUNTY: JONES

ID City Street Address MAYSVILLE REFUSE DISPOSAL. NONCD0000387 MAYSVILLE WEST SIXTH STREET POLLOCKSVILLE DUMP NONCD0000388 MAYSVILLE 144 WHITE OAK RIVER ROAD POLLOCKSVILLE POLLOCKSVILLE DUMP #2 NONCD0000776 235 BEAUFORT RD. TRENTON REFUSE DISPOSAL NONCD0000386 TRENTON 504 LANDFILL ROAD

Number of Sites: 4

COUNTY: LEE

City Site ID Street Address BROADWAY DUMP NONCD0000389 BROADWAY DALRYMPLE FARM ROAD LEE COUNTY LF NCD980503015 SANFORD LANDFILL RD SANFORD DUMP NONCD0000390 SANFORD VALLEY ROAD

Number of Sites: 3

COUNTY: LENOIR

City ID Street Address CARTER HILL SANITATION NONCD0000815 KINSTON BRITTISH ROAD KINSTON LAKE STREET CARTER'S REFUSE DISPOSAL NCN000407588 CASWELL SCHOOL DUMP NONCD0000392 KINSTON HULL ROAD DOBBS FARM DUMP NONCD0000391 KINSTON 3060 DOBBS FARM ROAD END OF HENRY BLVD. EVERETT GARBAGE SERVICE DUMP NONCD0000396 KINSTON KENNEDY HOME DUMP NONCD0000393 KINSTON CEDAR DELL LANE (SR 1338) KINSTON DEMOLITION LF NCD075588913 KINSTON DAVIS STREET LA GRANGE REFUSE DISPOSAL NONCD0000394 LA GRANGE KING STREET PINK HILL DUMP NONCD0000397 PINK HILL SR 1103 SEVEN SPRINGS DUMP NONCD0000398 SEVEN SPRINGS JONES ROAD

Number of Sites: 10

COUNTY: LINCOLN

Site City Street Address ABATTOIR LANDFILL NONCD0000401 LINCOLNTON 2457 INDUSTRIAL PARK RD. DENVER DENVER LANDFILL NONCD0000408 2585 NORTH HWY, 16 HOWARD CREEK LANDFILL NONCD0000402 LINCOLNTON 801 ALF HOOVER RD. JONES AIRPORT LANDFILL NONCD0000400 LINCOLNTON SUNNY HILL DR. (SR 1650) LINCOLNTON REFUSE DISPOSAL NONCD0000405 LINCOLNTON FRINGEWOOD LANE MACHPELAH LANDFILL NONCD0000407 IRON STATION MOUNT ZION CHURCH RD. NORTH BROOK LANDFILL NORTH BROOK #3 SCHOOL RD. NONCD0000403 VALE TIN MINE LANDFILL NONCD0000406 LINCOLNTON TIN MINE RD.

Number of Sites: 8

COUNTY: MACON

 Site
 ID
 City
 Street Address

 HIGHLANDS REFUSE DISPOSAL
 NONCD0000413
 HIGHLANDS
 1080 RICH GAP RD

 LEDFORD PICK-UP SERVICE
 NONCD0000411
 FRANKLIN
 GEORGIA RD

Number of Sites: 2

COUNTY: MADISON

 Site
 ID
 City
 Street Address

 HOT SPRINGS REFUSE DISPOSAL
 NONCD0000416
 HOT SPRINGS
 COGDILLS DR

 MARS HILL REFUSE DISPOSAL
 NONCD0000415
 MARS HILL
 PARK DRIVE

 MARSHALL REFUSE DISPOSAL
 NONCD0000414
 MARSHALL
 COTTON MILL HILL RD

Number of Sites: 3

COUNTY: MARTIN

City Street Address HAMILTON HAMILTON DUMP NONCD0000418 JOHNSON BRIDGE ROAD (SR. HOBGOOD DUMP NONCD0000345 HOBGOOD NC 125 E JAMESVILLE DUMP NONCD0000421 JAMESVILLE ASTORIA ROAD OAK CITY DUMP NONCD0000417 OAK CITY 8505 NC HWY 125 ROBERSONVILLE DUMP NONCD0000420 ROBERSONVILLE NC HWY 003 S NONCD0000419 WILLIAMSTON WILLIAMSTON DUMP US 64 E Number of Sites:

COUNTY: MCDOWELL

Street Address City GREENLEE POTHOLES NONCD0000795 MARION OLD GREENLEE RD LINVILLE FALLS LINVILLE FALLS REFUSE DISPOSAL NONCD0000423 NC HWY 183 LITTLE SWITZERLAND LANDFILL NONCD0000422 LITTLE HWY 226-A MARION REFUSE DISPOSAL NONCD0000425 MARION HWY 226 NONCD0000424 OLD FORT LACKEYTOWN RD OLD FORT REFUSE DISPOSAL

Number of Sites: 5

COUNTY: MECKLENBURG

City Street Address DAVIDSON DAVIDSON LANDFILL NONCD0000428 GREY RD. (SR 2417) DAVIDSON SANITARY LANDFILL NONCD0000184 DAVIDSON FISHER RD. (SR 2419) CHARLOTTE DOUBLE OAKS LANDFILL NONCD0000806 DOUBLE OAKS RD MCALPINE CREEK PARK NONCD0000698 CHARLOTTE 811 MONROE RD CHARLOTTE OLD CHARLOTTE LDFL/ VANGUARD CENTER NONCD0001065 77 CENTER PINEVILLE CHARLOTTE PINEVILLE DUMP NONCD0000427 SAM MEEKS RD. (SR 3638) SOUTHSIDE PARK LANDFILL NONCD0000807 2645 TOOMEY AVENUE NCD000605097 STATESVILLE RD. LF CHARLOTTE 3200 NORTHERLY RD.

COUNTY: MITCHELL

Number of Sites:

Site ID City Street Address
BAKERSVILLE REFUSE DISPOSAL NONCD0000431 BAKERVILLE WHITE OAK RD
SPRUCE PINE REFUSE DISPOSAL NONCD0000432 SPRUCE PINE BEAVER CREEK RD

Number of Sites: 2

COUNTY: MONTGOMERY

City Street Address NONCD0000672 BISCOE BISCOE OLD TOWN DUMP 303 MARTIN RD CANDOR CANDOR DUMP NONCD0000433 WEST RIDGE LANE BISCOE HURLEY'S DUMP NONCD0000435 ALTERNATE HYW 220 MOUNT GILEAD DUMP NONCD0000434 MT GILEAD HEARNE FARM ROAD (SR 1128) TROY LANDFILL NONCD0000436 TROY MOUNT OLIVE CHURCH ROAD

Number of Sites:

COUNTY: MOORE City Street Address ABERDEEN DUMP NONCD0000443 ABERDEEN 517 SOUTH SANDHILLS BLVD. CAMERON DUMP NONCD0000442 CAMERON KELLY RD. CARTHAGE DUMP NONCD0000446 CARTHAGE SUNSET DR. EAGLE SPRINGS DUMP NONCD0000439 EAGLE SPRINGS NC 211 MOORE COUNTY FL - CARTHAGE NONCD0000720 CARTHAGE JOEL RD. (SR 1833) OLD ROBBINS-HIGH FALLS LF NONCD0000445 ROBBINS RITTER RD. PINE BLUFF PINE BLUFF DUMP NONCD0000440 WEST BOSTON AVE. ROBBINS DUMP NONCD0000437 ROBBINS CHEYENNE RD. SOUTHERN PINES SOUTHERN PINES DUMP NONCD0000762 WEST MORGANTON RD. SOUTHERN PINES LANDFILL NONCD0000447 SOUTHERN PINES WOOSTER RD NONCD0000441 VASS ROLLINS DR. VASS DUMP WEST END DUMP NONCD0000438 WEST END CARTHAGE RD. WICKER PARK LANDFILL NONCD0000670 PINEHURST MAGNOLIA RD

Number of Sites: 13

Site BAILEY DUMP BATTLEBORO DUMP CASTALIA REFUSE DUMP MIDDLESEX DUMP NASH COUNTY LF (RED OAK LF) NASH COUNTY LF (SPRING HOPE) NASHVILLE DUMP ROCKY MOUNT LANDFILL SHARPSBURG DUMP SPRING HOPE DUMP WHITAKERS DUMP Number of Sites: 11	ID NONCD0000454 NONCD0000451 NONCD0000448 NONCD0000449 NCD980559330 NCD980559355 NONCD0000456 NONCD0000455 NONCD0000450 NONCD0000453	City BAILEY BATTLEBORO CASTALIA MIDDLESEX RED OAK SPRING HOPE NASHVILLE ROCKY MOUNT SHARPSBURG SPRING HOPE WHITAKERS	Street Address STONE HERITAGE ROAD (S.R. 752 W. BATTLEBORO AVE. SIMMONS ROAD BAINES LANE RED OAK - BATTLEBORO ROAD OFF S.R. 1145 J.W. GLOVER MEMORIAL PARK, COMMUNITY DRIVE LANGLEY DRIVE NC 581, CP&L POLE ZWH214 US 301 NORTH, NEAR PERRY'S
COUNTY: NEW HANOVER			
Site BARFIELD'S DUMP BLUE CLAY RD. LF BURNT MILL CREEK LF CAROLINA BEACH REFUSE DISPOSAL CASTLE HAYNE SERVICE DUMP EAST LAKE SHORE DRIVE LF FLEMINGTON LF KURE BEACH REFUSE DISPOSAL MCRAE STREET LF MILITARY CUTOFF LANDFILL NEW HANOVER CO. & CAROLINA BEACH LANDFILL NEW HANOVER CO. LANDFILL OPTIMIST BALL PARK RURAL GARBAGE SERVICE TALLMAN CLAY PIT TOWN OF WRIGHTSVILLE BEACH OLD LANDFILL WILMINGTON LANDFILL WILMINGTON LOFL (KIDDER ST) WISTERIA DR. LF WRIGHTSVILLE BEACH DUMP	ID NONCD0000457 NONCD0000465 NONCD0000695 NONCD0000458 NONCD0000459 NONCD0000459 NONCD0000757 NCD980503056 NONCD0000461 NCD980715070 NONCD0000462 NCD990715070 NONCD0000463 NONCD0000463 NONCD0000467 NONCD0000467 NONCD0000467 NONCD0000466 NONCD0000466 NONCD0000758 NONCD0000758 NONCD0000464	City WILMINGTON WILMINGTON CAROLINA BEACH CASTEL HAYNE WILMINGTON WILMINGTON KURE BEACH WILMINGTON WILMINGTON CAROLINA BEACH CAROLINA BEACH WILMINGTON	Street Address SOUTHERLANDS AVE. JUVENILE CENTER DR. STANLEY ST. DOW RD. 5 MILES OFF HWY. 17 OFF SR EAST LAKE SHORE DRIVE 205 SUTTON STEAM PLANT SUNNY POINT SAFETY ZONE MCRAE ST 620 OLD MACCUMBER DOW RD. SOUTH FRONT STREET SR 1524 16TH STREET 910 OLD MCCUMBER STATION MARTIN LUTHER KING 1225 13TH ST. 2126 WISTERIA DR. 200 PARMELE BLVD.
Number of Sites: 20			
COUNTY: NORTHAMPTON Site CONWAY REFUSE DISPOSAL GASTON REFUSE DISPOSAL JACKSON REFUSE DISPOSAL RICH SQUARE REFUSE DISPOSAL SEABOARD REFUSE DISPOSAL SEVERN REFUSE DISPOSAL WOODLAND REFUSE DISPOSAL Number of Sites: 7	ID NONCD0000470 NONCD0000475 NONCD0000469 NONCD0000473 NONCD0000471 NONCD0000472 NONCD0000468	City CONWAY GASTON JACKSON RICH SQUARE SEABOARD SEVERN WOODLAND	Street Address DELOATCH MILL ROAD (SR PORCH DRIVE (SR 1219) LANDFILL ROAD (SR 1378) HART SWAMP ROAD (SR 1106) PEANUT MARKET ROAD (SR 259 ROYAL WATSON RD (NC BAUGHAN DRIVE (SR 1533)
COUNTY: ONSLOW			
Site CAMP DAVIS LANDFILL HENDERSON DR. LDFL HOLLY RIDGE REFUSE DISPOSAL JACKSONVILLE DUMP JACKSONVILLE LF - GEORGETOWN RD. JACKSONVILLE WWTP LANDFILL AT STURGEON KERR CITY PARK ONSLOW PINES RD. LDFL PHILLIPS PARK LANDFILL RAY'S RURAL DUMP RICHLANDS REFUSE DISPOSAL SWANSBORO DUMP Number of Sites: 12	ID NONCD0000683 NONCD0000680 NONCD0000478 NONCD0000479 NCD980502991 NONCD0000679 NONCD0000678 NONCD0000678 NONCD0000681 NONCD0000677 NONCD0000477 NONCD0000477 NONCD0000477	City HOLLY RIDGE JACKSONVILLE HOLLY RIDGE JACKSONVILLE SACKSONVILLE	Street Address NC 50 HENDERSON DRIVE & RIVER E. OCEAN BLVD. (NC 50) US 17 AND CHANEY CREEK GEORGETOWN RD. LOYOLA DRIVE & WARDOLA KERR STREET ONSLOW PINES ROAD HIGHWAY 17 NORTH AND BRIDGET LANE JIMMY POWELL LANE GLANCY ROAD (SR 1559)

Number of Sites:

12

COUNTY: ORANGE

Site ID City Street Address

CHAPEL HILL LANDFILL NONCD0000484 CHAPEL HILL 1000 ESTES DRIVE EXTENSION HILLSBOROUGH DUMP NONCD0000483 HILLSBOROUGH TORAIN STREET UNIVERSITY OF NC/OLD SANITARY LF NCD980557615 CHAPEL HILL MUNICIPAL DRIVE

Number of Sites: 3

COUNTY: PAMLICO

 Site
 ID
 City
 Street Address

 ARAPAHOE LDFL
 NONCD0000717
 ARAPAHOE
 LEES LANDING RD

 BAYBORO DUMP
 NONCD0000485
 BAYBORO
 NEALS CREEK ROAD

ORIENTAL DUMP NONCD0000486 ORIENTAL SR 1308

COUNTY: PENDER

3

Number of Sites:

 Site
 ID
 City
 Street Address

 ATKINSON DUMP
 NONCD0000489
 ATKINSON
 SLOCUM TRAIL (SR 1100)

 BURGAW DUMP
 NONCD0000490
 BURGAW
 PINEY WOODS RD. (SR 1216)

KIRKLAND'S DUMP NONCD0000491 HAMPSTEAD PERKINS RD.

Number of Sites: 3

COUNTY: PEROUMANS

 Site
 ID
 City
 Street Address

 HERTFORD DUMP
 NONCD0000492
 HERTFORD
 HWY, BUS, 17 AT BEAR

Number of Sites: 1

COUNTY: PERSON

 Site
 ID
 City
 Street Address

 ROXBORO DUMP
 NONCD0000494
 ROXBORO
 MOUNTAIN ROAD

Number of Sites: 1

COUNTY: PITT

Site ID City Street Address AYDEN REFUSE DUMP NONCD0000502 AYDEN NORTH EAST AVENUE BETHEL REFUSE DUMP NONCD0000501 BETHEL BIG OAK ROAD FALKLAND DUMP NONCD0000498 FALKLAND HWY. 222 FARMVILLE REFUSE DISPOSAL NONCD0000497 FARMVILLE HWY, 121

FOUNTAIN REFUSE DISPOSAL NONCD0000496 FOUNTAIN SOUTH LYNCH STREET GREENVILLE CITY LF NCD980557698 GREENVILLE 5TH STREET AND CEMETERY GRIFTON DUMP NONCD0000500 GRIFTON CREEK SHORE DRIVE GRIMESLAND REFUSE DUMP GRIMESLAND GRIMESLAND BRIDGE ROAD NONCD0000495 LITTLEFIELD LDFL NONCD0000006 LITTLEFIELD SR 1906 GARRIS ROAD UNKNOWN #1 - PITT NONCD0000661 NORTH GREENE STREET

UNKNOWN #2 - PITT NONCD0000660 GREENVILLE PACTOLUS HIGHWAY (NC 33)
WINTERVILLE DUMP NONCD0000499 WINTERVILLE REEDY BRANCH RD (SR 1131)

Number of Sites: 12

COUNTY: POLK

Number of Sites:

 Site
 ID
 City
 Street Address

 BURT BLACKWELL RD DUMP
 NONCD0000332
 MILL SPRING
 BURT BLACKWELL RD

 COLUMBUS REFUSE DISPOSAL
 NONCD0000503
 COLUMBUS
 WATERTOWN DR.

 LITTLE MOUNTAIN LDFL
 NONCD0001056
 COLUMBUS
 SR 1522 - LITTLE MT. RD.

TRYON REFUSE DISPOSAL NONCD0000504 TRYON NEW MARKET RD.

COUNTY: RANDOLPH

Site	ID	City	Street Address
ASHEBORO MUNICIPAL LF	NCD980557557	ASHEBORO	OFF OLD US 64
C.A. BOWERS DUMP	NONCD0000510	TRINITY	3904, 3906 FULLER MILL RD
COLERIDGE	NONCD0000663	COLERIDGE	4930 NC 22/NC 42
FRANKLINVILLE DUMP	NONCD0000508	FRANKLINVILLE	SUNSET AVE.
LIBERTY DUMP	NONCD0000512	LIBERTY	5876 SANDY CREEK CHURCH
MODERN GARBAGE DUMP	NONCD0000513	RANDLEMAN	1200 FOX COUNTRY
OLD RANDLEMAN TOWN DUMP	NCD986197374	RANDLEMAN	RANDELMAN LAKE RD
PLEASANT RIDGE (BURGESS DUMP)	NONCD0000662	RAMSEUR	PARKWOOD RD
RAMSEUR	NONCD0000506	RAMSEUR	339 RAMSEUR JULIAN RD
RANDLEMAN DUMP	NONCD0000511	RANDLEMAN	3475 APPLEWOOD RD
SEAGROVE DUMP	NONCD0000507	SEAGROVE	E OF 5377 RIDGE RD
Number of Sites: 11			

COUNTY: RICHMOND

Site	ID	City	Street Address
ELLERBE DUMP	NONCD0000516	ELLERBE	RAILROAD STREET
HAMLET DUMP	NONCD0000515	HAMLET	402 LAKESIDE DRIVE
HAMLET TRASH DISPOSAL AREA	NONCD0000519	HAMLET	133 CHALK ROAD
OLD ELLERBE DUMP	NONCD0000304	ELLERBE	MAIN STREET
OLD RICHMOND COUNTY LF	NONCD0000594	ROCKINGHAM	166 POPPY SEED DR
ROCKINGHAM DUMP	NONCD0000517	ROCKINGHAM	ORAL BESSIE LANE
SUBURBAN WASTE & GARBAGE CO. DUMP	NONCD0000518	ROCKINGHAM	COUNTY HOME ROAD
TOWN OF HAMLET LDFL	NONCD0000750	HAMLET	EAST HAMLET AVENUE

Number of Sites: 8

COUNTY: ROBESON

ID	City	Street Address
NONCD0000712	LUMBERTON	ODUM ROAD (SR 1526)
NONCD0000255	FAIR BLUFF	NC 904
NONCD0000521	FARIMONT	INDUSTRIAL DRIVE (SR 2300
NONCD0000713	ROWLAND	BRIGGS ROAD (SR-1159)
NONCD0000522	LUMBER BRIDGE	MCINTOSH ROAD (SR 1705)
NONCD0000527	HESTERTOWN	SR 1544
NONCD0000524	MAXTON	US 74-BYPASS & NC 71
NONCD0000520	PARKTON	SR 1731
NONCD0000525	PEMBROKE	DEEP BRANCH ROAD
NONCD0000529	RED SPRINGS	GREEN HILL DR.
NONCD0000523	ROWLAND	CHERRY STREET
NCD980503106	RENNERT	COVINGTON FARM ROAD (S.
NONCD0000714	MAXTON	MAXTON POND RD.
	NONCD0000712 NONCD0000255 NONCD0000521 NONCD0000713 NONCD0000522 NONCD0000527 NONCD0000524 NONCD0000520 NONCD0000525 NONCD0000525 NONCD0000523 NCD980503106	NONCD0000712 LUMBERTON NONCD0000255 FAIR BLUFF NONCD0000521 FARIMONT NONCD0000713 ROWLAND NONCD0000522 LUMBER BRIDGE NONCD0000527 HESTERTOWN NONCD0000524 MAXTON NONCD0000520 PARKTON NONCD0000525 PEMBROKE NONCD0000529 RED SPRINGS NONCD0000523 ROWLAND NCD980503106 RENNERT

Number of Sites: 13

COUNTY: ROCKINGHAM

Site	ID	City	Street Address
DRAPER DUMP	NONCD0000531	DRAPER	PARK ST
HOPKINS GARBAGE DUMP	NONCD0000535	EDEN	338 BARNES RD
LEAKSVILLE LANDFILL	NONCD0000534	EDEN	1050 KLYCE ST
MADISON LANDFILL	NONCD0000536	MADISON	OLD COVERED BRIDGE RD
MAYODAN DISPOSAL	NONCD0000816	MAYODAN	7800 NC HWY 135
REIDSVILLE LANDFILL	NONCD0000537	REIDSVILLE	GOLDWATER TRAIL
SPRAY DUMP	NONCD0000533	EDEN	7487 HWY 14
STONEVILLE DUMP	NONCD0000532	STONEVILLE	SNEAD RD

Number of Sites: 8

				_	7.			•	10.1	
		1117						1.1		
C	-	-	٠.			1	•		 _	

Site	ID	City	Street Address
CANNON MILLS LANDFILL	NCD003162666	KANNAPOLIS	614 8TH STREET
CHINA GROVE DUMP	NONCD0000540	CHINA GROVE	KIRK STREET
EAST SPENCER DUMP	NONCD0000541	EAST SPENCER	BROWN STREET (AKA SOUTH
I-85 LANDFILL	NONCD0000763	SALISBURY	REAMER CIRCLE
LANDIS WASTE DISPOSAL AREA	NONCD0000539	CHINA GROVE	950 KIMBALL ROAD
ROWAN COUNTY LANDFILL	NCD980557748	SALISBURY	NATIONAL GUARD ROAD
SALISBURY LANDFILL	NONCD0000543	SALISBURY	1920 OLD WILKESBORO ROAD
SPENCER LAND DISPOSAL AREA	NONCD0000542	SPENCER	SOWERS FERRY RD.
Number of Sites: 8			

COUNTY: RUTHERFORD

Site	ID	City	Street Address
ALEXANDER MILLS DUMP	NONCD0000551	FOREST CITY	US HIGHWAY 221-A
ARROWOOD DUMP	NONCD0000788	FOREST CITY	470 OLD HENRIETTA RD.
BOSTIC REFUSE DISPOSAL	NONCD0000546	BOSTIC	389 WEST CHURCH ST.
CLIFFSIDE MILL DUMP	NONCD0000544	CLIFFSIDE	PEA RIDGE RD. (SR 1960)
CLIFFSIDE REFUSE DISPOSAL	NONCD0000755	CLIFFSIDE	US HIGHWAY 221-A
FOREST CITY DUMP #1	NONCD0000554	FOREST CITY	RIVERSIDE DR.
FOREST CITY DUMP #2	NONCD0000107	FOREST CITY	140/152 US 74 BUSINESS
HAWKINS REFUSE DISPOSAL	NONCD0000548	FOREST CITY	CLIFFSIDE STREET
HAYNES REFUSE DUMP	NONCD0000553	FOREST CITY	474 AVONDALE LANDFILL RD.
HENDRICKS DUMP	NONCD0000549	FOREST CITY	BROOKLYN RD.
HORN OPEN DUMP	NONCD0000664	FOREST CITY	184 WEST TRADE ST.
LAKE LURE DUMP	NONCD0000552	LAKE LURE	ISLAND CREEK RD.
SPINDALE REFUSE DISPOSAL	NONCD0000022	SPINDALE	1060 OLD BALL PARK RD.
Number of Sites: 13			

COUNTY: SAMPSON

COCHIII. SILVII SON			
Site	ID	City	Street Address
AUTRYVILLE LDFL	NONCD0000560	AUTRYVILLE	SR 1233
CLINTON DUMP	NONCD0000558	CLINTON	ROYAL LANE
DUNN REFUSE DISPOSAL	NONCD0000351	DUNN	US HWY 421
GARLAND DUMP	NONCD0000562	GARLAND	SR 1133
KEENER LANDFILL	NCD981031693	CLINTON	10 TANGELWOOD LANE
ROSEBORO DUMP	NONCD0000561	ROSEBORO	NC 242
ROWAN ROAD LANDFILL	NCN000407196	CLINTON	ROWAN ROAD
SALEMBURG DUMP	NONCD0000557	SALEMBURG	BUBBA GUMP LANE
SAMPSON CO LDFL (CARTERS BRIDGE)	NONCD0000706	GARLAND	SR 1134
SAMPSON CO LDFL (INGOLD)	NONCD0000702	INGOLD	EZZELL ROAD (SR 1142)
SAMPSON CO LDFL (TVANHOE)	NONCD0000703	IVANHOE	IVANHOE ROAD (SR 1100)
SAMPSON CO LDFL (MT GILEAD)	NONCD0000701	MT GILEAD	US 421
SAMPSON CO LDFL (SPIVEYS CORNER)	NONCD0000700	SPIVEYS CORNER	HUDSONTOWN ROAD (SR 1634)
SAMPSON CO LDFL (SUTTONTOWN)	NONCD0000704	SUTTONTOWN	PREACHER HENRY ROAD (SR.
Number of Sites: 14			

COUNTY: SCOTLAND

Site	ID	City	Street Address
GIBSON REFUSE DUMP	NONCD0000564	GIBSON	HUNSUCKER RD.
LAURINBURG DUMP	NONCD0000565	LAURINBURG	HALL ST.
SCOTLAND COUNTY COMM. DUMP	NONCD0000563	LAURINBURG	12281 BARNES BRIDGE RD.
SCOTLAND COUNTY SANITARY LANDFILL	NONCD0000804	LAURINBURG	HIGHLAND ROAD
Number of Sites: 4			

COUNTY: STANLY

City ID Street Address ALBEMARLE DUMP NONCD0000571 ALBEMARLE 32311 NANNY DRIVE NONCD0000568 AQUADALE DUMP AQUADALE 12423 OLD AQUADALE ROAD CITY OF ALBEMARLE DUMP NONCD0000751 ALBEMARLE COBLE AVENUE NORWOOD DUMP NONCD0000570 NORWOOD HWY 52 OAKBORO OAKBORO DUMP NONCD0000569 12566 GREENE ROAD RICHFIELD RICHFIELD DUMP NONCD0000566 STATE STREET STANFIELD DUMP NONCD0000567 STANFIELD SR 1147

COUNTY: STOKES

Number of Sites:

Site ID City Street Address DANBURY DUMP NONCD0000575 DANBURY SHEPPARD MILL RD. GORDON'S DUMP NONCD0000576 PINNACLE 1290 PERCH RD. (SR 1147) KINGS DUMP NONCD0000572 KING BROWN RD. (SR 1128) WALNUT COVE MONROE CRAIG LF NONCD0000752 BRAY RD. NONCD0000577 WALNUT COVE DUMP WALNUT COVE MIDDLETON LOOP (SR 1909)

Number of Sites: 5

COUNTY: SURRY

Site ID City Street Address BEAULAH COMM. DUMP NONCD0000579 LOWGAP 124 PAULA LANE ELKIN LANDFILL NONCD0000581 ELKIN BENGE DRIVE NONCD0000580 MT AIRY PINE TERRRACE DRIVE GARBAGE SERVICE DUMP MT. AIRY DUMP NONCD0000584 MT AIRY CITY VIEW DRIVE PILOT MT. REFUSE DUMP PILOT MT NONCD0000583 INDIGO LANE TWO BRIDGES LF NONCD0000809 ELKIN STANDARD ST. WASTEWATER TREATMENT

WASTEWATER TREATMENT ROAD LANDFILL NONCD0000597 MOUNT AIRY WEVERHARUSER LE NONCD0000586 ELKIN

Number of Sites:

COUNTY: SWAIN

Street Address Site ID City SWAIN COUNTY DUMP NONCD0000588 BRYSON CITY BUCKNER BRANCH RD Number of Sites:

COUNTY: TRANSYLVANIA

Site ID City Street Address BREVARD DUMP NONCD0000208 BREVARD ILLAHEE POINT (SR 1124) DAVIDSON RIVER DUMP NONCD0000591 PISGAH FOREST POPLAR LANE LAKE TOXAWAY DUMP NONCD0000592 LAKE TOXAWAY CATATOGA RESORT ROSMAN DUMP NONCD0000590 ROSMAN OLD HWY, 64 Number of Sites:

COUNTY: TYRRELL

Site ID Street Address City COLUMBIA DUMP NONCD0000595 COLUMBIA HOWARD STREET SCUPPERNONG COMM. DUMP NONCD0000596 SCUPPERNONG CHAPEL HILL ROAD (SR 1114) Number of Sites:

COUNTY: UNION

ID City Street Address MARSHVILLE DUMP NONCD0000600 MARSHEVILLE HASTY RD. (SR 1901) NONCD0000599 RICHARDSON ST. MONROE LANDFILL MONROE UNION COUNTY LF NCD980503163 MONROE AUSTIN CHANEY RD NONCD0000598 WAXHAW 8625 RICHARDSON-KING RD. WAXHAW DUMP

Number of Sites:

184 GENTRY ROAD

COUNTY: VANCE

Site ID City Street Address CLOSED CITY OF HENDERSON LDFL NONCD0001001 HENDERSON NC 30

RAMSEY STREET DUMP NONCD0000814 HENDERSON TERMINUS OF RAMSEY STREET

Number of Sites:

COUNTY: WAKE

City ID Street Address APEX SANITARY LF NCD980502793 APEX 451 W WILLIAMS ST BENTLEY WOODS SITE NONCD0000669 RALEIGH SR 2006 OR PERRY CREEK RD

CARY DUMP NONCD0000602 CARY 313 N DIXON ST EAST WAKE COUNTY LF NONCD0000614 KNIGHTDALE SR 2655/ US 64 ELWOOD PINES DUMP NONCD0000729 HOLLY SPRINGS 180 NEWSPAPER WAY

FUQUAY VARINA FUOUAY VARINA NONCD0000606 900 ANGIER RD GARNER GARNER TRASH DUMP NONCD0000604 3175 BENSON RD NONCD0000201 ZEBULON GILL STREET PARK N GILL ST NONCD0000605 HOLLY SPRINGS HOLLY SPRINGS DUMP BASS LAKE RD

KNIGHTDALE DUMP NONCD0000603 KNIGHTDALE ROBERTSON WAKE FOREST MANGUM ESTATES NONCD0000812 LEDBURY WAY NC DEPT. OF AGRICULTURE LF NONCD0000607 RALEIGH SR 1656/TRINITY RD NONCD0000665 OLD HOLLY SPRINGS DUMP/ CARY SANITARY LFL HOLLY SPRINGS HOLLY SPRINGS RD

OLD RALEIGH #9-HOWARD JOHNSON CRABTREE NCD980845903 RALEIGH 2102 CENTURY DRIVE OLD RALEIGH LDFL #11 - DOROTHEA DIX NONCD0000610 RALEIGH DOROTHEA DIX HOSPITAL OLD RALEIGH LF #1 NONCD0000684 RALEIGH 1430 S BLOUNT ST OLD RALEIGH LF #10 NONCD0000693 RALEIGH 211 SIX FORKS RD OLD RALEIGH LF #12 NONCD0000694 RALEIGH SHIRLEY ST

RALEIGH 1401 CAPITAL BLVD OLD RALEIGH LF #2 NONCD0000685 OLD RALEIGH LF #3 NONCD0000686 RALEIGH 1408 BROOKSIDE RD OLD RALEIGH LF #4 NONCD0000687 RALEIGH 1817 CAPITAL BLVD

OLD RALEIGH LF #5 NONCD0000688 RALEIGH 2405 WADE AVE OLD RALEIGH LF #6 RALEIGH NONCD0000689 BLUFF ST OLD RALEIGH LF #7 RALEIGH NONCD0000690 2226 CAPITAL BLVD.

OLD RALEIGH LF #8 NONCD0000691 RALEIGH INDUSTRIAL DR NONCD0000753 MORRISVILLE 10310 CHAPEL HILL RD OLD WALTON'S DUMP ROLESVILLE DUMP NONCD0000601 ROLESVILLE HWY 401 RALEIGH

NCD065300113 SOUTH SAUNDERS ST DUMP NONCD0000668 RALEIGH 2603 SAUNDERS & 601

WALTON'S SANITATION SERVICE DUMP NONCD0000696 MORRISVILLE 580 CHURCH ST GARNER WE BUFFALOE, JR PRIVATE DUMP NONCD0000667 US-70

WENDELL DUMP NONCD0000609 WENDELL LAKE GLAD RD ZEBULON DUMP NONCD0000608 ZEBULON 509 HORTON ST

Number of Sites: 33

COUNTY: WARREN

ROWLAND LF

Site ID City Street Address NONCD0000617 MACON DUMP MACON DOC THOMPSON ROAD (SR. NORLINA DUMP NONCD0000615 NORLINA ROSE STREET (SR 1106) WARRENTON DUMP NONCD0000616 WARRENTON HAMME MILL ROAD (SR 1602)

Number of Sites: 3

COUNTY: WASHINGTON

ID Street Address Site City CRESWELL REFUSE DISPOSAL CRESWELL NONCD0000620 MAIN STREET AND MACKEY'S DUMP NONCD0000619 LANDFILL ROAD

PLYMOUTH REFUSE DUMP NONCD0000621 PLYMOUTH WATER STREET

ROPER REFUSE DISPOSAL NONCD0000618 ROPER CROSS STREET - ACROSS Number of Sites:

3000 GRESHAM LAKE RD

COUNTY: WAYNE

City Street Address CHERRY HOSPITAL DUMP NONCD0000627 GOLDSBORO W. ASH STREET EUREKA WEST CHASE STREET EUREKA REFUSE DISPOSAL NONCD0000632 FREMONT REFUSE DISPOSAL NONCD0000628 FREMONT SR 1350 NONCD0000630 GOLDSBORO US HIGHWAY 117 BYPASS GOLDSBORO DUMP GOLDSBORO MUNICIPAL LF NCD980557649 GOLDSBORO US HIGHWAY 117 BYPASS GOLDSBORO KERMIT GURLEY DUMP NONCD0000626 BUCK SWAMP ROAD NONCD0000709 MOUNT OLIVE KELLY SPRINGS ROAD MT OLIVE LDFL MT. OLIVE REFUSE DISPOSAL. NONCD0000631 MOUNT OLIVE EAST JAMES STREET PIKEVILLE DUMP NONCD0000629 PIKEVILLE

NONCD0000708

PIKEVILLE

LEIGH DRIVE

PIKEVILLE LDFL
Number of Sites: 10

COUNTY: WILKES

ID City Street Address BETHEL DUMP NONCD0000792 JONESVILLE 314 NORTH RIVER RD N. WILKESBORO DUMP NONCD0000634 NORTH RIVER LIBERTY GROVE SOMERS ROAD DUMP NCD981477318 HAMPTONVILLE 2646 SOMERS ROAD WILKESBORO REFUSE DISPOSAL NONCD0000633 WILKESBORO KELLY HILL RD

Number of Sites: 4

COUNTY: WILSON

Site City Street Address NONCD0000636 BLACK CREEK BLACK CREEK DUMP NEAR SR 1628 CITY OF WILSON LANDFILL-1 NONCD0000674 WILSON 105 GOLDSBORO ST. NE CITY OF WILSON LDFL-2 NONCD0000202 WILSON 6741 WARD BLVD ELM CITY REFUSE DISPOSAL ELM CITY NORTH RAILROAD STREET NONCT0000638 NONCD0000637 SARATOGA 7340 CABIN BRANCH RD. (SR. SARATOGA DUMP SIMS REFUSE DISPOSAL NONCD0000639 SIMS 7002 BRUCE ROAD STANTONSBURG STATONSBURG DUMP NONCD0000635 5345 NC HWY 222 WILSON SANITARY LF NONCD0000640 WILSON 4545 NW AIRPORT DRIVE

COUNTY: YADKIN

Number of Sites: 8

Site ID City Street Address ARLINGTON DUMP NONCD0000644 ARLINGTON 345 SOUTH MAIN STREET BOONVILLE DUMP NONCD0000645 BOONVILLE RIVER BEND ROAD CHAMBERLAND-HODGE DUMP NONCD0000642 YADKINVILLE FALL CREEK COMM. DUMP NONCD0000641 BOONVILLE PULLIAM ROAD 1425 OLD STAGE ROAD JOYNER REFUSE DUMP NONCD0000646 YADKINVILLE OLD YADKIN COUNTY LF NONCD0000648 YADKINVILLE SIZEMORE ROAD YADKINVILLE REFUSE DISPOSAL NONCD0000647 YADKINVILLE 1141 TENNESSEE STREET

Number of Sites: 7

COUNTY: YANCEY

 Site
 ID
 City
 Street Address

 BURNSVILLE DUMP
 NONCD0000649
 BURNSVILLE
 OLD FORK RD

 Number of Sites:
 1

228 | P a g e

F. Landfill Capacity Report FY 2021-2022

Al-		Almonde	27 - 27		
Alamance 0105-CDLF-199		Alexander 0201-CDLF-199	-	Avery 0603-CDLF-199	
Cobles C&D Landfil		Alexander County CI		Avery County C&D Land	
Open Date	9/25/1998	Open Date	1/1/1998	Open Date	7/1/1996
Survey Date	6/21/2022	Survey Date	5/30/2022	Survey Date	4/21/2022
Years Open	23.7	Years Open	24.4	Years Open	25.8
Fiscal Year Tons	11,292.08	Fiscal Year Tons	4,415.64	Fiscal Year Tons	33.84
Total Tons Disposed to Date	737,705.47	Total Tons Disposed to Date	76,018.64	Total Tons Disposed to Date	537.00
* Average Tons per Year	31,078.08	* Average Tons per Year	3,114.50	* Average Tons per Year	20.81
Volume Used	1,183,633	Volume Used	153,274	Volume Used	2,272
Volume Constructed	1,605,176	Volume Constructed	165,661	Volume Constructed	201,250
Total Permitted Volume	6,935,903	Total Permitted Volume	269,193	Total Permitted Volume	228,450
* Compaction Density	0.62	* Compaction Density	0.50	Compaction Density	0.24
* Remaining Volume for Future	421,543	* Remaining Volume for Future	12,387	* Remaining Volume for Future	198,978
Construction		Construction	,	Construction	, .
* Remaining Permitted Volume	5,752,270	* Remaining Permitted Volume	115,919	* Remaining Permitted Volume	226,178
* Approximate Constructed	262,728.9	* Approximate Constructed	6,143.5	* Approximate Constructed	47,029.6
Remaining in Tons		Remaining in Tons		Remaining in Tons	
* Approximate Constructed	8.5	* Approximate Constructed	2.0	* Approximate Constructed	2,259.9
Remaining in Years		Remaining in Years		Remaining in Years	
Remaining Constructed in Fiscal	23.3	* Remaining Constructed in Fiscal	1.4	* Remaining Constructed in Fiscal	1,389.8
Year Tons		Year Tons		Year Tons	
* Approximate Total Permitted	3,585,132	* Approximate Total Permitted	57,492	* Approximate Total Permitted	53,458
Volume Remaining in Tons	-,,	Volume Remaining in Tons	,	Volume Remaining in Tons	,
* Approximate Total Permitted	115.4	* Approximate Total Permitted	18.5	* Approximate Total Permitted	2,568.8
Volume Remaining in Years		Volume Remaining in Years		Volume Remaining in Years	
* Approximate Total Tonnage	317.5	* Approximate Total Tonnage	13.0	* Approximate Total Tonnage	1,579.7
Remaining in Fiscal Year Tons		Remaining in Fiscal Year Tons		Remaining in Fiscal Year Tons	
Brunswick 1007-CDLF-199		Buncombe 1107-CDLF-199		Burke 1203-CDLF-201	
Brunswick County CL	JLF	Buncombe County C&D	Unit	Burke County Johns River Waste	Managemen
Open Date	7/1/1998	Open Date	1/21/1998	Open Date	1/7/1998
Survey Date	7/14/2022	Survey Date	5/31/2022	Survey Date	6/21/2022
Years Open	24.0	Years Open	24.4	Years Open	24.5
Fiscal Year Tons	16,689.10	Fiscal Year Tons	90,867.24	Fiscal Year Tons	7,359.66
Total Tons Disposed to Date	698,511.00	Total Tons Disposed to Date	860,424.00	Total Tons Disposed to Date	9,905.00
* Average Tons per Year	29,061.53	* Average Tons per Year	35,327.10	* Average Tons per Year	405.08
Volume Used	1,030,457	Volume Used	1,363,699	Volume Used	18,370
Volume Constructed	1,045,235	Volume Constructed	1,432,300	Volume Constructed	322,496
Total Permitted Volume	1,146,100	Total Permitted Volume	2,724,600	Total Permitted Volume	322,496
* Compaction Density	0.68	* Compaction Density	0.63	Compaction Density	0.54
* Remaining Volume for Future	14,778	* Remaining Volume for Future	68,601	* Remaining Volume for Future	304,126
Construction	24,770	Construction	00,001	Construction	30-1,220
* Remaining Permitted Volume	115,643	* Remaining Permitted Volume	1,360,901	* Remaining Permitted Volume	304,126
* Approximate Constructed	10,017.5	* Approximate Constructed	43,283.7	* Approximate Constructed	163,983.0
Remaining in Tons	,	Remaining in Tons	,	Remaining in Tons	
* Approximate Constructed	0.3	* Approximate Constructed	1.2	* Approximate Constructed	404.8
Remaining in Years		Remaining in Years		Remaining in Years	
Remaining Constructed in Fiscal	0.6	* Remaining Constructed in Fiscal	0.5	* Remaining Constructed in Fiscal	22.3
Year Tons		Year Tons		Year Tons	
* Approximate Total Permitted	78,390	* Approximate Total Permitted	858,659	* Approximate Total Permitted	163,983
- pproximate rotal remitted	. 0,330	Volume Remaining in Tons	536,633	Volume Remaining in Tons	203,303
Volume Remaining in Tons		Tarana Terramaning III Terra			
Volume Remaining in Tons * Approximate Total Permitted	2,7	* Approximate Total Permitted	24.3	* Approximate Total Permitted	404.8
-	2.7	* Approximate Total Permitted Volume Remaining in Years	24.3	* Approximate Total Permitted Volume Remaining in Years	404.8
* Approximate Total Permitted	2.7 4.7		9.4		22.3

CD	Catawba 1803-CDLF-	00 CD	Cabarrus 1306-CDLF-20	06 CD	Cabarrus 1302-CDLF-20
C&D Facility			Highway 49 C&D Landfill & Recyclin		Cabarrus County CD
10/1/2002	Open Date	4/4/2000	Open Date	12/5/2006	Open Date
5/10/2022	Survey Date	6/30/2022	Survey Date	5/27/2022	Survey Date
19.6	Years Open	22.2	Years Open	15.5	Years Open
49,399.26	Fiscal Year Tons	147,777.89	Fiscal Year Tons	15,549.84	Fiscal Year Tons
663,571.00	Total Tons Disposed to Date	2,081,282.00	Total Tons Disposed to Date	369,066.00	Total Tons Disposed to Date
33,845.73	* Average Tons per Year	93,596.19	* Average Tons per Year	23,850.20	* Average Tons per Year
1,020,299	Volume Used	3,135,129	Volume Used	644,761	Volume Used
1,449,000	Volume Constructed	3,936,671	Volume Constructed	711,255	Volume Constructed
1,449,000	Total Permitted Volume	5,995,188	Total Permitted Volume	876.581	Total Permitted Volume
0.65	* Compaction Density	0.66	Compaction Density	0.57	* Compaction Density
428,701	* Remaining Volume for Future	801,542	* Remaining Volume for Future	66,494	* Remaining Volume for Future
120,102	Construction	002,512	Construction	55,151	Construction
428,701	* Remaining Permitted Volume	2,860,059	* Remaining Permitted Volume	231,820	* Remaining Permitted Volume
278,813.9	* Approximate Constructed	532,110.5	* Approximate Constructed	38,061.7	* Approximate Constructed
	Remaining in Tons		Remaining in Tons		Remaining in Tons
8.2	* Approximate Constructed	5.7	* Approximate Constructed	1.6	* Approximate Constructed
	Remaining in Years		Remaining in Years		Remaining in Years
5.6	* Remaining Constructed in Fiscal	3.6	* Remaining Constructed in Fiscal	2.4	* Remaining Constructed in Fiscal
	Year Tons		Year Tons		Year Tons
278,814	* Approximate Total Permitted	1,898,674	* Approximate Total Permitted	132,695	* Approximate Total Permitted
	Volume Remaining in Tons		Volume Remaining in Tons		Volume Remaining in Tons
8.2	* Approximate Total Permitted	20.3	* Approximate Total Permitted	5.6	* Approximate Total Permitted
	Volume Remaining in Years		Volume Remaining in Years		Volume Remaining in Years
5.6	* Approximate Total Tonnage	12.8	* Approximate Total Tonnage Remaining in Fiscal Year Tons	8.5	 Approximate Total Tonnage Remaining in Fiscal Year Tons
95 CD	Remaining in Fiscal Year Tons	97 CD		97 CD	,
	Dare 2803-CDLF-199		Cumberland 2601-CDLF-19		Cleveland 2301-CDLF-19
dfill	Dare 2803-CDLF-199 Dare County C&D Land	D Unit	Cumberland 2601-CDLF-19 Cumberland County C&	DLF	Cleveland 2301-CDLF-19 Cleveland County Cl
dfill 11/15/1995	Dare 2803-CDLF-199 Dare County C&D Land Open Date	D Unit 1/1/1998	Cumberland 2601-CDLF-19 Cumberland County C& Open Date	1/1/1998	Cleveland 2301-CDLF-19 Cleveland County Cl
11/15/1995 4/12/2022	Dare 2803-CDLF-199 Dare County C&D Land Open Date Survey Date	1/1/1998 3/18/2022	Cumberland 2601-CDLF-19 Cumberland County C& Open Date Survey Date	1/1/1998 7/13/2022	Cleveland 2301-CDLF-19 Cleveland County Cl Open Date Survey Date
11/15/1995 4/12/2022 26.4	Dare 2803-CDLF-199 Dare County C&D Land Open Date Survey Date Years Open	1/1/1998 3/18/2022 24.2	Cumberland 2601-CDLF-19 Cumberland County C& Open Date Survey Date Years Open	1/1/1998 7/13/2022 24.5	Cleveland 2301-CDLF-19 Cleveland County Cl Open Date Survey Date Years Open
dfill 11/15/1995 4/12/2022 26.4 17,846.04	Dare 2803-CDLF-199 Dare County C&D Land Open Date Survey Date Years Open Fiscal Year Tons	D Unit 1/1/1998 3/18/2022 24.2 41,412.76	Cumberland 2601-CDLF-19 Cumberland County C& Open Date Survey Date Years Open Fiscal Year Tons	1/1/1998 7/13/2022 24.5 72,771.76	Cleveland 2301-CDLF-19 Cleveland County Cl Open Date Survey Date Years Open Fiscal Year Tons
dfill 11/15/1995 4/12/2022 26.4 17,846.04 438,347.00	Dare 2803-CDLF-199 Dare County C&D Land Open Date Survey Date Years Open Fiscal Year Tons Total Tons Disposed to Date	D Unit 1/1/1998 3/18/2022 24.2 41,412.76 823,460.00	Cumberland 2601-CDLF-19 Cumberland County C& Open Date Survey Date Years Open Fiscal Year Tons Total Tons Disposed to Date	1/1/1998 7/13/2022 24.5 72,771.76 1,215,751.00	Cleveland 2301-CDLF-19 Cleveland County Cl Open Date Survey Date Years Open Fiscal Year Tons Total Tons Disposed to Date
11/15/1995 4/12/2022 26.4 17,846.04 438,347.00 16,599.92	Dare 2803-CDLF-199 Dare County C&D Land Open Date Survey Date Years Open Fiscal Year Tons Total Tons Disposed to Date * Average Tons per Year	D Unit 1/1/1998 3/18/2022 24.2 41,412.76 823,460.00 34,015.92	Cumberland 2601-CDLF-19 Cumberland County C& Open Date Survey Date Years Open Fiscal Year Tons Total Tons Disposed to Date * Average Tons per Year	1/1/1998 7/13/2022 24.5 72,771.76 1,215,751.00 49,565.02	Cleveland 2301-CDLF-19 Cleveland County Cl Open Date Survey Date Years Open Fiscal Year Tons Total Tons Disposed to Date * Average Tons per Year
11/15/1995 4/12/2022 26.4 17,846.04 438,347.00 16,599.92 1,157,982	Dare 2803-CDLF-199 Dare County C&D Land Open Date Survey Date Years Open Fiscal Year Tons Total Tons Disposed to Date * Average Tons per Year Volume Used	D Unit 1/1/1998 3/18/2022 24.2 41,412.76 823,460.00 34,015.92 1,188,650	Cumberland 2601-CDLF-19 Cumberland County C& Open Date Survey Date Years Open Fiscal Year Tons Total Tons Disposed to Date * Average Tons per Year Volume Used	1/1/1998 7/13/2022 24.5 72,771.76 1,215,751.00 49,565.02 1,297,922	Cleveland 2301-CDLF-19 Cleveland County Cl Open Date Survey Date Years Open Fiscal Year Tons Total Tons Disposed to Date * Average Tons per Year Volume Used
11/15/1995 4/12/2022 26.4 17,846.04 438,347.00 16,599.92 1,157,982 1,478,100	Dare 2803-CDLF-199 Dare County C&D Land Open Date Survey Date Years Open Fiscal Year Tons Total Tons Disposed to Date * Average Tons per Year Volume Used Volume Constructed	D Unit 1/1/1998 3/18/2022 24.2 41,412.76 823,460.00 34,015.92 1,188,650 1,697,278	Cumberland 2601-CDLF-19 Cumberland County C& Open Date Survey Date Years Open Fiscal Year Tons Total Tons Disposed to Date * Average Tons per Year Volume Used Volume Constructed	1/1/1998 7/13/2022 24.5 72,771.76 1,215,751.00 49,565.02 1,297,922 2,645,400	Cleveland 2301-CDLF-19 Cleveland County Cl Open Date Survey Date Years Open Fiscal Year Tons Total Tons Disposed to Date * Average Tons per Year Volume Used Volume Constructed
dfill 11/15/1995 4/12/2022 26.4 17,846.04 438,347.00 16,599.92 1,157,982 1,478,100 3,044,300	Dare 2803-CDLF-199 Dare County C&D Land Open Date Survey Date Years Open Fiscal Year Tons Total Tons Disposed to Date * Average Tons per Year Volume Used Volume Constructed Total Permitted Volume	D Unit 1/1/1998 3/18/2022 24.2 41,412.76 823,460.00 34,015.92 1,188,650 1,697,278 2,026,570	Cumberland 2601-CDLF-19 Cumberland County C& Open Date Survey Date Years Open Fiscal Year Tons Total Tons Disposed to Date * Average Tons per Year Volume Used Volume Constructed Total Permitted Volume	1/1/1998 7/13/2022 24.5 72,771.76 1,215,751.00 49,565.02 1,297,922 2,645,400 2,645,400	Cleveland 2301-CDLF-19 Cleveland County Cl Open Date Survey Date Years Open Fiscal Year Tons Total Tons Disposed to Date * Average Tons per Year Volume Used Volume Constructed Total Permitted Volume
dfill 11/15/1995 4/12/2022 26.4 17,846.04 438,347.00 16,599.92 1,157,982 1,478,100 3,044,300 0.38	Dare 2803-CDLF-199 Dare County C&D Land Open Date Survey Date Years Open Fiscal Year Tons Total Tons Disposed to Date * Average Tons per Year Volume Used Volume Constructed Total Permitted Volume * Compaction Density	D Unit 1/1/1998 3/18/2022 24.2 41,412.76 823,460.00 34,015.92 1,188,650 1,697,278 2,026,570 0.69	Cumberland 2601-CDLF-19 Cumberland County C& Open Date Survey Date Years Open Fiscal Year Tons Total Tons Disposed to Date * Average Tons per Year Volume Used Volume Constructed Total Permitted Volume * Compaction Density	1/1/1998 7/13/2022 24.5 72,771.76 1,215,751.00 49,565.02 1,297,922 2,645,400 2,645,400 0.94	Cleveland 2301-CDLF-19 Cleveland County Cl Open Date Survey Date Years Open Fiscal Year Tons Total Tons Disposed to Date * Average Tons per Year Volume Used Volume Constructed Total Permitted Volume * Compaction Density
dfill 11/15/1995 4/12/2022 26.4 17,846.04 438,347.00 16,599.92 1,157,982 1,478,100 3,044,300	Dare 2803-CDLF-199 Dare County C&D Land Open Date Survey Date Years Open Fiscal Year Tons Total Tons Disposed to Date * Average Tons per Year Volume Used Volume Constructed Total Permitted Volume * Compaction Density * Remaining Volume for Future	D Unit 1/1/1998 3/18/2022 24.2 41,412.76 823,460.00 34,015.92 1,188,650 1,697,278 2,026,570	Cumberland 2601-CDLF-19 Cumberland County C& Open Date Survey Date Years Open Fiscal Year Tons Total Tons Disposed to Date * Average Tons per Year Volume Used Volume Constructed Total Permitted Volume * Compaction Density * Remaining Volume for Future	1/1/1998 7/13/2022 24.5 72,771.76 1,215,751.00 49,565.02 1,297,922 2,645,400 2,645,400	Cleveland 2301-CDLF-19 Cleveland County Cl Open Date Survey Date Years Open Fiscal Year Tons Total Tons Disposed to Date * Average Tons per Year Volume Used Volume Constructed Total Permitted Volume * Compaction Density * Remaining Volume for Future
11/15/1995 4/12/2022 26.4 17,846.04 438,347.00 16,599.92 1,157,982 1,478,100 3,044,300 0.38 320,118	Dare 2803-CDLF-199 Dare County C&D Land Open Date Survey Date Years Open Fiscal Year Tons Total Tons Disposed to Date * Average Tons per Year Volume Used Volume Constructed Total Permitted Volume * Compaction Density * Remaining Volume for Future Construction	D Unit 1/1/1998 3/18/2022 24.2 41,412.76 823,460.00 34,015.92 1,188,650 1,697,278 2,026,570 0.69 508,628	Cumberland 2601-CDLF-19 Cumberland County C& Open Date Survey Date Years Open Fiscal Year Tons Total Tons Disposed to Date * Average Tons per Year Volume Used Volume Constructed Total Permitted Volume * Compaction Density * Remaining Volume for Future Construction	1/1/1998 7/13/2022 24.5 72,771.76 1,215,751.00 49,565.02 1,297,922 2,645,400 2,645,400 0.94 1,347,478	Cleveland 2301-CDLF-19 Cleveland County Cl Open Date Survey Date Years Open Fiscal Year Tons Total Tons Disposed to Date * Average Tons per Year Volume Used Volume Constructed Total Permitted Volume * Compaction Density * Remaining Volume for Future Construction
11/15/1995 4/12/2022 26.4 17,846.04 438,347.00 16,599.92 1,157,982 1,478,100 3,044,300 0.38 320,118	Dare 2803-CDLF-199 Dare County C&D Land Open Date Survey Date Years Open Fiscal Year Tons Total Tons Disposed to Date * Average Tons per Year Volume Used Volume Constructed Total Permitted Volume * Compaction Density * Remaining Volume for Future Construction * Remaining Permitted Volume	D Unit 1/1/1998 3/18/2022 24.2 41,412.76 823,460.00 34,015.92 1,188,650 1,697,278 2,026,570 0.69 508,628 837,920	Cumberland 2601-CDLF-19 Cumberland County C& Open Date Survey Date Years Open Fiscal Year Tons Total Tons Disposed to Date * Average Tons per Year Volume Used Volume Constructed Total Permitted Volume * Compaction Density * Remaining Volume for Future Construction * Remaining Permitted Volume	1/1/1998 7/13/2022 24.5 72,771.76 1,215,751.00 49,565.02 1,297,922 2,645,400 2,645,400 0.94 1,347,478	Cleveland 2301-CDLF-19 Cleveland County Cl Open Date Survey Date Years Open Fiscal Year Tons Total Tons Disposed to Date * Average Tons per Year Volume Used Volume Constructed Total Permitted Volume * Compaction Density * Remaining Volume for Future Construction * Remaining Permitted Volume
11/15/1995 4/12/2022 26.4 17,846.04 438,347.00 16,599.92 1,157,982 1,478,100 3,044,300 0.38 320,118	Dare 2803-CDLF-199 Dare County C&D Land Open Date Survey Date Years Open Fiscal Year Tons Total Tons Disposed to Date * Average Tons per Year Volume Used Volume Constructed Total Permitted Volume * Compaction Density * Remaining Volume for Future Construction * Remaining Permitted Volume * Approximate Constructed	D Unit 1/1/1998 3/18/2022 24.2 41,412.76 823,460.00 34,015.92 1,188,650 1,697,278 2,026,570 0.69 508,628	Cumberland 2601-CDLF-19 Cumberland County C& Open Date Survey Date Years Open Fiscal Year Tons Total Tons Disposed to Date * Average Tons per Year Volume Used Volume Constructed Total Permitted Volume * Compaction Density * Remaining Volume for Future Construction * Remaining Permitted Volume * Approximate Constructed	1/1/1998 7/13/2022 24.5 72,771.76 1,215,751.00 49,565.02 1,297,922 2,645,400 2,645,400 0.94 1,347,478	Cleveland 2301-CDLF-19 Cleveland County Cl Open Date Survey Date Years Open Fiscal Year Tons Total Tons Disposed to Date * Average Tons per Year Volume Used Volume Constructed Total Permitted Volume * Compaction Density * Remaining Volume for Future Construction * Remaining Permitted Volume * Approximate Constructed
11/15/1995 4/12/2022 26.4 17,846.04 438,347.00 16,599.92 1,157,982 1,478,100 3,044,300 0.38 320,118	Dare 2803-CDLF-199 Dare County C&D Land Open Date Survey Date Years Open Fiscal Year Tons Total Tons Disposed to Date * Average Tons per Year Volume Used Volume Constructed Total Permitted Volume * Compaction Density * Remaining Volume for Future Construction * Remaining Permitted Volume	D Unit 1/1/1998 3/18/2022 24.2 41,412.76 823,460.00 34,015.92 1,188,650 1,697,278 2,026,570 0.69 508,628 837,920	Cumberland 2601-CDLF-19 Cumberland County C& Open Date Survey Date Years Open Fiscal Year Tons Total Tons Disposed to Date * Average Tons per Year Volume Used Volume Constructed Total Permitted Volume * Compaction Density * Remaining Volume for Future Construction * Remaining Permitted Volume	1/1/1998 7/13/2022 24.5 72,771.76 1,215,751.00 49,565.02 1,297,922 2,645,400 2,645,400 0.94 1,347,478	Cleveland 2301-CDLF-19 Cleveland County Cl Open Date Survey Date Years Open Fiscal Year Tons Total Tons Disposed to Date * Average Tons per Year Volume Used Volume Constructed Total Permitted Volume * Compaction Density * Remaining Volume for Future Construction * Remaining Permitted Volume
dfill 11/15/1995 4/12/2022 26.4 17,846.04 438,347.00 16,599.92 1,157,982 1,478,100 3,044,300 0.38 320,118 1,886,318 121,178.7	Dare 2803-CDLF-199 Dare County C&D Land Open Date Survey Date Years Open Fiscal Year Tons Total Tons Disposed to Date * Average Tons per Year Volume Used Volume Constructed Total Permitted Volume * Compaction Density * Remaining Volume for Future Construction * Remaining Permitted Volume * Approximate Constructed Remaining in Tons	D Unit 1/1/1998 3/18/2022 24.2 41,412.76 823,460.00 34,015.92 1,188,650 1,697,278 2,026,570 0.69 508,628 837,920 352,361.8	Cumberland 2601-CDLF-19 Cumberland County C& Open Date Survey Date Years Open Fiscal Year Tons Total Tons Disposed to Date * Average Tons per Year Volume Used Volume Constructed Total Permitted Volume * Compaction Density * Remaining Volume for Future Construction * Remaining Permitted Volume * Approximate Constructed Remaining in Tons	1/1/1998 7/13/2022 24.5 72,771.76 1,215,751.00 49,565.02 1,297,922 2,645,400 2,645,400 0.94 1,347,478 1,347,478	Cleveland 2301-CDLF-19 Cleveland County Cl Open Date Survey Date Years Open Fiscal Year Tons Total Tons Disposed to Date * Average Tons per Year Volume Used Volume Constructed Total Permitted Volume * Compaction Density * Remaining Volume for Future Construction * Remaining Permitted Volume * Approximate Constructed Remaining in Tons
dfill 11/15/1995 4/12/2022 26.4 17,846.04 438,347.00 16,599.92 1,157,982 1,478,100 3,044,300 0.38 320,118 1,886,318 121,178.7	Dare 2803-CDLF-199 Dare County C&D Land Open Date Survey Date Years Open Fiscal Year Tons Total Tons Disposed to Date * Average Tons per Year Volume Used Volume Constructed Total Permitted Volume * Compaction Density * Remaining Volume for Future Construction * Remaining Permitted Volume * Approximate Constructed Remaining in Tons * Approximate Constructed	D Unit 1/1/1998 3/18/2022 24.2 41,412.76 823,460.00 34,015.92 1,188,650 1,697,278 2,026,570 0.69 508,628 837,920 352,361.8	Cumberland 2601-CDLF-19 Cumberland County C& Open Date Survey Date Years Open Fiscal Year Tons Total Tons Disposed to Date * Average Tons per Year Volume Used Volume Constructed Total Permitted Volume * Compaction Density * Remaining Volume for Future Construction * Remaining Permitted Volume * Approximate Constructed Remaining in Tons * Approximate Constructed	1/1/1998 7/13/2022 24.5 72,771.76 1,215,751.00 49,565.02 1,297,922 2,645,400 2,645,400 0.94 1,347,478 1,347,478	Cleveland 2301-CDLF-19 Cleveland County Cl Open Date Survey Date Years Open Fiscal Year Tons Total Tons Disposed to Date * Average Tons per Year Volume Used Volume Constructed Total Permitted Volume * Compaction Density * Remaining Volume for Future Construction * Remaining Permitted Volume * Approximate Constructed Remaining in Tons * Approximate Constructed
dfill 11/15/1995 4/12/2022 26.4 17,846.04 438,347.00 16,599.92 1,157,982 1,478,100 3,044,300 0.38 320,118 1,886,318 121,178.7 7.3	Dare 2803-CDLF-199 Dare County C&D Land Open Date Survey Date Years Open Fiscal Year Tons Total Tons Disposed to Date * Average Tons per Year Volume Used Volume Constructed Total Permitted Volume * Compaction Density * Remaining Volume for Future Construction * Remaining Permitted Volume * Approximate Constructed Remaining in Tons * Approximate Constructed Remaining in Years * Remaining Constructed in Fiscal Year Tons * Approximate Total Permitted	D Unit 1/1/1998 3/18/2022 24.2 41,412.76 823,460.00 34,015.92 1,188,650 1,697,278 2,026,570 0.69 508,628 837,920 352,361.8	Cumberland 2601-CDLF-19 Cumberland County C& Open Date Survey Date Years Open Fiscal Year Tons Total Tons Disposed to Date * Average Tons per Year Volume Used Volume Constructed Total Permitted Volume * Compaction Density * Remaining Volume for Future Construction * Remaining Permitted Volume * Approximate Constructed Remaining in Tons * Approximate Constructed Remaining in Years * Remaining Constructed in Fiscal Year Tons * Approximate Total Permitted	1/1/1998 7/13/2022 24.5 72,771.76 1,215,751.00 49,565.02 1,297,922 2,645,400 2,645,400 0.94 1,347,478 1,347,478 1,262,169.6	Cleveland 2301-CDLF-19 Cleveland County Cl Open Date Survey Date Years Open Fiscal Year Tons Total Tons Disposed to Date * Average Tons per Year Volume Used Volume Constructed Total Permitted Volume * Compaction Density * Remaining Volume for Future Constructed Remaining in Tons * Approximate Constructed Remaining in Years * Remaining Constructed in Fiscal Year Tons * Approximate Total Permitted
dfill 11/15/1995 4/12/2022 26.4 17,846.04 438,347.00 16,599.92 1,157,982 1,478,100 3,044,300 0.38 320,118 1,886,318 121,178.7 7.3 6.8 714,054	Dare 2803-CDLF-199 Dare County C&D Land Open Date Survey Date Years Open Fiscal Year Tons Total Tons Disposed to Date * Average Tons per Year Volume Used Volume Constructed Total Permitted Volume * Compaction Density * Remaining Volume for Future Constructed Remaining in Tons * Approximate Constructed Remaining in Years * Remaining Constructed in Fiscal Year Tons * Approximate Total Permitted Volume Remaining in Tons	D Unit 1/1/1998 3/18/2022 24.2 41,412.76 823,460.00 34,015.92 1,188,650 1,697,278 2,026,570 0.69 508,628 837,920 352,361.8 10.4 8.5	Cumberland 2601-CDLF-19 Cumberland County C& Open Date Survey Date Years Open Fiscal Year Tons Total Tons Disposed to Date * Average Tons per Year Volume Used Volume Constructed Total Permitted Volume * Compaction Density * Remaining Volume for Future Construction * Remaining Permitted Volume * Approximate Constructed Remaining in Tons * Approximate Constructed Remaining in Years * Remaining Constructed in Fiscal Year Tons * Approximate Total Permitted Volume Remaining in Tons	1/1/1998 7/13/2022 24.5 72,771.76 1,215,751.00 49,565.02 1,297,922 2,645,400 0.94 1,347,478 1,347,478 1,262,169.6 25.5	Cleveland 2301-CDLF-19 Cleveland County Cl Open Date Survey Date Years Open Fiscal Year Tons Total Tons Disposed to Date * Average Tons per Year Volume Used Volume Constructed Total Permitted Volume * Compaction Density * Remaining Volume for Future Constructed Remaining in Tons * Approximate Constructed Remaining in Years * Remaining Constructed in Fiscal Year Tons * Approximate Total Permitted Volume Remaining in Tons
11/15/1995 4/12/2022 26.4 17,846.04 438,347.00 16,599.92 1,157,982 1,478,100 3,044,300 0.38 320,118 1,886,318 121,178.7 7.3	Dare 2803-CDLF-199 Dare County C&D Land Open Date Survey Date Years Open Fiscal Year Tons Total Tons Disposed to Date * Average Tons per Year Volume Used Volume Constructed Total Permitted Volume * Compaction Density * Remaining Volume for Future Construction * Remaining Permitted Volume * Approximate Constructed Remaining in Tons * Approximate Constructed Remaining in Years * Remaining Constructed in Fiscal Year Tons * Approximate Total Permitted	D Unit 1/1/1998 3/18/2022 24.2 41,412.76 823,460.00 34,015.92 1,188,650 1,697,278 2,026,570 0.69 508,628 837,920 352,361.8 10.4	Cumberland 2601-CDLF-19 Cumberland County C& Open Date Survey Date Years Open Fiscal Year Tons Total Tons Disposed to Date * Average Tons per Year Volume Used Volume Constructed Total Permitted Volume * Compaction Density * Remaining Volume for Future Construction * Remaining Permitted Volume * Approximate Constructed Remaining in Tons * Approximate Constructed Remaining in Years * Remaining Constructed in Fiscal Year Tons * Approximate Total Permitted Volume Remaining in Tons * Approximate Total Permitted	1/1/1998 7/13/2022 24.5 72,771.76 1,215,751.00 49,565.02 1,297,922 2,645,400 0.94 1,347,478 1,347,478 1,262,169.6 25.5	Cleveland County Cleveland Cleveland County Cleveland Cleveland County Constructed Constructed Constructed Construction Remaining Permitted Volume Approximate Constructed Remaining in Tons Approximate Constructed Constructed County Cleveland Constructed Co
dfill 11/15/1995 4/12/2022 26.4 17,846.04 438,347.00 16,599.92 1,157,982 1,478,100 3,044,300 0.38 320,118 1,886,318 121,178.7 7.3 6.8 714,054	Dare 2803-CDLF-199 Dare County C&D Land Open Date Survey Date Years Open Fiscal Year Tons Total Tons Disposed to Date * Average Tons per Year Volume Used Volume Constructed Total Permitted Volume * Compaction Density * Remaining Volume for Future Construction * Remaining Permitted Volume * Approximate Constructed Remaining in Tons * Approximate Constructed Remaining in Years * Remaining Constructed in Fiscal Year Tons * Approximate Total Permitted Volume Remaining in Tons * Approximate Total Permitted	D Unit 1/1/1998 3/18/2022 24.2 41,412.76 823,460.00 34,015.92 1,188,650 1,697,278 2,026,570 0.69 508,628 837,920 352,361.8 10.4 8.5	Cumberland 2601-CDLF-19 Cumberland County C& Open Date Survey Date Years Open Fiscal Year Tons Total Tons Disposed to Date * Average Tons per Year Volume Used Volume Constructed Total Permitted Volume * Compaction Density * Remaining Volume for Future Construction * Remaining Permitted Volume * Approximate Constructed Remaining in Tons * Approximate Constructed Remaining in Years * Remaining Constructed in Fiscal Year Tons * Approximate Total Permitted Volume Remaining in Tons	1/1/1998 7/13/2022 24.5 72,771.76 1,215,751.00 49,565.02 1,297,922 2,645,400 0.94 1,347,478 1,347,478 1,262,169.6 25.5	Cleveland 2301-CDLF-19 Cleveland County Cl Open Date Survey Date Years Open Fiscal Year Tons Total Tons Disposed to Date * Average Tons per Year Volume Used Volume Constructed Total Permitted Volume * Compaction Density * Remaining Volume for Future Constructed Remaining in Tons * Approximate Constructed Remaining in Years * Remaining Constructed in Fiscal Year Tons * Approximate Total Permitted Volume Remaining in Tons

Fedgecombe County CDLF	Edgecombe 3301-CDLF-199	7 CD	Forsyth	3412-CDLF-199	95 CD	Gaston	3606-CDLF-199)5 CD
Survey Date								
Survey Date				-		0.53		
Vears Open								
Fiscal Year Tors				-				
Total Tons Disposed to Date 495,791.00 Total Tons Disposed to Date 1,278,000 *Average Tons per Year 20,235.52 *Average Tons per Year 54,782.10 Volume Used 919,956 Volume Used 4,030,000 Volume Constructed 1,700,000 Total Permitted Volume 4,030,000 Volume Constructed 1,482,11 *Compaction Density 0.54 *Compaction Density 0.54 *Compaction Density 0.52 *Compaction Density 1.29 *Remaining Volume For Future Construction Constructio								85,757.00
*Average Tors per Year Volume Used 919,356 Volume Used 1,700,000 Volume Constructed 1,700,000 Total Permitted Volume 1,700,000 **Compaction Density **Compaction Density **Compaction Density **Remaining Volume for Future Construction **Remaining Permitted Volume **Approximate Constructed Remaining in Version **Remaining Formitted Volume **Approximate Constructed Remaining in Version **Approximate Constructed Remaining in Version **Remaining In Version **Remaining In Version **Remaining In Version **Approximate Constructed In Fiscal Volume Remaining in Version **Approximate Total Permitted Volume Remaining in Version **Approximate Total Permitted Volume Remaining in Tons **Approximate Total Permitted Volume Remaining in Tons **Approximate Total Tononage Remaining in Tons **Approximate Tot	Total Tons Disposed to Date		Total Tons			Total Tons	Disposed to Date	1,278,200.00
Volume Used				.,				54,783.21
Volume Constructed 1,700,000 Volume Constructed 1,82,11								992,400
**Total Permitted Volume **Compaction Density **Compaction Density **Compaction Density **Compaction Density **Compaction Density **Provided Construction **Construction Construction Construction Construction Construction **Provided Construction Construction Construction Construction Construction Construction Construction Remaining Permitted Volume **Approximate Constructed Remaining in Tons Constructed Remaining in Tons Constructed Remaining in Tons Constructed Remaining in Vers Constructed Constructed Remaining in Vers Constructed Co			Vol			Vol		1,482,196
*Remaining Volume for Future Construction Constructed Construction Constructed Const								1,482,196
*Remaining Volume for Future Construction *Remaining Formitted Volume *Remaining Formitted Volume *Approximate Constructed Remaining in fors *Approximate Constructed Remaining in Years *Remaining Constructed in Fiscal Year Tons *Approximate Constructed in Fiscal Year Tons *Approximate Total Permitted Volume Remaining in Tons *Approximate Total Permitted Volume Remaining in Fors *Approximate Total Tonnage Remaining in F	Compaction Density							
Remaining Permitted Volume *Remaining Permitted Volume *Approximate Constructed Remaining in Tons *Approximate Constructed Remaining in Years *Remaining in Years *Remaining in Years *Remaining Nears *Remaining Constructed in Fiscal Year Tons *Approximate Constructed in Fiscal Year Tons *Approximate Constructed in Fiscal Year Tons *Approximate Total Permitted Yolume Remaining in Tons *Approximate Total Permitted Volume Remaining in Years *Approximate Total Permi	, , , , , , , , , , , , , , , , , , , ,							489,796
*Approximate Constructed Remaining in Tons *Approximate Constructed Remaining in Tons *Approximate Constructed Remaining in Years *Approximate Constructed in Fiscal Year Tons *Approximate Total Permitted Yolume Remaining in Tons *Approximate Total Permitted Yolume Remaining in Years *Approximate Year *Approximate Ye	•				- 1-7-1-			,
*Approximate Constructed Remaining in Years	* Remaining Permitted Volume	780,044	* Remaining P	ermitted Volume	840,942	* Remaining P	ermitted Volume	489,796
*Approximate Constructed Remaining in Years *Remaining Constructed in Fiscal Year Tons *Remaining Constructed in Fiscal Year Tons *Approximate Total Permitted Volume Remaining in Tons *Approximate Total Permitted Volume Remaining in Years *Approximate Total Permitted Volume Remaining in Tons *Approximate Total Tonnage Remaining in Years *Approximate Total Tonnage Remaining in Years *Approximate Total Tonnage Remaining in Fiscal Year Tons *Approximate Total Tonnage Remaining in Fiscal Year Tons *Greene 4002-CD1-1997 CD Gülford 4013-CD17-1998 CD Gülford 4013-CD17-1998 Open Date 3/11/1998 Open Date 3/11/1999 Open Date 3/11/1999 Open Date 3/11/1999 Open Date 3/11/1999 Open Date 3/11/199	* Approximate Constructed	420,388.4	* Approxin	nate Constructed	438,291.6	* Approxim	ate Constructed	630,851.7
* Remaining In Years * Remaining Constructed in Fiscal Year Tons * Approximate Total Permitted Volume Remaining in Years * Approximate Total Permitted Volume Remaining in Years * Approximate Total Tonnage Remaining in Fiscal Year Tons * Approximate Total Tonnage Remaining in Fiscal Year Tons * Approximate Total Tonnage Remaining in Fiscal Year Tons * Approximate Total Tonnage Remaining in Fiscal Year Tons * Approximate Total Tonnage Remaining in Fiscal Year Tons * Approximate Total Tonnage Remaining in Fiscal Year Tons * Approximate Total Tonnage Remaining in Fiscal Year Tons * Approximate Total Tonnage Remaining in Fiscal Year Tons * Approximate Total Tonnage Remaining in Fiscal Year Tons * Approximate Total Tonnage Remaining in Fiscal Year Tons * Approximate Total Tonnage Remaining in Fiscal Year Tons * Approximate Total Tonnage Remaining in Fiscal Year Tons * Approximate Total Tonnage Remaining in Fiscal Year Tons * Approximate Total Tonnage Remaining in Fiscal Year Tons * Survey Date * 3/11/2998 * Gpen Date * 1/1/1998 * Gpen Date								
*Remaining Constructed in Fiscal Year Tons Yolume Remaining in Years Yolume Xing Xing Xing Xing Xing Xing Xing Xing		20.8	P.P.		6.7			11.5
*Approximate Total Permitted Volume Remaining in Tons Volume Remaining in Voors Volume Remaining in Voors Volume Remaining				_				
*Approximate Total Permitted Volume Remaining in Tons *Approximate Total Permitted Volume Remaining in Years *Approximate Total Tonnage Remaining in Years *Approximate Total Tonnage Remaining in Fiscal Year Tons Greene 4002-CDIF-1997 CD Guilford 4103-CDIF-1998 CD Guilford 4116-CDIF-2012 CDIF-1998 CD GUILF-1998		28.9	* Remaining Con		16.5	* Remaining Cons		7.4
*Approximate Total Permitted Volume Remaining in Tons Volume Remaining in Years Volume Remaining in Fiscal Year Tons Greene 4002-CUPL-1997 CD Guilford 4116-CUPL-2012 CD Greene County CDLF Greensboro, City of White Street Landfill Wil High Point Landfill, LLC Open Date 1/1/1998 Open Date 1/1/1/1998 Open D				Year Tons			Year Tons	
*Approximate Total Permitted Volume Remaining in Years		420,388			438,292			630,852
Volume Remaining in Years * Approximate Total Tonnage Remaining in Fiscal Year Tons Greene 4002-CDLF-1997 CD Guilford 4103-CDLF-1998 CD Guilford 4116-CDLF-2012 CD Greene County CDLF Greensboro, City of White Street Landfill Open Date 1/1/1998 Open Date 1/1/1998 Open Date Survey Date 3/11/2022 Survey Date 6/17/2022 Survey Date 6/17/2022 Survey Date 1/6/202 Years Open 24.2 Years Open 24.5 Years Open 17.9 Fiscal Year Tons 1,829.05 Fiscal Year Tons 50,733.09 Fiscal Year Tons 50,733.09 Fiscal Year Tons 75,807.1 Total Tons Disposed to Date 52,143.00 Total Tons Disposed to Date 2,011,903.00 Total Tons Disposed to Date 74,4007 Volume Used 1,876,833 Volume Used 104,955 Volume Constructed 471,466 Volume Constructed 2,370,000 Volume Constructed 104,955 Volume Constructed 471,466 Total Permitted Volume 2,370,000 Total Permitted Volume 471,466 Total Permitted Volume 297,459 *Remaining Volume for Future Construction Remaining in Tons Permitted Volume 297,459 *Remaining Permitted Volume 493,167 *Remaining Permitted Volume 493,167 *Remaining in Tons Permitted Volume 48.7 *Remaining in Tons Permi								
*Approximate Total Tonnage Remaining in Fiscal Year Tons Greene Country CDLF Greene Co		20.8			6.7			11.5
Remaining in Fiscal Year Tons Greene 4002-CDIF-1997 CD Guilford 4103-CDIF-1998 CD Guilford 4116-CDIF-2012 CD Greene County CDLF Greensboro, City of White Street Landfill WI High Point Landfill, LLC Open Date 1/1/1998 Open Date 1/1/1998 Open Date 2/4/200 Survey Date 3/11/2022 Survey Date 6/17/2022 Survey Date 1/6/202 Years Open 24.2 Years Open 24.5 Years Open 17.9 Fiscal Year Tons 1,829.05 Fiscal Year Tons 50,733.09 Fiscal Year Tons 75,807.3 Total Tons Disposed to Date 2,143.00 Total Tons Disposed to Date 2,011,903.00		28.0		_	16.5			7.4
Greene 4002-CDLF-1997 CD Guilford 4103-CDLF-1998 CD Guilford 4116-CDLF-2012 CD Greensboro, City of White Street Landfill WI High Point Landfill, LLC Open Date 1/1/1998 Open Date 1/1/1998 Open Date 3/11/2022 Survey Date 6/17/2022 Survey Date 6/17/2022 Survey Date 1/6/202 Years Open 24.2 Years Open 24.5 Years Open 17.9 Fiscal Year Tons 1,829.05 Fiscal Year Tons 50,733.09 Fiscal Year Tons 75,807.3 Total Tons Disposed to Date 52,143.00 Total Tons Disposed to Date 52,143.00 Total Tons Disposed to Date 74.45 Yolume Used 174,007 Volume Used 1,876,833 Volume Used 174,007 Volume Used 1,876,833 Volume Used 104,95 Volume Constructed 471,466 Volume Constructed 2,370,000 Total Permitted Volume 2,467,43 Compaction Density 0.30 *Compaction Density 1.07 *Compaction Density 0.30 *Compaction Density 1.07 *Compaction Density 0.50 *Remaining Volume for Future Construction Constructed Approximate C		20.9		9	10.3			7.4
Open Date Survey Date 3/11/2022 Survey Date 6/17/2022 Survey Date 1/6/202 Years Open 24.2 Years Open 24.5 Years Open 17.9 Fiscal Year Tons 1,829.05 Fiscal Year Tons 50,733.09 Fiscal Year Tons 75,807.3 Total Tons Disposed to Date 2,143.00 Total Tons Disposed to Date 2,011,903.00 Total Tons Disposed to Date 2,155.66 *Average Tons per Year 3,270,000 Total Tons Disposed to Date 2,011,903.00 Total Tons Premated Volume Remaining Premated Volume Remaining in Years Premate 2,011,903.00 Tota		7 CD			98 CD			2 CD
Survey Date 3/11/2022 Survey Date 6/17/2022 Survey Date 1/6/202 Years Open 24.2 Years Open 24.5 Years Open 17.9 Fiscal Year Tons 1,829.05 Fiscal Year Tons 50,733.09 Fiscal Year Tons 75,807.3 Total Tons Disposed to Date 52,143.00 Total Tons Disposed to Date 2,011,903.00 Total Tons Disposed to Date 52,542.0 * Average Tons per Year 2,155.66 * Average Tons per Year Volume Used 174,007 Volume Used 1,876,833 Volume Used 104,95 Volume Constructed 471,466 Volume Constructed 2,370,000 Volume Constructed 2,467,43 Total Permitted Volume 471,466 Total Permitted Volume 2,370,000 Total Permitted Volume 4,773,96 * Compaction Density 0.30 * Compaction Density 1.07 * Compaction Density 0.50 * Remaining Volume for Future Construction Construction Construction Construction Remaining Permitted Volume 297,459 * Remaining Permitted Volume 493,167 * Remaining Volume for Future Constructed Remaining in Tons Remaining in Tons Remaining in Tons Remaining in Tons Remaining in Years * Approximate Constructed Remaining in Years Approximate Constructed In Fiscal Year Tons * Approximate Total Permitted Volume Remaining in Tons Approximate Total Permitted Volume Remaining in Years Approximate Total Permitted V	Greene County CDL	F	Greensbor	o, City of White Str	eet Landfill	WIE	ligh Point Landfill,	LLC
Years Open 24.2 Years Open 24.5 Years Open 17.9 Fiscal Year Tons 1,829.05 Fiscal Year Tons 50,733.09 Fiscal Year Tons 75,807.3 Total Tons Disposed to Date 52,143.00 Total Tons Disposed to Date 2,011,903.00 Total Tons Disposed to Date 52,542.0 * Average Tons per Year 2,155.66 * Average Tons per Year 82,262.13 * Average Tons per Year 2,931.7 Volume Used 174,007 Volume Used 1,876,833 Volume Used 104,95 Volume Constructed 471,466 Volume Constructed 2,370,000 Volume Constructed 2,467,46 Total Permitted Volume 471,466 Total Permitted Volume 2,370,000 Total Permitted Volume 4,773,96 * Compaction Density 0.30 * Compaction Density 1.07 * Compaction Density 0.50 * Remaining Volume for Future 297,459 * Remaining Volume for Future Construction Construction * Remaining Permitted Volume 4,669,00 * Approximate Constructed Remaining in Tons Remaining in Tons Remaining in Tons * Approximate Constructed Remaining in Years * Approximate Constructed In Fiscal Year Tons Year Oolume Remaining in Tons * Approximate Total Permitted Volume Remaining in Tons * Approximate Total Permitted Volume Remaining in Tons Year Oolume Remaining in Tons Yolume Remaining in Years Yo	Open Date	1/1/1998		Open Date	1/1/1998		Open Date	2/4/2004
Fiscal Year Tons Fiscal Year Tons Total Tons Disposed to Date 52,143.00 Total Tons Disposed to Date 2,011,903.00 Total Tons Disposed to Date 52,143.00 Total Tons Disposed to Date 2,011,903.00 Total Tons Disposed to Date 52,542.0 *Average Tons per Year Volume Used 174,007 Volume Used 1,876,833 Volume Used 104,95 Volume Constructed 471,466 Volume Constructed 2,370,000 Volume Constructed 2,370,000 Volume Constructed 773,96 *Compaction Density Total Permitted Volume *Compaction Density Total Permitted Volume Permitted Volume Total Permitted Volume Permitted Volume Remaining in Tons Total Permitted Volume Remaining in Tons Total Permitted Volume Remaining in Tons Total Permitted Volume Remaining in Years Total Permitted V	Survey Date	3/11/2022		Survey Date	6/17/2022		Survey Date	1/6/2022
Total Tons Disposed to Date 52,143.00 Total Tons Disposed to Date 2,011,903.00 Total Tons Disposed to Date 52,542.00 *Average Tons per Year 2,155.66 *Average Tons per Year 82,262.13 *Average Tons per Year 2,931.7 *Approximate Total Permitted Volume 471,466 *Average Tons Per Year Volume Used 1,876,833 *Volume Used 104,95 *Approximate Total Permitted Volume 471,466 *Volume Constructed 2,370,000 *Volume Constructed 2,467,43 *Approximate Total Permitted Volume 471,466 *Total Permitted Volume 2,370,000 *Total Permitted Volume 4,773,96 *Compaction Density 0.30 *Compaction Density 1.07 *Compaction Density 0.50 *Compaction Density 1.07 *Compaction Density 0.50 *Compaction Density 0.50 *Construction Construction Construction Construction Construction Construction Construction Construction Construction Construction *Approximate Constructed Remaining in Tons Approximate Constructed Remaining in Years *Approximate Constructed Nemaining Constructed Nemaining Constructed Nemaining Constructed Nemaining in Years *Approximate Total Permitted Volume Remaining in Tons *Approximate Total Permitted Volume Remaining in Tons *Approximate Total Permitted Volume Remaining in Tons *Approximate Total Permitted Volume Remaining in Years *Approximate Total Permitted Volume Remaining	Years Open	24.2		Years Open	24.5		Years Open	17.9
*Average Tons per Year 2,155.66 *Average Tons per Year 8,2,62.13 *Average Tons per Year 2,931.7 Volume Used 174,007 Volume Used 1,876,833 Volume Used 104,95 Volume Constructed 471,466 Volume Constructed 2,370,000 Volume Constructed 2,467,43 Total Permitted Volume 471,466 Total Permitted Volume 2,370,000 Total Permitted Volume 4,773,96 *Compaction Density 0.30 *Compaction Density 1.07 *Compaction Density 0.50 *Remaining Volume for Future Construction Remaining Permitted Volume 493,167 *Remaining Permitted Volume 4,669,03 *Approximate Constructed Remaining in Tons Approximate Constructed Remaining in Years Remaining in Years Approximate Constructed In Fiscal Year Tons Year Tons Approximate Total Permitted Volume Remaining in Tons Approximate Total Permitted Volume Remaining in Tons Approximate Total Permitted Volume Remaining in Years Volume Remaining in Years Approximate Total Permitted Volume Remaining in Tons Approximate Total Permitted Volume Remaining in Tons Volume Remaining in Years	Fiscal Year Tons	1,829.05		Fiscal Year Tons	50,733.09		Fiscal Year Tons	75,807.27
Volume Used 174,007 Volume Used 1,876,833 Volume Used 104,95 Volume Constructed 471,466 Volume Constructed 2,370,000 Volume Constructed 2,467,43 Total Permitted Volume 471,466 Total Permitted Volume 2,370,000 Total Permitted Volume 4,773,96 * Compaction Density 0.30 * Compaction Density 1.07 * Compaction Density 0.50 * Remaining Volume for Future Construction Constructed Remaining in Tons Approximate Constructed Remaining in Years * Remaining Constructed Remaining in Years Approximate Constructed In Fiscal Year Tons * Approximate Total Permitted Volume Remaining in Tons Approximate Total Permitted Volume Remaining in Tons Volume Remaining in Years	Total Tons Disposed to Date	52,143.00	Total Tons	Disposed to Date	2,011,903.00	Total Tons	Disposed to Date	52,542.00
Volume Constructed Volume Constructed Volume Constructed Volume Constructed Z,370,000 Volume Constructed Z,467,43 Volume Constructed Z,370,000 Volume Constructed Z,467,43 Volume Constructed Z,370,000 Total Permitted Volume X Compaction Density * Remaining Volume for Future Construction * Remaining Permitted Volume * Remaining Permitted Volume X Approximate Constructed Remaining in Tons * Approximate Constructed Remaining in Years * Remaining Constructed in Fiscal Year Tons * Approximate Total Permitted Volume Remaining in Tons * Approximate Total Permitted Volume Remaining in Years	* Average Tons per Year	2,155.66	* Avera	age Tons per Year	82,262.13	* Avera	ge Tons per Year	2,931.71
Total Permitted Volume 471,466 Total Permitted Volume 2,370,000 Total Permitted Volume 4,773,96 * Compaction Density 0.30 * Compaction Density 1.07 * Remaining Volume for Future Construction Construction * Remaining Permitted Volume 297,459 * Remaining Permitted Volume * Remaining Permitted Volume 297,459 * Remaining Permitted Volume 493,167 * Remaining Permitted Volume Approximate Constructed Remaining in Tons * Approximate Constructed Remaining in Tons * Approximate Constructed Remaining in Years * Remaining Constructed Remaining in Years * Remaining Constructed in Fiscal Year Tons * Approximate Total Permitted Volume Remaining in Tons * Approximate Total Permitted Volume Remaining in Years	Volume Used	174,007		Volume Used	1,876,833		Volume Used	104,957
* Compaction Density 0.30 * Compaction Density 1.07 * Compaction Density 0.50 * Remaining Volume for Future Construction Constructed Constructed Constructed Septimal Septimal Constructed Septimal Constructed Remaining in Tons Approximate Constructed Remaining in Tons Constructed Remaining in Years Approximate Constructed Remaining in Years Approximate Constructed Remaining in Years Approximate Constructed In Fiscal Year Tons Year Tons Year Tons Approximate Total Permitted Volume Remaining in Tons Approximate Total Permitted Volume Remaining in Years Year Total Permitted Volume Remaining in Years Yolume Remaining in Years	Volume Constructed	471,466	Vol	ume Constructed	2,370,000	Vol	ume Constructed	2,467,437
* Remaining Volume for Future Construction * Remaining Permitted Volume Approximate Constructed Remaining in Tons * Approximate Constructed Remaining in Years * Remaining Constructed In Fiscal Year Tons * Approximate Total Permitted Volume Remaining in Years * Remaining Nolume for Future Construction * Remaining Permitted Volume 493,167 * Approximate Constructed 528,658.7 * Approximate Constructed 403.4 * Remaining in Years * Remaining in Years * Remaining in Years * Remaining Permitted Volume 493,167 * Approximate Constructed 528,658.7 * Remaining Constructed in Fiscal Year Tons * Approximate Total Permitted Volume Remaining in Tons * Approximate Total Permitted Volume Remaining in Years	Total Permitted Volume	471,466	Total P	ermitted Volume	2,370,000	Total P	ermitted Volume	4,773,968
Construction * Remaining Permitted Volume 297,459 * Remaining Permitted Volume 493,167 * Remaining Permitted Volume 493,167 * Remaining Permitted Volume 493,167 * Approximate Constructed Remaining in Tons * Approximate Constructed Remaining in Tons * Approximate Constructed Remaining in Years * Remaining in Years * Remaining Constructed in Fiscal Year Tons * Approximate Total Permitted Volume Remaining in Years Volume Remaining in Years * Approximate Total Permitted Volume Remaining in Years Volume Remaining in Years Volume Remaining in Years Volume Remaining in Years	* Compaction Density	0.30	* Co	mpaction Density	1.07	* Cor	npaction Density	0.50
* Remaining Permitted Volume * Approximate Constructed Remaining in Tons * Approximate Constructed Remaining in Tons * Approximate Constructed Remaining in Years * Approximate Constructed Remaining in Years * Approximate Constructed Remaining in Years * Remaining Constructed In Fiscal Year Tons * Approximate Total Permitted Volume Remaining in Years	* Remaining Volume for Future	297,459	* Remaining V	olume for Future	493,167	* Remaining Vo	olume for Future	2,362,480
* Approximate Constructed Remaining in Tons Remaining in Years Remaining in Years Remaining in Years Remaining Constructed Remaining in Years Remaining Constructed in Fiscal Year Tons Remaining Constructed In Fiscal Year Tons Remaining in Years Remaining in Years Remaining in Years Remaining In Tons Remaining in Years Remaining In Tons Remaining in Years Remaining In Tons Remaining In Tons Remaining In Years Paproximate Constructed In 1,182,661 1,182,661 1,182,661 1,182,661 1,182,661 10.4 *Approximate Constructed Remaining In Years Remaining In Years Paproximate Constructed In 1,182,661 1,	Construction			Construction			Construction	
Remaining in Tons * Approximate Constructed Remaining in Years * Remaining Constructed In Fiscal Year Tons * Approximate Total Permitted Volume Remaining in Years	* Remaining Permitted Volume	297,459	* Remaining P	ermitted Volume	493,167	* Remaining P	ermitted Volume	4,669,011
* Approximate Constructed Remaining in Years * Remaining Constructed in Fiscal Year Tons * Approximate Total Permitted Volume Remaining in Years		89,136.7			528,658.7			1,182,669.3
Remaining in Years * Remaining Constructed in Fiscal Year Tons * Approximate Total Permitted Volume Remaining in Years		41.4		_	6.4			403.4
* Remaining Constructed in Fiscal Year Tons * Approximate Total Permitted Volume Remaining in Years		41.4			0.4			403.4
Year Tons * Approximate Total Permitted Volume Remaining in Tons * Approximate Total Permitted Volume Remaining in Tons * Approximate Total Permitted Volume Remaining in Years Year Tons * Approximate Total Permitted Volume Remaining in Years Year Tons * Approximate Total Permitted Volume Remaining in Years Year Tons * Approximate Total Permitted Volume Remaining in Years Year Tons * Approximate Total Permitted Volume Remaining in Years Year Tons * Approximate Total Permitted Volume Remaining in Years Year Tons * Approximate Total Permitted Volume Remaining in Years Year Tons * Approximate Total Permitted Volume Remaining in Years Year Tons * Approximate Total Permitted Volume Remaining in Years		48.7		_	10.4			15.6
* Approximate Total Permitted Volume Remaining in Tons * Approximate Total Permitted Volume Remaining in Tons * Approximate Total Permitted Volume Remaining in Years	_	40.7	ivernalling con		20.4	Remaining Cons		13.0
Volume Remaining in Tons Volume Remaining in Tons Volume Remaining in Tons * Approximate Total Permitted 41.4 * Approximate Total Permitted 6.4 * Approximate Total Permitted 797.3 Volume Remaining in Years Volume Remaining in Years Volume Remaining in Years Volume Remaining in Years		89,137	* Approximate		528.659	* Approximate		2,337,330
* Approximate Total Permitted 41.4 * Approximate Total Permitted 6.4 * Approximate Total Permitted 797.3 Volume Remaining in Years Volume Remaining in Years		03,201			220,000			2,007,000
		41.4			6.4			797.3
	Volume Remaining in Years		Volume Re	emaining in Years		Volume Re	maining in Years	
* Approximate Total Tonnage 48.7 * Approximate Total Tonnage 10.4 * Approximate Total Tonnage 30.8 Remaining in Fiscal Year Tons Remaining in Fiscal Year Tons		48.7			10.4			30.8

C. III		11-11/ 4304 CD1 F 30	40	11	
Guilford 4117-CDLF-200		Halifax 4204-CDLF-20		Harnett 4302-CDLF-201	
A-1 Sandrock C&D Lar		Halifax County Land		Harnett County Dunn-Erwin Co	
Open Date	4/19/2009	Open Date	6/3/2016	Open Date	1/1/1998
Survey Date	4/19/2022	Survey Date	7/19/2022	Survey Date	6/9/2022
Years Open	13.0	Years Open	6.1	Years Open	24.4
Fiscal Year Tons	104,313.00	Fiscal Year Tons	4,536.66	Fiscal Year Tons	30,983.95
Total Tons Disposed to Date	1,085,976.00	Total Tons Disposed to Date	4,552.68	Total Tons Disposed to Date	425,120.00
* Average Tons per Year	83,541.01	* Average Tons per Year	743.35	* Average Tons per Year	17,397.77
Volume Used	1,844,408	Volume Used	13,700	Volume Used	818,654
Volume Constructed	2,240,000	Volume Constructed	73,129	Volume Constructed	2,047,985
Total Permitted Volume	2,240,000	Total Permitted Volume	73,129	Total Permitted Volume	2,047,985
Compaction Density	0.59	Compaction Density	0.33	Compaction Density	0.52
* Remaining Volume for Future	395,592	* Remaining Volume for Future	59,429	* Remaining Volume for Future	1,229,331
* Remaining Permitted Volume	395,592	* Remaining Permitted Volume	59,429	* Remaining Permitted Volume	1,229,331
-					
* Approximate Constructed Remaining in Tons	232,922.1	* Approximate Constructed Remaining in Tons	19,749.0	* Approximate Constructed Remaining in Tons	638,381.0
* Approximate Constructed Remaining in Years	2.8	* Approximate Constructed Remaining in Years	26.6	* Approximate Constructed Remaining in Years	36.7
* Remaining Constructed in Fiscal Year Tons	2.2	* Remaining Constructed in Fiscal Year Tons	4.4	* Remaining Constructed in Fiscal Year Tons	20.6
* Approximate Total Permitted	232,922	* Approximate Total Permitted	19,749	* Approximate Total Permitted	638,381
Volume Remaining in Tons * Approximate Total Permitted	2.8	Volume Remaining in Tons * Approximate Total Permitted	26.6	Volume Remaining in Tons * Approximate Total Permitted	36.7
Volume Remaining in Years		Volume Remaining in Years		Volume Remaining in Years	
* Approximate Total Tonnage	2.2	* Approximate Total Tonnage	4.4	* Approximate Total Tonnage	20.6
Remaining in Fiscal Year Tons		Remaining in Fiscal Year Tons		Remaining in Fiscal Year Tons	
Remaining in Fiscal Year Tons Harnett 4303-CDLF-19	97 CD	Jones 5203-CDLF-20	13 CD	Lenoir 5403-CDLF-199	7 CD
Harnett 4303-CDLF-199		Jones 5203-CDLF-20		Lenoir 5403-CDLF-199	
Harnett 4303-CDLF-199 Harnett Co. Anderson Creek C	C&D Landfill	Jones 5203-CDLF-20 The Maysville Construction and D	emolition Landfill	Lenoir 5403-CDLF-199 Lenoir County CDLF	
Harnett Co. Anderson Creek (Open Date	28D Landfill 12/1/1996	Jones 5203-CDLF-20 The Maysville Construction and D Open Date	emolition Landfill 4/6/2015	Lenoir 5403-CDLF-199 Lenoir County CDLF Open Date	1/1/1998
Harnett 4303-CDLF-19: Harnett Co. Anderson Creek (Open Date Survey Date	28D Landfill 12/1/1996 6/9/2022	Jones 5203-CDLF-20 The Maysville Construction and Do Open Date Survey Date	4/6/2015 7/23/2020	Lenoir 5403-CDLF-199 Lenoir County CDLF Open Date Survey Date	1/1/1998 5/25/2022
Harnett 4303-CDLF-19: Harnett Co. Anderson Creek (Open Date Survey Date Years Open	28D Landfill 12/1/1996 6/9/2022 25.5	Jones 5203-CDLF-20 The Maysville Construction and D Open Date Survey Date Years Open	4/6/2015 7/23/2020 5.3	Lenoir 5403-CDLF-199 Lenoir County CDLF Open Date Survey Date Years Open	1/1/1998 5/25/2022 24.4
Harnett 4303-CDLF-19: Harnett Co. Anderson Creek (Open Date Survey Date Years Open Fiscal Year Tons	28.D Landfill 12/1/1996 6/9/2022 25.5 16,957.81	Jones 5203-CDLF-20 The Maysville Construction and D Open Date Survey Date Years Open Fiscal Year Tons	4/6/2015 7/23/2020 5.3 68,150.85	Lenoir 5403-CDLF-199 Lenoir County CDLF Open Date Survey Date Years Open Fiscal Year Tons	1/1/1998 5/25/2022 24.4 29,293.26
Harnett 4303-CDLF-19: Harnett Co. Anderson Creek (Open Date Survey Date Years Open Fiscal Year Tons Total Tons Disposed to Date	28.D Landfill 12/1/1996 6/9/2022 25.5 16,957.81 259,689.00	Jones 5203-CDLF-20 The Maysville Construction and D Open Date Survey Date Years Open Fiscal Year Tons Total Tons Disposed to Date	4/6/2015 7/23/2020 5.3 68,150.85 52,831.62	Lenoir 5403-CDLF-199 Lenoir County CDLF Open Date Survey Date Years Open Fiscal Year Tons Total Tons Disposed to Date	1/1/1998 5/25/2022 24.4 29,293.26 365,223.60
Harnett 4303-CDLF-19: Harnett Co. Anderson Creek (Open Date Survey Date Years Open Fiscal Year Tons Total Tons Disposed to Date * Average Tons per Year	28.D Landfill 12/1/1996 6/9/2022 25.5 16,957.81 259,689.00 10,176.10	Jones 5203-CDLF-20 The Maysville Construction and D Open Date Survey Date Years Open Fiscal Year Tons Total Tons Disposed to Date * Average Tons per Year	emolition Landfill 4/6/2015 7/23/2020 5.3 68,150.85 52,831.62 9,972.48	Lenoir 5403-CDLF-199 Lenoir County CDLF Open Date Survey Date Years Open Fiscal Year Tons Total Tons Disposed to Date * Average Tons per Year	1/1/1998 5/25/2022 24.4 29,293.26 365,223.60 14,971.71
Harnett 4303-CDLF-19: Harnett Co. Anderson Creek (Open Date Survey Date Years Open Fiscal Year Tons Total Tons Disposed to Date * Average Tons per Year Volume Used	28D Landfill 12/1/1996 6/9/2022 25.5 16,957.81 259,689.00 10,176.10 588,319	Jones 5203-CDLF-20 The Maysville Construction and Do Open Date Survey Date Years Open Fiscal Year Tons Total Tons Disposed to Date * Average Tons per Year Volume Used	emolition Landfill 4/6/2015 7/23/2020 5.3 68,150.85 52,831.62 9,972.48 66,038	Lenoir 5403-CDLF-199 Lenoir County CDLF Open Date Survey Date Years Open Fiscal Year Tons Total Tons Disposed to Date * Average Tons per Year Volume Used	1/1/1998 5/25/2022 24.4 29,293.26 365,223.60 14,971.71 602,134
Harnett 4303-CDLF-19: Harnett Co. Anderson Creek C Open Date Survey Date Years Open Fiscal Year Tons Total Tons Disposed to Date * Average Tons per Year Volume Used Volume Constructed	28D Landfill 12/1/1996 6/9/2022 25.5 16,957.81 259,689.00 10,176.10 588,319 618,779	Jones 5203-CDLF-20 The Maysville Construction and Do Open Date Survey Date Years Open Fiscal Year Tons Total Tons Disposed to Date * Average Tons per Year Volume Used Volume Constructed	emolition Landfill 4/6/2015 7/23/2020 5.3 68,150.85 52,831.62 9,972.48 66,038 297,087	Lenoir 5403-CDLF-199 Lenoir County CDLF Open Date Survey Date Years Open Fiscal Year Tons Total Tons Disposed to Date * Average Tons per Year Volume Used Volume Constructed	1/1/1998 5/25/2022 24.4 29,293.26 365,223.60 14,971.71 602,134 630,432
Harnett 4303-CDLF-19: Harnett Co. Anderson Creek (Open Date Survey Date Years Open Fiscal Year Tons Total Tons Disposed to Date * Average Tons per Year Volume Used Volume Constructed Total Permitted Volume * Compaction Density * Remaining Volume for Future	28.D Landfill 12/1/1996 6/9/2022 25.5 16,957.81 259,689.00 10,176.10 588,319 618,779 1,121,930	Jones 5203-CDLF-20 The Maysville Construction and D Open Date Survey Date Years Open Fiscal Year Tons Total Tons Disposed to Date * Average Tons per Year Volume Used Volume Constructed Total Permitted Volume * Compaction Density * Remaining Volume for Future	emolition Landfill 4/6/2015 7/23/2020 5.3 68,150.85 52,831.62 9,972.48 66,038 297,087 586,764	Lenoir 5403-CDLF-199 Lenoir County CDLF Open Date Survey Date Years Open Fiscal Year Tons Total Tons Disposed to Date * Average Tons per Year Volume Used Volume Constructed Total Permitted Volume * Compaction Density * Remaining Volume for Future	1/1/1998 5/25/2022 24.4 29,293.26 365,223.60 14,971.71 602,134 630,432 1,126,540
Harnett 4303-CDLF-19: Harnett Co. Anderson Creek (Open Date Survey Date Years Open Fiscal Year Tons Total Tons Disposed to Date * Average Tons per Year Volume Used Volume Constructed Total Permitted Volume * Compaction Density * Remaining Volume for Future Construction	28.D Landfill 12/1/1996 6/9/2022 25.5 16,957.81 259,689.00 10,176.10 588,319 618,779 1,121,930 0.44 30,460	Jones 5203-CDLF-20 The Maysville Construction and D Open Date Survey Date Years Open Fiscal Year Tons Total Tons Disposed to Date * Average Tons per Year Volume Used Volume Constructed Total Permitted Volume * Compaction Density * Remaining Volume for Future Construction	emolition Landfill 4/6/2015 7/23/2020 5.3 68,150.85 52,831.62 9,972.48 66,038 297,087 586,764 0.80 231,049	Lenoir 5403-CDLF-199 Lenoir County CDLF Open Date Survey Date Years Open Fiscal Year Tons Total Tons Disposed to Date * Average Tons per Year Volume Used Volume Constructed Total Permitted Volume * Compaction Density * Remaining Volume for Future Construction	1/1/1998 5/25/2022 24.4 29,293.26 365,223.60 14,971.71 602,134 630,432 1,126,540 0.61 28,298
Harnett 4303-CDLF-19: Harnett Co. Anderson Creek (Open Date Survey Date Years Open Fiscal Year Tons Total Tons Disposed to Date * Average Tons per Year Volume Used Volume Constructed Total Permitted Volume * Compaction Density * Remaining Volume for Future Construction * Remaining Permitted Volume * Approximate Constructed	28.D Landfill 12/1/1996 6/9/2022 25.5 16,957.81 259,689.00 10,176.10 588,319 618,779 1,121,930 0.44	Jones 5203-CDLF-20 The Maysville Construction and D Open Date Survey Date Years Open Fiscal Year Tons Total Tons Disposed to Date * Average Tons per Year Volume Used Volume Constructed Total Permitted Volume * Compaction Density * Remaining Volume for Future Construction * Remaining Permitted Volume * Approximate Constructed	emolition Landfill 4/6/2015 7/23/2020 5.3 68,150.85 52,831.62 9,972.48 66,038 297,087 586,764 0.80	Lenoir 5403-CDLF-199 Lenoir County CDLF Open Date Survey Date Years Open Fiscal Year Tons Total Tons Disposed to Date * Average Tons per Year Volume Used Volume Constructed Total Permitted Volume * Compaction Density * Remaining Volume for Future Construction * Remaining Permitted Volume * Approximate Constructed	1/1/1998 5/25/2022 24.4 29,293.26 365,223.60 14,971.71 602,134 630,432 1,126,540 0.61
Harnett 4303-CDLF-19: Harnett Co. Anderson Creek (Open Date Survey Date Years Open Fiscal Year Tons Total Tons Disposed to Date * Average Tons per Year Volume Used Volume Constructed Total Permitted Volume * Compaction Density * Remaining Volume for Future Construction * Remaining Permitted Volume * Approximate Constructed Remaining in Tons * Approximate Constructed	28.D Landfill 12/1/1996 6/9/2022 25.5 16,957.81 259,689.00 10,176.10 588,319 618,779 1,121,930 0.44 30,460 533,611	The Maysville Construction and D Open Date Survey Date Years Open Fiscal Year Tons Total Tons Disposed to Date * Average Tons per Year Volume Used Volume Constructed Total Permitted Volume * Compaction Density * Remaining Volume for Future Construction * Remaining Permitted Volume * Approximate Constructed Remaining in Tons * Approximate Constructed	emolition Landfill 4/6/2015 7/23/2020 5.3 68,150.85 52,831.62 9,972.48 66,038 297,087 586,764 0.80 231,049	Lenoir 5403-CDLF-199 Lenoir County CDLF Open Date Survey Date Years Open Fiscal Year Tons Total Tons Disposed to Date * Average Tons per Year Volume Used Volume Constructed Total Permitted Volume * Compaction Density * Remaining Volume for Future Construction * Remaining Permitted Volume * Approximate Constructed Remaining in Tons * Approximate Constructed	1/1/1998 5/25/2022 24.4 29,293.26 365,223.60 14,971.71 602,134 630,432 1,126,540 0.61 28,298
Harnett 4303-CDLF-19: Harnett Co. Anderson Creek (Open Date Survey Date Years Open Fiscal Year Tons Total Tons Disposed to Date Average Tons per Year Volume Used Volume Constructed Total Permitted Volume * Compaction Density * Remaining Volume for Future Construction * Remaining Permitted Volume * Approximate Constructed Remaining in Tons * Approximate Constructed Remaining in Years	28.D Landfill 12/1/1996 6/9/2022 25.5 16,957.81 259,689.00 10,176.10 588,319 618,779 1,121,930 0.44 30,460 533,611 13,445.3	The Maysville Construction and D Open Date Survey Date Years Open Fiscal Year Tons Total Tons Disposed to Date * Average Tons per Year Volume Used Volume Constructed Total Permitted Volume * Compaction Density * Remaining Volume for Future Construction * Remaining Permitted Volume * Approximate Constructed Remaining in Tons * Approximate Constructed Remaining in Years	emolition Landfill 4/6/2015 7/23/2020 5.3 68,150.85 52,831.62 9,972.48 66,038 297,087 586,764 0.80 231,049 520,726 184,843.5	Lenoir 5403-CDLF-199 Lenoir County CDLF Open Date Survey Date Years Open Fiscal Year Tons Total Tons Disposed to Date Average Tons per Year Volume Used Volume Constructed Total Permitted Volume * Compaction Density * Remaining Volume for Future Construction * Remaining Permitted Volume * Approximate Constructed Remaining in Tons * Approximate Constructed Remaining in Years	1/1/1998 5/25/2022 24.4 29,293.26 365,223.60 14,971.71 602,134 630,432 1,126,540 0.61 28,298 524,406 17,164.1
Harnett 4303-CDLF-19: Harnett Co. Anderson Creek (Open Date Survey Date Years Open Fiscal Year Tons Total Tons Disposed to Date * Average Tons per Year Volume Used Volume Constructed Total Permitted Volume * Compaction Density * Remaining Volume for Future Construction * Remaining Permitted Volume * Approximate Constructed Remaining in Tons * Approximate Constructed	28.D Landfill 12/1/1996 6/9/2022 25.5 16,957.81 259,689.00 10,176.10 588,319 618,779 1,121,930 0.44 30,460 533,611 13,445.3	The Maysville Construction and D Open Date Survey Date Years Open Fiscal Year Tons Total Tons Disposed to Date * Average Tons per Year Volume Used Volume Constructed Total Permitted Volume * Compaction Density * Remaining Volume for Future Construction * Remaining Permitted Volume * Approximate Constructed Remaining in Tons * Approximate Constructed	emolition Landfill 4/6/2015 7/23/2020 5.3 68,150.85 52,831.62 9,972.48 66,038 297,087 586,764 0.80 231,049 520,726 184,843.5	Lenoir 5403-CDLF-199 Lenoir County CDLF Open Date Survey Date Years Open Fiscal Year Tons Total Tons Disposed to Date * Average Tons per Year Volume Used Volume Constructed Total Permitted Volume * Compaction Density * Remaining Volume for Future Construction * Remaining Permitted Volume * Approximate Constructed Remaining in Tons * Approximate Constructed	1/1/1998 5/25/2022 24.4 29,293.26 365,223.60 14,971.71 602,134 630,432 1,126,540 0.61 28,298 524,406 17,164.1
Harnett 4303-CDLF-19: Harnett Co. Anderson Creek (Open Date Survey Date Years Open Fiscal Year Tons Total Tons Disposed to Date Average Tons per Year Volume Used Volume Constructed Total Permitted Volume * Compaction Density * Remaining Volume for Future Construction * Remaining Permitted Volume Approximate Constructed Remaining in Tons * Approximate Constructed Remaining in Years * Remaining Constructed in Fiscal	28.D Landfill 12/1/1996 6/9/2022 25.5 16,957.81 259,689.00 10,176.10 588,319 618,779 1,121,930 0.44 30,460 533,611 13,445.3	The Maysville Construction and D Open Date Survey Date Years Open Fiscal Year Tons Total Tons Disposed to Date * Average Tons per Year Volume Used Volume Constructed Total Permitted Volume * Compaction Density * Remaining Volume for Future Construction * Remaining Permitted Volume * Approximate Constructed Remaining in Tons * Approximate Constructed Remaining in Years * Remaining Constructed in Fiscal	emolition Landfill 4/6/2015 7/23/2020 5.3 68,150.85 52,831.62 9,972.48 66,038 297,087 586,764 0.80 231,049 520,726 184,843.5	Lenoir S403-CDLF-199 Lenoir County CDLF Open Date Survey Date Years Open Fiscal Year Tons Total Tons Disposed to Date Average Tons per Year Volume Used Volume Constructed Total Permitted Volume * Compaction Density * Remaining Volume for Future Construction * Remaining Permitted Volume Approximate Constructed Remaining in Tons Approximate Constructed Remaining in Years * Remaining Constructed in Fiscal	1/1/1998 5/25/2022 24.4 29,293.26 365,223.60 14,971.71 602,134 630,432 1,126,540 0.61 28,298 524,406 17,164.1
Harnett 4303-CDLF-199 Harnett Co. Anderson Creek COpen Date Survey Date Years Open Fiscal Year Tons Total Tons Disposed to Date * Average Tons per Year Volume Used Volume Constructed Total Permitted Volume * Compaction Density * Remaining Volume for Future Construction * Remaining Permitted Volume * Approximate Constructed Remaining in Tons * Approximate Constructed Remaining in Years * Remaining Constructed in Fiscal Year Tons * Approximate Total Permitted Volume Remaining in Tons * Approximate Total Permitted	28.D Landfill 12/1/1996 6/9/2022 25.5 16,957.81 259,689.00 10,176.10 588,319 618,779 1,121,930 0.44 30,460 533,611 13,445.3 1.3 0.8	The Maysville Construction and D Open Date Survey Date Years Open Fiscal Year Tons Total Tons Disposed to Date * Average Tons per Year Volume Used Volume Constructed Total Permitted Volume * Compaction Density * Remaining Volume for Future Constructed Remaining in Tons * Approximate Constructed Remaining in Years * Remaining Constructed in Fiscal Year Tons * Approximate Total Permitted Volume Remaining in Tons * Approximate Total Permitted Volume Remaining in Tons	emolition Landfill 4/6/2015 7/23/2020 5.3 68,150.85 52,831.62 9,972.48 66,038 297,087 586,764 0.80 231,049 520,726 184,843.5 18.5	Lenoir S403-CDLF-199 Lenoir County CDLF Open Date Survey Date Years Open Fiscal Year Tons Total Tons Disposed to Date * Average Tons per Year Volume Used Volume Constructed Total Permitted Volume * Compaction Density * Remaining Volume for Future Construction * Remaining Permitted Volume * Approximate Constructed Remaining in Tons * Approximate Constructed Remaining in Years * Remaining Constructed in Fiscal Year Tons * Approximate Total Permitted Volume Remaining in Tons * Approximate Total Permitted	1/1/1998 5/25/2022 24.4 29,293.26 365,223.60 14,971.71 602,134 630,432 1,126,540 0.61 28,298 524,406 17,164.1 1.1 0.6
Harnett 4303-CDLF-199 Harnett Co. Anderson Creek COpen Date Survey Date Years Open Fiscal Year Tons Total Tons Disposed to Date * Average Tons per Year Volume Used Volume Constructed Total Permitted Volume * Compaction Density * Remaining Volume for Future Construction * Remaining Permitted Volume * Approximate Constructed Remaining in Tons * Approximate Constructed Remaining in Years * Remaining Constructed in Fiscal Year Tons * Approximate Total Permitted Volume Remaining in Tons	28.D Landfill 12/1/1996 6/9/2022 25.5 16,957.81 259,689.00 10,176.10 588,319 618,779 1,121,930 0.44 30,460 533,611 13,445.3 1.3 0.8 235,540	The Maysville Construction and D Open Date Survey Date Years Open Fiscal Year Tons Total Tons Disposed to Date * Average Tons per Year Volume Used Volume Constructed Total Permitted Volume * Compaction Density * Remaining Volume for Future Construction * Remaining Permitted Volume * Approximate Constructed Remaining in Tons * Approximate Constructed Remaining in Years * Remaining Constructed in Fiscal Year Tons * Approximate Total Permitted Volume Remaining in Tons	emolition Landfill 4/6/2015 7/23/2020 5.3 68,150.85 52,831.62 9,972.48 66,038 297,087 586,764 0.80 231,049 520,726 184,843.5 18.5 2.7 416,590	Lenoir S403-CDLF-199 Lenoir County CDLF Open Date Survey Date Years Open Fiscal Year Tons Total Tons Disposed to Date * Average Tons per Year Volume Used Volume Constructed Total Permitted Volume * Compaction Density * Remaining Volume for Future Construction * Remaining Permitted Volume * Approximate Constructed Remaining in Tons * Approximate Constructed Remaining in Years * Remaining Constructed in Fiscal Year Tons * Approximate Total Permitted Volume Remaining in Tons	1/1/1998 5/25/2022 24.4 29,293.26 365,223.60 14,971.71 602,134 630,432 1,126,540 0.61 28,298 524,406 17,164.1 1.1 0.6 318,078

Lincoln 5504-CDLF-19	99 CD	Madison	5803-CDLF-199	95 CD	Martin	5901-CDLF-199	5 CD
Lake Norman Land	ill	Ma	dison County C&D	Unit	Mar	tin County C&D Lan	dfill
Open Date	3/25/1999		Open Date	11/1/2006		Open Date	3/23/1994
Survey Date	12/9/2021		Survey Date	5/16/2022		Survey Date	2/26/2021
Years Open	22.7		Years Open	15.5		Years Open	26.9
Fiscal Year Tons	53,408.39		Fiscal Year Tons	1,230.99		Fiscal Year Tons	4,638.46
Total Tons Disposed to Date	1,372,699.00	Total Tons	Disposed to Date	32,269.00	Total Tons	Disposed to Date	126,780.00
* Average Tons per Year	60,443.44	* Aver	age Tons per Year	2,076.87	* Avera	age Tons per Year	4,707.37
Volume Used	2,217,887		Volume Used	131,600		Volume Used	0
Volume Constructed	2,727,347	Vo	lume Constructed	209,700	Vol	ume Constructed	165,353
Total Permitted Volume	3,271,000	Total F	Permitted Volume	209,700	Total P	ermitted Volume	177,696
* Compaction Density	0.62	* Co	mpaction Density	0.25	* Co	mpaction Density	0.00
* Remaining Volume for Future	509,460	* Remaining V	olume for Future	78,100	* Remaining V	olume for Future	165,353
Construction			Construction			Construction	
* Remaining Permitted Volume	1,053,113	* Remaining F	Permitted Volume	78,100	* Remaining P	ermitted Volume	177,696
* Approximate Constructed Remaining in Tons	315,316.0		mate Constructed Remaining in Tons	19,150.5		nate Constructed temaining in Tons	0.0
* Approximate Constructed Remaining in Years	5.2		mate Constructed emaining in Years	9.2		nate Constructed emaining in Years	0.0
* Remaining Constructed in Fiscal Year Tons	5.9	* Remaining Con	structed in Fiscal Year Tons	15.6	* Remaining Con	structed in Fiscal Year Tons	0.0
Approximate Total Permitted Volume Remaining in Tons	651,795		e Total Permitted Remaining in Tons	19,151		Total Permitted temaining in Tons	0
* Approximate Total Permitted Volume Remaining in Years	10.8	* Approximate	e Total Permitted emaining in Years	9.2	* Approximate	Total Permitted	0.0
* Approximate Total Tonnage	12.2	* Approxima	ite Total Tonnage in Fiscal Year Tons	15.6	* Approxima	te Total Tonnage n Fiscal Year Tons	0.0
Remaining in Fiscal Year Tons							
Remaining in Fiscal Year Tons Mecklenburg 6013-CDI F-20	21 CD			92 CD			0 CD
Mecklenburg 6013-CDLF-20		Moore	6301-CDLF-19		Nash	6403-CDLF-200	
Mecklenburg 6013-CDLF-20 Greenway Waste Solutions of	North Meck	Moore	6301-CDLF-19	ndfill	Nash	6403-CDLF-200 sh County C&D Land	ifill
Mecklenburg 6013-CDLF-20 Greenway Waste Solutions of Open Date	North Meck 3/12/2006	Moore	6301-CDLF-19 ore County C&D La Open Date	ndfill 10/1/1993	Nash	6403-CDLF-200 sh County C&D Land Open Date	1/3/2000
Mecklenburg 6013-CDLF-20 Greenway Waste Solutions of Open Date Survey Date	North Meck	Moore	6301-CDLF-19	ndfill	Nash	6403-CDLF-200 sh County C&D Land	ifill
Mecklenburg 6013-CDLF-20 Greenway Waste Solutions of Open Date Survey Date Years Open	North Meck 3/12/2006 6/30/2022 16.3	Moore	6301-CDLF-19 ore County C&D La Open Date Survey Date	10/1/1993 7/6/2021 27.8	Nash	6403 CDLF 200 sh County C&D Land Open Date Survey Date Years Open	1/3/2000 7/1/2022 22.5
Mecklenburg 6013-CDLF-20 Greenway Waste Solutions of Open Date Survey Date Years Open Fiscal Year Tons	North Meck 3/12/2006 6/30/2022 16.3 122,217.61	Moore Moo	ore County C&D La Open Date Survey Date Years Open Fiscal Year Tons	ndfill 10/1/1993 7/6/2021 27.8 29,313.13	Nash Nas	6403-CDLF-200 sh County C&D Land Open Date Survey Date Years Open Fiscal Year Tons	1/3/2000 7/1/2022 22.5 14,922.26
Mecklenburg 6013-CDLF-20 Greenway Waste Solutions of Open Date Survey Date Years Open Fiscal Year Tons Total Tons Disposed to Date	North Meck 3/12/2006 6/30/2022 16.3 122,217.61 1,779,970.00	Moore Moo	ore County C&D La Open Date Survey Date Years Open Fiscal Year Tons Disposed to Date	ndfill 10/1/1993 7/6/2021 27.8 29,313.13 29,313.13	Nash Nas Total Tons	6403-CDLF-200 sh County C&D Land Open Date Survey Date Years Open Fiscal Year Tons Disposed to Date	1/3/2000 7/1/2022 22.5 14,922.26 282,127.00
Mecklenburg 6013-CDLF-20 Greenway Waste Solutions of Open Date Survey Date Years Open Fiscal Year Tons	North Meck 3/12/2006 6/30/2022 16.3 122,217.61 1,779,970.00 109,192.82	Moore Moo	ore County C&D La Open Date Survey Date Years Open Fiscal Year Tons	ndfill 10/1/1993 7/6/2021 27.8 29,313.13	Nash Nas Total Tons	6403-CDLF-200 sh County C&D Land Open Date Survey Date Years Open Fiscal Year Tons	1/3/2000 7/1/2022 22.5 14,922.26
Mecklenburg 6013-CDLF-20 Greenway Waste Solutions of Open Date Survey Date Years Open Fiscal Year Tons Total Tons Disposed to Date * Average Tons per Year	North Meck 3/12/2006 6/30/2022 16.3 122,217.61 1,779,970.00	Moore Moo Total Tons * Aver	Open Date Survey Date Years Open Fiscal Year Tons Disposed to Date age Tons per Year	ndfill 10/1/1993 7/6/2021 27.8 29,313.13 29,313.13 1,055.88	Nash Nash Total Tons * Avera	6403-CDLF-200 sh County C&D Land Open Date Survey Date Years Open Fiscal Year Tons Disposed to Date age Tons per Year	1/3/2000 7/1/2022 22.5 14,922.26 282,127.00 12,543.75
Mecklenburg 6013-CDLF-20 Greenway Waste Solutions of Open Date Survey Date Years Open Fiscal Year Tons Total Tons Disposed to Date * Average Tons per Year Volume Used	North Meck 3/12/2006 6/30/2022 16.3 122,217.61 1,779,970.00 109,192.82 2,549,581	Moore Moo Total Tons * Aver	ore County C&D La Open Date Survey Date Years Open Fiscal Year Tons Disposed to Date age Tons per Year Volume Used	ndfill 10/1/1993 7/6/2021 27.8 29,313.13 29,313.13 1,055.88 59,572	Nash Nash Total Tons * Avera	6403-CDLF-200 sh County C&D Land Open Date Survey Date Years Open Fiscal Year Tons Disposed to Date age Tons per Year Volume Used	1/3/2000 7/1/2022 22.5 14,922.26 282,127.00 12,543.75 830,116
Mecklenburg 6013-CDLF-20 Greenway Waste Solutions of Open Date Survey Date Years Open Fiscal Year Tons Total Tons Disposed to Date * Average Tons per Year Volume Used Volume Constructed	North Meck 3/12/2006 6/30/2022 16.3 122,217.61 1,779,970.00 109,192.82 2,549,581 3,141,000	Moore Moore Moore Moore Total Tons * Aver	ore County C&D La Open Date Survey Date Years Open Fiscal Year Tons Disposed to Date age Tons per Year Volume Used lume Constructed	ndfill 10/1/1993 7/6/2021 27.8 29,313.13 29,313.13 1,055.88 59,572 2,500,000	Nash Nash Nash Total Tons * Avera Vol	6403-CDLF-200 sh County C&D Land Open Date Survey Date Years Open Fiscal Year Tons Disposed to Date age Tons per Year Volume Used ume Constructed	1/3/2000 7/1/2022 22.5 14,922.26 282,127.00 12,543.75 830,116 936,406
Mecklenburg 6013-CDLF-20 Greenway Waste Solutions of Open Date Survey Date Years Open Fiscal Year Tons Total Tons Disposed to Date * Average Tons per Year Volume Used Volume Constructed Total Permitted Volume * Compaction Density * Remaining Volume for Future	North Meck 3/12/2006 6/30/2022 16.3 122,217.61 1,779,970.00 109,192.82 2,549,581 3,141,000 3,141,000	Total Tons * Aver Vo Total # * Co	Open Date Survey Date Years Open Fiscal Year Tons Disposed to Date age Tons per Year Volume Used lume Constructed Permitted Volume Impaction Density Volume for Future	ndfill 10/1/1993 7/6/2021 27.8 29,313.13 29,313.13 1,055.88 59,572 2,500,000 2,500,000	Total Tons * Avera Vol Total P	of the county C&D Land Open Date Survey Date Years Open Fiscal Year Tons Disposed to Date age Tons per Year Volume Used ume Constructed dermitted Volume mpaction Density olume for Future	1/3/2000 7/1/2022 22.5 14,922.26 282,127.00 12,543.75 830,116 936,406 2,405,358
Mecklenburg 6013-CDLF-20 Greenway Waste Solutions of Open Date Survey Date Years Open Fiscal Year Tons Total Tons Disposed to Date * Average Tons per Year Volume Used Volume Constructed Total Permitted Volume * Compaction Density	North Meck 3/12/2006 6/30/2022 16.3 122,217.61 1,779,970.00 109,192.82 2,549,581 3,141,000 3,141,000 0.70	Total Tons * Aver Vo Total F * Co * Remaining V	ore County C&D La Open Date Survey Date Years Open Fiscal Year Tons Disposed to Date age Tons per Year Volume Used lume Constructed Permitted Volume Impaction Density	ndfill 10/1/1993 7/6/2021 27.8 29,313.13 29,313.13 1,055.88 59,572 2,500,000 2,500,000 0.49	Total Tons * Avera Vol Total P * Co * Remaining Vol	of AD3 CDLF 200 sh County C&D Land Open Date Survey Date Years Open Fiscal Year Tons Disposed to Date age Tons per Year Volume Used ume Constructed dermitted Volume mpaction Density colume for Future Construction	1/3/2000 7/1/2022 22.5 14,922.26 282,127.00 12,543.75 830,116 936,406 2,405,358 0.34 106,290
Mecklenburg 6013-CDLF-20 Greenway Waste Solutions of Open Date Survey Date Years Open Fiscal Year Tons Total Tons Disposed to Date * Average Tons per Year Volume Used Volume Constructed Total Permitted Volume * Compaction Density * Remaining Volume for Future Construction	North Meck 3/12/2006 6/30/2022 16.3 122,217.61 1,779,970.00 109,192.82 2,549,581 3,141,000 3,141,000 0.70 591,419	Total Tons * Aver Vo Total I * Co * Remaining V * Approxir	Open Date Survey Date Years Open Fiscal Year Tons Disposed to Date age Tons per Year Volume Used lume Constructed Permitted Volume impaction Density folume for Future Construction Permitted Volume mate Constructed	ndfill 10/1/1993 7/6/2021 27.8 29,313.13 29,313.13 1,055.88 59,572 2,500,000 2,500,000 0.49 2,440,428	Total Tons * Avera Vol Total P * Co * Remaining V * Approxim	of 403 CDLE 200 sh County C&D Land Open Date Survey Date Years Open Fiscal Year Tons Disposed to Date age Tons per Year Volume Used ume Constructed dermitted Volume mpaction Density olume for Future Construction dermitted Volume mate Constructed	1/3/2000 7/1/2022 22.5 14,922.26 282,127.00 12,543.75 830,116 936,406 2,405,358 0.34
Mecklenburg 6013-CDLF-20 Greenway Waste Solutions of Open Date Survey Date Years Open Fiscal Year Tons Total Tons Disposed to Date * Average Tons per Year Volume Used Volume Constructed Total Permitted Volume * Compaction Density * Remaining Volume for Future Construction * Remaining Permitted Volume * Approximate Constructed	North Meck 3/12/2006 6/30/2022 16.3 122,217.61 1,779,970.00 109,192.82 2,549,581 3,141,000 3,141,000 0.70 591,419	Total Tons * Aver Vo Total I * Co * Remaining V * Approxin * Approxin * Approxin	ore County C&D La Open Date Survey Date Years Open Fiscal Year Tons Disposed to Date age Tons per Year Volume Used lume Constructed Permitted Volume impaction Density folume for Future Construction Permitted Volume	ndfill 10/1/1993 7/6/2021 27.8 29,313.13 29,313.13 1,055.88 59,572 2,500,000 2,500,000 0.49 2,440,428	Total Tons * Avera Vol Total P * Co * Remaining V * Approxim * Approxim	of the county C&D Land Open Date Survey Date Years Open Fiscal Year Tons Disposed to Date age Tons per Year Volume Used ume Constructed dermitted Volume mpaction Density olume for Future Construction dermitted Volume	1/3/2000 7/1/2022 22.5 14,922.26 282,127.00 12,543.75 830,116 936,406 2,405,358 0.34 106,290
Mecklenburg 6013-CDLF-20 Greenway Waste Solutions of Open Date Survey Date Years Open Fiscal Year Tons Total Tons Disposed to Date * Average Tons per Year Volume Used Volume Constructed Total Permitted Volume * Compaction Density * Remaining Volume for Future Construction * Remaining Permitted Volume * Approximate Constructed Remaining in Tons * Approximate Constructed	North Meck 3/12/2006 6/30/2022 16.3 122,217.61 1,779,970.00 109,192.82 2,549,581 3,141,000 3,141,000 0.70 591,419 591,419 412,894.5	Total Tons * Aver Vo Total f * Co * Remaining F * Approxin f Approxin R	Open Date Survey Date Years Open Fiscal Year Tons Disposed to Date age Tons per Year Volume Used lume Constructed Permitted Volume Impaction Density Folume for Future Construction Permitted Volume Inate Constructed Remaining in Tons The Constructed Remaining in Tons The Constructed	ndfill 10/1/1993 7/6/2021 27.8 29,313.13 29,313.13 1,055.88 59,572 2,500,000 2,500,000 0.49 2,440,428 2,440,428 1,200,842.4	Total Tons * Avera Vol Total P * Co * Remaining V * Approxim * Approxim	of the County C&D Land Open Date Survey Date Years Open Fiscal Year Tons Disposed to Date age Tons per Year Volume Used ume Constructed termitted Volume mpaction Density colume for Future Construction termitted Volume mate Constructed termitted Volume mate Constructed termitted Volume mate Constructed termining in Tons mate Constructed termining in Years	1/3/2000 7/1/2022 22.5 14,922.26 282,127.00 12,543.75 830,116 936,406 2,405,358 0.34 106,290 1,575,242 36,124.2
Mecklenburg 6013-CDLF-20 Greenway Waste Solutions of Open Date Survey Date Years Open Fiscal Year Tons Total Tons Disposed to Date * Average Tons per Year Volume Used Volume Constructed Total Permitted Volume * Compaction Density * Remaining Volume for Future Construction * Remaining Permitted Volume * Approximate Constructed Remaining in Tons * Approximate Constructed Remaining in Years * Remaining Constructed in Fiscal Year Tons * Approximate Total Permitted	North Meck 3/12/2006 6/30/2022 16.3 122,217.61 1,779,970.00 109,192.82 2,549,581 3,141,000 0.70 591,419 591,419 412,894.5 3.8	Total Tons * Aver Vo Total f * Co * Remaining V * Remaining F * Approxim * Approxim R * Remaining Con * Remaining Con	Open Date Survey Date Years Open Fiscal Year Tons Disposed to Date age Tons per Year Volume Used lume Constructed Permitted Volume Indicate the Construction Permited Volume Construction Permited Volume Indicate the Constructed Remaining in Tons Indicate the Constructed Remaining in Years Instructed in Fiscal Year Tons Instructed Instruc	ndfill 10/1/1993 7/6/2021 27.8 29,313.13 29,313.13 1,055.88 59,572 2,500,000 2,500,000 0.49 2,440,428 1,200,842.4 1,137.3	Total Tons * Avera Vol Total P * Co * Remaining V * Remaining P * Approxim R * Approxim * Remaining Con * Remaining Con	of the County C&D Land Open Date Survey Date Years Open Fiscal Year Tons Disposed to Date age Tons per Year Volume Used ume Constructed termitted Volume mpaction Density colume for Future Construction termitted Volume mate Constructed termitted Volume state Constructed termitted Volume termitted Volume state Constructed termining in Tons the Constructed termining in Years structed in Fiscal Year Tons Total Permitted	1/3/2000 7/1/2022 22.5 14,922.26 282,127.00 12,543.75 830,116 936,406 2,405,358 0.34 106,290 1,575,242 36,124.2
Mecklenburg 6013-CDLF-20 Greenway Waste Solutions of Open Date Survey Date Years Open Fiscal Year Tons Total Tons Disposed to Date * Average Tons per Year Volume Used Volume Constructed Total Permitted Volume * Compaction Density * Remaining Volume for Future Construction * Remaining Permitted Volume * Approximate Constructed Remaining in Tons * Approximate Constructed Remaining in Years * Remaining Constructed in Fiscal Year Tons * Approximate Total Permitted Volume Remaining in Tons	North Meck 3/12/2006 6/30/2022 16.3 122,217.61 1,779,970.00 109,192.82 2,549,581 3,141,000 0.70 591,419 412,894.5 3.8 3.4 412,895	Total Tons * Aver Vo Total f * Co * Remaining F * Approxim * Approxim R * Remaining Con * Approximate Volume F	Open Date Survey Date Years Open Fiscal Year Tons Disposed to Date age Tons per Year Volume Used lume Constructed Permitted Volume Construction Permitted Volume Constructed Remaining in Tons astructed in Fiscal Year Tons Total Permitted Remaining in Tons	ndfill 10/1/1993 7/6/2021 27.8 29,313.13 29,313.13 1,055.88 59,572 2,500,000 0.49 2,440,428 1,200,842.4 1,137.3 41.0 1,200,842	Total Tons * Avera Vol Total P * Co * Remaining V * Remaining P * Approxim R * Approxim * Remaining Con * Remaining Con	of the County C&D Land Open Date Survey Date Years Open Fiscal Year Tons Disposed to Date age Tons per Year Volume Used ume Constructed termitted Volume mpaction Density colume for Future Construction termitted Volume mate Constructed termining in Tons the maining in Years structed in Fiscal Year Tons Total Permitted termitted Volume Total Permitted termining in Tons	1/3/2000 7/1/2022 22.5 14,922.26 282,127.00 12,543.75 830,116 936,406 2,405,358 0.34 106,290 1,575,242 36,124.2 2.9 2.4 535,369
Mecklenburg Greenway Waste Solutions of Open Date Survey Date Years Open Fiscal Year Tons Total Tons Disposed to Date * Average Tons per Year Volume Used Volume Constructed Total Permitted Volume * Compaction Density * Remaining Volume for Future Construction * Remaining Permitted Volume * Approximate Constructed Remaining in Tons * Approximate Constructed Remaining in Years * Remaining Constructed in Fiscal Year Tons * Approximate Total Permitted	North Meck 3/12/2006 6/30/2022 16.3 122,217.61 1,779,970.00 109,192.82 2,549,581 3,141,000 0.70 591,419 412,894.5 3.8 3.4	Total Tons * Aver Vo Total F * Co * Remaining F * Approxim * Approxim R * Remaining Con * Approximate Volume F * Approximate Volume F	Open Date Survey Date Years Open Fiscal Year Tons Disposed to Date age Tons per Year Volume Used lume Constructed Permitted Volume Indicate the Construction Permited Volume Construction Permited Volume Indicate the Constructed Remaining in Tons Indicate the Constructed Remaining in Years Instructed in Fiscal Year Tons Instructed Instruc	ndfill 10/1/1993 7/6/2021 27.8 29,313.13 29,313.13 1,055.88 59,572 2,500,000 0.49 2,440,428 1,200,842.4 1,137.3 41.0	Total Tons * Avera Vol Total P * Co * Remaining V * Remaining P * Approxim R * Approxim * Remaining Con * Approximate Volume R * Approximate Volume R	of the County C&D Land Open Date Survey Date Years Open Fiscal Year Tons Disposed to Date age Tons per Year Volume Used ume Constructed termitted Volume mpaction Density colume for Future Construction termitted Volume mate Constructed termitted Volume state Constructed termitted Volume termitted Volume state Constructed termining in Tons the Constructed termining in Years structed in Fiscal Year Tons Total Permitted	1/3/2000 7/1/2022 22.5 14,922.26 282,127.00 12,543.75 830,116 936,406 2,405,358 0.34 106,290 1,575,242 36,124.2 2.9
Mecklenburg Greenway Waste Solutions of Open Date Survey Date Years Open Fiscal Year Tons Total Tons Disposed to Date * Average Tons per Year Volume Used Volume Constructed Total Permitted Volume * Compaction Density * Remaining Volume for Future Construction * Remaining Permitted Volume * Approximate Constructed Remaining in Tons * Approximate Constructed Remaining in Fiscal Year Tons * Approximate Total Permitted Volume Remaining in Tons * Approximate Total Permitted Volume Remaining in Tons	North Meck 3/12/2006 6/30/2022 16.3 122,217.61 1,779,970.00 109,192.82 2,549,581 3,141,000 0.70 591,419 412,894.5 3.8 3.4 412,895	Total Tons * Aver Vo Total F * Co * Remaining F * Approxim * Approximate Volume F * Approximate Volume R	Open Date Survey Date Years Open Fiscal Year Tons Disposed to Date age Tons per Year Volume Used lume Constructed Permitted Volume Construction Permitted Volume Constructed Remaining in Tons instructed in Fiscal Year Tons e Total Permitted Remaining in Tons to Total Permitted Remaining in Tons Total Permitted	ndfill 10/1/1993 7/6/2021 27.8 29,313.13 29,313.13 1,055.88 59,572 2,500,000 0.49 2,440,428 1,200,842.4 1,137.3 41.0 1,200,842	Total Tons * Avera Vol Total P * Co * Remaining V * Remaining P * Approxim R * Approximate Volume R * Approximate Volume R	of the County C&D Land Open Date Survey Date Years Open Fiscal Year Tons Disposed to Date age Tons per Year Volume Used ume Constructed termitted Volume mpaction Density colume for Future Construction termitted Volume mate Constructed termining in Tons nate Constructed termining in Years structed in Fiscal Year Tons Total Permitted	1/3/2000 7/1/2022 22.5 14,922.26 282,127.00 12,543.75 830,116 936,406 2,405,358 0.34 106,290 1,575,242 36,124.2 2.9 2.4 535,369

Orange 6804-CDLF-200	05 CD	Pasquotank 7002-CDLF-199	96 CD	Pitt 7407-CDLF-200	9 CD
Orange County CDL	F	Pasquotank County C&D	Landfill	C & D Landfill Inc	
Open Date	5/31/2005	Open Date	4/1/1996	Open Date	6/1/2001
Survey Date	6/27/2022	Survey Date	6/24/2022	Survey Date	7/29/2022
Years Open	17.1	Years Open	26.2	Years Open	21.2
Fiscal Year Tons	22,799.17	Fiscal Year Tons	17,194.77	Fiscal Year Tons	33,962.67
Total Tons Disposed to Date	160,486.47	Total Tons Disposed to Date	17,194.77	Total Tons Disposed to Date	1.00
* Average Tons per Year	9,399.89	* Average Tons per Year	655.57	* Average Tons per Year	0.05
Volume Used	330,831	Volume Used	1,065,499	Volume Used	1
Volume Constructed	424,000	Volume Constructed	1,149,212	Volume Constructed	1,541,089
Total Permitted Volume	789,250	Total Permitted Volume	1,445,382	Total Permitted Volume	1,888,156
* Compaction Density	0.49	* Compaction Density	0.02	* Compaction Density	1.00
* Remaining Volume for Future	93,169	* Remaining Volume for Future	83,713	* Remaining Volume for Future	1,541,088
Construction	,	Construction	,	Construction	_,_,_,
* Remaining Permitted Volume	458,419	* Remaining Permitted Volume	379,883	* Remaining Permitted Volume	1,888,155
* Approximate Constructed	45,196.4	* Approximate Constructed	1,350.9	* Approximate Constructed	1,541,088.0
Remaining in Tons	4.8	Remaining in Tons	2.1	Remaining in Tons	22 606 510 9
* Approximate Constructed Remaining in Years	4.0	* Approximate Constructed Remaining in Years	2.1	* Approximate Constructed Remaining in Years	32,606,510.8
* Remaining Constructed in Fiscal	2.0	* Remaining Constructed in Fiscal	0.1	* Remaining Constructed in Fiscal	45.4
Year Tons	2.0	Year Tons	0.2	Year Tons	
* Approximate Total Permitted	222,380	* Approximate Total Permitted	6,130	* Approximate Total Permitted	1,888,155
Volume Remaining in Tons	,	Volume Remaining in Tons	0,200	Volume Remaining in Tons	-,,
* Approximate Total Permitted	23.7	* Approximate Total Permitted	9.4	* Approximate Total Permitted	39,949,792.9
Volume Remaining in Years		Volume Remaining in Years		Volume Remaining in Years	
* Approximate Total Tonnage	9.8	* Approximate Total Tonnage	0.4	* Approximate Total Tonnage	55.6
Remaining in Fiscal Year Tons		Remaining in Fiscal Year Tons		Remaining in Fiscal Year Tons	
Bondolok 3000 CDUE 300	14 CD	Daharan 2003 CDLC 400	37 60	Buth orford 0403 CDLE 300	3 CD
Randolph 7606-CDLF-202	_	Robeson 7803-CDLF-199		Rutherford 8103-CDLF-200	
Wall Recycling CDL	F	Robeson County CD	LF	Rutherford County Co	&D
Wall Recycling CDL Open Date	F 10/19/2001	Robeson County CD Open Date	LF 1/2/1998	Rutherford County Count	%D 1/1/2001
Wall Recycling CDL Open Date Survey Date	10/19/2001 2/16/2022	Robeson County CD Open Date Survey Date	1/2/1998 5/31/2022	Rutherford County Co Open Date Survey Date	1/1/2001 7/7/2022
Wall Recycling CDL Open Date Survey Date Years Open	10/19/2001 2/16/2022 20.3	Robeson County CD Open Date Survey Date Years Open	1/2/1998 5/31/2022 24.4	Rutherford County Co Open Date Survey Date Years Open	1/1/2001 7/7/2022 21.5
Wall Recycling CDL Open Date Survey Date Years Open Fiscal Year Tons	10/19/2001 2/16/2022 20.3 27,131.07	Robeson County CD Open Date Survey Date Years Open Fiscal Year Tons	1/2/1998 5/31/2022 24.4 29,733.25	Rutherford County Co Open Date Survey Date Years Open Fiscal Year Tons	1/1/2001 7/7/2022 21.5 15,179.95
Wall Recycling CDL Open Date Survey Date Years Open Fiscal Year Tons Total Tons Disposed to Date	10/19/2001 2/16/2022 20.3 27,131.07 283,457.95	Robeson County CD Open Date Survey Date Years Open Fiscal Year Tons Total Tons Disposed to Date	1/2/1998 5/31/2022 24.4 29,733.25 516,475.00	Rutherford County Co Open Date Survey Date Years Open Fiscal Year Tons Total Tons Disposed to Date	1/1/2001 7/7/2022 21.5 15,179.95 15,179.95
Wall Recycling CDL Open Date Survey Date Years Open Fiscal Year Tons Total Tons Disposed to Date * Average Tons per Year	10/19/2001 2/16/2022 20.3 27,131.07 283,457.95 13,943.84	Robeson County CD Open Date Survey Date Years Open Fiscal Year Tons Total Tons Disposed to Date * Average Tons per Year	1/2/1998 5/31/2022 24.4 29,733.25 516,475.00 21,160.12	Rutherford County County County County County Date Survey Date Years Open Fiscal Year Tons Total Tons Disposed to Date * Average Tons per Year	\$D 1/1/2001 7/7/2022 21.5 15,179.95 15,179.95 705.67
Wall Recycling CDL Open Date Survey Date Years Open Fiscal Year Tons Total Tons Disposed to Date * Average Tons per Year Volume Used	10/19/2001 2/16/2022 20.3 27,131.07 283,457.95 13,943.84 496,633	Robeson County CD Open Date Survey Date Years Open Fiscal Year Tons Total Tons Disposed to Date * Average Tons per Year Volume Used	1/2/1998 5/31/2022 24.4 29,733.25 516,475.00 21,160.12 981,379	Rutherford County County County County County County Date Survey Date Years Open Fiscal Year Tons Total Tons Disposed to Date * Average Tons per Year Volume Used	\$D 1/1/2001 7/7/2022 21.5 15,179.95 15,179.95 705.67 9,031
Wall Recycling CDL Open Date Survey Date Years Open Fiscal Year Tons Total Tons Disposed to Date * Average Tons per Year Volume Used Volume Constructed	10/19/2001 2/16/2022 20.3 27,131.07 283,457.95 13,943.84 496,633 551,951	Robeson County CD Open Date Survey Date Years Open Fiscal Year Tons Total Tons Disposed to Date * Average Tons per Year Volume Used Volume Constructed	1/2/1998 5/31/2022 24.4 29,733.25 516,475.00 21,160.12 981,379 2,341,464	Rutherford County County County County County County Date Survey Date Years Open Fiscal Year Tons Total Tons Disposed to Date * Average Tons per Year Volume Used Volume Constructed	\$D 1/1/2001 7/7/2022 21.5 15,179.95 15,179.95 705.67 9,031 300,000
Wall Recycling CDL Open Date Survey Date Years Open Fiscal Year Tons Total Tons Disposed to Date * Average Tons per Year Volume Used Volume Constructed Total Permitted Volume	10/19/2001 2/16/2022 20.3 27,131.07 283,457.95 13,943.84 496,633 551,951 1,104,617	Robeson County CD Open Date Survey Date Years Open Fiscal Year Tons Total Tons Disposed to Date * Average Tons per Year Volume Used Volume Constructed Total Permitted Volume	LF 1/2/1998 5/31/2022 24.4 29,733.25 516,475.00 21,160.12 981,379 2,341,464 2,341,464	Rutherford County Co Open Date Survey Date Years Open Fiscal Year Tons Total Tons Disposed to Date * Average Tons per Year Volume Used Volume Constructed Total Permitted Volume	\$D 1/1/2001 7/7/2022 21.5 15,179.95 15,179.95 705.67 9,031 300,000 300,000
Wall Recycling CDL Open Date Survey Date Years Open Fiscal Year Tons Total Tons Disposed to Date * Average Tons per Year Volume Used Volume Constructed Total Permitted Volume * Compaction Density	10/19/2001 2/16/2022 20.3 27,131.07 283,457.95 13,943.84 496,633 551,951 1,104,617 0.57	Robeson County CD Open Date Survey Date Years Open Fiscal Year Tons Total Tons Disposed to Date * Average Tons per Year Volume Used Volume Constructed Total Permitted Volume * Compaction Density	1/2/1998 5/31/2022 24.4 29,733.25 516,475.00 21,160.12 981,379 2,341,464 2,341,464	Rutherford County County County County County County County Date Survey Date Years Open Fiscal Year Tons Total Tons Disposed to Date * Average Tons per Year Volume Used Volume Constructed Total Permitted Volume * Compaction Density	\$D 1/1/2001 7/7/2022 21.5 15,179.95 15,179.95 705.67 9,031 300,000 300,000 1.68
Wall Recycling CDL Open Date Survey Date Years Open Fiscal Year Tons Total Tons Disposed to Date * Average Tons per Year Volume Used Volume Constructed Total Permitted Volume * Compaction Density * Remaining Volume for Future	10/19/2001 2/16/2022 20.3 27,131.07 283,457.95 13,943.84 496,633 551,951 1,104,617	Robeson County CD Open Date Survey Date Years Open Fiscal Year Tons Total Tons Disposed to Date * Average Tons per Year Volume Used Volume Constructed Total Permitted Volume * Compaction Density * Remaining Volume for Future	LF 1/2/1998 5/31/2022 24.4 29,733.25 516,475.00 21,160.12 981,379 2,341,464 2,341,464	Rutherford County Co Open Date Survey Date Years Open Fiscal Year Tons Total Tons Disposed to Date * Average Tons per Year Volume Used Volume Constructed Total Permitted Volume * Compaction Density * Remaining Volume for Future	\$D 1/1/2001 7/7/2022 21.5 15,179.95 15,179.95 705.67 9,031 300,000 300,000
Wall Recycling CDL Open Date Survey Date Years Open Fiscal Year Tons Total Tons Disposed to Date * Average Tons per Year Volume Used Volume Constructed Total Permitted Volume * Compaction Density	10/19/2001 2/16/2022 20.3 27,131.07 283,457.95 13,943.84 496,633 551,951 1,104,617 0.57	Robeson County CD Open Date Survey Date Years Open Fiscal Year Tons Total Tons Disposed to Date * Average Tons per Year Volume Used Volume Constructed Total Permitted Volume * Compaction Density	1/2/1998 5/31/2022 24.4 29,733.25 516,475.00 21,160.12 981,379 2,341,464 2,341,464	Rutherford County County County County County County County Date Survey Date Years Open Fiscal Year Tons Total Tons Disposed to Date * Average Tons per Year Volume Used Volume Constructed Total Permitted Volume * Compaction Density	\$D 1/1/2001 7/7/2022 21.5 15,179.95 15,179.95 705.67 9,031 300,000 300,000 1.68
Wall Recycling CDL Open Date Survey Date Years Open Fiscal Year Tons Total Tons Disposed to Date * Average Tons per Year Volume Used Volume Constructed Total Permitted Volume * Compaction Density * Remaining Volume for Future Construction * Remaining Permitted Volume * Approximate Constructed	10/19/2001 2/16/2022 20.3 27,131.07 283,457.95 13,943.84 496,633 551,951 1,104,617 0.57 55,318	Robeson County CD Open Date Survey Date Years Open Fiscal Year Tons Total Tons Disposed to Date * Average Tons per Year Volume Used Volume Constructed Total Permitted Volume * Compaction Density * Remaining Volume for Future Construction * Remaining Permitted Volume * Approximate Constructed	LF 1/2/1998 5/31/2022 24.4 29,733.25 516,475.00 21,160.12 981,379 2,341,464 2,341,464 0.53 1,360,085	Rutherford County Co Open Date Survey Date Years Open Fiscal Year Tons Total Tons Disposed to Date * Average Tons per Year Volume Used Volume Constructed Total Permitted Volume * Compaction Density * Remaining Volume for Future Construction * Remaining Permitted Volume * Approximate Constructed	\$D 1/1/2001 7/7/2022 21.5 15,179.95 15,179.95 705.67 9,031 300,000 300,000 1.68 290,969
Wall Recycling CDL Open Date Survey Date Years Open Fiscal Year Tons Total Tons Disposed to Date * Average Tons per Year Volume Used Volume Constructed Total Permitted Volume * Compaction Density * Remaining Volume for Future Construction * Remaining Permitted Volume * Approximate Constructed Remaining in Tons	10/19/2001 2/16/2022 20.3 27,131.07 283,457.95 13,943.84 496,633 551,951 1,104,617 0.57 55,318 607,984 31,573.3	Robeson County CD Open Date Survey Date Years Open Fiscal Year Tons Total Tons Disposed to Date * Average Tons per Year Volume Used Volume Constructed Total Permitted Volume * Compaction Density * Remaining Volume for Future Construction * Remaining Permitted Volume * Approximate Constructed Remaining in Tons	LF 1/2/1998 5/31/2022 24.4 29,733.25 516,475.00 21,160.12 981,379 2,341,464 2,341,464 0.53 1,360,085 1,360,085 715,778.4	Rutherford County Co Open Date Survey Date Years Open Fiscal Year Tons Total Tons Disposed to Date * Average Tons per Year Volume Used Volume Constructed Total Permitted Volume * Compaction Density * Remaining Volume for Future Construction * Remaining Permitted Volume * Approximate Constructed Remaining in Tons	\$\text{8D}\$ 1/1/2001 7/7/2022 21.5 15,179.95 15,179.95 705.67 9,031 300,000 300,000 1.68 290,969 290,969 489,081.5
Wall Recycling CDL Open Date Survey Date Years Open Fiscal Year Tons Total Tons Disposed to Date * Average Tons per Year Volume Used Volume Constructed Total Permitted Volume * Compaction Density * Remaining Volume for Future Construction * Remaining Permitted Volume * Approximate Constructed	10/19/2001 2/16/2022 20.3 27,131.07 283,457.95 13,943.84 496,633 551,951 1,104,617 0.57 55,318	Robeson County CD Open Date Survey Date Years Open Fiscal Year Tons Total Tons Disposed to Date * Average Tons per Year Volume Used Volume Constructed Total Permitted Volume * Compaction Density * Remaining Volume for Future Construction * Remaining Permitted Volume * Approximate Constructed	LF 1/2/1998 5/31/2022 24.4 29,733.25 516,475.00 21,160.12 981,379 2,341,464 2,341,464 0.53 1,360,085	Rutherford County Co Open Date Survey Date Years Open Fiscal Year Tons Total Tons Disposed to Date * Average Tons per Year Volume Used Volume Constructed Total Permitted Volume * Compaction Density * Remaining Volume for Future Construction * Remaining Permitted Volume * Approximate Constructed	\$D 1/1/2001 7/7/2022 21.5 15,179.95 15,179.95 705.67 9,031 300,000 300,000 1.68 290,969
Wall Recycling CDL Open Date Survey Date Years Open Fiscal Year Tons Total Tons Disposed to Date * Average Tons per Year Volume Used Volume Constructed Total Permitted Volume * Compaction Density * Remaining Volume for Future Construction * Remaining Permitted Volume * Approximate Constructed Remaining in Tons * Approximate Constructed	10/19/2001 2/16/2022 20.3 27,131.07 283,457.95 13,943.84 496,633 551,951 1,104,617 0.57 55,318 607,984 31,573.3	Robeson County CD Open Date Survey Date Years Open Fiscal Year Tons Total Tons Disposed to Date * Average Tons per Year Volume Used Volume Constructed Total Permitted Volume * Compaction Density * Remaining Volume for Future Construction * Remaining Permitted Volume * Approximate Constructed Remaining in Tons * Approximate Constructed	LF 1/2/1998 5/31/2022 24.4 29,733.25 516,475.00 21,160.12 981,379 2,341,464 2,341,464 0.53 1,360,085 1,360,085 715,778.4	Rutherford County Co Open Date Survey Date Years Open Fiscal Year Tons Total Tons Disposed to Date * Average Tons per Year Volume Used Volume Constructed Total Permitted Volume * Compaction Density * Remaining Volume for Future Construction * Remaining Permitted Volume * Approximate Constructed Remaining in Tons * Approximate Constructed	\$\text{8D}\$ 1/1/2001 7/7/2022 21.5 15,179.95 15,179.95 705.67 9,031 300,000 300,000 1.68 290,969 290,969 489,081.5
Wall Recycling CDL Open Date Survey Date Years Open Fiscal Year Tons Total Tons Disposed to Date * Average Tons per Year Volume Used Volume Constructed Total Permitted Volume * Compaction Density * Remaining Volume for Future Construction * Remaining Permitted Volume * Approximate Constructed Remaining in Tons * Approximate Constructed Remaining in Years * Remaining Constructed in Fiscal Year Tons * Approximate Total Permitted	10/19/2001 2/16/2022 20.3 27,131.07 283,457.95 13,943.84 496,633 551,951 1,104,617 0.57 55,318 607,984 31,573.3	Robeson County CD Open Date Survey Date Years Open Fiscal Year Tons Total Tons Disposed to Date * Average Tons per Year Volume Used Volume Constructed Total Permitted Volume * Compaction Density * Remaining Volume for Future Construction * Remaining Permitted Volume * Approximate Constructed Remaining in Tons * Approximate Constructed Remaining in Years * Remaining Constructed in Fiscal Year Tons * Approximate Total Permitted	LF 1/2/1998 5/31/2022 24.4 29,733.25 516,475.00 21,160.12 981,379 2,341,464 2,341,464 0.53 1,360,085 1,360,085 715,778.4 33.8	Rutherford County Co Open Date Survey Date Years Open Fiscal Year Tons Total Tons Disposed to Date * Average Tons per Year Volume Used Volume Constructed Total Permitted Volume * Compaction Density * Remaining Volume for Future Construction * Remaining Permitted Volume * Approximate Constructed Remaining in Tons * Approximate Constructed Remaining in Years * Remaining Constructed in Fiscal Year Tons * Approximate Total Permitted	\$\text{8D}\$ 1/1/2001 7/7/2022 21.5 15,179.95 15,179.95 705.67 9,031 300,000 300,000 1.68 290,969 290,969 489,081.5
Wall Recycling CDL Open Date Survey Date Years Open Fiscal Year Tons Total Tons Disposed to Date * Average Tons per Year Volume Used Volume Constructed Total Permitted Volume * Compaction Density * Remaining Volume for Future Construction * Remaining Permitted Volume * Approximate Constructed Remaining in Tons * Approximate Constructed Remaining in Years * Remaining Constructed in Fiscal Year Tons * Approximate Total Permitted Volume Remaining in Tons	10/19/2001 2/16/2022 20.3 27,131.07 283,457.95 13,943.84 496,633 551,951 1,104,617 0.57 55,318 607,984 31,573.3 2.3	Robeson County CD Open Date Survey Date Years Open Fiscal Year Tons Total Tons Disposed to Date * Average Tons per Year Volume Used Volume Constructed Total Permitted Volume * Compaction Density * Remaining Volume for Future Construction * Remaining Permitted Volume * Approximate Constructed Remaining in Tons * Approximate Constructed Remaining in Years * Remaining Constructed in Fiscal Year Tons * Approximate Total Permitted Volume Remaining in Tons	LF 1/2/1998 5/31/2022 24.4 29,733.25 516,475.00 21,160.12 981,379 2,341,464 0.53 1,360,085 1,360,085 715,778.4 33.8 24.1 715,778	Rutherford County Co Open Date Survey Date Years Open Fiscal Year Tons Total Tons Disposed to Date * Average Tons per Year Volume Used Volume Constructed Total Permitted Volume * Compaction Density * Remaining Volume for Future Construction * Remaining Permitted Volume * Approximate Constructed Remaining in Tons * Approximate Constructed Remaining in Years * Remaining Constructed in Fiscal Year Tons * Approximate Total Permitted Volume Remaining in Tons	\$\text{8D}\$ 1/1/2001 7/7/2022 21.5 15,179.95 15,179.95 705.67 9,031 300,000 300,000 1.68 290,969 290,969 489,081.5 693.1 32.2
Wall Recycling CDL Open Date Survey Date Years Open Fiscal Year Tons Total Tons Disposed to Date * Average Tons per Year Volume Used Volume Constructed Total Permitted Volume * Compaction Density * Remaining Volume for Future Construction * Remaining Permitted Volume * Approximate Constructed Remaining in Tons * Approximate Constructed Remaining in Years * Remaining Constructed in Fiscal Year Tons * Approximate Total Permitted	10/19/2001 2/16/2022 20.3 27,131.07 283,457.95 13,943.84 496,633 551,951 1,104,617 0.57 55,318 607,984 31,573.3 2.3	Robeson County CD Open Date Survey Date Years Open Fiscal Year Tons Total Tons Disposed to Date * Average Tons per Year Volume Used Volume Constructed Total Permitted Volume * Compaction Density * Remaining Volume for Future Construction * Remaining Permitted Volume * Approximate Constructed Remaining in Tons * Approximate Constructed Remaining in Years * Remaining Constructed in Fiscal Year Tons * Approximate Total Permitted	LF 1/2/1998 5/31/2022 24.4 29,733.25 516,475.00 21,160.12 981,379 2,341,464 0.53 1,360,085 1,360,085 715,778.4 33.8 24.1	Rutherford County Co Open Date Survey Date Years Open Fiscal Year Tons Total Tons Disposed to Date * Average Tons per Year Volume Used Volume Constructed Total Permitted Volume * Compaction Density * Remaining Volume for Future Construction * Remaining Permitted Volume * Approximate Constructed Remaining in Tons * Approximate Constructed Remaining in Years * Remaining Constructed in Fiscal Year Tons * Approximate Total Permitted	\$\(\text{ND}\) 1/1/2001 7/7/2022 21.5 15,179.95 15,179.95 705.67 9,031 300,000 300,000 1.68 290,969 290,969 489,081.5 693.1 32.2
Wall Recycling CDL Open Date Survey Date Years Open Fiscal Year Tons Total Tons Disposed to Date * Average Tons per Year Volume Used Volume Constructed Total Permitted Volume * Compaction Density * Remaining Volume for Future Construction * Remaining Permitted Volume * Approximate Constructed Remaining in Tons * Approximate Constructed Remaining in Years * Remaining Constructed in Fiscal Year Tons * Approximate Total Permitted Volume Remaining in Tons * Approximate Total Permitted	10/19/2001 2/16/2022 20.3 27,131.07 283,457.95 13,943.84 496,633 551,951 1,104,617 0.57 55,318 607,984 31,573.3 2.3	Robeson County CD Open Date Survey Date Years Open Fiscal Year Tons Total Tons Disposed to Date * Average Tons per Year Volume Used Volume Constructed Total Permitted Volume * Compaction Density * Remaining Volume for Future Construction * Remaining Permitted Volume * Approximate Constructed Remaining in Tons * Approximate Constructed Remaining in Years * Remaining Constructed in Fiscal Year Tons * Approximate Total Permitted Volume Remaining in Tons * Approximate Total Permitted	LF 1/2/1998 5/31/2022 24.4 29,733.25 516,475.00 21,160.12 981,379 2,341,464 0.53 1,360,085 1,360,085 715,778.4 33.8 24.1 715,778	Rutherford County Co Open Date Survey Date Years Open Fiscal Year Tons Total Tons Disposed to Date * Average Tons per Year Volume Used Volume Constructed Total Permitted Volume * Compaction Density * Remaining Volume for Future Construction * Remaining Permitted Volume * Approximate Constructed Remaining in Tons * Approximate Constructed Remaining in Years * Remaining Constructed in Fiscal Year Tons * Approximate Total Permitted Volume Remaining in Tons * Approximate Total Permitted	\$\text{8D}\$ 1/1/2001 7/7/2022 21.5 15,179.95 15,179.95 705.67 9,031 300,000 300,000 1.68 290,969 290,969 489,081.5 693.1 32.2

			· · ·	
				5/31/1998
	-			6/17/2022
				24.0
				17,984.12
	,	,		416,462.00
				17,319.00
				827,380
				2,390,900
,,				2,390,900
				0.50 1,563,520
805,379		508,774		1,303,320
1.931.878		508,774		1,563,520
			· · ·	786,998.3
,	Remaining in Tons		Remaining in Tons	
81.9	* Approximate Constructed	19.6	* Approximate Constructed	45.4
	Remaining in Years		Remaining in Years	
452.9	* Remaining Constructed in Fiscal	37.5	* Remaining Constructed in Fiscal	43.8
	Year Tons		Year Tons	
575,503	* Approximate Total Permitted	269,012	Approximate Total Permitted	786,998
	Volume Remaining in Tons			
196.5		19.6		45.4
1.096.2		27 C		43.8
1,000.3		37.3		45.6
98 CD		20 CD		1 CD
)	Shotwell Landfill, In	nc	Red Rock Disposal C&D L	andfill
1/1/1998	Open Date	10/13/1997	Open Date	11/19/2001
7/11/2022	Survey Date	6/4/2022	Survey Date	1/6/2022
24.5	Years Open	24.6	Years Open	~~ -
75,183.93				20.1
,	Fiscal Year Tons	139,683.48	Fiscal Year Tons	20.1 425,688.66
662,444.00	Fiscal Year Tons Total Tons Disposed to Date	139,683.48 1,524,691.80		
			Fiscal Year Tons	425,688.66
662,444.00	Total Tons Disposed to Date	1,524,691.80	Fiscal Year Tons Total Tons Disposed to Date	425,688.66 3,227,834.00
662,444.00 27,013.25 1,514,421 1,525,700	Total Tons Disposed to Date * Average Tons per Year Volume Used Volume Constructed	1,524,691.80 61,877.08 3,918,139 5,300,000	Fiscal Year Tons Total Tons Disposed to Date * Average Tons per Year Volume Used Volume Constructed	425,688.66 3,227,834.00 160,338.14 5,085,514 6,907,990
662,444.00 27,013.25 1,514,421 1,525,700 1,673,800	Total Tons Disposed to Date * Average Tons per Year Volume Used Volume Constructed Total Permitted Volume	1,524,691.80 61,877.08 3,918,139 5,300,000 9,800,000	Fiscal Year Tons Total Tons Disposed to Date * Average Tons per Year Volume Used Volume Constructed Total Permitted Volume	425,688.66 3,227,834.00 160,338.14 5,085,514 6,907,990 19,177,110
662,444.00 27,013.25 1,514,421 1,525,700 1,673,800 0.44	* Average Tons per Year Volume Used Volume Constructed Total Permitted Volume * Compaction Density	1,524,691.80 61,877.08 3,918,139 5,300,000 9,800,000 0.39	Fiscal Year Tons Total Tons Disposed to Date * Average Tons per Year Volume Used Volume Constructed Total Permitted Volume * Compaction Density	425,688.66 3,227,834.00 160,338.14 5,085,514 6,907,990 19,177,110 0.63
662,444.00 27,013.25 1,514,421 1,525,700 1,673,800	* Average Tons per Year Volume Used Volume Constructed Total Permitted Volume Compaction Density Remaining Volume for Future	1,524,691.80 61,877.08 3,918,139 5,300,000 9,800,000	Fiscal Year Tons Total Tons Disposed to Date * Average Tons per Year Volume Used Volume Constructed Total Permitted Volume * Compaction Density * Remaining Volume for Future	425,688.66 3,227,834.00 160,338.14 5,085,514 6,907,990 19,177,110
662,444.00 27,013.25 1,514,421 1,525,700 1,673,800 0.44 11,279	Total Tons Disposed to Date * Average Tons per Year Volume Used Volume Constructed Total Permitted Volume * Compaction Density * Remaining Volume for Future Construction	1,524,691.80 61,877.08 3,918,139 5,300,000 9,800,000 0.39 1,381,861	Fiscal Year Tons Total Tons Disposed to Date * Average Tons per Year Volume Used Volume Constructed Total Permitted Volume * Compaction Density * Remaining Volume for Future Construction	425,688.66 3,227,834.00 160,338.14 5,085,514 6,907,990 19,177,110 0.63 1,822,476
662,444.00 27,013.25 1,514,421 1,525,700 1,673,800 0.44 11,279 159,379	Total Tons Disposed to Date * Average Tons per Year Volume Used Volume Constructed Total Permitted Volume * Compaction Density * Remaining Volume for Future Construction * Remaining Permitted Volume	1,524,691.80 61,877.08 3,918,139 5,300,000 9,800,000 0.39 1,381,861 5,881,861	Fiscal Year Tons Total Tons Disposed to Date * Average Tons per Year Volume Used Volume Constructed Total Permitted Volume * Compaction Density * Remaining Volume for Future Construction * Remaining Permitted Volume	425,688.66 3,227,834.00 160,338.14 5,085,514 6,907,990 19,177,110 0.63 1,822,476 14,091,596
662,444.00 27,013.25 1,514,421 1,525,700 1,673,800 0.44 11,279	Total Tons Disposed to Date * Average Tons per Year Volume Used Volume Constructed Total Permitted Volume * Compaction Density * Remaining Volume for Future Construction	1,524,691.80 61,877.08 3,918,139 5,300,000 9,800,000 0.39 1,381,861	Fiscal Year Tons Total Tons Disposed to Date * Average Tons per Year Volume Used Volume Constructed Total Permitted Volume * Compaction Density * Remaining Volume for Future Construction	425,688.66 3,227,834.00 160,338.14 5,085,514 6,907,990 19,177,110 0.63 1,822,476
662,444.00 27,013.25 1,514,421 1,525,700 1,673,800 0.44 11,279 159,379	* Average Tons per Year Volume Used Volume Constructed Total Permitted Volume * Compaction Density * Remaining Volume for Future Construction * Remaining Permitted Volume * Approximate Constructed	1,524,691.80 61,877.08 3,918,139 5,300,000 9,800,000 0.39 1,381,861 5,881,861	Fiscal Year Tons Total Tons Disposed to Date * Average Tons per Year Volume Used Volume Constructed Total Permitted Volume * Compaction Density * Remaining Volume for Future Construction * Remaining Permitted Volume * Approximate Constructed	425,688.66 3,227,834.00 160,338.14 5,085,514 6,907,990 19,177,110 0.63 1,822,476 14,091,596
662,444.00 27,013.25 1,514,421 1,525,700 1,673,800 0.44 11,279 159,379 4,933.7	Total Tons Disposed to Date * Average Tons per Year Volume Used Volume Constructed Total Permitted Volume * Compaction Density * Remaining Volume for Future Construction * Remaining Permitted Volume * Approximate Constructed Remaining in Tons	1,524,691.80 61,877.08 3,918,139 5,300,000 9,800,000 0.39 1,381,861 5,881,861 537,732.9	Fiscal Year Tons Total Tons Disposed to Date * Average Tons per Year Volume Used Volume Constructed Total Permitted Volume * Compaction Density * Remaining Volume for Future Construction * Remaining Permitted Volume * Approximate Constructed Remaining in Tons	425,688.66 3,227,834.00 160,338.14 5,085,514 6,907,990 19,177,110 0.63 1,822,476 14,091,596 1,156,746.4
662,444.00 27,013.25 1,514,421 1,525,700 1,673,800 0.44 11,279 159,379 4,933.7	Total Tons Disposed to Date * Average Tons per Year Volume Used Volume Constructed Total Permitted Volume * Compaction Density * Remaining Volume for Future Construction * Remaining Permitted Volume * Approximate Constructed Remaining in Tons * Approximate Constructed	1,524,691.80 61,877.08 3,918,139 5,300,000 9,800,000 0.39 1,381,861 5,881,861 537,732.9	Fiscal Year Tons Total Tons Disposed to Date * Average Tons per Year Volume Used Volume Constructed Total Permitted Volume * Compaction Density * Remaining Volume for Future Construction * Remaining Permitted Volume * Approximate Constructed Remaining in Tons * Approximate Constructed Remaining in Years	425,688.66 3,227,834.00 160,338.14 5,085,514 6,907,990 19,177,110 0.63 1,822,476 14,091,596 1,156,746.4
662,444.00 27,013.25 1,514,421 1,525,700 1,673,800 0.44 11,279 159,379 4,933.7	* Average Tons per Year Volume Used Volume Constructed Total Permitted Volume * Compaction Density * Remaining Volume for Future Construction * Remaining Permitted Volume * Approximate Constructed Remaining in Tons * Approximate Constructed Remaining in Years	1,524,691.80 61,877.08 3,918,139 5,300,000 9,800,000 0.39 1,381,861 5,881,861 537,732.9	Fiscal Year Tons Total Tons Disposed to Date * Average Tons per Year Volume Used Volume Constructed Total Permitted Volume * Compaction Density * Remaining Volume for Future Construction * Remaining Permitted Volume * Approximate Constructed Remaining in Tons * Approximate Constructed	425,688.66 3,227,834.00 160,338.14 5,085,514 6,907,990 19,177,110 0.63 1,822,476 14,091,596 1,156,746.4 7.2
662,444.00 27,013.25 1,514,421 1,525,700 1,673,800 0.44 11,279 159,379 4,933.7	* Average Tons per Year Volume Used Volume Constructed Total Permitted Volume * Compaction Density * Remaining Volume for Future Construction * Remaining Permitted Volume * Approximate Constructed Remaining in Tons * Approximate Constructed Remaining in Years * Remaining Constructed in Fiscal	1,524,691.80 61,877.08 3,918,139 5,300,000 9,800,000 0.39 1,381,861 5,881,861 537,732.9	Fiscal Year Tons Total Tons Disposed to Date * Average Tons per Year Volume Used Volume Constructed Total Permitted Volume * Compaction Density * Remaining Volume for Future Construction * Remaining Permitted Volume * Approximate Constructed Remaining in Tons * Approximate Constructed Remaining in Years * Remaining Constructed in Fiscal	425,688.66 3,227,834.00 160,338.14 5,085,514 6,907,990 19,177,110 0.63 1,822,476 14,091,596 1,156,746.4 7.2
662,444.00 27,013.25 1,514,421 1,525,700 1,673,800 0.44 11,279 159,379 4,933.7 0.2 0.1	* Average Tons per Year Volume Used Volume Constructed Total Permitted Volume * Compaction Density * Remaining Volume for Future Construction * Remaining Permitted Volume * Approximate Constructed Remaining in Tons * Approximate Constructed Remaining in Years * Remaining Constructed in Fiscal Year Tons * Approximate Total Permitted Volume Remaining in Tons	1,524,691.80 61,877.08 3,918,139 5,300,000 9,800,000 0.39 1,381,861 5,881,861 537,732.9 8.7 3.8	Fiscal Year Tons Total Tons Disposed to Date * Average Tons per Year Volume Used Volume Constructed Total Permitted Volume * Compaction Density * Remaining Volume for Future Construction * Remaining Permitted Volume * Approximate Constructed Remaining in Tons * Approximate Constructed Remaining in Years * Remaining Constructed in Fiscal Year Tons * Approximate Total Permitted Volume Remaining in Tons	425,688.66 3,227,834.00 160,338.14 5,085,514 6,907,990 19,177,110 0.63 1,822,476 14,091,596 1,156,746.4 7.2 2.7
662,444.00 27,013.25 1,514,421 1,525,700 1,673,800 0.44 11,279 159,379 4,933.7 0.2	* Average Tons per Year Volume Used Volume Constructed Total Permitted Volume * Compaction Density * Remaining Volume for Future Construction * Remaining Permitted Volume * Approximate Constructed Remaining in Tons * Approximate Constructed Remaining in Years * Remaining Constructed in Fiscal Year Tons * Approximate Total Permitted Volume Remaining in Tons * Approximate Total Permitted	1,524,691.80 61,877.08 3,918,139 5,300,000 9,800,000 0.39 1,381,861 5,881,861 537,732.9 8.7	Fiscal Year Tons Total Tons Disposed to Date * Average Tons per Year Volume Used Volume Constructed Total Permitted Volume * Compaction Density * Remaining Volume for Future Construction * Remaining Permitted Volume * Approximate Constructed Remaining in Tons * Approximate Constructed Remaining in Years * Remaining Constructed in Fiscal Year Tons * Approximate Total Permitted Volume Remaining in Tons * Approximate Total Permitted Volume Remaining in Tons * Approximate Total Permitted	425,688.66 3,227,834.00 160,338.14 5,085,514 6,907,990 19,177,110 0.63 1,822,476 14,091,596 1,156,746.4 7.2 2.7
662,444.00 27,013.25 1,514,421 1,525,700 1,673,800 0.44 11,279 159,379 4,933.7 0.2 0.1	* Average Tons per Year Volume Used Volume Constructed Total Permitted Volume * Compaction Density * Remaining Volume for Future Construction * Remaining Permitted Volume * Approximate Constructed Remaining in Tons * Approximate Constructed Remaining in Years * Remaining Constructed in Fiscal Year Tons * Approximate Total Permitted Volume Remaining in Tons	1,524,691.80 61,877.08 3,918,139 5,300,000 9,800,000 0.39 1,381,861 5,881,861 537,732.9 8.7 3.8	Fiscal Year Tons Total Tons Disposed to Date * Average Tons per Year Volume Used Volume Constructed Total Permitted Volume * Compaction Density * Remaining Volume for Future Construction * Remaining Permitted Volume * Approximate Constructed Remaining in Tons * Approximate Constructed Remaining in Years * Remaining Constructed in Fiscal Year Tons * Approximate Total Permitted Volume Remaining in Tons	425,688.66 3,227,834.00 160,338.14 5,085,514 6,907,990 19,177,110 0.63 1,822,476 14,091,596 1,156,746.4 7.2 2.7 8,944,097
	452.9 575,503 196.5 1,086.3 08 CD 1/1/1998 7/11/2022 24.5	al, LLC 9/16/1996 Open Date 1/6/2022 Survey Date 25.3 Years Open 529.78 Fiscal Year Tons 74,118.00 Total Tons Disposed to Date 2,928.88 Average Tons per Year 248,803 Volume Used 1,054,182 Volume Constructed 2,180,681 Total Permitted Volume 0.30 Remaining Volume for Future Construction 1,931,878 Remaining Permitted Volume 239,921.1 Approximate Constructed Remaining in Tons 81.9 Remaining Constructed in Fiscal Year Tons 452.9 Remaining Constructed in Fiscal Year Tons 452.9 Approximate Total Permitted Volume Remaining in Tons 196.5 Approximate Total Permitted Volume Remaining in Years 1,086.3 Approximate Total Permitted Volume Remaining in Fiscal Year Tons Approximate Total Permitted Volume Remaining in Fiscal Year Tons Shotwell Landfill, In 1/1/1998 Open Date 7/11/2022 Survey Date	al, LLC 9/16/1996 Open Date 1/1/1998 1/6/2022 Survey Date 6/6/2022 25.3 Years Open 24.4 529.78 Fiscal Year Tons 7,175.76 74,118.00 Total Tons Disposed to Date 336,107.00 2,928.88 * Average Tons per Year 13,759.59 248,803 Volume Used 635,668 1,054,182 Volume Constructed 1,144,442 2,180,681 Total Permitted Volume 1,144,442 0.30 * Compaction Density 0.53 805,379 * Remaining Volume for Future Construction 1,931,878 * Remaining Permitted Volume 1,931,878 * Remaining Permitted Volume 452.9 * Approximate Constructed Remaining in Tons 81.9 * Approximate Constructed Remaining in Years 452.9 * Remaining Constructed in Fiscal Year Tons 575,503 * Approximate Total Permitted Volume Remaining in Tons 196.5 * Approximate Total Permitted Volume Remaining in Tons 196.5 * Approximate Total Permitted Volume Remaining in Tons 196.5 * Approximate Total Permitted Volume Remaining in Tons 196.5 * Approximate Total Permitted Volume Remaining in Fiscal Year Tons 1,086.3 * Approximate Total Permitted Volume Remaining in Fors 1,086.3 * Approximate Total Permitted Volume Remaining in Fiscal Year Tons 1,086.3 * Approximate Total Permitted Volume Remaining in Fiscal Year Tons 26 * Approximate Total Permitted Volume Remaining in Fors 1,086.3 * Approximate Total Permitted Volume Remaining in Fiscal Year Tons 28 CD * Wake 9226-CDLF-2020 CD Shotwell Landfill, Inc 1/1/1998 7/11/2022 Survey Date 6/4/2022	Scotland

Wake 9230-CDLF-20		Wake 9231-CDLF-20		Washington 9404-CDLF-199	
Greenway Waste Solutions	of Apex, LLC	Brownfield Road C&D L		Washington County C&D	
Open Date	10/1/2002	Open Date	10/1/2003	Open Date	1/1/1996
Survey Date	6/30/2022	Survey Date	1/6/2022	Survey Date	4/21/2021
Years Open	19.7	Years Open	18.3	Years Open	25.3
Fiscal Year Tons	81,362.03	Fiscal Year Tons	384,855.93	Fiscal Year Tons	737.94
Total Tons Disposed to Date	1,674,359.00	Total Tons Disposed to Date	2,568,838.00	Total Tons Disposed to Date	1.00
* Average Tons per Year	84,797.51	* Average Tons per Year	140,627.71	* Average Tons per Year	0.04
Volume Used	3,017,407	Volume Used	4,008,484	Volume Used	0
Volume Constructed	3,130,000	Volume Constructed	6,203,700	Volume Constructed	77,142
Total Permitted Volume	3,130,000	Total Permitted Volume	8,426,800	Total Permitted Volume	147,076
* Compaction Density	0.55	* Compaction Density	0.64	* Compaction Density	0.00
* Remaining Volume for Future	112,593	* Remaining Volume for Future	2,195,216	* Remaining Volume for Future	77,142
Construction	112 502	Construction	4 410 316	Construction	147.076
* Remaining Permitted Volume	112,593	* Remaining Permitted Volume	4,418,316	* Remaining Permitted Volume	147,076
* Approximate Constructed Remaining in Tons	62,477.9	* Approximate Constructed Remaining in Tons	1,406,804.7	* Approximate Constructed Remaining in Tons	0.0
 * Approximate Constructed Remaining in Years 	0.7	* Approximate Constructed Remaining in Years	10.0	* Approximate Constructed Remaining in Years	0.0
* Remaining Constructed in Fiscal Year Tons	0.8	* Remaining Constructed in Fiscal Year Tons	3.7	* Remaining Constructed in Fiscal Year Tons	0.0
* Approximate Total Permitted Volume Remaining in Tons	62,478	* Approximate Total Permitted Volume Remaining in Tons	2,831,479	* Approximate Total Permitted Volume Remaining in Tons	0
* Approximate Total Permitted Volume Remaining in Years	0.7	* Approximate Total Permitted Volume Remaining in Years	20.1	* Approximate Total Permitted Volume Remaining in Years	0.0
* Approximate Total Tonnage Remaining in Fiscal Year Tons	0.8	* Approximate Total Tonnage Remaining in Fiscal Year Tons	7.4	* Approximate Total Tonnage Remaining in Fiscal Year Tons	0.0
Wayne 9601-CDLF-19	97 CD	Wilson 9809-CDLF-20	04 CD	Buncombe 1119-INDUS-20	20 Indus
Wayne County CD		Wilson County Westside Co		Duke Energy Progress - As	
Open Date	1/1/1998	Open Date	10/4/2004	Open Date	4/1/2021
Survey Date	6/16/2022	Survey Date	4/7/2022	Survey Date	5/28/2022
Years Open	24.5	Years Open	17.5	Years Open	1.2
Fiscal Year Tons	27,470.30	Fiscal Year Tons	27,432.86	Fiscal Year Tons	1,057,828.00
Total Tons Disposed to Date	703,547.00	Total Tons Disposed to Date	474,537.44	Total Tons Disposed to Date	1,262,515.00
* Average Tons per Year	28,769.65	* Average Tons per Year	27,107.41	* Average Tons per Year	1,092,733.66
Volume Used	1,796,037	Volume Used	64,031	Volume Used	1,116,423
Volume Constructed	2,736,883	Volume Constructed	472,660	Volume Constructed	1,262,515
Total Permitted Volume	2,736,883	Total Permitted Volume	2,002,070	Total Permitted Volume	1,262,515
* Compaction Density	0.39	* Compaction Density	7.41	* Compaction Density	1.13
* Remaining Volume for Future	940,846	* Remaining Volume for Future	408,629	* Remaining Volume for Future	146,092
Construction * Remaining Permitted Volume	940,846	* Remaining Permitted Volume	1,938,039	* Remaining Permitted Volume	146,092
* Approximate Constructed	368,550.0	* Approximate Constructed	3,028,373.1	* Approximate Constructed	165,209.2
Remaining in Tons * Approximate Constructed		Remaining in Tons	111.7	Remaining in Tons * Approximate Constructed	0.2
	12.8	* Approximate Constructed	111.7		
Remaining in Years * Remaining Constructed in Fiscal	13.4	* Approximate Constructed Remaining in Years * Remaining Constructed in Fiscal	110.4	Remaining in Years	0.2
Remaining in Years * Remaining Constructed in Fiscal Year Tons	13.4	Remaining in Years * Remaining Constructed in Fiscal Year Tons	110.4	Remaining in Years * Remaining Constructed in Fiscal Year Tons	
Remaining in Years * Remaining Constructed in Fiscal Year Tons * Approximate Total Permitted Volume Remaining in Tons	13.4 368,550	Remaining in Years * Remaining Constructed in Fiscal Year Tons * Approximate Total Permitted Volume Remaining in Tons	110.4 14,362,919	Remaining in Years * Remaining Constructed in Fiscal Year Tons * Approximate Total Permitted Volume Remaining in Tons	165,209
Remaining in Years * Remaining Constructed in Fiscal Year Tons * Approximate Total Permitted	13.4	Remaining in Years * Remaining Constructed in Fiscal Year Tons * Approximate Total Permitted	110.4	Remaining in Years * Remaining Constructed in Fiscal Year Tons * Approximate Total Permitted	

Catawba 1812-INDUS-20		Columbus	2402-INDUS-20	005 Indus	Gaston 3612-INDUS-20	008 Indus
Duke Energy Carolinas - Marsh	all, Industrial	1	nternational Pape		Duke Energy Carolinas	
Open Date	3/7/2011		Open Date	12/30/2002	Open Date	12/9/2009
Survey Date	5/9/2022		Survey Date	4/25/2022	Survey Date	5/24/2021
Years Open	11.2		Years Open	19.3	Years Open	11.5
Fiscal Year Tons	1,306,356.00		Fiscal Year Tons	92,458.00	Fiscal Year Tons	30,542.00
Total Tons Disposed to Date	4,101,045.00		Disposed to Date	2,179,138.00	Total Tons Disposed to Date	1,561,835.00
* Average Tons per Year	367,044.03	* Avera	ge Tons per Year	112,801.89	* Average Tons per Year	136,343.27
Volume Used	3,403,938		Volume Used	1,150,866	Volume Used	1,253,760
Volume Constructed	3,829,020		ume Constructed	2,290,150	Volume Constructed	2,082,500
Total Permitted Volume	18,679,000		ermitted Volume	2,290,150	Total Permitted Volume	6,040,700
* Compaction Density	1.20		mpaction Density	1.89	* Compaction Density	1.25
* Remaining Volume for Future	425,082	* Remaining Vo	Construction	1,139,284	* Remaining Volume for Future	828,740
* Remaining Permitted Volume	15,275,062	* Remaining P	ermitted Volume	1,139,284	* Remaining Permitted Volume	4,786,940
* Approximate Constructed	512,136.4		ate Constructed	2,157,207.8	* Approximate Constructed	1,032,378.7
Remaining in Tons		R	emaining in Tons		Remaining in Tons	
* Approximate Constructed	1.4		ate Constructed	19.1	* Approximate Constructed	7.6
Remaining in Years			emaining in Years		Remaining in Years	
* Remaining Constructed in Fiscal Year Tons	0.4	* Remaining Cons	structed in Fiscal Year Tons	23.3	* Remaining Constructed in Fiscal Year Tons	33.8
* Approximate Total Permitted	18,403,307	* Approximate	Total Permitted	2,157,208	* Approximate Total Permitted	5,963,191
Volume Remaining in Tons	,,		emaining in Tons	_,,	Volume Remaining in Tons	0,000,000
* Approximate Total Permitted	50.1	* Approximate	Total Permitted	19.1	* Approximate Total Permitted	43.7
Volume Remaining in Years		Volume Re	emaining in Years		Volume Remaining in Years	
* Approximate Total Tonnage	14.1	* Approximat	e Total Tonnage	23.3	* Approximate Total Tonnage	195.2
Democratica de Constitución Terro		D1-11-	Figure 1 Washing Transport		Demokala de Circul Versa Terra	
Remaining in Fiscal Year Tons	194 Indus		Fiscal Year Tons	101 Induc	Remaining in Fiscal Year Tons	100 Indus
Haywood 4406-INDUS-19		Mecklenburg	6004-INDUS-19		Person 7302-INDUS-19	
Haywood 4406-INDUS-19 Blue Ridge Paper Produc	cts, Inc.	Mecklenburg	6004-INDUS-19 nergy Carolinas - N	McGuire	Person 7302-INDUS-19 Duke Energy Progress - F	Roxboro
Haywood 4406-INDUS-19 Blue Ridge Paper Produc Open Date	3/28/1984	Mecklenburg	6004-INDUS-19 nergy Carolinas - N Open Date	7/30/1992	Person 7302-INDUS-1: Duke Energy Progress - F Open Date	11/25/2003
Haywood 4406-INDUS-19 Blue Ridge Paper Produc Open Date Survey Date	3/28/1984 3/21/2022	Mecklenburg	6004-INDUS-19 nergy Carolinas - N Open Date Survey Date	7/30/1992 5/5/2022	Person 7302-INDUS-11 Duke Energy Progress - F Open Date Survey Date	11/25/2003 5/9/2022
Haywood 4406-INDUS-19 Blue Ridge Paper Product Open Date Survey Date Years Open	3/28/1984 3/21/2022 38.0	Mecklenburg	6004-INDUS-15 nergy Carolinas - N Open Date Survey Date Years Open	7/30/1992 5/5/2022 29.8	Person 7302-INDUS-11 Duke Energy Progress - F Open Date Survey Date Years Open	11/25/2003 5/9/2022 18.5
Haywood 4406-INDUS-19 Blue Ridge Paper Product Open Date Survey Date Years Open Fiscal Year Tons	3/28/1984 3/21/2022 38.0 352,960.00	Mecklenburg Duke Ei	6004-INDUS-19 nergy Carolinas - N Open Date Survey Date Years Open Fiscal Year Tons	7/30/1992 5/5/2022 29.8 1,134.24	Person 7302-INDUS-11 Duke Energy Progress - F Open Date Survey Date Years Open Fiscal Year Tons	11/25/2003 5/9/2022 18.5 1,092,256.00
Blue Ridge Paper Production Open Date Survey Date Years Open Fiscal Year Tons Total Tons Disposed to Date	3/28/1984 3/21/2022 38.0 352,960.00 9,317,961.00	Mecklenburg Duke Ei	6004-INDUS-15 nergy Carolinas - N Open Date Survey Date Years Open Fiscal Year Tons Disposed to Date	7/30/1992 5/5/2022 29.8 1,134.24 72,234.00	Person 7302-INDUS-11 Duke Energy Progress - F Open Date Survey Date Years Open Fiscal Year Tons Total Tons Disposed to Date	11/25/2003 5/9/2022 18.5 1,092,256.00 8,773,830.00
Haywood 4406-INDUS-19 Blue Ridge Paper Product Open Date Survey Date Years Open Fiscal Year Tons	3/28/1984 3/21/2022 38.0 352,960.00 9,317,961.00 245,342.07	Mecklenburg Duke Ei	open Date Survey Date Years Open Fiscal Year Tons Disposed to Date ge Tons per Year	7/30/1992 5/5/2022 29.8 1,134.24 72,234.00 2,426.96	Person 7302-INDUS-11 Duke Energy Progress - F Open Date Survey Date Years Open Fiscal Year Tons	11/25/2003 5/9/2022 18.5 1,092,256.00 8,773,830.00 475,466.08
Haywood 4406-INDUS-19 Blue Ridge Paper Product Open Date Survey Date Years Open Fiscal Year Tons Total Tons Disposed to Date * Average Tons per Year Volume Used	3/28/1984 3/21/2022 38.0 352,960.00 9,317,961.00 245,342.07 5,973,731	Mecklenburg Duke En Total Tons * Avera	open Date Survey Date Years Open Fiscal Year Tons Disposed to Date ge Tons per Year Volume Used	7/30/1992 5/5/2022 29.8 1,134.24 72,234.00 2,426.96 76,509	Person 7302-INDUS-11 Duke Energy Progress - F Open Date Survey Date Years Open Fiscal Year Tons Total Tons Disposed to Date * Average Tons per Year Volume Used	11/25/2003 5/9/2022 18.5 1,092,256.00 8,773,830.00 475,466.08 9,114,202
Blue Ridge Paper Production Open Date Survey Date Years Open Fiscal Year Tons Total Tons Disposed to Date * Average Tons per Year	3/28/1984 3/21/2022 38.0 352,960.00 9,317,961.00 245,342.07 5,973,731 8,317,000	Mecklenburg Duke En Total Tons * Avera	open Date Survey Date Years Open Fiscal Year Tons Disposed to Date ge Tons per Year	7/30/1992 5/5/2022 29.8 1,134.24 72,234.00 2,426.96 76,509 140,000	Person 7302-INDUS-11 Duke Energy Progress - F Open Date Survey Date Years Open Fiscal Year Tons Total Tons Disposed to Date * Average Tons per Year	11/25/2003 5/9/2022 18.5 1,092,256.00 8,773,830.00 475,466.08 9,114,202 9,412,000
Haywood 4406-INDUS-19 Blue Ridge Paper Product Open Date Survey Date Years Open Fiscal Year Tons Total Tons Disposed to Date * Average Tons per Year Volume Used Volume Constructed Total Permitted Volume	3/28/1984 3/21/2022 38.0 352,960.00 9,317,961.00 245,342.07 5,973,731 8,317,000 8,317,000	Mecklenburg Duke En Total Tons * Avera Voli Total Potal Po	nergy Carolinas - N Open Date Survey Date Years Open Fiscal Year Tons Disposed to Date ge Tons per Year Volume Used ume Constructed ermitted Volume	7/30/1992 5/5/2022 29.8 1,134.24 72,234.00 2,426.96 76,509	Person 7302-INDUS-15 Duke Energy Progress - F Open Date Survey Date Years Open Fiscal Year Tons Total Tons Disposed to Date * Average Tons per Year Volume Used Volume Constructed Total Permitted Volume	11/25/2003 5/9/2022 18.5 1,092,256.00 8,773,830.00 475,466.08 9,114,202
Haywood 4406-INDUS-19 Blue Ridge Paper Product Open Date Survey Date Years Open Fiscal Year Tons Total Tons Disposed to Date * Average Tons per Year Volume Used Volume Constructed	3/28/1984 3/21/2022 38.0 352,960.00 9,317,961.00 245,342.07 5,973,731 8,317,000	Mecklenburg Duke En Total Tons * Avera Voli Total P. * Cor	open Date Survey Date Years Open Fiscal Year Tons Disposed to Date ge Tons per Year Volume Used ume Constructed	7/30/1992 5/5/2022 29.8 1,134.24 72,234.00 2,426.96 76,509 140,000	Person 7302-INDUS-11 Duke Energy Progress - F Open Date Survey Date Years Open Fiscal Year Tons Total Tons Disposed to Date * Average Tons per Year Volume Used Volume Constructed Total Permitted Volume * Compaction Density	80xboro 11/25/2003 5/9/2022 18.5 1,092,256.00 8,773,830.00 475,466.08 9,114,202 9,412,000 9,412,000
Haywood 4406-INDUS-19 Blue Ridge Paper Product Open Date Survey Date Years Open Fiscal Year Tons Total Tons Disposed to Date * Average Tons per Year Volume Used Volume Constructed Total Permitted Volume * Compaction Density	3/28/1984 3/21/2022 38.0 352,960.00 9,317,961.00 245,342.07 5,973,731 8,317,000 8,317,000	Mecklenburg Duke En Total Tons * Avera Voli Total P. * Cor	nergy Carolinas - N Open Date Survey Date Years Open Fiscal Year Tons Disposed to Date ge Tons per Year Volume Used ume Constructed ermitted Volume npaction Density	7/30/1992 5/5/2022 29.8 1,134.24 72,234.00 2,426.96 76,509 140,000 140,000	Person 7302-INDUS-15 Duke Energy Progress - F Open Date Survey Date Years Open Fiscal Year Tons Total Tons Disposed to Date * Average Tons per Year Volume Used Volume Constructed Total Permitted Volume	80xboro 11/25/2003 5/9/2022 18.5 1,092,256.00 8,773,830.00 475,466.08 9,114,202 9,412,000 9,412,000 0.96
Haywood 4406-INDUS-19 Blue Ridge Paper Product Open Date Survey Date Years Open Fiscal Year Tons Total Tons Disposed to Date * Average Tons per Year Volume Used Volume Constructed Total Permitted Volume * Compaction Density * Remaining Volume for Future	3/28/1984 3/21/2022 38.0 352,960.00 9,317,961.00 245,342.07 5,973,731 8,317,000 8,317,000	Total Tons * Avera Voli Total P * Remaining Vol	nergy Carolinas - N Open Date Survey Date Years Open Fiscal Year Tons Disposed to Date ge Tons per Year Volume Used ume Constructed ermitted Volume npaction Density olume for Future	7/30/1992 5/5/2022 29.8 1,134.24 72,234.00 2,426.96 76,509 140,000 140,000	Person 7302-INDUS-11 Duke Energy Progress - F Open Date Survey Date Years Open Fiscal Year Tons Total Tons Disposed to Date * Average Tons per Year Volume Used Volume Constructed Total Permitted Volume * Compaction Density * Remaining Volume for Future	80xboro 11/25/2003 5/9/2022 18.5 1,092,256.00 8,773,830.00 475,466.08 9,114,202 9,412,000 9,412,000 0.96
Blue Ridge Paper Product Open Date Survey Date Years Open Fiscal Year Tons Total Tons Disposed to Date * Average Tons per Year Volume Used Volume Constructed Total Permitted Volume * Compaction Density * Remaining Volume for Future Construction * Remaining Permitted Volume * Approximate Constructed	3/28/1984 3/21/2022 38.0 352,960.00 9,317,961.00 245,342.07 5,973,731 8,317,000 8,317,000 1.56 2,343,269	Total Tons * Avera Volume Total Properties * Remaining Properties * Approximation of the properties of the propertie	nergy Carolinas - N Open Date Survey Date Years Open Fiscal Year Tons Disposed to Date ge Tons per Year Volume Used ume Constructed ermitted Volume npaction Density olume for Future Construction ermitted Volume nate Constructed	7/30/1992 5/5/2022 29.8 1,134.24 72,234.00 2,426.96 76,509 140,000 140,000 0.94 63,491	Person 7302-INDUS-11 Duke Energy Progress - F Open Date Survey Date Years Open Fiscal Year Tons Total Tons Disposed to Date * Average Tons per Year Volume Used Volume Constructed Total Permitted Volume * Compaction Density * Remaining Volume for Future Construction * Remaining Permitted Volume * Approximate Constructed	80xboro 11/25/2003 5/9/2022 18.5 1,092,256.00 8,773,830.00 475,466.08 9,114,202 9,412,000 9,412,000 0.96 297,798
Haywood 4406-INDUS-19 Blue Ridge Paper Product Open Date Survey Date Years Open Fiscal Year Tons Total Tons Disposed to Date * Average Tons per Year Volume Used Volume Constructed Total Permitted Volume * Compaction Density * Remaining Volume for Future Construction * Remaining Permitted Volume	3/28/1984 3/21/2022 38.0 352,960.00 9,317,961.00 245,342.07 5,973,731 8,317,000 1.56 2,343,269	Total Tons * Avera Volume Total Properties * Remaining Properties * Approximate Remaining Re	nergy Carolinas - N Open Date Survey Date Years Open Fiscal Year Tons Disposed to Date ge Tons per Year Volume Used ume Constructed ermitted Volume npaction Density olume for Future Construction ermitted Volume	7/30/1992 5/5/2022 29.8 1,134.24 72,234.00 2,426.96 76,509 140,000 140,000 0.94 63,491	Person 7302-INDUS-11 Duke Energy Progress - F Open Date Survey Date Years Open Fiscal Year Tons Total Tons Disposed to Date * Average Tons per Year Volume Used Volume Constructed Total Permitted Volume * Compaction Density * Remaining Volume for Future Construction * Remaining Permitted Volume	80xboro 11/25/2003 5/9/2022 18.5 1,092,256.00 8,773,830.00 475,466.08 9,114,202 9,412,000 9,412,000 0.96 297,798
Blue Ridge Paper Product Open Date Survey Date Years Open Fiscal Year Tons Total Tons Disposed to Date * Average Tons per Year Volume Used Volume Constructed Total Permitted Volume * Compaction Density * Remaining Volume for Future Construction * Remaining Permitted Volume * Approximate Constructed Remaining in Tons	3/28/1984 3/21/2022 38.0 352,960.00 9,317,961.00 245,342.07 5,973,731 8,317,000 1.56 2,343,269 2,343,269 3,655,084.1	Total Tons * Avera Volume Total Properties * Remaining Properties * Approximate Representations * Approximate Represent	nergy Carolinas - N Open Date Survey Date Years Open Fiscal Year Tons Disposed to Date ge Tons per Year Volume Used ume Constructed ermitted Volume npaction Density olume for Future Construction ermitted Volume nate Constructed emaining in Tons	7/30/1992 5/5/2022 29.8 1,134.24 72,234.00 2,426.96 76,509 140,000 140,000 0.94 63,491 59,943.4	Person 7302-INDUS-11 Duke Energy Progress - F Open Date Survey Date Years Open Fiscal Year Tons Total Tons Disposed to Date * Average Tons per Year Volume Used Volume Constructed Total Permitted Volume * Compaction Density * Remaining Volume for Future Construction * Remaining Permitted Volume * Approximate Constructed Remaining in Tons	80xboro 11/25/2003 5/9/2022 18.5 1,092,256.00 8,773,830.00 475,466.08 9,114,202 9,412,000 9,412,000 0.96 297,798 297,798 286,676.7
Blue Ridge Paper Product Open Date Survey Date Years Open Fiscal Year Tons Total Tons Disposed to Date * Average Tons per Year Volume Used Volume Constructed Total Permitted Volume * Compaction Density * Remaining Volume for Future Construction * Remaining Permitted Volume * Approximate Constructed Remaining in Tons * Approximate Constructed Remaining in Years * Remaining Constructed in Fiscal	3/28/1984 3/21/2022 38.0 352,960.00 9,317,961.00 245,342.07 5,973,731 8,317,000 1.56 2,343,269 2,343,269 3,655,084.1	Total Tons * Avera Volume Total Properties * Remaining Properties * Approximate Representations * Approximate Represent	nergy Carolinas - Nopen Date Survey Date Years Open Fiscal Year Tons Disposed to Date ge Tons per Year Volume Used ume Constructed ermitted Volume npaction Density plume for Future Construction ermitted Volume mate Constructed emaining in Tons nate Constructed emaining in Years structed in Fiscal	7/30/1992 5/5/2022 29.8 1,134.24 72,234.00 2,426.96 76,509 140,000 140,000 0.94 63,491 59,943.4	Person 7302-INDUS-11 Duke Energy Progress - F Open Date Survey Date Years Open Fiscal Year Tons Total Tons Disposed to Date * Average Tons per Year Volume Used Volume Constructed Total Permitted Volume * Compaction Density * Remaining Volume for Future Construction * Remaining Permitted Volume * Approximate Constructed Remaining in Tons * Approximate Constructed Remaining in Years * Remaining Constructed in Fiscal	80xboro 11/25/2003 5/9/2022 18.5 1,092,256.00 8,773,830.00 475,466.08 9,114,202 9,412,000 9,412,000 0.96 297,798 297,798 286,676.7
Blue Ridge Paper Product Open Date Survey Date Years Open Fiscal Year Tons Total Tons Disposed to Date * Average Tons per Year Volume Used Volume Constructed Total Permitted Volume * Compaction Density * Remaining Volume for Future Constructed * Remaining Permitted Volume * Approximate Constructed Remaining in Tons * Approximate Constructed Remaining in Years * Remaining Constructed in Fiscal Year Tons	2ts, Inc. 3/28/1984 3/21/2022 38.0 352,960.00 9,317,961.00 245,342.07 5,973,731 8,317,000 1.56 2,343,269 2,343,269 3,655,084.1 14.9	Total Tons * Avera Voli Total P * Cor * Remaining Po * Approxim R * Approxim Remaining Cons	nergy Carolinas - Nopen Date Survey Date Years Open Fiscal Year Tons Disposed to Date ige Tons per Year Volume Used ume Constructed ermitted Volume maction Density plume for Future Construction ermitted Volume matted Volume matter of Survey mat	7/30/1992 5/5/2022 29.8 1,134.24 72,234.00 2,426.96 76,509 140,000 0.94 63,491 63,491 59,943.4 24.7	Person 7302-INDUS-11 Duke Energy Progress - F Open Date Survey Date Years Open Fiscal Year Tons Total Tons Disposed to Date * Average Tons per Year Volume Used Volume Constructed Total Permitted Volume * Compaction Density * Remaining Volume for Future Construction * Remaining Permitted Volume * Approximate Constructed Remaining in Tons * Approximate Constructed Remaining in Years * Remaining Constructed in Fiscal Year Tons	80xboro 11/25/2003 5/9/2022 18.5 1,092,256.00 8,773,830.00 475,466.08 9,114,202 9,412,000 0.96 297,798 297,798 286,676.7 0.6
Blue Ridge Paper Product Open Date Survey Date Years Open Fiscal Year Tons Total Tons Disposed to Date * Average Tons per Year Volume Used Volume Constructed Total Permitted Volume * Compaction Density * Remaining Volume for Future Constructed Remaining in Tons * Approximate Constructed Remaining in Years * Remaining Constructed Remaining in Fiscal Year Tons * Approximate Total Permitted	3/28/1984 3/21/2022 38.0 352,960.00 9,317,961.00 245,342.07 5,973,731 8,317,000 1.56 2,343,269 2,343,269 3,655,084.1	Total Tons * Avera Voli Total P * Cor * Remaining P * Approxim Re * Approxim Re * Remaining Cons * Remaining Cons * Remaining Cons	open Date Survey Date Years Open Fiscal Year Tons Disposed to Date ige Tons per Year Volume Used ume Constructed ermitted Volume Construction ermitted Volume interest Volume interest Volume construction ermitted Volume interest Volume int	7/30/1992 5/5/2022 29.8 1,134.24 72,234.00 2,426.96 76,509 140,000 140,000 0.94 63,491 59,943.4	Person 7302-INDUS-11 Duke Energy Progress - F Open Date Survey Date Years Open Fiscal Year Tons Total Tons Disposed to Date * Average Tons per Year Volume Used Volume Constructed Total Permitted Volume * Compaction Density * Remaining Volume for Future Constructed Remaining in Tons * Approximate Constructed Remaining in Years * Remaining Constructed in Fiscal Year Tons * Approximate Total Permitted	80xboro 11/25/2003 5/9/2022 18.5 1,092,256.00 8,773,830.00 475,466.08 9,114,202 9,412,000 0.96 297,798 297,798 286,676.7
Blue Ridge Paper Product Open Date Survey Date Years Open Fiscal Year Tons Total Tons Disposed to Date * Average Tons per Year Volume Used Volume Constructed Total Permitted Volume * Compaction Density * Remaining Volume for Future Constructed * Remaining Permitted Volume * Approximate Constructed Remaining in Tons * Approximate Constructed Remaining in Years * Remaining Constructed in Fiscal Year Tons	2ts, Inc. 3/28/1984 3/21/2022 38.0 352,960.00 9,317,961.00 245,342.07 5,973,731 8,317,000 1.56 2,343,269 2,343,269 3,655,084.1 14.9	Total Tons * Avera Voli Total P * Cor * Remaining P * Approxim R * Approxim Remaining Cons * Remaining Cons * Remaining Cons * Remaining Cons * Approximate Volume R	nergy Carolinas - Nopen Date Survey Date Years Open Fiscal Year Tons Disposed to Date ige Tons per Year Volume Used ume Constructed ermitted Volume maction Density plume for Future Construction ermitted Volume matted Volume matter of Survey mat	7/30/1992 5/5/2022 29.8 1,134.24 72,234.00 2,426.96 76,509 140,000 0.94 63,491 63,491 59,943.4 24.7	Person 7302-INDUS-11 Duke Energy Progress - F Open Date Survey Date Years Open Fiscal Year Tons Total Tons Disposed to Date * Average Tons per Year Volume Used Volume Constructed Total Permitted Volume * Compaction Density * Remaining Volume for Future Construction * Remaining Permitted Volume * Approximate Constructed Remaining in Tons * Approximate Constructed Remaining in Years * Remaining Constructed in Fiscal Year Tons * Approximate Total Permitted Volume Remaining in Tons	80xboro 11/25/2003 5/9/2022 18.5 1,092,256.00 8,773,830.00 475,466.08 9,114,202 9,412,000 0.96 297,798 297,798 286,676.7 0.6
Blue Ridge Paper Product Open Date Survey Date Years Open Fiscal Year Tons Total Tons Disposed to Date * Average Tons per Year Volume Used Volume Constructed Total Permitted Volume * Compaction Density * Remaining Volume for Future Construction * Remaining Permitted Volume * Approximate Constructed Remaining in Tons * Approximate Constructed Remaining in Years * Remaining Constructed in Fiscal Year Tons * Approximate Total Permitted Volume Remaining in Tons	2ts, Inc. 3/28/1984 3/21/2022 38.0 352,960.00 9,317,961.00 245,342.07 5,973,731 8,317,000 1.56 2,343,269 2,343,269 3,655,084.1 14.9 10.4 3,655,084	Total Tons * Avera Voli Total P * Cor * Remaining P * Approxim Re * Approxim Re * Approximate Volume R * Approximate Volume R * Approximate	open Date Survey Date Years Open Fiscal Year Tons Disposed to Date ige Tons per Year Volume Used ume Constructed ermitted Volume Construction ermitted Volume interest Volume and Constructed emaining in Tons and Constructed emaining in Years structed in Fiscal Year Tons Total Permitted emaining in Tons Total Permitted emaining in Tons	7/30/1992 5/5/2022 29.8 1,134.24 72,234.00 2,426.96 76,509 140,000 0.94 63,491 63,491 59,943.4 24.7	Person 7302-INDUS-11 Duke Energy Progress - F Open Date Survey Date Years Open Fiscal Year Tons Total Tons Disposed to Date * Average Tons per Year Volume Used Volume Constructed Total Permitted Volume * Compaction Density * Remaining Volume for Future Constructed Remaining in Tons * Approximate Constructed Remaining in Years * Remaining Constructed in Fiscal Year Tons * Approximate Total Permitted	80xboro 11/25/2003 5/9/2022 18.5 1,092,256.00 8,773,830.00 475,466.08 9,114,202 9,412,000 0.96 297,798 297,798 286,676.7 0.6
Blue Ridge Paper Product Open Date Survey Date Years Open Fiscal Year Tons Total Tons Disposed to Date * Average Tons per Year Volume Used Volume Constructed Total Permitted Volume * Compaction Density * Remaining Volume for Future Construction * Remaining Permitted Volume * Approximate Constructed Remaining in Tons * Approximate Constructed Remaining in Years * Remaining Constructed in Fiscal Year Tons * Approximate Total Permitted Volume Remaining in Tons * Approximate Total Permitted	2ts, Inc. 3/28/1984 3/21/2022 38.0 352,960.00 9,317,961.00 245,342.07 5,973,731 8,317,000 1.56 2,343,269 2,343,269 3,655,084.1 14.9 10.4 3,655,084	Total Tons * Avera Voli Total P * Cor * Remaining P * Approxim Re * Approximate Volume Re * Approximate	open Date Survey Date Years Open Fiscal Year Tons Disposed to Date Ige Tons per Year Volume Used Used Constructed ermitted Volume Construction ermitted Volume Interest Volume Construction ermitted Volume Interest Volume In	7/30/1992 5/5/2022 29.8 1,134.24 72,234.00 2,426.96 76,509 140,000 0.94 63,491 63,491 59,943.4 24.7	Person 7302-INDUS-11 Duke Energy Progress - F Open Date Survey Date Years Open Fiscal Year Tons Total Tons Disposed to Date * Average Tons per Year Volume Used Volume Constructed Total Permitted Volume * Compaction Density * Remaining Volume for Future Construction * Remaining Permitted Volume * Approximate Constructed Remaining in Tons * Approximate Constructed Remaining in Years * Remaining Constructed in Fiscal Year Tons * Approximate Total Permitted Volume Remaining in Tons * Approximate Total Permitted	80xboro 11/25/2003 5/9/2022 18.5 1,092,256.00 8,773,830.00 475,466.08 9,114,202 9,412,000 0.96 297,798 297,798 286,676.7 0.6

	7205 INDUS 201	a lada	Dubatal Oroc INDUC	2000	Challes OF CALIFORNIA CO.	107
Person	7305-INDUS-201		Rutherford 8106-INDUS-		Stokes 8504-INDUS-20	_
Duke Energ	y, Mayo Steam Elec	ttric Plant	Duke Energy Carolinas		uke Energy Carolinas - Belews Creek	
	Open Date	F 10 12022	Open Date		Open Date	11/5/2007
	Survey Date	5/9/2022	Survey Date		Survey Date	5/9/2022
	Years Open	284,699.00	Years Oper		Years Open	14.5
Total Tona (Fiscal Year Tons	. ,	Fiscal Year Tons	,,	Fiscal Year Tons	153,502.00
	Disposed to Date ge Tons per Year	934,644.00	* Average Tons per Year		* Average Tons per Year	2,628,896.00 181,204.81
Avera	Volume Used	818,697	Volume Used		Volume Used	2,341,449
Volu	ime Constructed	1,592,000	Volume Constructed	0,00,00	Volume Constructed	6,321,890
	ermitted Volume	17,720,248	Total Permitted Volume		Total Permitted Volume	24,621,890
	npaction Density	1.14	* Compaction Density		* Compaction Density	1.12
	lume for Future	773,303	* Remaining Volume for Future	628,580	* Remaining Volume for Future	3,980,441
ivernaming vo	Construction	773,303	Construction	020,300	Construction	3,300,441
* Remaining Pe	ermitted Volume	16,901,551	* Remaining Permitted Volume	9,634,580	* Remaining Permitted Volume	22,280,441
* Approxim	ate Constructed	882,821.1	* Approximate Constructed	816,214.6	* Approximate Constructed	4,469,098.2
Re	emaining in Tons		Remaining in Tons		Remaining in Tons	
	ate Constructed		* Approximate Constructed	2.0	* Approximate Constructed	24.7
Re	maining in Years		Remaining in Years		Remaining in Years	
* Remaining Cons		3.1	* Remaining Constructed in Fiscal	0.6	* Remaining Constructed in Fiscal	29.1
	Year Tons		Year Tons		Year Tons	
	Total Permitted	19,295,213	* Approximate Total Permitted	12,510,556	* Approximate Total Permitted	25,015,690
	emaining in Tons		Volume Remaining in Tons		Volume Remaining in Tons	420.4
	Total Permitted maining in Years		* Approximate Total Permitted Volume Remaining in Years	30.3	* Approximate Total Permitted Volume Remaining in Years	138.1
	e Total Tonnage	67.8	* Approximate Total Tonnage	9.2	* Approximate Total Tonnage	163.0
Remaining in	Fiscal Year Tons		Remaining in Fiscal Year Tons		Remaining in Fiscal Year Tons	
Stokes	8505-INDUS-200	8 Indus	Washington 9401-INDUS-		Alamance 0104-MSWLF-1	994 MSW
Stokes			Washington 9401-INDUS-	2008 Indus		
Stokes	8505-INDUS-200		Washington 9401-INDUS-	2008 Indus dfill, Lined #3	Alamance 0104-MSWLF-1	
Stokes	8505-INDUS-200 - Belews Creek, Cra	ig Road Landfill,	Washington 9401-INDUS- Domtar Paper Company Lar	2008 Indus dfill, Lined #3 12/14/2000	Alamance 0104-MSWLF-19 Alamance County Austin Quarter Ro	ad Landfill Facility
Stokes	8505-INDUS-200 - Belews Creek, Cra Open Date	ig Road Landfill, 11/5/2007	Washington 9401-INDUS- Domtar Paper Company Lar Open Date	2008 Indus dfill, Lined #3 12/14/2000 4/20/2022	Alamance 0104-MSWLF-1 Namance County Austin Quarter Ro Open Date	ad Landfill Facility 3/18/1994
Stokes Energy Carolinas	8505-INDUS-200 - Belews Creek, Cra Open Date Survey Date Years Open Fiscal Year Tons	ig Road Landfill, 11/5/2007 5/9/2022 14.5 -284,108.00	Washington 9401-INDUS- Domtar Paper Company Lar Open Date Survey Date Years Oper Fiscal Year Tons	dfill, Lined #3 12/14/2000 4/20/2022 21.3 1,917.13	Alamance 0104-MSWLF-1: Alamance County Austin Quarter Ro Open Date Survey Date Years Open Fiscal Year Tons	ad Landfill Facility 3/18/1994 3/15/2022 28.0 130,664.44
Stokes Energy Carolinas Total Tons (- Belews Creek, Cra Open Date Survey Date Years Open Fiscal Year Tons Disposed to Date	ig Road Landfill, 11/5/2007 5/9/2022 14.5	Washington 9401-INDUS- Domtar Paper Company Lar Open Date Survey Date Years Oper Fiscal Year Tons Total Tons Disposed to Date	2008 Indus dfill, Lined #3 12/14/2000 4/20/2022 21.3 1,917.13 951,575.00	Alamance 0104-MSWLF-1: Alamance County Austin Quarter Ro Open Date Survey Date Years Open Fiscal Year Tons Total Tons Disposed to Date	3/18/1994 3/15/2022 28.0
Stokes Energy Carolinas Total Tons (Belews Creek, Cra Open Date Survey Date Years Open Fiscal Year Tons Disposed to Date ge Tons per Year	11/5/2007 5/9/2022 14.5 -284,108.00 970,227.00 66,875.90	Washington 9401-INDUS- Domtar Paper Company Lar Open Date Survey Date Years Oper Fiscal Year Tons Total Tons Disposed to Date * Average Tons per Year	2008 Indus dfill, Lined #3 12/14/2000 4/20/2022 21.3 1,917.13 951,575.00 44,576.47	Alamance 0104-MSWLF-1: Alamance County Austin Quarter Ro Open Date Survey Date Years Open Fiscal Year Tons Total Tons Disposed to Date * Average Tons per Year	ad Landfill Facility 3/18/1994 3/15/2022 28.0 130,664.44 2,421,176.00 86,495.94
Stokes Energy Carolinas Total Tons (Belews Creek, Cra Open Date Survey Date Years Open Fiscal Year Tons Disposed to Date ge Tons per Year Volume Used	nig Road Landfill, 11/5/2007 5/9/2022 14.5 -284,108.00 970,227.00 66,875.90 590,896	Washington 9401-INDUS- Domtar Paper Company Lar Open Date Survey Date Years Oper Fiscal Year Tons Total Tons Disposed to Date * Average Tons per Year Volume Used	2008 Indus dfill, Lined #3 12/14/2000 4/20/2022 21.3 1,917.13 951,575.00 44,576.47 2,233,964	Alamance 0104-MSWLF-1: Alamance County Austin Quarter Ro Open Date Survey Date Years Open Fiscal Year Tons Total Tons Disposed to Date * Average Tons per Year Volume Used	ad Landfill Facility 3/18/1994 3/15/2022 28.0 130,664.44 2,421,176.00 86,495.94 3,222,385
Stokes Energy Carolinas Total Tons (* Avera	Belews Creek, Cra Open Date Survey Date Years Open Fiscal Year Tons Disposed to Date ge Tons per Year Volume Used ume Constructed	nig Road Landfill, 11/5/2007 5/9/2022 14.5 -284,108.00 970,227.00 66,875.90 590,896 1,500,000	Washington 9401-INDUS- Domtar Paper Company Lar Open Date Survey Date Years Oper Fiscal Year Tons Total Tons Disposed to Date * Average Tons per Year Volume Used Volume Constructed	dfill, Lined #3 12/14/2000 4/20/2022 21.3 1,917.13 951,575.00 44,576.47 2,233,964 2,692,063	Alamance 0104-MSWLF-1: Alamance County Austin Quarter Ro Open Date Survey Date Years Open Fiscal Year Tons Total Tons Disposed to Date * Average Tons per Year Volume Used Volume Constructed	ad Landfill Facility 3/18/1994 3/15/2022 28.0 130,664.44 2,421,176.00 86,495.94 3,222,385 3,694,758
Stokes Energy Carolinas Total Tons (* Avera Volu	Belews Creek, Cra Open Date Survey Date Years Open Fiscal Year Tons Disposed to Date ge Tons per Year Volume Used ame Constructed ermitted Volume	nig Road Landfill, 11/5/2007 5/9/2022 14.5 -284,108.00 970,227.00 66,875.90 590,896 1,500,000 1,500,000	Washington 9401-INDUS- Domtar Paper Company Lar Open Date Survey Date Years Oper Fiscal Year Tons Total Tons Disposed to Date * Average Tons per Year Volume Used Volume Constructed Total Permitted Volume	dfill, Lined #3 12/14/2000 4/20/2022 21.3 1,917.13 951,575.00 44,576.47 2,233,964 2,692,063 10,749,000	Alamance 0104-MSWLF-1: Alamance County Austin Quarter Ro Open Date Survey Date Years Open Fiscal Year Tons Total Tons Disposed to Date * Average Tons per Year Volume Used Volume Constructed Total Permitted Volume	ad Landfill Facility 3/18/1994 3/15/2022 28.0 130,664.44 2,421,176.00 86,495.94 3,222,385 3,694,758 10,982,800
Stokes Energy Carolinas Total Tons I Avera Volu Total Pc * Con	Belews Creek, Cra Open Date Survey Date Years Open Fiscal Year Tons Disposed to Date ge Tons per Year Volume Used ume Constructed ermitted Volume npaction Density	nig Road Landfill, 11/5/2007 5/9/2022 14.5 -284,108.00 970,227.00 66,875.90 590,896 1,500,000 1,500,000 1.64	Washington 9401-INDUS- Domtar Paper Company Lar Open Date Survey Date Years Oper Fiscal Year Tons Total Tons Disposed to Date * Average Tons per Year Volume Used Volume Constructed Total Permitted Volume * Compaction Density	dfill, Lined #3 12/14/2000 4/20/2022 21.3 1,917.13 951,575.00 44,576.47 2,233,964 2,692,063 10,749,000 0.43	Alamance 0104-MSWLF-1: Alamance County Austin Quarter Ro Open Date Survey Date Years Open Fiscal Year Tons Total Tons Disposed to Date * Average Tons per Year Volume Used Volume Constructed Total Permitted Volume * Compaction Density	ad Landfill Facility 3/18/1994 3/15/2022 28.0 130,664.44 2,421,176.00 86,495.94 3,222,385 3,694,758 10,982,800 0.75
Stokes Energy Carolinas Total Tons I Avera Volu Total Pc * Con	Belews Creek, Cra Open Date Survey Date Years Open Fiscal Year Tons Disposed to Date ge Tons per Year Volume Used ume Constructed ermitted Volume npaction Density slume for Future	nig Road Landfill, 11/5/2007 5/9/2022 14.5 -284,108.00 970,227.00 66,875.90 590,896 1,500,000 1,500,000	Washington 9401-INDUS- Domtar Paper Company Lar Open Date Survey Date Years Oper Fiscal Year Tone Total Tons Disposed to Date * Average Tons per Year Volume Used Volume Constructed Total Permitted Volume * Compaction Density * Remaining Volume for Future	dfill, Lined #3 12/14/2000 4/20/2022 21.3 1,917.13 951,575.00 44,576.47 2,233,964 2,692,063 10,749,000 0.43 458,099	Alamance 0104-MSWLF-1: Alamance County Austin Quarter Ro Open Date Survey Date Years Open Fiscal Year Tons Total Tons Disposed to Date * Average Tons per Year Volume Used Volume Constructed Total Permitted Volume * Compaction Density * Remaining Volume for Future	ad Landfill Facility 3/18/1994 3/15/2022 28.0 130,664.44 2,421,176.00 86,495.94 3,222,385 3,694,758 10,982,800
Stokes Energy Carolinas Total Tons I Avera Volu Total Pc Con Remaining Vo	Belews Creek, Cra Open Date Survey Date Years Open Fiscal Year Tons Disposed to Date ge Tons per Year Volume Used ame Constructed ermitted Volume npaction Density plume for Future Construction	nig Road Landfill, 11/5/2007 5/9/2022 14.5 -284,108.00 970,227.00 66,875.90 590,896 1,500,000 1,500,000 1.64 909,104	Washington 9401-INDUS- Domtar Paper Company Lar Open Date Survey Date Years Oper Fiscal Year Tons Total Tons Disposed to Date * Average Tons per Year Volume Used Volume Constructed Total Permitted Volume * Compaction Density * Remaining Volume for Future Construction	dfill, Lined #3 12/14/2000 4/20/2022 21.3 1,917.13 951,575.00 44,576.47 2,233,964 2,692,063 10,749,000 0.43 458,099	Alamance 0104-MSWLF-1: Alamance County Austin Quarter Ro Open Date Survey Date Years Open Fiscal Year Tons Total Tons Disposed to Date * Average Tons per Year Volume Used Volume Constructed Total Permitted Volume * Compaction Density * Remaining Volume for Future Construction	ad Landfill Facility 3/18/1994 3/15/2022 28.0 130,664.44 2,421,176.00 86,495.94 3,222,385 3,694,758 10,982,800 0.75 472,373
Total Tons I Avera Volu Total Pe Con Remaining Volu Remaining Pe	Belews Creek, Cra Open Date Survey Date Years Open Fiscal Year Tons Disposed to Date ge Tons per Year Volume Used ume Constructed ermitted Volume npaction Density olume for Future Construction ermitted Volume	nig Road Landfill, 11/5/2007 5/9/2022 14.5 -284,108.00 970,227.00 66,875.90 590,896 1,500,000 1,500,000 1.64 909,104	Washington 9401-INDUS- Domtar Paper Company Lar Open Date Survey Date Years Oper Fiscal Year Tons Total Tons Disposed to Date * Average Tons per Year Volume Used Volume Constructed Total Permitted Volume * Compaction Density * Remaining Volume for Future Constructior * Remaining Permitted Volume	dfill, Lined #3 12/14/2000 4/20/2022 21.3 1,917.13 951,575.00 44,576.47 2,233,964 2,692,063 10,749,000 0.43 458,099	Alamance 0104-MSWLF-1 Alamance County Austin Quarter Ro Open Date Survey Date Years Open Fiscal Year Tons Total Tons Disposed to Date * Average Tons per Year Volume Used Volume Constructed Total Permitted Volume * Compaction Density * Remaining Volume for Future Construction * Remaining Permitted Volume	ad Landfill Facility 3/18/1994 3/15/2022 28.0 130,664.44 2,421,176.00 86,495.94 3,222,385 3,694,758 10,982,800 0.75 472,373 7,760,415
Total Tons I * Avera Volu Total Pe * Con * Remaining Vo * Approxim	Pelews Creek, Cra Open Date Survey Date Years Open Fiscal Year Tons Disposed to Date ge Tons per Year Volume Used ume Constructed ermitted Volume npaction Density olume for Future Construction ermitted Volume ate Constructed	nig Road Landfill, 11/5/2007 5/9/2022 14.5 -284,108.00 970,227.00 66,875.90 590,896 1,500,000 1,500,000 1.64 909,104	Washington 9401-INDUS- Domtar Paper Company Lar Open Date Survey Date Years Oper Fiscal Year Tons Total Tons Disposed to Date * Average Tons per Year Volume Used Volume Constructed Total Permitted Volume * Compaction Density * Remaining Volume for Future Construction * Remaining Permitted Volume * Approximate Constructed	dfill, Lined #3 12/14/2000 4/20/2022 21.3 1,917.13 951,575.00 44,576.47 2,233,964 2,692,063 10,749,000 0.43 458,099 8,515,036 195,131.0	Alamance 0104-MSWLF-1 Alamance County Austin Quarter Ro Open Date Survey Date Years Open Fiscal Year Tons Total Tons Disposed to Date * Average Tons per Year Volume Used Volume Constructed Total Permitted Volume * Compaction Density * Remaining Volume for Future Construction * Remaining Permitted Volume * Approximate Constructed	ad Landfill Facility 3/18/1994 3/15/2022 28.0 130,664.44 2,421,176.00 86,495.94 3,222,385 3,694,758 10,982,800 0.75 472,373
Total Tons I * Avera Volu Total Pe * Con * Remaining Vo * Reproxim Ref	Belews Creek, Cra Open Date Survey Date Years Open Fiscal Year Tons Disposed to Date ge Tons per Year Volume Used ume Constructed ermitted Volume npaction Density olume for Future Construction ermitted Volume	nig Road Landfill, 11/5/2007 5/9/2022 14.5 -284,108.00 970,227.00 66,875.90 590,896 1,500,000 1,500,000 1.64 909,104	Washington 9401-INDUS- Domtar Paper Company Lar Open Date Survey Date Years Oper Fiscal Year Tons Total Tons Disposed to Date * Average Tons per Year Volume Used Volume Constructed Total Permitted Volume * Compaction Density * Remaining Volume for Future Constructior * Remaining Permitted Volume	dfill, Lined #3 12/14/2000 4/20/2022 21.3 1,917.13 951,575.00 44,576.47 2,233,964 2,692,063 10,749,000 0.43 458,099 8,515,036 195,131.0	Alamance 0104-MSWLF-1 Alamance County Austin Quarter Ro Open Date Survey Date Years Open Fiscal Year Tons Total Tons Disposed to Date * Average Tons per Year Volume Used Volume Constructed Total Permitted Volume * Compaction Density * Remaining Volume for Future Construction * Remaining Permitted Volume	ad Landfill Facility 3/18/1994 3/15/2022 28.0 130,664.44 2,421,176.00 86,495.94 3,222,385 3,694,758 10,982,800 0.75 472,373 7,760,415
Total Tons I * Avera Volu Total Pe * Con * Remaining Vo * Remaining Pe * Approxim Ref * Approxim * Approxim	Belews Creek, Cra Open Date Survey Date Years Open Fiscal Year Tons Disposed to Date ge Tons per Year Volume Used ume Constructed ermitted Volume npaction Density olume for Future Construction ermitted Volume ate Constructed emaining in Tons	nig Road Landfill, 11/5/2007 5/9/2022 14.5 -284,108.00 970,227.00 66,875.90 590,896 1,500,000 1,500,000 1.64 909,104 909,104 1,492,711.5	Washington 9401-INDUS- Domtar Paper Company Lar Open Date Survey Date Years Oper Fiscal Year Tons Total Tons Disposed to Date * Average Tons per Year Volume Used Volume Constructed Total Permitted Volume * Compaction Density * Remaining Volume for Future Construction * Remaining Permitted Volume * Approximate Constructed Remaining in Tons	dfill, Lined #3 12/14/2000 4/20/2022 21.3 1,917.13 951,575.00 44,576.47 2,233,964 2,692,063 10,749,000 0.43 458,099 8,515,036 195,131.0 4.4	Alamance 0104-MSWLF-1 Alamance County Austin Quarter Ro Open Date Survey Date Years Open Fiscal Year Tons Total Tons Disposed to Date * Average Tons per Year Volume Used Volume Constructed Total Permitted Volume * Compaction Density * Remaining Volume for Future Construction * Remaining Permitted Volume * Approximate Constructed Remaining in Tons	ad Landfill Facility 3/18/1994 3/15/2022 28.0 130,664.44 2,421,176.00 86,495.94 3,222,385 3,694,758 10,982,800 0.75 472,373 7,760,415 354,922.9
Total Tons I * Avera Volu Total Pe * Con * Remaining Vo * Remaining Pe * Approxim Ref * Approxim * Approxim	Pelews Creek, Cra Open Date Survey Date Years Open Fiscal Year Tons Disposed to Date ge Tons per Year Volume Used Used Used Used Used Used Used Used	nig Road Landfill, 11/5/2007 5/9/2022 14.5 -284,108.00 970,227.00 66,875.90 590,896 1,500,000 1,500,000 1.64 909,104 909,104 1,492,711.5	Washington 9401-INDUS- Domtar Paper Company Lar Open Date Survey Date Years Oper Fiscal Year Tons Total Tons Disposed to Date * Average Tons per Year Volume Used Volume Constructed Total Permitted Volume * Compaction Density * Remaining Volume for Future Construction * Remaining Permitted Volume * Approximate Constructed Remaining in Tons * Approximate Constructed	dfill, Lined #3 12/14/2000 4/20/2022 21.3 1,917.13 951,575.00 44,576.47 2,233,964 2,692,063 10,749,000 0.43 458,099 8,515,036 195,131.0 4.4	Alamance O104-MSWLF-1 Alamance County Austin Quarter Ro Open Date Survey Date Years Open Fiscal Year Tons Total Tons Disposed to Date * Average Tons per Year Volume Used Volume Constructed Total Permitted Volume * Compaction Density * Remaining Volume for Future Construction * Remaining Permitted Volume * Approximate Constructed Remaining in Tons * Approximate Constructed Remaining in Years	ad Landfill Facility 3/18/1994 3/15/2022 28.0 130,664.44 2,421,176.00 86,495.94 3,222,385 3,694,758 10,982,800 0.75 472,373 7,760,415 354,922.9
Total Tons I * Avera Volu Total Pe * Con * Remaining Vo * Remaining Pe * Approxim Re * Approxim Re	Pelews Creek, Cra Open Date Survey Date Years Open Fiscal Year Tons Disposed to Date ge Tons per Year Volume Used Used Used Used Used Used Used Used	nig Road Landfill, 11/5/2007 5/9/2022 14.5 -284,108.00 970,227.00 66,875.90 590,896 1,500,000 1,500,000 1.64 909,104 909,104 1,492,711.5	Washington 9401-INDUS- Domtar Paper Company Lar Open Date Survey Date Years Oper Fiscal Year Tons Total Tons Disposed to Date * Average Tons per Year Volume Used Volume Constructed Total Permitted Volume * Compaction Density * Remaining Volume for Future Construction * Remaining Permitted Volume * Approximate Constructed Remaining in Tons * Approximate Constructed Remaining in Years	dfill, Lined #3 12/14/2000 4/20/2022 21.3 1,917.13 951,575.00 44,576.47 2,233,964 2,692,063 10,749,000 0.43 458,099 8,515,036 195,131.0 4.4	Alamance 0104-MSWLF-1 Alamance County Austin Quarter Ro Open Date Survey Date Years Open Fiscal Year Tons Total Tons Disposed to Date * Average Tons per Year Volume Used Volume Constructed Total Permitted Volume * Compaction Density * Remaining Volume for Future Construction * Remaining Permitted Volume * Approximate Constructed Remaining in Tons * Approximate Constructed	ad Landfill Facility 3/18/1994 3/15/2022 28.0 130,664.44 2,421,176.00 86,495.94 3,222,385 3,694,758 10,982,800 0.75 472,373 7,760,415 354,922.9 4.1
Total Tons (* Avera Volu Total Pro * Remaining Vo * Remaining Pe * Approxim Re * Approxim Re * Remaining Cons	Belews Creek, Cra Open Date Survey Date Years Open Fiscal Year Tons Disposed to Date ge Tons per Year Volume Used June Constructed emitted Volume Inpaction Density John For Future Construction ermitted Volume ate Constructed emaining in Tons ate Constructed maining in Years structed in Fiscal	nig Road Landfill, 11/5/2007 5/9/2022 14.5 -284,108.00 970,227.00 66,875.90 590,896 1,500,000 1,500,000 1.64 909,104 909,104 1,492,711.5	Washington 9401-INDUS- Domtar Paper Company Lar Open Date Survey Date Years Oper Fiscal Year Tons Total Tons Disposed to Date * Average Tons per Year Volume Used Volume Constructed Total Permitted Volume * Compaction Density * Remaining Volume for Future Construction * Remaining Permitted Volume * Approximate Constructed Remaining in Tons * Approximate Constructed Remaining in Years * Remaining Constructed in Fiscal	dfill, Lined #3 12/14/2000 4/20/2022 21.3 1,917.13 951,575.00 44,576.47 2,233,964 2,692,063 10,749,000 0.43 458,099 8,515,036 195,131.0 4.4	Alamance O104-MSWLF-1 Alamance County Austin Quarter Ro Open Date Survey Date Years Open Fiscal Year Tons Total Tons Disposed to Date * Average Tons per Year Volume Used Volume Constructed Total Permitted Volume * Compaction Density * Remaining Volume for Future Construction * Remaining Permitted Volume * Approximate Constructed Remaining in Tons * Approximate Constructed Remaining in Years * Remaining Constructed in Fiscal	ad Landfill Facility 3/18/1994 3/15/2022 28.0 130,664.44 2,421,176.00 86,495.94 3,222,385 3,694,758 10,982,800 0.75 472,373 7,760,415 354,922.9 4.1
Total Tons (* Avera Volu Total Pe * Remaining Vo * Remaining Pe * Approxim Re * Approxim Re * Approximate Volume Re	Pelews Creek, Cra Open Date Survey Date Years Open Fiscal Year Tons Disposed to Date ge Tons per Year Volume Used Impaction Density Islume for Future Constructed emaining in Tons ate Constructed emaining in Years itructed in Fiscal Year Tons Total Permitted emaining in Tons Total Permitted emaining in Tons	nig Road Landfill, 11/5/2007 5/9/2022 14.5 -284,108.00 970,227.00 66,875.90 590,896 1,500,000 1,500,000 1.64 909,104 909,104 1,492,711.5 22.3 0.0 1,492,711	Washington 9401-INDUS- Domtar Paper Company Lar Open Date Survey Date Years Oper Fiscal Year Tons Total Tons Disposed to Date * Average Tons per Year Volume Used Volume Constructed Total Permitted Volume * Compaction Density * Remaining Volume for Future Construction * Remaining Permitted Volume * Approximate Constructed Remaining in Tons * Approximate Constructed Remaining in Years * Remaining Constructed in Fiscal Year Tons * Approximate Total Permitted Volume Remaining in Tons * Approximate Total Permitted	dfill, Lined #3 12/14/2000 4/20/2022 21.3 1,917.13 951,575.00 44,576.47 2,233,964 2,692,063 10,749,000 0.43 458,099 8,515,036 195,131.0 4.4 101.8 3,627,048	Alamance O104-MSWLF-1 Alamance County Austin Quarter Ro Open Date Survey Date Years Open Fiscal Year Tons Total Tons Disposed to Date * Average Tons per Year Volume Used Volume Constructed Total Permitted Volume * Compaction Density * Remaining Volume for Future Construction * Remaining Permitted Volume * Approximate Constructed Remaining in Tons * Approximate Constructed Remaining in Years * Remaining Constructed in Fiscal Year Tons * Approximate Total Permitted Volume Remaining in Tons	ad Landfill Facility 3/18/1994 3/15/2022 28.0 130,664.44 2,421,176.00 86,495.94 3,222,385 3,694,758 10,982,800 0.75 472,373 7,760,415 354,922.9 4.1 2.7 5,830,877
Total Tons (* Avera Volu Total Pro * Remaining Vo * Remaining Pe * Approxim Re * Approxim Re * Approximate Volume Re * Approximate Volume Re * Approximate Volume Re * Approximate Volume Re * Approximate	BS05-INDUS-200 - Belews Creek, Cra Open Date Survey Date Years Open Fiscal Year Tons Disposed to Date ge Tons per Year Volume Used Imme Constructed emitted Volume Inpaction Density Islume for Future Construction ermitted Volume ate Constructed emaining in Tons ate Constructed imaining in Years itructed in Fiscal Year Tons Total Permitted Total Permitted	nig Road Landfill, 11/5/2007 5/9/2022 14.5 -284,108.00 970,227.00 66,875.90 590,896 1,500,000 1,500,000 1,64 909,104 909,104 1,492,711.5 22.3	Washington 9401-INDUS- Domtar Paper Company Lar Open Date Survey Date Years Oper Fiscal Year Tons Total Tons Disposed to Date * Average Tons per Year Volume Used Volume Constructed Total Permitted Volume * Compaction Density * Remaining Volume for Future Construction * Remaining Permitted Volume * Approximate Constructed Remaining in Tons * Approximate Constructed Remaining in Years * Remaining Constructed in Fiscal Year Tons * Approximate Total Permitted Volume Remaining in Tons * Approximate Total Permitted Volume Remaining in Tons * Approximate Total Permitted	dfill, Lined #3 12/14/2000 4/20/2022 21.3 1,917.13 951,575.00 44,576.47 2,233,964 2,692,063 10,749,000 0.43 458,099 8,515,036 195,131.0 4.4 101.8 3,627,048	Alamance O104-MSWLF-1 Alamance County Austin Quarter Ro Open Date Survey Date Years Open Fiscal Year Tons Total Tons Disposed to Date * Average Tons per Year Volume Used Volume Constructed Total Permitted Volume * Compaction Density * Remaining Volume for Future Construction * Remaining Permitted Volume * Approximate Constructed Remaining in Tons * Approximate Constructed Remaining in Years * Remaining Constructed in Fiscal Year Tons * Approximate Total Permitted Volume Remaining in Tons * Approximate Total Permitted	ad Landfill Facility 3/18/1994 3/15/2022 28.0 130,664.44 2,421,176.00 86,495.94 3,222,385 3,694,758 10,982,800 0.75 472,373 7,760,415 354,922.9 4.1 2.7
Total Tons (* Avera Volu Total Pro * Remaining Vo * Remaining Pro * Approxim Re * Approxim Re * Approximate Volume Re * Approximate Volume Re * Approximate Volume Re	Belews Creek, Cra Open Date Survey Date Years Open Fiscal Year Tons Disposed to Date ge Tons per Year Volume Used Impaction Density Islume for Future Constructed emaining in Tons ate Constructed emaining in Years Itructed in Fiscal Year Tons Total Permitted emaining in Tons Total Permitted maining in Years	nig Road Landfill, 11/5/2007 5/9/2022 14.5 -284,108.00 970,227.00 66,875.90 590,896 1,500,000 1,500,000 1.64 909,104 1,492,711.5 22.3 0.0 1,492,711 22.3	Washington 9401-INDUS- Domtar Paper Company Lar Open Date Survey Date Years Oper Fiscal Year Tons Total Tons Disposed to Date * Average Tons per Year Volume Used Volume Constructed Total Permitted Volume * Compaction Density * Remaining Volume for Future Construction * Remaining Permitted Volume * Approximate Constructed Remaining in Tons * Approximate Constructed Remaining in Years * Remaining Constructed in Fiscal Year Tons * Approximate Total Permitted Volume Remaining in Tons * Approximate Total Permitted Volume Remaining in Tons * Approximate Total Permitted Volume Remaining in Years	dfill, Lined #3 12/14/2000 4/20/2022 21.3 1,917.13 951,575.00 44,576.47 2,233,964 2,692,063 10,749,000 0.43 458,099 8,515,036 195,131.0 4.4 101.8 3,627,048 81.4	Alamance O104-MSWLF-1 Alamance County Austin Quarter Ro Open Date Survey Date Years Open Fiscal Year Tons Total Tons Disposed to Date * Average Tons per Year Volume Used Volume Constructed Total Permitted Volume * Compaction Density * Remaining Volume for Future Construction * Remaining Permitted Volume * Approximate Constructed Remaining in Tons * Approximate Constructed Remaining in Years * Remaining Constructed in Fiscal Year Tons * Approximate Total Permitted Volume Remaining in Tons * Approximate Total Permitted Volume Remaining in Years	ad Landfill Facility 3/18/1994 3/15/2022 28.0 130,664.44 2,421,176.00 86,495.94 3,222,385 3,694,758 10,982,800 0.75 472,373 7,760,415 354,922.9 4.1 2.7 5,830,877 67.4
Total Tons (* Avera Volu Total Pe * Con * Remaining Vo * Remaining Pe * Approxime Re * Approximate Volume Re * Approximate	BS05-INDUS-200 - Belews Creek, Cra Open Date Survey Date Years Open Fiscal Year Tons Disposed to Date ge Tons per Year Volume Used Imme Constructed emitted Volume Inpaction Density Islume for Future Construction ermitted Volume ate Constructed emaining in Tons ate Constructed imaining in Years itructed in Fiscal Year Tons Total Permitted Total Permitted	nig Road Landfill, 11/5/2007 5/9/2022 14.5 -284,108.00 970,227.00 66,875.90 590,896 1,500,000 1,500,000 1.64 909,104 909,104 1,492,711.5 22.3 0.0 1,492,711	Washington 9401-INDUS- Domtar Paper Company Lar Open Date Survey Date Years Oper Fiscal Year Tons Total Tons Disposed to Date * Average Tons per Year Volume Used Volume Constructed Total Permitted Volume * Compaction Density * Remaining Volume for Future Construction * Remaining Permitted Volume * Approximate Constructed Remaining in Tons * Approximate Constructed Remaining in Years * Remaining Constructed in Fiscal Year Tons * Approximate Total Permitted Volume Remaining in Tons * Approximate Total Permitted Volume Remaining in Tons * Approximate Total Permitted	dfill, Lined #3 12/14/2000 4/20/2022 21.3 1,917.13 951,575.00 44,576.47 2,233,964 2,692,063 10,749,000 0.43 458,099 8,515,036 195,131.0 4.4 101.8 3,627,048 81.4	Alamance O104-MSWLF-1 Alamance County Austin Quarter Ro Open Date Survey Date Years Open Fiscal Year Tons Total Tons Disposed to Date * Average Tons per Year Volume Used Volume Constructed Total Permitted Volume * Compaction Density * Remaining Volume for Future Construction * Remaining Permitted Volume * Approximate Constructed Remaining in Tons * Approximate Constructed Remaining in Years * Remaining Constructed in Fiscal Year Tons * Approximate Total Permitted Volume Remaining in Tons * Approximate Total Permitted	ad Landfill Facility 3/18/1994 3/15/2022 28.0 130,664.44 2,421,176.00 86,495.94 3,222,385 3,694,758 10,982,800 0.75 472,373 7,760,415 354,922.9 4.1 2.7 5,830,877

ITC DLG.	AAGSIC	IVIAIIAECIIICII	LJUIIU	AA GIZEC	JECTION

Anson 0403-MSWLF-2	010 MSW	Ashe 0501-MSWLF-1	993 MSW	Bertie 0803-MSWLF-1	993 MSW
Anson Landfill		Ashe County Landf	ill	East Carolina Regional L	andfill
Open Date	12/12/2000	Open Date	11/1/1993	Open Date	8/6/1993
Survey Date	2/8/2022	Survey Date	6/3/2022	Survey Date	12/21/2021
Years Open	21.2	Years Open	28.6	Years Open	28.4
Fiscal Year Tons	979,452.70	Fiscal Year Tons	25,286.68	Fiscal Year Tons	555,813.16
Total Tons Disposed to Date	9,239,598.00	Total Tons Disposed to Date	531,043.00	Total Tons Disposed to Date	14,727,847.00
* Average Tons per Year	436,692.96	* Average Tons per Year	18,577.10	* Average Tons per Year	519,041.50
Volume Used	10,660,408	Volume Used	1,046,647	Volume Used	15,023,513
Volume Constructed	15,021,074	Volume Constructed	1,159,714	Volume Constructed	15,674,000
Total Permitted Volume	21,640,632	Total Permitted Volume	1,548,800	Total Permitted Volume	24,200,000
* Compaction Density	0.87	* Compaction Density	0.51	* Compaction Density	0.98
* Remaining Volume for Future	4,360,666	* Remaining Volume for Future	113,067	* Remaining Volume for Future	650,487
Construction		Construction		Construction	
* Remaining Permitted Volume	10,980,224	* Remaining Permitted Volume	502,153	* Remaining Permitted Volume	9,176,487
* Approximate Constructed Remaining in Tons	3,779,480.2	* Approximate Constructed Remaining in Tons	57,367.4	* Approximate Constructed Remaining in Tons	637,685.3
* Approximate Constructed Remaining in Years	8.7	* Approximate Constructed Remaining in Years	3.1	* Approximate Constructed Remaining in Years	1.2
* Remaining Constructed in Fiscal Year Tons	3.9	* Remaining Constructed in Fiscal Year Tons	2.3	* Remaining Constructed in Fiscal Year Tons	1.1
* Approximate Total Permitted Volume Remaining in Tons	9,516,789	* Approximate Total Permitted Volume Remaining in Tons	254,780	* Approximate Total Permitted Volume Remaining in Tons	8,995,892
* Approximate Total Permitted Volume Remaining in Years	21.8	* Approximate Total Permitted Volume Remaining in Years	13.7	* Approximate Total Permitted Volume Remaining in Years	17.3
Approximate Total Tonnage Remaining in Fiscal Year Tons	9.7	* Approximate Total Tonnage Remaining in Fiscal Year Tons	10.1	Approximate Total Tonnage Remaining in Fiscal Year Tons	16.2
Buncombe 1107-MSWLF-1	996 MSW	Cabarrus 1304-MSWLF-1	992 MSW	Caldwell 1403-MSWLF-19	998 MSW
Buncombe County MSW	_	BFI-Charlotte Mtr Speedway		Foothills Environmental	
Open Date	9/29/1997	Open Date	3/6/1992	Open Date	8/26/1998
Survey Date	5/31/2022	Survey Date	12/9/2021	Survey Date	12/9/2021
Years Open	24.7	Years Open	29.8	Years Open	23.3
Fiscal Year Tons	140,738.02	Fiscal Year Tons	1,200,920.07	Fiscal Year Tons	371,726.73
Total Tons Disposed to Date	3,236,311.00	Total Tons Disposed to Date	38,080,074.00	Total Tons Disposed to Date	6,271,032.00
* Average Tons per Year	131,194.52	* Average Tons per Year	1,279,553.54	* Average Tons per Year	269,279.85
Volume Used	5,009,000	Volume Used	37,955,890	Volume Used	9,737,832
Volume Constructed	5,605,500	Volume Constructed	40,819,582	Volume Constructed	9,909,000
Total Permitted Volume	12,477,000	Total Permitted Volume	50,869,000	Total Permitted Volume	18,040,000
* Compaction Density	0.65	* Compaction Density	1.00	* Compaction Density	0.64
* Remaining Volume for Future Construction	596,500	* Remaining Volume for Future Construction	2,863,692	* Remaining Volume for Future Construction	171,168
* Remaining Permitted Volume	7,468,000	* Remaining Permitted Volume	12,913,110	* Remaining Permitted Volume	8,302,168
* Approximate Constructed	385,398.2			* Approximate Constructed	
Remaining in Tonsi	303,330.2	* Approximate Constructed Remaining in Tons	2,873,061.4		110,229.9
Remaining in Tons * Approximate Constructed Remaining in Years	2.9	Remaining in Tons * Approximate Constructed	2,873,061.4	Remaining in Tons * Approximate Constructed	0.4
		Remaining in Tons		Remaining in Tons	
* Approximate Constructed Remaining in Years * Remaining Constructed in Fiscal Year Tons * Approximate Total Permitted	2.9	Remaining in Tons * Approximate Constructed Remaining in Years * Remaining Constructed in Fiscal Year Tons * Approximate Total Permitted	2.2	Remaining in Tons * Approximate Constructed Remaining in Years * Remaining Constructed in Fiscal Year Tons * Approximate Total Permitted	0.4
* Approximate Constructed Remaining in Years * Remaining Constructed in Fiscal Year Tons	2.9	Remaining in Tons * Approximate Constructed Remaining in Years * Remaining Constructed in Fiscal Year Tons	2.2	Remaining in Tons * Approximate Constructed Remaining in Years * Remaining Constructed in Fiscal Year Tons	0.4

Catawba 180	03-MSWLF-19	97 MSW	Cherokee	2002-MSWLF-1	998 MSW	Cleveland	2301-MSWLF-20	009 MSW
Blackburn Reso				kee County MSW			County Landfill Sel	
	Open Date	12/30/1997	Chero	Open Date	1/9/1998	Cievelaliu	Open Date	5/15/2009
	Survey Date	5/13/2022		Survey Date	6/1/2022		Survey Date	7/13/2022
		24.4		Years Open	24.4		Years Open	13.2
	Years Open of Year Tons	173,994.40		Fiscal Year Tons	18,758.42		Fiscal Year Tons	99,427.10
Total Tons Dispos		3,661,194.00	Total Tons	Disposed to Date	438,685.00	Total Tons	Disposed to Date	1,166,602.00
* Average To		150,252.93		age Tons per Year	17,985.15		age Tons per Year	88,641.85
	olume Used	6,752,979	Avera	Volume Used	720,871	Aver	Volume Used	2,217,537
	Constructed	9,945,000	Vol	Volume Constructed		Va	lume Constructed	3,234,000
Total Permitt		-,,		Permitted Volume	1,349,449		Permitted Volume	9,470,009
	ion Density	46,441,000		mpaction Density	1,934,055			-, -,
		0.54			0.61		mpaction Density	0.53
* Remaining Volume	onstruction	3,192,021	* Kemaining v	olume for Future Construction	628,578	* Kemaining v	olume for Future Construction	1,016,463
* Remaining Permitt		39,688,021	* Remaining P	Permitted Volume	1,213,184	* Remaining F	Permitted Volume	7,252,472
* Approximate Co		1,730,585.6		nate Constructed	382,520.2		nate Constructed	534,740.9
	ning in Tons	2,7 50,505.0		Remaining in Tons	302,320.2		Remaining in Tons	334,740.3
* Approximate Co	onstructed	11.5	* Approxin	mate Constructed	21.3	* Approxin	nate Constructed	6.0
Remaini	ing in Years		R	emaining in Years			emaining in Years	
* Remaining Constructo	ed in Fiscal	9.9	* Remaining Con	structed in Fiscal	20.4	* Remaining Con	structed in Fiscal	5.4
	Year Tons			Year Tons			Year Tons	
* Approximate Total	Permitted	21,517,251	* Approximate	e Total Permitted	738,281	* Approximate	e Total Permitted	3,815,381
Volume Remain	ning in Tons		Volume F	Remaining in Tons		Volume f	Remaining in Tons	
* Approximate Total		143.2	* Approximate	e Total Permitted	41.0		e Total Permitted	43.0
Volume Remaini	-			emaining in Years			emaining in Years	
* Approximate Total		123.7		te Total Tonnage	39.4		te Total Tonnage	38.4
Remaining in Fisca		gg MSW		n Fiscal Year Tons	997 MSW		n Fiscal Year Tons	MSM/
Craven 250	09-MSWLF-19		Cumberland	2601-MSWLF-1	_	Davidson	2906-MSWLF-20	_
Craven 250 CRSWMA - Long	9-MSWLF-19 Term Region	al Landfill	Cumberland	2601-MSWLF-1	nty Landfill	Davidson	2906-MSWLF-20 County MSW Line	d Landfill
CRSWMA - Long	9-MSWLF-19 Term Region Open Date	al Landfill 8/25/1999	Cumberland	2601-MSWLF-1 et Cumberland Cou Open Date	nty Landfill 12/17/1997	Davidson	2906-MSWLF-20 County MSW Line Open Date	d Landfill 10/1/1994
Craven 250 CRSWMA - Long	9-MSWLF-19 Term Region Open Date Survey Date	8/25/1999 6/21/2022	Cumberland	2601-MSWLF-1 et Cumberland Cou Open Date Survey Date	12/17/1997 3/18/2022	Davidson	2906-MSWLF-20 n County MSW Line Open Date Survey Date	d Landfill 10/1/1994 4/4/2022
Craven 250 CRSWMA - Long	9-MSWLF-19 Ferm Region Open Date Survey Date Years Open	8/25/1999 6/21/2022 22.8	Cumberland	2601-MSWLF-1 et Cumberland Cou Open Date Survey Date Years Open	nty Landfill 12/17/1997 3/18/2022 24.2	Davidson	2906-MSWLF-20 n County MSW Line Open Date Survey Date Years Open	d Landfill 10/1/1994 4/4/2022 27.5
Craven 250 CRSWMA - Long S Fisca	3 Term Region Open Date Survey Date Years Open	8/25/1999 6/21/2022 22.8 237,143.47	Cumberland Ann Stree	2601-MSWLF-1 et Cumberland Cou Open Date Survey Date Years Open Fiscal Year Tons	nty Landfill 12/17/1997 3/18/2022 24.2 139,077.26	Davidson Davidson	2906-MSWLF-20 of County MSW Line Open Date Survey Date Years Open Fiscal Year Tons	d Landfill 10/1/1994 4/4/2022 27.5 168,430.49
Craven 250 CRSWMA - Long S Fisca Total Tons Dispos	Term Region Open Date Survey Date Years Open all Year Tons sed to Date	8/25/1999 6/21/2022 22.8 237,143.47 240,986.00	Cumberland Ann Stree Total Tons	t Cumberland Cou Open Date Survey Date Years Open Fiscal Year Tons Disposed to Date	nty Landfill 12/17/1997 3/18/2022 24.2 139,077.26 3,459,611.00	Davidson Davidson Total Tons	2906-MSWLF-20 of County MSW Line Open Date Survey Date Years Open Fiscal Year Tons Disposed to Date	d Landfill 10/1/1994 4/4/2022 27.5 168,430.49 3,061,098.00
Craven 250 CRSWMA - Long S Fisca Total Tons Dispose * Average To	GENISWERS OF THE REGION OPEN Date Survey Date Years Open DI Year Tons seed to Date ons per Year	8/25/1999 6/21/2022 22.8 237,143.47 240,986.00 10,559.04	Cumberland Ann Stree Total Tons	2601-MSWLF-1 et Cumberland Cou Open Date Survey Date Years Open Fiscal Year Tons Disposed to Date age Tons per Year	nty Landfill 12/17/1997 3/18/2022 24.2 139,077.26 3,459,611.00 142,669.40	Davidson Davidson Total Tons	2906-MSWLF-20 n County MSW Line Open Date Survey Date Years Open Fiscal Year Tons Disposed to Date age Tons per Year	d Landfill 10/1/1994 4/4/2022 27.5 168,430.49 3,061,098.00 111,283.57
Craven 250 CRSWMA - Long S Fisca Total Tons Dispos * Average To	Term Region Open Date Survey Date Years Open Ol Year Tons sed to Date ons per Year Olume Used	8/25/1999 6/21/2022 22.8 237,143.47 240,986.00 10,559.04 306,625	Cumberland Ann Stree Total Tons * Average	2601-MSWLF-1 It Cumberland Cou Open Date Survey Date Years Open Fiscal Year Tons Disposed to Date age Tons per Year Volume Used	nty Landfill 12/17/1997 3/18/2022 24.2 139,077.26 3,459,611.00 142,669.40 5,036,076	Davidson Davidson Total Tons * Aver	2906-MSWLF-20 n County MSW Line Open Date Survey Date Years Open Fiscal Year Tons Disposed to Date age Tons per Year Volume Used	d Landfill 10/1/1994 4/4/2022 27.5 168,430.49 3,061,098.00 111,283.57 5,171,980
Craven 250 CRSWMA - Long S Fisca Total Tons Dispos * Average To Vo Volume C	Term Region Open Date Survey Date Years Open Ol Year Tons sed to Date ins per Year olume Used Constructed	8/25/1999 6/21/2022 22.8 237,143.47 240,986.00 10,559.04 306,625 7,049,300	Cumberland Ann Stree Total Tons * Avera	2601-MSWLF-1 It Cumberland Cou Open Date Survey Date Years Open Fiscal Year Tons Disposed to Date age Tons per Year Volume Used lume Constructed	nty Landfill 12/17/1997 3/18/2022 24.2 139,077.26 3,459,611.00 142,669.40 5,036,076 5,233,262	Davidson Davidson Total Tons * Aver	2906-MSWLF-20 n County MSW Line Open Date Survey Date Years Open Fiscal Year Tons Disposed to Date age Tons per Year Volume Used	d Landfill 10/1/1994 4/4/2022 27.5 168,430.49 3,061,098.00 111,283.57 5,171,980 5,864,162
Craven 250 CRSWMA - Long S Fisca Total Tons Dispos * Average To Vo Volume C Total Permitt	Term Region Open Date Survey Date Years Open Ol Year Tons sed to Date ins per Year Constructed ted Volume	8/25/1999 6/21/2022 22.8 237,143.47 240,986.00 10,559.04 306,625 7,049,300 13,948,700	Total Tons * Avera Vol	2601-MSWLF-1 et Cumberland Cou Open Date Survey Date Years Open Fiscal Year Tons Disposed to Date age Tons per Year Volume Used lume Constructed Permitted Volume	nty Landfill 12/17/1997 3/18/2022 24.2 139,077.26 3,459,611.00 142,669.40 5,036,076 5,233,262 6,739,400	Davidson Davidson Total Tons * Aver	2906-MSWLF-20 n County MSW Line Open Date Survey Date Years Open Fiscal Year Tons Disposed to Date age Tons per Year Volume Used lume Constructed Permitted Volume	d Landfill 10/1/1994 4/4/2022 27.5 168,430.49 3,061,098.00 111,283.57 5,171,980 5,864,162 12,000,000
Craven 250 CRSWMA - Long S Fisca Total Tons Dispos * Average To Volume C Total Permitt * Compact	rem Region Open Date Survey Date Years Open Ol Year Tons sed to Date ons per Year Constructed ted Volume tion Density	8/25/1999 6/21/2022 22.8 237,143.47 240,986.00 10,559.04 306,625 7,049,300 13,948,700 0.79	Total Tons * Avera Vol Total P * Co	2601-MSWLF-1 et Cumberland Cou Open Date Survey Date Years Open Fiscal Year Tons Disposed to Date age Tons per Year Volume Used lume Constructed Permitted Volume Impaction Density	nty Landfill 12/17/1997 3/18/2022 24.2 139,077.26 3,459,611.00 142,669.40 5,036,076 5,233,262 6,739,400 0.69	Total Tons * Aver Vo Total F	2906-MSWLF-20 County MSW Line Open Date Survey Date Years Open Fiscal Year Tons Disposed to Date age Tons per Year Volume Used lume Constructed Permitted Volume Impaction Density	d Landfill 10/1/1994 4/4/2022 27.5 168,430.49 3,061,098.00 111,283.57 5,171,980 5,864,162 12,000,000 0.59
Craven 250 CRSWMA - Long S Fisca Total Tons Dispos * Average To Volume C Total Permitt * Compacti * Remaining Volume	Term Region Open Date Survey Date Years Open Ol Year Tons sed to Date ons per Year Constructed ted Volume ion Density for Future	8/25/1999 6/21/2022 22.8 237,143.47 240,986.00 10,559.04 306,625 7,049,300 13,948,700	Total Tons * Avera Vol Total P * Co	2601-MSWLF-1 et Cumberland Cou Open Date Survey Date Years Open Fiscal Year Tons Disposed to Date age Tons per Year Volume Used lume Constructed Permitted Volume Impaction Density Folume for Future	nty Landfill 12/17/1997 3/18/2022 24.2 139,077.26 3,459,611.00 142,669.40 5,036,076 5,233,262 6,739,400	Total Tons * Aver Vo Total F	2906-MSWLF-20 Open Date Survey Date Years Open Fiscal Year Tons Disposed to Date age Tons per Year Volume Used lume Constructed Permitted Volume Impaction Density Olume for Future	d Landfill 10/1/1994 4/4/2022 27.5 168,430.49 3,061,098.00 111,283.57 5,171,980 5,864,162 12,000,000
Craven 250 CRSWMA - Long S Fisca Total Tons Dispos * Average To Volume C Total Permitt * Compact * Remaining Volume Co	Term Region Open Date Survey Date Years Open al Year Tons sed to Date ons per Year colume Used Constructed ted Volume tion Density of or Future construction	8/25/1999 6/21/2022 22.8 237,143.47 240,986.00 10,559.04 306,625 7,049,300 13,948,700 0.79 6,742,675	Total Tons Avera Vol Total P * Co * Remaining V	2601-MSWLF-1 et Cumberland Cou Open Date Survey Date Years Open Fiscal Year Tons Disposed to Date age Tons per Year Volume Used lume Constructed Permitted Volume Impaction Density Colume for Future Construction	nty Landfill 12/17/1997 3/18/2022 24.2 139,077.26 3,459,611.00 142,669.40 5,036,076 5,233,262 6,739,400 0.69 197,186	Total Tons * Aver Vo Total F * Co * Remaining V	2906-MSWLF-20 Open Date Survey Date Years Open Fiscal Year Tons Disposed to Date age Tons per Year Volume Used lume Constructed Permitted Volume Impaction Density Olume for Future Construction	d Landfill 10/1/1994 4/4/2022 27.5 168,430.49 3,061,098.00 111,283.57 5,171,980 5,864,162 12,000,000 0.59 692,182
Craven 250 CRSWMA - Long S Fisca Total Tons Dispos * Average To Vo Volume C Total Permitt * Compacti * Remaining Volume Cc * Remaining Permitt	Term Region Open Date Survey Date Years Open Il Year Tons sed to Date ons per Year Constructed ted Volume ion Density of Future onstruction ted Volume	8/25/1999 6/21/2022 22.8 237,143.47 240,986.00 10,559.04 306,625 7,049,300 13,948,700 0.79 6,742,675	Total Tons * Avera Vol Total F * Co * Remaining V	2601-MSWIF-1 It Cumberland Cou Open Date Survey Date Years Open Fiscal Year Tons Disposed to Date age Tons per Year Volume Used lume Constructed Permitted Volume Impaction Density Colume for Future Construction Permitted Volume	nty Landfill 12/17/1997 3/18/2022 24.2 139,077.26 3,459,611.00 142,669.40 5,036,076 5,233,262 6,739,400 0.69 197,186	Total Tons * Aver Vo Total F * Co * Remaining V	2906-MSWLF-20 Open Date Survey Date Years Open Fiscal Year Tons Disposed to Date age Tons per Year Volume Used lume Constructed Permitted Volume mpaction Density olume for Future Construction Permitted Volume	d Landfill 10/1/1994 4/4/2022 27.5 168,430.49 3,061,098.00 111,283.57 5,171,980 5,864,162 12,000,000 0.59 692,182 6,828,020
Craven 250 CRSWMA - Long S Fisca Total Tons Dispos * Average To Vo Volume C Total Permitt * Compact * Remaining Volume Crave Remaining Permitt * Approximate Crave Approximate Crave Compact * Remaining Permitt	Term Region Open Date Survey Date Years Open Il Year Tons sed to Date ons per Year Constructed ted Volume ion Density of Future onstruction ted Volume	8/25/1999 6/21/2022 22.8 237,143.47 240,986.00 10,559.04 306,625 7,049,300 13,948,700 0.79 6,742,675	Total Tons * Avera Vol Total F * Co * Remaining V * Approxim	2601-MSWLF-1 et Cumberland Cou Open Date Survey Date Years Open Fiscal Year Tons Disposed to Date age Tons per Year Volume Used lume Constructed Permitted Volume Impaction Density Colume for Future Construction	nty Landfill 12/17/1997 3/18/2022 24.2 139,077.26 3,459,611.00 142,669.40 5,036,076 5,233,262 6,739,400 0.69 197,186	Total Tons * Aver Vo Total F * Co * Remaining V * Approxin	2906-MSWLF-20 Open Date Survey Date Years Open Fiscal Year Tons Disposed to Date age Tons per Year Volume Used lume Constructed Permitted Volume Impaction Density Olume for Future Construction	d Landfill 10/1/1994 4/4/2022 27.5 168,430.49 3,061,098.00 111,283.57 5,171,980 5,864,162 12,000,000 0.59 692,182
Craven 250 CRSWMA - Long S Fisca Total Tons Dispos * Average To Vo Volume C Total Permitt * Compact * Remaining Volume Crave Remaining Permitt * Approximate Crave Approximate Crave Compact * Remaining Permitt	Term Region Open Date Survey Date Years Open Il Year Tons sed to Date ons per Year Constructed ted Volume ion Density of or Future onstruction ted Volume onstructed onstructed onstruction ted Volume onstruction	8/25/1999 6/21/2022 22.8 237,143.47 240,986.00 10,559.04 306,625 7,049,300 13,948,700 0.79 6,742,675	Total Tons * Avera Vol Total F * Co * Remaining V * Approxim	2601-MSWIF-1 t Cumberland Cou Open Date Survey Date Years Open Fiscal Year Tons Disposed to Date age Tons per Year Volume Used lume Constructed Permitted Volume Impaction Density Colume for Future Construction Permitted Volume Inate Constructed	nty Landfill 12/17/1997 3/18/2022 24.2 139,077.26 3,459,611.00 142,669.40 5,036,076 5,233,262 6,739,400 0.69 197,186	Total Tons * Aver Vo Total F * Co * Remaining V * Approxin	2906-MSWLF-20 Open Date Survey Date Years Open Fiscal Year Tons Disposed to Date age Tons per Year Volume Used lume Constructed Permitted Volume mpaction Density olume for Future Construction Permitted Volume mate Constructed	d Landfill 10/1/1994 4/4/2022 27.5 168,430.49 3,061,098.00 111,283.57 5,171,980 5,864,162 12,000,000 0.59 692,182 6,828,020
Craven 250 CRSWMA - Long S Fisca Total Tons Dispose * Average To Volume C Total Permitt * Compacti * Remaining Volume Crave * Remaining Permitt * Approximate Crave Remain * Approximate Crave Remain * Approximate Crave Crave * Approximate Crave Crave * Remaining Permitt * Approximate Crave Crave * Approximate Crave Crave * Approximate Crave Crave * Approximate Crave Crave Crave * Approximate Crave	Term Region Open Date Survey Date Years Open Il Year Tons sed to Date ons per Year Constructed ted Volume ion Density of or Future onstruction ted Volume onstructed onstructed onstruction ted Volume onstruction	8/25/1999 6/21/2022 22.8 237,143.47 240,986.00 10,559.04 306,625 7,049,300 13,948,700 0.79 6,742,675 13,642,075 5,299,275.3	Total Tons * Avera Vol Total F * Co * Remaining V * Approxim * Approxim * Approxim	2601-MSWIF-1 It Cumberland Cou Open Date Survey Date Years Open Fiscal Year Tons Disposed to Date age Tons per Year Volume Used lume Constructed Permitted Volume Impaction Density Folume for Future Construction Permitted Volume Inate Constructed Remaining in Tons	nty Landfill 12/17/1997 3/18/2022 24.2 139,077.26 3,459,611.00 142,669.40 5,036,076 5,233,262 6,739,400 0.69 197,186 1,703,324 135,460.0	Total Tons * Aver Vo Total F * Co * Remaining V * Approxing F * Approximate Approxi	2906-MSWLF-20 County MSW Line Open Date Survey Date Years Open Fiscal Year Tons Disposed to Date age Tons per Year Volume Used lume Constructed Permitted Volume Impaction Density Construction Permitted Volume Inate Constructed Remaining in Tons	d Landfill 10/1/1994 4/4/2022 27.5 168,430.49 3,061,098.00 111,283.57 5,171,980 5,864,162 12,000,000 0.59 692,182 6,828,020 409,676.2
Craven 250 CRSWMA - Long S Fisca Total Tons Dispose * Average To Volume C Total Permitt * Compacti * Remaining Volume Crave * Remaining Permitt * Approximate Crave Remain * Approximate Crave Remain * Approximate Crave Crave * Approximate Crave Crave * Remaining Permitt * Approximate Crave Crave * Approximate Crave Crave * Approximate Crave Crave * Approximate Crave Crave Crave * Approximate Crave	Term Region Open Date Survey Date Years Open If Year Tons sed to Date ons per Year Country Constructed ted Volume ion Density of or Future onstruction ted Volume onstructed ding in Tons constructed ing in Years	8/25/1999 6/21/2022 22.8 237,143.47 240,986.00 10,559.04 306,625 7,049,300 13,948,700 0.79 6,742,675 13,642,075 5,299,275.3	Total Tons * Avera Vol Total F * Co * Remaining V * Approxim * Approxim * Approxim	2601-MSWIF-1 It Cumberland Cou Open Date Survey Date Years Open Fiscal Year Tons Disposed to Date age Tons per Year Volume Used lume Constructed Permitted Volume Impaction Density Incomplete Construction Permitted Volume Interpretation of Potential Constructed Interpretation of Potential Construction of Potential Con	nty Landfill 12/17/1997 3/18/2022 24.2 139,077.26 3,459,611.00 142,669.40 5,036,076 5,233,262 6,739,400 0.69 197,186 1,703,324 135,460.0	Total Tons * Aver Vo Total F * Co * Remaining F * Approxin * Approxin R	2906-MSWLF-20 Open Date Survey Date Years Open Fiscal Year Tons Disposed to Date age Tons per Year Volume Used lume Constructed Permitted Volume Impaction Density Olume for Future Construction Permitted Volume Inate Constructed Remaining in Tons Inate Constructed	d Landfill 10/1/1994 4/4/2022 27.5 168,430.49 3,061,098.00 111,283.57 5,171,980 5,864,162 12,000,000 0.59 692,182 6,828,020 409,676.2
Craven 250 CRSWMA - Long S Fisca Total Tons Dispos * Average To Vo Volume C Total Permitt * Compact * Remaining Volume C * Remaining Permitt * Approximate Co Remain * Approximate Co Remaining Compact * Remaining Permitt	Term Region Open Date Survey Date Years Open If Year Tons sed to Date ons per Year Country Constructed ted Volume ion Density of or Future onstruction ted Volume onstructed ding in Tons constructed ing in Years	8/25/1999 6/21/2022 22.8 237,143.47 240,986.00 10,559.04 306,625 7,049,300 13,948,700 0.79 6,742,675 13,642,075 5,299,275.3	Total Tons * Avera Vol Total F * Co * Remaining V * Approxin Approxin R	2601-MSWIF-1 It Cumberland Cou Open Date Survey Date Years Open Fiscal Year Tons Disposed to Date age Tons per Year Volume Used lume Constructed Permitted Volume Impaction Density Incomplete Construction Permitted Volume Interpretation of Potential Constructed Interpretation of Potential Construction of Potential Con	nty Landfill 12/17/1997 3/18/2022 24.2 139,077.26 3,459,611.00 142,669.40 5,036,076 5,233,262 6,739,400 0.69 197,186 1,703,324 135,460.0 0.9	Total Tons * Aver Vo Total F * Co * Remaining F * Approxin * Approxin R	2906-MSWLF-20 County MSW Line Open Date Survey Date Years Open Fiscal Year Tons Disposed to Date age Tons per Year Volume Used lume Constructed Permitted Volume Impaction Density Construction Permitted Volume Inter Constructed Identify In Tons Inter Constructed Identify Inter Constructe	d Landfill 10/1/1994 4/4/2022 27.5 168,430.49 3,061,098.00 111,283.57 5,171,980 5,864,162 12,000,000 0.59 692,182 6,828,020 409,676.2 3.7
Craven 250 CRSWMA - Long S Fisca Total Tons Dispos * Average To Vo Volume C Total Permitt * Compact * Remaining Volume C * Remaining Permitt * Approximate Co Remain * Approximate Co Remaining Compact * Remaining Permitt	Term Region Open Date Survey Date Years Open al Year Tons sed to Date ons per Year colume Used Constructed ted Volume ion Density of or Future onstructed hing in Tons constructed ing in Years ed in Fiscal Year Tons	8/25/1999 6/21/2022 22.8 237,143.47 240,986.00 10,559.04 306,625 7,049,300 13,948,700 0.79 6,742,675 13,642,075 5,299,275.3	Total Tons * Avera Voi Total P * Co * Remaining V * Remaining F * Approxin * Approxin R * Remaining Con	2601-MSWIF-1 It Cumberland Cou Open Date Survey Date Years Open Fiscal Year Tons Disposed to Date age Tons per Year Volume Used lume Constructed Permitted Volume Impaction Density Incomplete Construction Permitted Volume Inter Constructed Remaining in Tons Inter Constructed Remaining in Years Instructed in Fiscal	nty Landfill 12/17/1997 3/18/2022 24.2 139,077.26 3,459,611.00 142,669.40 5,036,076 5,233,262 6,739,400 0.69 197,186 1,703,324 135,460.0 0.9	Total Tons * Aver Vo Total F * Co * Remaining F * Approxin * Approxin R * Remaining Con	2906-MSWLF-20 County MSW Line Open Date Survey Date Years Open Fiscal Year Tons Disposed to Date age Tons per Year Volume Used lume Constructed Permitted Volume Impaction Density Construction Permitted Volume Inter Constructed Identification Iden	d Landfill 10/1/1994 4/4/2022 27.5 168,430.49 3,061,098.00 111,283.57 5,171,980 5,864,162 12,000,000 0.59 692,182 6,828,020 409,676.2 3.7
Craven 250 CRSWMA - Long S Fisca Total Tons Dispos * Average Total Permitt * Compacti * Remaining Volume * Remaining Permitt * Approximate Compaction * Approximate Compaction * Remaining * Approximate Compaction * Remaining * Approximate Compaction * Remaining * Remaining * Remaining Construction * Remaining Construction	Term Region Open Date Survey Date Years Open Il Year Tons sed to Date Ins per Year Constructed ted Volume ion Density of the Tuture onstructed ing in Tons constructed ing in Years ed in Fiscal Year Tons Permitted	8/25/1999 6/21/2022 22.8 237,143.47 240,986.00 10,559.04 306,625 7,049,300 13,948,700 0.79 6,742,675 13,642,075 5,299,275.3 501.9	Total Tons * Avera Voi Total P * Co * Remaining V * Remaining F * Approxim * Approxim * Remaining Con * Remaining Con	2601-MSWIF-1 It Cumberland Cou Open Date Survey Date Years Open Fiscal Year Tons Disposed to Date age Tons per Year Volume Used lume Constructed Permitted Volume Impaction Density Indian for Future Construction Permitted Volume Interest V	nty Landfill 12/17/1997 3/18/2022 24.2 139,077.26 3,459,611.00 142,669.40 5,036,076 5,233,262 6,739,400 0.69 197,186 1,703,324 135,460.0 0.9	Total Tons * Aver Vo Total F * Co * Remaining F * Approxim * Approxim R * Remaining Con * Approximate Volume F	2906-MSWLF-20 n County MSW Line Open Date Survey Date Years Open Fiscal Year Tons Disposed to Date age Tons per Year Volume Used lume Constructed Permitted Volume Impaction Density Interpolation of Putture Construction Permitted Volume Interpolation Tons Interpolation In Tons Interpolation of Putture Constructed Impaction In Tons Interpolation of Putture Interpolation In Tons Interpolation of Interpolation Inter	d Landfill 10/1/1994 4/4/2022 27.5 168,430.49 3,061,098.00 111,283.57 5,171,980 5,864,162 12,000,000 0.59 692,182 6,828,020 409,676.2 3.7 2.4
Craven 250 CRSWMA - Long Fisca Total Tons Dispose * Average Total Permitt * Compacti * Remaining Volume Co * Remaining Permitt * Approximate Co Remain * Approximate Co Remaining * Approximate Total Volume Remaini * Approximate Total Volume Remaini * Approximate Total Volume Remaini	Term Region Open Date Survey Date Years Open If Year Tons sed to Date Ins per Year Constructed ted Volume ion Density of or Future onstructed ing in Tons onstructed ing in Years ed in Fiscal Year Tons Permitted	8/25/1999 6/21/2022 22.8 237,143.47 240,986.00 10,559.04 306,625 7,049,300 13,948,700 0.79 6,742,675 13,642,075 5,299,275.3 501.9	Total Tons * Avera Vol Total F * Co * Remaining V * Remaining F * Approxim * Approxim * Remaining Con * Approximate Volume F * Approximate * Approximate * Approximate * Approximate * Approximate	2601-MSWIF-1 It Cumberland Cou Open Date Survey Date Years Open Fiscal Year Tons Disposed to Date age Tons per Year Volume Used lume Constructed Permitted Volume Impaction Density Folume for Future Construction Permitted Volume Inter Constructed Remaining in Tons Inter Constructed Remaining in Years Instructed in Fiscal Year Tons Total Permitted Remaining in Tons Total Permitted	nty Landfill 12/17/1997 3/18/2022 24.2 139,077.26 3,459,611.00 142,669.40 5,036,076 5,233,262 6,739,400 0.69 197,186 1,703,324 135,460.0 0.9	Total Tons * Aver Vo Total F * Co * Remaining F * Approxim * Approximate Volume F * Approximate Volume F	2906-MSWLF-20 County MSW Line Open Date Survey Date Years Open Fiscal Year Tons Disposed to Date age Tons per Year Volume Used Jume Constructed Permitted Volume Impaction Density Construction Permitted Volume Interest Constructed Remaining in Tons Interest Constructed Remaining in Years Structed in Fiscal Year Tons Total Permitted Remaining in Tons Total Permitted	d Landfill 10/1/1994 4/4/2022 27.5 168,430.49 3,061,098.00 111,283.57 5,171,980 5,864,162 12,000,000 0.59 692,182 6,828,020 409,676.2 3.7 2.4
Craven 250 CRSWMA - Long Fisca Total Tons Dispose * Average Total Permitt * Compacti * Remaining Volume Co * Remaining Permitt * Approximate Co Remaini * Approximate Co Remaini * Approximate Co Remaini * Approximate Total Volume Remaini * Approximate Total Volume Remaini * Approximate Total Volume Remaini	Term Region Open Date Survey Date Years Open Il Year Tons sed to Date Ins per Year Constructed ted Volume ion Density of or Future onstructed ing in Tons onstructed ing in Years ed in Fiscal Year Tons I Permitted ing in Years I Permitted ing in Years	al Landfill 8/25/1999 6/21/2022 22.8 237,143.47 240,986.00 10,559.04 306,625 7,049,300 13,948,700 0.79 6,742,675 13,642,075 5,299,275.3 501.9 22.3 10,721,726 1,015.4	Total Tons * Avera Vol Total F * Co * Remaining V * Remaining F * Approxim * Approxim * Remaining Con * Approximate Volume R * Approximate Volume R	Deep Date Survey Date Years Open Fiscal Year Tons Disposed to Date age Tons per Year Volume Used lume Constructed Permitted Volume Impaction Density Folume for Future Construction Permitted Volume Inter Constructed Remaining in Tons Inter Constructed Remaining in Years Instructed in Fiscal Year Tons Total Permitted Remaining in Years	nty Landfill 12/17/1997 3/18/2022 24.2 139,077.26 3,459,611.00 142,669.40 5,036,076 5,233,262 6,739,400 0.69 197,186 1,703,324 135,460.0 0.9 1.0 1,170,125 8.2	Total Tons * Aver Vo Total F * Co * Remaining F * Approxim * Approximate Volume F * Approximate Volume R	2906-MSWLF-20 County MSW Line Open Date Survey Date Years Open Fiscal Year Tons Disposed to Date age Tons per Year Volume Used Jume Constructed Permitted Volume Impaction Density Construction Permitted Volume Interest Volu	d Landfill 10/1/1994 4/4/2022 27.5 168,430.49 3,061,098.00 111,283.57 5,171,980 5,864,162 12,000,000 0.59 692,182 6,828,020 409,676.2 3.7 2.4 4,041,245 36.3
Craven 250 CRSWMA - Long Fisca Total Tons Dispose * Average Total Permitt * Compacti * Remaining Volume Cot * Remaining Permitt * Approximate Cot Remain * Approximate Cot Remaining * Approximate Cot Remaining * Approximate Cot Remaining * Approximate Cot Remaining * Approximate Total Volume Remaini * Approximate Total Volume Remaini * Approximate Total Volume Remaini	Term Region Open Date Survey Date Years Open Il Year Tons sed to Date Ins per Year Constructed ted Volume ion Density of or Future onstructed ing in Tons onstructed ing in Years ed in Fiscal Year Tons I Permitted ing in Years I Tonnage	8/25/1999 6/21/2022 22.8 237,143.47 240,986.00 10,559.04 306,625 7,049,300 13,948,700 0.79 6,742,675 13,642,075 5,299,275.3 501.9 22.3	Total Tons * Avera Vol Total F * Co * Remaining F * Approxim * Approximate Volume R * Approximate Volume R * Approximate Volume R * Approximate * Approximate Volume R * Approximate * Approximate * Approximate * Approximate * Approximate * Approximate * Approximate	2601-MSWIF-1 It Cumberland Cou Open Date Survey Date Years Open Fiscal Year Tons Disposed to Date age Tons per Year Volume Used lume Constructed Permitted Volume Impaction Density Folume for Future Construction Permitted Volume Inter Constructed Remaining in Tons Inter Constructed Remaining in Years Instructed in Fiscal Year Tons Total Permitted Remaining in Tons Total Permitted	nty Landfill 12/17/1997 3/18/2022 24.2 139,077.26 3,459,611.00 142,669.40 5,036,076 5,233,262 6,739,400 0.69 197,186 1,703,324 135,460.0 0.9 1.0 1,170,125	Total Tons * Aver Vo Total F * Co * Remaining F * Approxim * Approximate Volume R * Approximate Volume R * Approximate	2906-MSWLF-20 County MSW Line Open Date Survey Date Years Open Fiscal Year Tons Disposed to Date age Tons per Year Volume Used Jume Constructed Permitted Volume Impaction Density Construction Permitted Volume Interest Constructed Remaining in Tons Interest Constructed Remaining in Years Structed in Fiscal Year Tons Total Permitted Remaining in Tons Total Permitted	d Landfill 10/1/1994 4/4/2022 27.5 168,430.49 3,061,098.00 111,283.57 5,171,980 5,864,162 12,000,000 0.59 692,182 6,828,020 409,676.2 3.7 2.4 4,041,245

Forsyth 3402-MSW	F-1997	MSW	Gaston	3606-MSWLF-1	997 MSW	Granville	3901-MSWLF-20	012 MSW
Hanes Mill Road	Landfill	,	(Gaston County Land	fill	Ox	ford Subtitle D MSV	VLF
Open D	ite	4/7/1997		Open Date	7/1/1997		Open Date	5/1/2013
Survey D	_	1/8/2022		Survey Date	6/8/2022		Survey Date	7/5/2022
Years Op	_	24.8		Years Open	24.9		Years Open	9.2
Fiscal Year To	_	97,426.14		Fiscal Year Tons	209,458.63		Fiscal Year Tons	35,850.26
Total Tons Disposed to D		176,678.00	Total Ton	s Disposed to Date	3,364,622.00	Total Tons	Disposed to Date	352,844.00
* Average Tons per Y		68,716.17		rage Tons per Year	134,928.43		age Tons per Year	38,447.57
Volume U		6,278,348	7110	Volume Used	5,579,251	11101	Volume Used	591,871
Volume Construc		7,526,000	V	olume Constructed	5,601,872	Vo	lume Constructed	660,000
Total Permitted Volu	-	3,700,000		Permitted Volume	10,471,872	-	Permitted Volume	16,886,000
* Compaction Den		0.67		ompaction Density	0.60		mpaction Density	0.60
* Remaining Volume for Futu	_	1,247,652		Volume for Future	22,621		olume for Future	68,129
Construct		1,247,032	Kemaning	Construction	22,021	remaining v	Construction	00,123
* Remaining Permitted Volu		7,421,652	* Remaining	Permitted Volume	4,892,621	* Remaining (Permitted Volume	16,294,129
* Approximate Construct	ed 8	830,001.9	* Approxi	mate Constructed	13,641.8	* Approxir	nate Constructed	40,615.1
Remaining in To				Remaining in Tons			Remaining in Tons	
* Approximate Construct		4.9		mate Constructed	0.1		nate Constructed	1.1
Remaining in Ye	ars			Remaining in Years		R	emaining in Years	
* Remaining Constructed in Fis	:al	2.8	* Remaining Co	nstructed in Fiscal	0.1	* Remaining Cor	structed in Fiscal	1.1
Year To	ıns			Year Tons			Year Tons	
* Approximate Total Permitt	ed 4	4,937,262	* Approximat	te Total Permitted	2,950,543	* Approximat	e Total Permitted	9,713,748
Volume Remaining in To	ns		Volume	Remaining in Tons		Volume I	Remaining in Tons	
* Approximate Total Permitt		29.3		te Total Permitted	21.9		e Total Permitted	252.6
Volume Remaining in Ye				Remaining in Years			emaining in Years	
 * Approximate Total Tonna Remaining in Fiscal Year To 	-	16.6		ate Total Tonnage in Fiscal Year Tons	14.1		te Total Tonnage n Fiscal Year Tons	271.0
Guilford 4104-MSW	_	MSW	Guilford	4112-MSWLF-1	997 MSW	Haywood	4407-MSWLF-19	93 MSW
High Point, City of Kerse				ro, City of White Str			ood Co White Oak L	
Open D			0.00.000	io, city of trinte st				
Open o		10/1/1993		Open Date	12/9/1997		Onen Date	
Survey D	_	10/1/1993		Open Date	12/9/1997		Open Date	10/15/1993
Survey D Years Or	ite 6	5/21/2022		Survey Date	6/17/2022		Survey Date	10/15/1993 12/9/2021
Years Op	ite 6 en	5/21/2022 28.7		Survey Date Years Open	6/17/2022 24.5		Survey Date Years Open	10/15/1993 12/9/2021 28.2
Years Op Fiscal Year To	en en	28.7 25,669.16	Total Ton	Survey Date Years Open Fiscal Year Tons	6/17/2022 24.5 8,880.62	Total Tons	Survey Date Years Open Fiscal Year Tons	10/15/1993 12/9/2021 28.2 179,034.37
Years O _f Fiscal Year To Total Tons Disposed to D	en e	28.7 25,669.16 285,344.00		Survey Date Years Open Fiscal Year Tons s Disposed to Date	6/17/2022 24.5 8,880.62 2,406,697.00		Survey Date Years Open Fiscal Year Tons Disposed to Date	10/15/1993 12/9/2021 28.2 179,034.37 2,218,725.00
Years O _f Fiscal Year To Total Tons Disposed to D * Average Tons per Y	en e	28.7 25,669.16 285,344.00 14,391.98		Survey Date Years Open Fiscal Year Tons s Disposed to Date rage Tons per Year	6/17/2022 24.5 8,880.62 2,406,697.00 98,151.64		Survey Date Years Open Fiscal Year Tons Disposed to Date age Tons per Year	10/15/1993 12/9/2021 28.2 179,034.37 2,218,725.00 78,816.31
Years Or Fiscal Year To Total Tons Disposed to D * Average Tons per Y Volume U	en 1 1 1 1 1 1 1 1 1 1 1 1 1 1 1 1 1 1 1	28.7 25,669.16 285,344.00 14,391.98 5,487,547	* Ave	Survey Date Years Open Fiscal Year Tons s Disposed to Date rage Tons per Year Volume Used	6/17/2022 24.5 8,880.62 2,406,697.00 98,151.64 3,483,789	* Aver	Survey Date Years Open Fiscal Year Tons Disposed to Date age Tons per Year Volume Used	10/15/1993 12/9/2021 28.2 179,034.37 2,218,725.00 78,816.31 3,343,511
Years Or Fiscal Year To Total Tons Disposed to D * Average Tons per Y Volume U Volume Construc	en e	28.7 25,669.16 285,344.00 14,391.98 5,487,547 5,917,954	* Ave	Survey Date Years Open Fiscal Year Tons s Disposed to Date rage Tons per Year Volume Used blume Constructed	6/17/2022 24.5 8,880.62 2,406,697.00 98,151.64 3,483,789 5,058,000	* Aver	Survey Date Years Open Fiscal Year Tons Disposed to Date age Tons per Year Volume Used lume Constructed	10/15/1993 12/9/2021 28.2 179,034.37 2,218,725.00 78,816.31 3,343,511 3,815,707
Years Og Fiscal Year To Total Tons Disposed to D * Average Tons per Y Volume U Volume Construc Total Permitted Volu	en e	5/21/2022 28.7 25,669.16 285,344.00 14,391.98 5,487,547 5,917,954 0,530,795	* Ave	Survey Date Years Open Fiscal Year Tons s Disposed to Date rage Tons per Year Volume Used blume Constructed Permitted Volume	6/17/2022 24.5 8,880.62 2,406,697.00 98,151.64 3,483,789 5,058,000 5,058,000	* Aver Vo Total I	Survey Date Years Open Fiscal Year Tons Disposed to Date age Tons per Year Volume Used lume Constructed Permitted Volume	10/15/1993 12/9/2021 28.2 179,034.37 2,218,725.00 78,816.31 3,343,511 3,815,707 9,380,078
Years Og Fiscal Year To Total Tons Disposed to D * Average Tons per Y Volume U Volume Construct Total Permitted Volume * Compaction Den	en e	5/21/2022 28.7 25,669.16 285,344.00 14,391.98 5,487,547 5,917,954 0,530,795 0.60	* Ave	Survey Date Years Open Fiscal Year Tons s Disposed to Date rage Tons per Year Volume Used blume Constructed Permitted Volume ompaction Density	6/17/2022 24.5 8,880.62 2,406,697.00 98,151.64 3,483,789 5,058,000 5,058,000 0.69	* Aver Vo Total I	Survey Date Years Open Fiscal Year Tons Disposed to Date age Tons per Year Volume Used lume Constructed Permitted Volume Impaction Density	10/15/1993 12/9/2021 28.2 179,034.37 2,218,725.00 78,816.31 3,343,511 3,815,707 9,380,078 0.66
Years Or Fiscal Year To Total Tons Disposed to D * Average Tons per Y Volume U: Volume Construct Total Permitted Volume Compaction Deneed Permitted Volume Compaction Deneed Permitted Volume For Future Permitted Volume Pe	en e	5/21/2022 28.7 25,669.16 285,344.00 14,391.98 5,487,547 5,917,954 0,530,795	* Ave	Survey Date Years Open Fiscal Year Tons s Disposed to Date rage Tons per Year Volume Used blume Constructed Permitted Volume compaction Density Volume for Future	6/17/2022 24.5 8,880.62 2,406,697.00 98,151.64 3,483,789 5,058,000 5,058,000	* Aver Vo Total I	Survey Date Years Open Fiscal Year Tons Disposed to Date age Tons per Year Volume Used lume Constructed Permitted Volume impaction Density folume for Future	10/15/1993 12/9/2021 28.2 179,034.37 2,218,725.00 78,816.31 3,343,511 3,815,707 9,380,078
Years Or Fiscal Year To Total Tons Disposed to D * Average Tons per Y Volume U: Volume Construct Total Permitted Volume * Compaction Den * Remaining Volume for Future Construct Construct	ente 6 en ins 1 ete 3, ear 1 eed 9 eed 9 ity re	5/21/2022 28.7 25,669.16 285,344.00 14,391.98 5,487,547 5,917,954 0,530,795 0.60 430,407	* Ave Vo Total * Co * Remaining to	Survey Date Years Open Fiscal Year Tons s Disposed to Date rage Tons per Year Volume Used olume Constructed Permitted Volume ompaction Density Volume for Future Construction	6/17/2022 24.5 8,880.62 2,406,697.00 98,151.64 3,483,789 5,058,000 5,058,000 0.69 1,574,211	* Aver Vo Total I * Co * Remaining V	Survey Date Years Open Fiscal Year Tons Disposed to Date age Tons per Year Volume Used lume Constructed Permitted Volume Impaction Density Tolume for Future Construction	10/15/1993 12/9/2021 28.2 179,034.37 2,218,725.00 78,816.31 3,343,511 3,815,707 9,380,078 0.66 472,196
Years Or Fiscal Year To Fiscal Year To Total Tons Disposed to D * Average Tons per Y Volume U Volume Construct Total Permitted Volu * Compaction Den * Remaining Volume for Futu Construct * Remaining Permitted Volu	ente en set en s	5/21/2022 28.7 25,669.16 285,344.00 14,391.98 5,487,547 5,917,954 0,530,795 0.60 430,407	* Ave Vo Total * C * Remaining * Remaining	Survey Date Years Open Fiscal Year Tons s Disposed to Date rage Tons per Year Volume Used plume Constructed Permitted Volume compaction Density Volume for Future Construction Permitted Volume	6/17/2022 24.5 8,880.62 2,406,697.00 98,151.64 3,483,789 5,058,000 5,058,000 0.69 1,574,211	* Aver Vo Total F * Co * Remaining V	Survey Date Years Open Fiscal Year Tons Disposed to Date age Tons per Year Volume Used lume Constructed Permitted Volume Impaction Density Colume for Future Construction Permitted Volume	10/15/1993 12/9/2021 28.2 179,034.37 2,218,725.00 78,816.31 3,343,511 3,815,707 9,380,078 0.66 472,196 6,036,567
Years Or Fiscal Year To Total Tons Disposed to D * Average Tons per Y Volume U: Volume Construct Total Permitted Volume * Compaction Den * Remaining Volume for Future Construct Construct	en e	5/21/2022 28.7 25,669.16 285,344.00 14,391.98 5,487,547 5,917,954 0,530,795 0.60 430,407	* Ave Vo Total * Co * Remaining * Remaining * Approxi	Survey Date Years Open Fiscal Year Tons s Disposed to Date rage Tons per Year Volume Used olume Constructed Permitted Volume ompaction Density Volume for Future Construction	6/17/2022 24.5 8,880.62 2,406,697.00 98,151.64 3,483,789 5,058,000 5,058,000 0.69 1,574,211	* Aver Vo Total I * Co * Remaining V * Remaining I * Approxir	Survey Date Years Open Fiscal Year Tons Disposed to Date age Tons per Year Volume Used lume Constructed Permitted Volume Impaction Density Tolume for Future Construction	10/15/1993 12/9/2021 28.2 179,034.37 2,218,725.00 78,816.31 3,343,511 3,815,707 9,380,078 0.66 472,196
Years Or Fiscal Year To Total Tons Disposed to D * Average Tons per Y Volume U: Volume Construct Total Permitted Volume * Compaction Den * Remaining Volume for Futte Construct * Remaining Permitted Volume * Approximate Construct	en e	5/21/2022 28.7 25,669.16 285,344.00 14,391.98 5,487,547 5,917,954 0,530,795 0.60 430,407	* Ave Vo Total * C * Remaining * Remaining * Approxi	Survey Date Years Open Fiscal Year Tons s Disposed to Date rage Tons per Year Volume Used Dlume Constructed Permitted Volume ompaction Density Volume for Future Construction Permitted Volume mate Constructed	6/17/2022 24.5 8,880.62 2,406,697.00 98,151.64 3,483,789 5,058,000 5,058,000 0.69 1,574,211	* Aver Vo Total I * Co * Remaining V * Remaining I * Approximately a service of the servic	Survey Date Years Open Fiscal Year Tons Disposed to Date age Tons per Year Volume Used lume Constructed Permitted Volume Impaction Density Colume for Future Construction Permitted Volume Inate Constructed	10/15/1993 12/9/2021 28.2 179,034.37 2,218,725.00 78,816.31 3,343,511 3,815,707 9,380,078 0.66 472,196 6,036,567
Years Or Fiscal Year To Total Tons Disposed to D * Average Tons per Y Volume U: Volume Construct Total Permitted Volut * Compaction Den * Remaining Volume for Future Construct * Remaining Permitted Volut * Approximate Construct Remaining in Total	ente 6 en ins 1 ins 1 ins 2 ins 3, ear 1 ed 9 ed 9 ity re on me 9 ed 2 ins 6 ins 6 ins 6 ins 6 ins 7 ins 7 ins 7 ins 7 ins 8 ins 8 ins 8 ins 8 ins 8 ins 9	5/21/2022 28.7 25,669.16 285,344.00 14,391.98 5,487,547 5,917,954 0,530,795 0.60 430,407 5,043,248 257,680.7	* Ave Vo Total * Co * Remaining * Approxi * Approxi	Survey Date Years Open Fiscal Year Tons s Disposed to Date rage Tons per Year Volume Used plume Constructed Permitted Volume compaction Density Volume for Future Construction Permitted Volume mate Constructed Remaining in Tons	6/17/2022 24.5 8,880.62 2,406,697.00 98,151.64 3,483,789 5,058,000 5,058,000 0.69 1,574,211 1,574,211 1,087,508.1	* Aver Vo Total I * Co * Remaining V * Remaining I * Approxir * Approxir	Survey Date Years Open Fiscal Year Tons Disposed to Date age Tons per Year Volume Used lume Constructed Permitted Volume Impaction Density Volume for Future Construction Permitted Volume Instead Volume Instead Volume Instead Remaining in Tons	10/15/1993 12/9/2021 28.2 179,034.37 2,218,725.00 78,816.31 3,343,511 3,815,707 9,380,078 0.66 472,196 6,036,567 313,345.2
Years Or Fiscal Year To Fiscal Year To Total Tons Disposed to D * Average Tons per Y Volume U: Volume Construct Total Permitted Volut * Compaction Den: * Remaining Volume for Future Construct * Remaining Permitted Volut * Approximate Construct Remaining in Total * Approximate Construct	en e	5/21/2022 28.7 25,669.16 285,344.00 14,391.98 5,487,547 5,917,954 0,530,795 0.60 430,407 5,043,248 257,680.7	* Ave Vo Total * C * Remaining * Remaining * Approxi	Survey Date Years Open Fiscal Year Tons s Disposed to Date rage Tons per Year Volume Used olume Constructed Permitted Volume ompaction Density Volume for Future Construction Permitted Volume mate Constructed Remaining in Tons mate Constructed	6/17/2022 24.5 8,880.62 2,406,697.00 98,151.64 3,483,789 5,058,000 5,058,000 0.69 1,574,211 1,574,211 1,087,508.1	* Aver Vo Total F * Co * Remaining V * Remaining F * Approximate Approximate Approximate R	Survey Date Years Open Fiscal Year Tons Disposed to Date age Tons per Year Volume Used lume Constructed Permitted Volume Impaction Density Folume for Future Construction Permitted Volume Inste Constructed Remaining in Tons Inste Constructed Remaining in Years	10/15/1993 12/9/2021 28.2 179,034.37 2,218,725.00 78,816.31 3,343,511 3,815,707 9,380,078 0.66 472,196 6,036,567 313,345.2
Years Or Fiscal Year To Fiscal Year To Fiscal Year To Total Tons Disposed to D * Average Tons per Y Volume U Volume Construct * Compaction Den * Remaining Volume for Future Construct * Remaining Permitted Volume * Approximate Construct Remaining in To Total Permitted Construct Remaining in Year Permitted Construct Remaining In	en e	5/21/2022 28.7 25,669.16 285,344.00 14,391.98 5,487,547 5,917,954 0,530,795 0.60 430,407 5,043,248 257,680.7	* Ave Vo Total * C * Remaining * Remaining * Approxi	Survey Date Years Open Fiscal Year Tons s Disposed to Date rage Tons per Year Volume Used plume Constructed Permitted Volume ompaction Density Volume for Future Construction Permitted Volume mate Constructed Remaining in Tons mate Constructed Remaining in Years	6/17/2022 24.5 8,880.62 2,406,697.00 98,151.64 3,483,789 5,058,000 0.69 1,574,211 1,574,211 1,087,508.1	* Aver Vo Total F * Co * Remaining V * Remaining F * Approximate Approximate Approximate R	Survey Date Years Open Fiscal Year Tons Disposed to Date age Tons per Year Volume Used lume Constructed Permitted Volume Impaction Density Colume for Future Construction Permitted Volume Instead Volume Instead Constructed Remaining in Tons Instead Constructed	10/15/1993 12/9/2021 28.2 179,034.37 2,218,725.00 78,816.31 3,343,511 3,815,707 9,380,078 0.66 472,196 6,036,567 313,345.2 4.0
Years Og Fiscal Year To Fiscal Year To Total Tons Disposed to D * Average Tons per Y Volume U Volume Construct Total Permitted Volu * Compaction Den * Remaining Volume for Future Construct * Remaining Permitted Volu * Approximate Construct Remaining in To * Approximate Construct Remaining in Ye * Remaining Constructed in Fis	ente 6 en en ste 3, ete 3, ete 4 en ete 4 ete 5 en ete 5 en ete 6 ete 6 ete 7 ete 7 ete 7 ete 7 ete 7 ete 7 ete 8 ete 8 ete 9 ete	5/21/2022 28.7 25,669.16 285,344.00 14,391.98 5,487,547 5,917,954 0,530,795 0.60 430,407 5,043,248 257,680.7	* Ave Vo Total * Co * Remaining * Remaining * Approxi * Approxi * Remaining Co	Survey Date Years Open Fiscal Year Tons s Disposed to Date rage Tons per Year Volume Used plume Constructed Permitted Volume ompaction Density Volume for Future Construction Permitted Volume mate Constructed Remaining in Tons mate Constructed Remaining in Years instructed in Fiscal	6/17/2022 24.5 8,880.62 2,406,697.00 98,151.64 3,483,789 5,058,000 0.69 1,574,211 1,574,211 1,087,508.1	* Aver Vo Total I * Co * Remaining V * Remaining I * Approxir * Approxir R * Remaining Cor	Survey Date Years Open Fiscal Year Tons Disposed to Date age Tons per Year Volume Used lume Constructed Permitted Volume Impaction Density Folume for Future Construction Permitted Volume Inste Constructed Remaining in Tons Inste Constructed Remaining in Years Instructed in Fiscal	10/15/1993 12/9/2021 28.2 179,034.37 2,218,725.00 78,816.31 3,343,511 3,815,707 9,380,078 0.66 472,196 6,036,567 313,345.2 4.0
Years Or Fiscal Year To Fiscal Year To Total Tons Disposed to D * Average Tons per Y Volume U Volume Construct * Compaction Den * Remaining Volume for Future Construct * Remaining Permitted Volute * Approximate Construct * Remaining in Total Remaining in Total Remaining in Year Total Permitted In Fise Permitt	ente 6 en e	5/21/2022 28.7 25,669.16 285,344.00 14,391.98 5,487,547 5,917,954 0,530,795 0.60 430,407 5,043,248 257,680.7 2.3	* Ave Vo Total * Co * Remaining ' * Remaining ' * Approxi * Approxi * Remaining Co * Approximal	Survey Date Years Open Fiscal Year Tons s Disposed to Date rage Tons per Year Volume Used plume Constructed Permitted Volume compaction Density Volume for Future Construction Permitted Volume mate Constructed Remaining in Tons mate Constructed Remaining in Years Instructed in Fiscal Year Tons	6/17/2022 24.5 8,880.62 2,406,697.00 98,151.64 3,483,789 5,058,000 5,058,000 0.69 1,574,211 1,574,211 1,087,508.1	* Aver Vo Total I * Co * Remaining V * Remaining I * Approxir Approxir R * Remaining Cor * Approximate	Survey Date Years Open Fiscal Year Tons Disposed to Date age Tons per Year Volume Used lume Constructed Permitted Volume Impaction Density Folume for Future Construction Permitted Volume Interest Volume Int	10/15/1993 12/9/2021 28.2 179,034.37 2,218,725.00 78,816.31 3,343,511 3,815,707 9,380,078 0.66 472,196 6,036,567 313,345.2 4.0
Years Or Fiscal Year To Fiscal Year To Total Tons Disposed to D * Average Tons per Y Volume U Volume Construct Total Permitted Volut * Compaction Dent * Remaining Volume for Futt Construct * Remaining Permitted Volut * Approximate Construct Remaining in Total * Approximate Construct Remaining in Year Total * Approximate Total Permitt Volume Remaining in Total * Approximate Total Permitt Volume Remaining in Total * Approximate Total Permitt Volume Remaining in Total * Approximate Total Permitt	ente 6 en en en ente 3, ear 1 ed 9 ente 1 itty ente on ente 9 ente 2 ins ed 6 ente 1 ins ed 6	5/21/2022 28.7 25,669.16 285,344.00 14,391.98 5,487,547 5,917,954 0,530,795 0.60 430,407 5,043,248 257,680.7 2.3	* Ave Vo Total * Co * Remaining ' * Remaining ' * Approxi * Approxi * Remaining Co * Approximal Volume	Survey Date Years Open Fiscal Year Tons s Disposed to Date rage Tons per Year Volume Used plume Constructed Permitted Volume compaction Density Volume for Future Construction Permitted Volume mate Constructed Remaining in Tons mate Constructed Remaining in Years Instructed in Fiscal Year Tons te Total Permitted	6/17/2022 24.5 8,880.62 2,406,697.00 98,151.64 3,483,789 5,058,000 5,058,000 0.69 1,574,211 1,574,211 1,087,508.1	* Aver Vo Total I * Co * Remaining V * Remaining I * Approxir Approxir R * Remaining Cor * Approximate Volume I * Approximate Volume I	Survey Date Years Open Fiscal Year Tons Disposed to Date age Tons per Year Volume Used lume Constructed Permitted Volume Impaction Density Folume for Future Construction Permitted Volume Interest Volume Int	10/15/1993 12/9/2021 28.2 179,034.37 2,218,725.00 78,816.31 3,343,511 3,815,707 9,380,078 0.66 472,196 6,036,567 313,345.2 4.0
Years Or Fiscal Year To Fiscal Year To Total Tons Disposed to D * Average Tons per Y Volume U Volume Construct Total Permitted Volume * Compaction Den * Remaining Volume for Futt Construct * Remaining Permitted Volume * Approximate Construct Remaining in To * Approximate Construct Remaining in Year To * Approximate Total Permitt Volume Remaining in To * Approximate Total Permitt Volume Remaining in Total Permitting In	ente 6 en en en ente 3, ete 3, ete 3, ete 4 9 ete 4 9 ete 4 9 ete 5 9 ete 6 9 ete 6 9 ete 7 9	5/21/2022 28.7 25,669.16 285,344.00 14,391.98 5,487,547 5,917,954 0,530,795 0.60 430,407 2.3 2.1 3,019,346	* Ave Vo Total * Co * Remaining ' * Remaining ' * Approxi * Approxi * Remaining Co * Approximal Volume * Approximal Volume	Survey Date Years Open Fiscal Year Tons s Disposed to Date rage Tons per Year Volume Used plume Constructed Permitted Volume compaction Density Volume for Future Construction Permitted Volume mate Constructed Remaining in Tons mate Constructed Remaining in Years Instructed in Fiscal Year Tons te Total Permitted Remaining in Tons	6/17/2022 24.5 8,880.62 2,406,697.00 98,151.64 3,483,789 5,058,000 5,058,000 0.69 1,574,211 1,087,508.1 11.1	* Aver Vo Total I * Co * Remaining V * Remaining I * Approxim * Approxim R * Remaining Cor * Approximate Volume I * Approximate Volume R	Survey Date Years Open Fiscal Year Tons Disposed to Date age Tons per Year Volume Used lume Constructed Permitted Volume Impaction Density Folume for Future Construction Permitted Volume Impaction Density Folume for Future Construction Permitted Volume Impaction Density Folume for Future Construction Permitted Volume Impaction Density Folume for Future Constructed Remaining in Tons Instructed in Fiscal Year Tons Total Permitted Remaining in Tons	10/15/1993 12/9/2021 28.2 179,034.37 2,218,725.00 78,816.31 3,343,511 3,815,707 9,380,078 0.66 472,196 6,036,567 313,345.2 4.0 1.8

Iredell 4903-MSWLF-1	993 MSW	Johnston	5103-MSWLF	- MSW	Lenoir	5409-MSWLF	MSW
Iredell County Sanitar			on County MSW I			ir County MSW Lar	
Open Date	10/8/1993	Johnso	Open Date	10/1/1997	Leno	Open Date	7/1/2004
Survey Date	5/27/2022		Survey Date	3/4/2022		Survey Date	5/25/2022
Years Open	28.6		Years Open	24.4		Years Open	17.9
Fiscal Year Tons	261,211.97		Fiscal Year Tons	148,916.60		Fiscal Year Tons	0.00
Total Tons Disposed to Date	5,146,309.00	Total Tons I	Disposed to Date	2,644,545.00			584,637.00
* Average Tons per Year	179,736.98	* Average Tons per Year		108,287.00	Total Tons Disposed to Date * Average Tons per Year		32,666.16
Volume Used	7,371,487	Volume Used		4,346,737	Avela	Volume Used	533,357
Volume Constructed	13,787,533	Volu	Volume Used Volume Constructed		Volu	ume Constructed	676,789
Total Permitted Volume	13,787,533		ermitted Volume	6,927,217 18,809,727		ermitted Volume	3,096,592
* Compaction Density	0.70		npaction Density	0.61		npaction Density	
* Remaining Volume for Future	6,416,046		lume for Future	2,580,480		lume for Future	1.10
Construction	0,410,040	Kemaining vo	Construction	2,380,480	Remaining vo	Construction	143,432
* Remaining Permitted Volume	6,416,046	* Remaining Pe	ermitted Volume	14,462,990	* Remaining Po	ermitted Volume	2,563,235
* Approximate Constructed	4,479,280.1		ate Constructed	1,569,958.2		ate Constructed	157,222.4
Remaining in Tons	,,		emaining in Tons	-,,		emaining in Tons	,
* Approximate Constructed	24.9	* Approxim	ate Constructed	14.5	* Approxim	ate Constructed	4.8
Remaining in Years		Re	maining in Years		Re	maining in Years	
* Remaining Constructed in Fiscal	17.1	* Remaining Cons	tructed in Fiscal	10.5	* Remaining Cons	tructed in Fiscal	0.0
Year Tons			Year Tons			Year Tons	
* Approximate Total Permitted	4,479,280	* Approximate	Total Permitted	8,799,251	* Approximate	Total Permitted	2,809,679
Volume Remaining in Tons			emaining in Tons		Volume Re	emaining in Tons	
* Approximate Total Permitted	24.9	* * * * * * * * * * * * * * * * * * * *	Total Permitted	81.3		Total Permitted	86.0
Volume Remaining in Years	47.4		maining in Years			maining in Years	
* Approximate Total Tonnage Remaining in Fiscal Year Tons	17.1		e Total Tonnage	59.1		e Total Tonnage	0.0
			FISCAL YEAR LODS			Fiscal Year Tons	
	986 MSW		Fiscal Year Tons 5703-MSWLF-1	992 MSW		Fiscal Year Tons 6019-MSWLF-20	00 MSW
Lincoln 5503-MSWLF-1		Macon	5703-MSWLF-1	_	Mecklenburg	6019-MSWLF-20	
Lincoln 5503-MSWLF-1	fill	Macon	5703-MSWLF-1 on County Landfill	Open	Mecklenburg	6019-MSWLF-20 lenburg County La	ndfill
Lincoln 5503-MSWLF-1 Lincoln County Land Open Date	fill 7/1/1993	Macon	5703-MSWLF-1 on County Landfill Open Date	Open 5/1/1992	Mecklenburg	6019-MSWLF-20 lenburg County La Open Date	ndfill 4/1/2000
Lincoln 5503-MSWLF-1	fill	Macon	5703-MSWLF-1 on County Landfill	Open	Mecklenburg	6019-MSWLF-20 lenburg County La	ndfill
Lincoln 5503-MSWLF-1 Lincoln County Land Open Date Survey Date Years Open	7/1/1993 6/3/2022 28.9	Macon	5703-MSWLF-1 in County Landfill Open Date Survey Date Years Open	Open 5/1/1992 5/20/2022 30.1	Mecklenburg	6019-MSWLF-20 lenburg County La Open Date Survey Date Years Open	4/1/2000 3/4/2022 21.9
Lincoln 5503-MSWLF-1 Lincoln County Land Open Date Survey Date	7/1/1993 6/3/2022 28.9 46,726.98	Macon Maco	5703-MSWLF-1 on County Landfill Open Date Survey Date	5/1/1992 5/20/2022 30.1 43,415.83	Mecklenburg Meck	6019-MSWLF-20 lenburg County La Open Date Survey Date	ndfill 4/1/2000 3/4/2022 21.9 140,952.33
Lincoln 5503-MSWLF-1 Lincoln County Land Open Date Survey Date Years Open Fiscal Year Tons Total Tons Disposed to Date	7/1/1993 6/3/2022 28.9 46,726.98 1,196,060.00	Macon Maco Total Tons I	on County Landfill Open Date Survey Date Years Open Fiscal Year Tons Disposed to Date	Open 5/1/1992 5/20/2022 30.1 43,415.83 93,280.00	Mecklenburg Meck Total Tons (6019-MSWLF-20 lenburg County La Open Date Survey Date Years Open Fiscal Year Tons Disposed to Date	ndfill 4/1/2000 3/4/2022 21.9 140,952.33 2,431,912.00
Lincoln 5503-MSWLF-1 Lincoln County Land Open Date Survey Date Years Open Fiscal Year Tons	7/1/1993 6/3/2022 28.9 46,726.98 1,196,060.00 41,353.74	Macon Maco Total Tons I	or County Landfill Open Date Survey Date Years Open Fiscal Year Tons Disposed to Date ge Tons per Year	Open 5/1/1992 5/20/2022 30.1 43,415.83 93,280.00 3,104.09	Mecklenburg Meck Total Tons (6019-MSWLF-20 lenburg County La Open Date Survey Date Years Open Fiscal Year Tons	10,934.91 1,1/2000 3/4/2022 21.9 140,952.33 2,431,912.00 110,934.91
Lincoln 5503-MSWLF-1 Lincoln County Land Open Date Survey Date Years Open Fiscal Year Tons Total Tons Disposed to Date * Average Tons per Year Volume Used	fill 7/1/1993 6/3/2022 28.9 46,726.98 1,196,060.00 41,353.74 2,635,272	Macon Maco Total Tons I * Avera	open Date Survey Date Years Open Fiscal Year Tons Disposed to Date ge Tons per Year Volume Used	Open 5/1/1992 5/20/2022 30.1 43,415.83 93,280.00 3,104.09 202,839	Mecklenburg Meck Total Tons (6019-MSWLF-20 lenburg County La Open Date Survey Date Years Open Fiscal Year Tons Disposed to Date ge Tons per Year	10,000 and fill 4/1/2000 a/4/2022 21.9 140,952.33 2,431,912.00 110,934.91 4,548,733
Lincoln 5503-MSWLF-1 Lincoln County Land Open Date Survey Date Years Open Fiscal Year Tons Total Tons Disposed to Date * Average Tons per Year	fill 7/1/1993 6/3/2022 28.9 46,726.98 1,196,060.00 41,353.74 2,635,272 2,539,000	Macon Maco Total Tons I * Avera	open Date Survey Date Years Open Fiscal Year Tons Disposed to Date ge Tons per Year Volume Used ume Constructed	Open 5/1/1992 5/20/2022 30.1 43,415.83 93,280.00 3,104.09 202,839 1,795,525	Mecklenburg Meck Total Tons I * Avera	6019-MSWLF-20 Ienburg County La Open Date Survey Date Years Open Fiscal Year Tons Disposed to Date ge Tons per Year Volume Used	14/1/2000 3/4/2022 21.9 140,952.33 2,431,912.00 110,934.91 4,548,733 5,346,500
Lincoln S503-MSWLF-1 Lincoln County Land Open Date Survey Date Years Open Fiscal Year Tons Total Tons Disposed to Date * Average Tons per Year Volume Used Volume Constructed Total Permitted Volume	fill 7/1/1993 6/3/2022 28.9 46,726.98 1,196,060.00 41,353.74 2,635,272	Macon Maco Total Tons I * Avera Volu	on County Landfill Open Date Survey Date Years Open Fiscal Year Tons Disposed to Date ge Tons per Year Volume Used ume Constructed ermitted Volume	Open 5/1/1992 5/20/2022 30.1 43,415.83 93,280.00 3,104.09 202,839	Mecklenburg Meck Total Tons I * Avera Volu Total Pe	Go19-MSWLF-20 Ienburg County La Open Date Survey Date Years Open Fiscal Year Tons Disposed to Date ge Tons per Year Volume Used Jume Constructed ermitted Volume	10,000 and fill 4/1/2000 a/4/2022 21.9 140,952.33 2,431,912.00 110,934.91 4,548,733
Lincoln S503-MSWLF-1 Lincoln County Land Open Date Survey Date Years Open Fiscal Year Tons Total Tons Disposed to Date * Average Tons per Year Volume Used Volume Constructed Total Permitted Volume * Compaction Density	fill 7/1/1993 6/3/2022 28.9 46,726.98 1,196,060.00 41,353.74 2,635,272 2,539,000 4,437,700 0.45	Macon Maco Total Tons I * Average Volu Total Pe * Con	or County Landfill Open Date Survey Date Years Open Fiscal Year Tons Disposed to Date ge Tons per Year Volume Used Jume Constructed ermitted Volume Inpaction Density	Open 5/1/1992 5/20/2022 30.1 43,415.83 93,280.00 3,104.09 202,839 1,795,525 4,945,525 0.46	Mecklenburg Meck Total Tons I * Avera Volu Total Pe * Con	lenburg County La Open Date Survey Date Years Open Fiscal Year Tons Disposed to Date ge Tons per Year Volume Used ume Constructed ermitted Volume Inpaction Density	ndfill 4/1/2000 3/4/2022 21.9 140,952.33 2,431,912.00 110,934.91 4,548,733 5,346,500 20,724,550 0.53
Lincoln S503-MSWLF-1 Lincoln County Land Open Date Survey Date Years Open Fiscal Year Tons Total Tons Disposed to Date * Average Tons per Year Volume Used Volume Constructed Total Permitted Volume	fill 7/1/1993 6/3/2022 28.9 46,726.98 1,196,060.00 41,353.74 2,635,272 2,539,000 4,437,700	Macon Maco Total Tons I * Average Volu Total Pe * Con	on County Landfill Open Date Survey Date Years Open Fiscal Year Tons Disposed to Date ge Tons per Year Volume Used ume Constructed ermitted Volume	Open 5/1/1992 5/20/2022 30.1 43,415.83 93,280.00 3,104.09 202,839 1,795,525 4,945,525	Mecklenburg Meck Total Tons I * Avera Volu Total Pe * Con	Go19-MSWLF-20 Ienburg County La Open Date Survey Date Years Open Fiscal Year Tons Disposed to Date ge Tons per Year Volume Used Jume Constructed ermitted Volume	ndfill 4/1/2000 3/4/2022 21.9 140,952.33 2,431,912.00 110,934.91 4,548,733 5,346,500 20,724,550
Lincoln S503-MSWLF-1 Lincoln County Land Open Date Survey Date Years Open Fiscal Year Tons Total Tons Disposed to Date * Average Tons per Year Volume Used Volume Constructed Total Permitted Volume * Compaction Density * Remaining Volume for Future	fill 7/1/1993 6/3/2022 28.9 46,726.98 1,196,060.00 41,353.74 2,635,272 2,539,000 4,437,700 0.45	Macon Maco Total Tons I * Average Volut Total Pe * Con * Remaining Vo	or County Landfill Open Date Survey Date Years Open Fiscal Year Tons Disposed to Date ge Tons per Year Volume Used Jume Constructed ermitted Volume Inpaction Density Jume for Future	Open 5/1/1992 5/20/2022 30.1 43,415.83 93,280.00 3,104.09 202,839 1,795,525 4,945,525 0.46	Mecklenburg Meck Total Tons I * Avera Volu Total Pe * Con * Remaining Vo	lenburg County La Open Date Survey Date Years Open Fiscal Year Tons Disposed to Date ge Tons per Year Volume Used ume Constructed ermitted Volume npaction Density olume for Future	ndfill 4/1/2000 3/4/2022 21.9 140,952.33 2,431,912.00 110,934.91 4,548,733 5,346,500 20,724,550 0.53
Lincoln S503-MSWLF-1 Lincoln County Land Open Date Survey Date Years Open Fiscal Year Tons Total Tons Disposed to Date * Average Tons per Year Volume Used Volume Constructed Total Permitted Volume * Compaction Density * Remaining Volume for Future Construction * Remaining Permitted Volume * Approximate Constructed	fill 7/1/1993 6/3/2022 28.9 46,726.98 1,196,060.00 41,353.74 2,635,272 2,539,000 4,437,700 0.45 -96,272	Total Tons II * Average Volume Total Period * Remaining Volume Remaining Period * Approxime Total Period * Remaining Period * Remaining Period * Approxime Total Period * Remaining Period * Remaining Period * Approxime Total Period * Remaining Period * Approxime Total Period * Remaining Period * Approxime Total Peri	open Date Survey Date Years Open Fiscal Year Tons Disposed to Date ge Tons per Year Volume Used ume Constructed ermitted Volume npaction Density olume for Future Construction ermitted Volume ate Constructed	Open 5/1/1992 5/20/2022 30.1 43,415.83 93,280.00 3,104.09 202,839 1,795,525 4,945,525 0.46 1,592,686	Total Tons I * Avera Volu Total Pe * Con * Remaining Vo * Reproxim	lenburg County La Open Date Survey Date Years Open Fiscal Year Tons Disposed to Date ge Tons per Year Volume Used ume Constructed ermitted Volume npaction Density olume for Future Construction ermitted Volume ate Constructed	ndfill 4/1/2000 3/4/2022 21.9 140,952.33 2,431,912.00 110,934.91 4,548,733 5,346,500 20,724,550 0.53 797,767
Lincoln S503-MSWLF-1 Lincoln County Land Open Date Survey Date Years Open Fiscal Year Tons Total Tons Disposed to Date * Average Tons per Year Volume Used Volume Constructed Total Permitted Volume * Compaction Density * Remaining Volume for Future Construction * Remaining Permitted Volume * Approximate Constructed Remaining in Tons	fill 7/1/1993 6/3/2022 28.9 46,726.98 1,196,060.00 41,353.74 2,635,272 2,539,000 4,437,700 0.45 -96,272 1,802,428 -43,694.6	Total Tons I * Average Volume Total Pe * Con * Remaining Volume * Approximents Reference Service Servic	open Date Survey Date Years Open Fiscal Year Tons Disposed to Date ge Tons per Year Volume Used Jume Constructed ermitted Volume Inpaction Density Jume for Future Construction ermitted Volume ate Constructed emaining in Tons	Open 5/1/1992 5/20/2022 30.1 43,415.83 93,280.00 3,104.09 202,839 1,795,525 4,945,525 0.46 1,592,686 4,742,686 732,431.9	Total Tons I * Avera Volu Total Pe * Con * Remaining Vo * Reproxim Remaining Pe	lenburg County La Open Date Survey Date Years Open Fiscal Year Tons Disposed to Date ge Tons per Year Volume Used ume Constructed ermitted Volume npaction Density olume for Future Construction ermitted Volume ate Constructed emaining in Tons	ndfill 4/1/2000 3/4/2022 21.9 140,952.33 2,431,912.00 110,934.91 4,548,733 5,346,500 20,724,550 0.53 797,767 16,175,817 426,514.2
Lincoln S503-MSWLF-1 Lincoln County Land Open Date Survey Date Years Open Fiscal Year Tons Total Tons Disposed to Date * Average Tons per Year Volume Used Volume Constructed Total Permitted Volume * Compaction Density * Remaining Volume for Future Construction * Remaining Permitted Volume * Approximate Constructed	fill 7/1/1993 6/3/2022 28.9 46,726.98 1,196,060.00 41,353.74 2,635,272 2,539,000 4,437,700 0.45 -96,272 1,802,428	Total Tons II * Average Volument Total Period * Con * Remaining Volument Remaining Period * Approximent Remaining Period	open Date Survey Date Years Open Fiscal Year Tons Disposed to Date ge Tons per Year Volume Used ume Constructed ermitted Volume npaction Density olume for Future Construction ermitted Volume ate Constructed	Open 5/1/1992 5/20/2022 30.1 43,415.83 93,280.00 3,104.09 202,839 1,795,525 4,945,525 0.46 1,592,686	Mecklenburg Meck Total Tons I * Avera Volu Total Pe * Con * Remaining Vo * Remaining Po * Approxim Re * Approxim	lenburg County La Open Date Survey Date Years Open Fiscal Year Tons Disposed to Date ge Tons per Year Volume Used ume Constructed ermitted Volume npaction Density olume for Future Construction ermitted Volume ate Constructed	ndfill 4/1/2000 3/4/2022 21.9 140,952.33 2,431,912.00 110,934.91 4,548,733 5,346,500 20,724,550 0.53 797,767
Lincoln S503-MSWLF-1 Lincoln County Land Open Date Survey Date Years Open Fiscal Year Tons Total Tons Disposed to Date * Average Tons per Year Volume Used Volume Constructed Total Permitted Volume * Compaction Density * Remaining Volume for Future Construction * Remaining Permitted Volume * Approximate Constructed Remaining in Tons * Approximate Constructed Remaining in Years	fill 7/1/1993 6/3/2022 28.9 46,726.98 1,196,060.00 41,353.74 2,635,272 2,539,000 4,437,700 0.45 -96,272 1,802,428 -43,694.6 -1.1	Total Tons II * Average Volution Total Pe * Con * Remaining Volution Remaining Pe * Approximent Remaining Remai	open Date Survey Date Years Open Fiscal Year Tons Disposed to Date ge Tons per Year Volume Used Jume Constructed ermitted Volume Construction ermitted Volume ate Constructed emaining in Tons ate Constructed maining in Years	Open 5/1/1992 5/20/2022 30.1 43,415.83 93,280.00 3,104.09 202,839 1,795,525 4,945,525 0.46 1,592,686 4,742,686 732,431.9 236.0	Total Tons I * Avera Volu Total Pe * Con * Remaining Pe * Approxim Re * Approxim Re	lenburg County La Open Date Survey Date Years Open Fiscal Year Tons Disposed to Date ge Tons per Year Volume Used ume Constructed ermitted Volume Construction ermitted Volume ate Constructed emaining in Tons ate Constructed maining in Years	ndfill 4/1/2000 3/4/2022 21.9 140,952.33 2,431,912.00 110,934.91 4,548,733 5,346,500 20,724,550 0.53 797,767 16,175,817 426,514.2 3.8
Lincoln S503-MSWLF-1 Lincoln County Land Open Date Survey Date Years Open Fiscal Year Tons Total Tons Disposed to Date * Average Tons per Year Volume Used Volume Constructed Total Permitted Volume * Compaction Density * Remaining Volume for Future Construction * Remaining Permitted Volume * Approximate Constructed Remaining in Tons * Approximate Constructed	fill 7/1/1993 6/3/2022 28.9 46,726.98 1,196,060.00 41,353.74 2,635,272 2,539,000 4,437,700 0.45 -96,272 1,802,428 -43,694.6	Total Tons II * Average Volument Total Period * Con * Remaining Volument Remaining Period * Approximent Remaining Period	open Date Survey Date Years Open Fiscal Year Tons Disposed to Date ge Tons per Year Volume Used Jume Constructed ermitted Volume Construction ermitted Volume ate Constructed emaining in Tons ate Constructed maining in Years	Open 5/1/1992 5/20/2022 30.1 43,415.83 93,280.00 3,104.09 202,839 1,795,525 4,945,525 0.46 1,592,686 4,742,686 732,431.9	Mecklenburg Meck Total Tons I * Avera Volu Total Pe * Con * Remaining Vo * Remaining Po * Approxim Re * Approxim	lenburg County La Open Date Survey Date Years Open Fiscal Year Tons Disposed to Date ge Tons per Year Volume Used ume Constructed ermitted Volume Construction ermitted Volume ate Constructed emaining in Tons ate Constructed maining in Years	ndfill 4/1/2000 3/4/2022 21.9 140,952.33 2,431,912.00 110,934.91 4,548,733 5,346,500 20,724,550 0.53 797,767 16,175,817 426,514.2
Lincoln S503-MSWLF-1 Lincoln County Land Open Date Survey Date Years Open Fiscal Year Tons Total Tons Disposed to Date * Average Tons per Year Volume Used Volume Constructed Total Permitted Volume * Compaction Density * Remaining Volume for Future Construction * Remaining Permitted Volume * Approximate Constructed Remaining in Tons * Approximate Constructed Remaining in Years * Remaining Constructed in Fiscal	fill 7/1/1993 6/3/2022 28.9 46,726.98 1,196,060.00 41,353.74 2,635,272 2,539,000 4,437,700 0.45 -96,272 1,802,428 -43,694.6 -1.1	Total Tons D * Average Volu Total Pe * Con * Remaining Vo * Remaining Pe * Approxim Re * Approxim Re * Remaining Cons	open Date Survey Date Years Open Fiscal Year Tons Disposed to Date ge Tons per Year Volume Used June Constructed emitted Volume Construction emitted Volume ate Constructed emaining in Tons ate Constructed maining in Years structed in Fiscal	Open 5/1/1992 5/20/2022 30.1 43,415.83 93,280.00 3,104.09 202,839 1,795,525 4,945,525 0.46 1,592,686 4,742,686 732,431.9 236.0	Total Tons I * Avera Volu Total Pe * Con * Remaining Pe * Approxim Re * Approxim Re * Remaining Cons	lenburg County La Open Date Survey Date Years Open Fiscal Year Tons Disposed to Date ge Tons per Year Volume Used ume Constructed emitted Volume npaction Density volume for Future Construction ermitted Volume ate Constructed emaining in Tons ate Constructed maining in Years structed in Fiscal	ndfill 4/1/2000 3/4/2022 21.9 140,952.33 2,431,912.00 110,934.91 4,548,733 5,346,500 20,724,550 0.53 797,767 16,175,817 426,514.2 3.8
Lincoln S503-MSWLF-1 Lincoln County Land Open Date Survey Date Years Open Fiscal Year Tons Total Tons Disposed to Date * Average Tons per Year Volume Used Volume Constructed Total Permitted Volume * Compaction Density * Remaining Volume for Future Construction * Remaining Permitted Volume * Approximate Constructed Remaining in Tons * Approximate Constructed Remaining in Years * Remaining Constructed in Fiscal Year Tons	fill 7/1/1993 6/3/2022 28.9 46,726.98 1,196,060.00 41,353.74 2,635,272 2,539,000 4,437,700 0.45 -96,272 1,802,428 -43,694.6 -1.1 -0.9	Total Tons II * Average Volumant * Remaining Volumant * Remaining Period * Approximant * Remaining Cons * Approximant * Appr	open Date Survey Date Years Open Fiscal Year Tons Disposed to Date ge Tons per Year Volume Used Imme Constructed ermitted Volume Constructed ermitted Volume ate Constructed emaining in Tons ate Constructed maining in Years structed in Fiscal Year Tons Total Permitted emaining in Tons	Open 5/1/1992 5/20/2022 30.1 43,415.83 93,280.00 3,104.09 202,839 1,795,525 4,945,525 0.46 1,592,686 4,742,686 732,431.9 236.0	Total Tons II * Avera Volu Total Pe * Con * Remaining Pe * Approxim Re * Approxim Re * Remaining Cons * Approximate	lenburg County La Open Date Survey Date Years Open Fiscal Year Tons Disposed to Date ge Tons per Year Volume Used Impaction Density Industrial Constructed emitted Volume Construction ermitted Volume ate Constructed emaining in Tons ate Constructed emaining in Years structed in Fiscal Year Tons	14/1/2000 3/4/2022 21.9 140,952.33 2,431,912.00 110,934.91 4,548,733 5,346,500 20,724,550 0.53 797,767 16,175,817 426,514.2 3.8
Lincoln Lincoln County Land Open Date Survey Date Years Open Fiscal Year Tons Total Tons Disposed to Date * Average Tons per Year Volume Used Volume Constructed Total Permitted Volume * Compaction Density * Remaining Volume for Future Construction * Remaining Permitted Volume * Approximate Constructed Remaining in Tons * Approximate Constructed Remaining in Years * Remaining Constructed in Fiscal Year Tons * Approximate Total Permitted Volume Remaining in Tons * Approximate Total Permitted	fill 7/1/1993 6/3/2022 28.9 46,726.98 1,196,060.00 41,353.74 2,635,272 2,539,000 4,437,700 0.45 -96,272 1,802,428 -43,694.6 -1.1 -0.9	Total Tons II * Average Volution Total Period * Remaining Volution * Remaining Period * Approximate * Approximate Volume Reference Approximate * Approximate * Approximate Volume Reference Approximate * Approximate * Approximate * Approximate Volume Reference Approximate	open Date Survey Date Years Open Fiscal Year Tons Disposed to Date ge Tons per Year Volume Used Imme Constructed ermitted Volume Constructed ermitted Volume ate Constructed emaining in Tons ate Constructed maining in Years structed in Fiscal Year Tons Total Permitted	Open 5/1/1992 5/20/2022 30.1 43,415.83 93,280.00 3,104.09 202,839 1,795,525 4,945,525 0.46 1,592,686 4,742,686 732,431.9 236.0	Total Tons II * Avera Volu Total Pe * Con * Remaining Pe * Approxim Re * Approxim Re * Remaining Cons * Approximate Volume Re * Approximate Volume Re * Approximate Volume Re * Approximate	lenburg County La Open Date Survey Date Years Open Fiscal Year Tons Disposed to Date ge Tons per Year Volume Used Impaction Density Interest Constructed emitted Volume Construction ermitted Volume ate Constructed emaining in Tons ate Constructed maining in Years structed in Fiscal Year Tons Total Permitted	14/1/2000 3/4/2022 21.9 140,952.33 2,431,912.00 110,934.91 4,548,733 5,346,500 20,724,550 0.53 797,767 16,175,817 426,514.2 3.8
Lincoln S503-MSWLF-1 Lincoln County Land Open Date Survey Date Years Open Fiscal Year Tons Total Tons Disposed to Date * Average Tons per Year Volume Used Volume Constructed Total Permitted Volume * Compaction Density * Remaining Volume for Future Construction * Remaining Permitted Volume * Approximate Constructed Remaining in Tons * Approximate Constructed Remaining in Years * Remaining Constructed in Fiscal Year Tons * Approximate Total Permitted Volume Remaining in Tons	fill 7/1/1993 6/3/2022 28.9 46,726.98 1,196,060.00 41,353.74 2,635,272 2,539,000 4,437,700 0.45 -96,272 1,802,428 -43,694.6 -1.1 -0.9 818,061	Total Tons D * Average Volume Re * Remaining Vo * Remaining Po * Approximate Volume Re	open Date Survey Date Years Open Fiscal Year Tons Disposed to Date ge Tons per Year Volume Used Imme Constructed ermitted Volume Constructed ermitted Volume ate Constructed emaining in Tons ate Constructed maining in Years structed in Fiscal Year Tons Total Permitted emaining in Tons	Open 5/1/1992 5/20/2022 30.1 43,415.83 93,280.00 3,104.09 202,839 1,795,525 4,945,525 0.46 1,592,686 4,742,686 732,431.9 236.0 16.9 2,181,029	Total Tons I * Avera Volu Total Pe * Con * Remaining Pe * Approxim Re * Approxim Re * Remaining Cons * Approximate Volume Re * Approximate Volume Re * Approximate Volume Re	lenburg County La Open Date Survey Date Years Open Fiscal Year Tons Disposed to Date ge Tons per Year Volume Used Impaction Density Interest of the Constructed emitted Volume Construction ermitted Volume ate Constructed emaining in Tons ate Constructed emaining in Years structed in Fiscal Year Tons Total Permitted emaining in Tons	ndfill 4/1/2000 3/4/2022 21.9 140,952.33 2,431,912.00 110,934.91 4,548,733 5,346,500 20,724,550 0.53 797,767 16,175,817 426,514.2 3.8 3.0 8,648,158

				Montgomery 6204-MSWLF-1
New Hanover County Landfill Camp Lejeune MSW Landfill				Uwharrie Env. Reg. La
			12/11/1995	Open Date
			12/9/2021	Survey Date
		,	26.0	Years Open
99.13 Fiscal Year Tons 374,354.72 Fiscal Year Tons 18,8	374,354.72	Fiscal Year Tons	558,099.13	Fiscal Year Tons
963.00 Total Tons Disposed to Date 1,777,704.00 Total Tons Disposed to Date 910,8	1,777,704.00	Total Tons Disposed to Date	16,192,963.00	Total Tons Disposed to Date
4.66 * Average Tons per Year 536,616.85 * Average Tons per Year 37,2	536,616.85	* Average Tons per Year	622,904.66	* Average Tons per Year
2,541 Volume Used 2,077,418 Volume Used 59,	2,077,418	Volume Used	19,252,541	Volume Used
5,000 Volume Constructed 2,922,716 Volume Constructed 3,15	2,922,716	Volume Constructed	21,305,000	Volume Constructed
5,000 Total Permitted Volume 15,779,090 Total Permitted Volume 4,08	15,779,090	Total Permitted Volume	33,785,000	Total Permitted Volume
4 * Compaction Density 0.86 * Compaction Density 15	0.86	* Compaction Density	0.84	 Compaction Density
.459 * Remaining Volume for Future 845,298 * Remaining Volume for Future 3,09	845,298	* Remaining Volume for Future	2,052,459	* Remaining Volume for Future
Construction Construction				Construction
2,459 * Remaining Permitted Volume 13,701,672 * Remaining Permitted Volume 4,02	13,701,672	* Remaining Permitted Volume	14,532,459	* Remaining Permitted Volume
Remaining in Tons Remaining in Tons		* *	1,726,286.0	* Approximate Constructed Remaining in Tons
8 * Approximate Constructed 1.3 * Approximate Constructed 1,2 Remaining in Years Remaining in Years	1.3	• •	2.8	 Approximate Constructed Remaining in Years
* Remaining Constructed in Fiscal Year Tons * Remaining Constructed in Fiscal Year Tons * Remaining Constructed in Fiscal Year Tons	1.9		3.1	* Remaining Constructed in Fiscal Year Tons
2,988 * Approximate Total Permitted 11,724,899 * Approximate Total Permitted 61,60 Volume Remaining in Tons	11,724,899		12,222,988	* Approximate Total Permitted Volume Remaining in Tons
	21.8	* Approximate Total Permitted	19.6	* Approximate Total Permitted Volume Remaining in Years
	31.3	* Approximate Total Tonnage	21.9	* Approximate Total Tonnage Remaining in Fiscal Year Tons
	997 MSW		997 MSW	Onslow 6709-MSWLF-1
Upper Piedmont Regional Landfill Great Oak Landfill				Onslow County Subtitle D
			1/1/1998	Open Date
			5/6/2022	Survey Date
			24.3	Years Open
			173,494.33	Fiscal Year Tons
	5,644,971.00	Total Tons Disposed to Date	3,039,885.00	Total Tons Disposed to Date
	3,044,371.00	Total Tolls Disposed to Date	3,033,003.00	Total Tolls Disposed to Date
	231 535 73	* Average Tons per Vear	174 881 17	* Average Tons ner Vear
31.12 * Average Tons per Year 231,535.73 * Average Tons per Year 533,0			124,881.12	* Average Tons per Year
** Average Tons per Year 231,535.73 * Average Tons per Year 533,0 ,890 Volume Used 7,025,477 Volume Used 3,79	7,025,477	Volume Used	4,305,890	Volume Used
81.12 * Average Tons per Year 231,535.73 * Average Tons per Year 533,0 ,890 Volume Used 7,025,477 Volume Used 3,79 ,780 Volume Constructed 11,340,000 Volume Constructed 7,16	7,025,477 11,340,000	Volume Used Volume Constructed	4,305,890 4,792,780	Volume Used Volume Constructed
81.12 * Average Tons per Year 231,535.73 * Average Tons per Year 533,0 ,890 Volume Used 7,025,477 Volume Used 3,790 ,780 Volume Constructed 11,340,000 Volume Constructed 7,160 ,630 Total Permitted Volume 17,400,000 Total Permitted Volume 38,41	7,025,477 11,340,000 17,400,000	Volume Used Volume Constructed Total Permitted Volume	4,305,890 4,792,780 9,925,630	Volume Used Volume Constructed Total Permitted Volume
81.12 * Average Tons per Year 231,535.73 * Average Tons per Year 533,0 ,890 Volume Used 7,025,477 Volume Used 3,79 ,780 Volume Constructed 11,340,000 Volume Constructed 7,16 ,630 Total Permitted Volume 17,400,000 Total Permitted Volume 38,41 11 * Compaction Density 0.80 * Compaction Density 0.	7,025,477 11,340,000 17,400,000 0.80	Volume Used Volume Constructed Total Permitted Volume * Compaction Density	4,305,890 4,792,780 9,925,630 0.71	Volume Used Volume Constructed Total Permitted Volume * Compaction Density
81.12 * Average Tons per Year 231,535.73 * Average Tons per Year 533,0 ,890 Volume Used 7,025,477 Volume Used 3,79 ,780 Volume Constructed 11,340,000 Volume Constructed 7,16 ,630 Total Permitted Volume 17,400,000 Total Permitted Volume 38,41 11 * Compaction Density 0.80 * Compaction Density 0.80 890 * Remaining Volume for Future 4,314,523 * Remaining Volume for Future 3,36	7,025,477 11,340,000 17,400,000 0.80	Volume Used Volume Constructed Total Permitted Volume * Compaction Density * Remaining Volume for Future	4,305,890 4,792,780 9,925,630	Volume Used Volume Constructed Total Permitted Volume
**Note	7,025,477 11,340,000 17,400,000 0.80 4,314,523	Volume Used Volume Constructed Total Permitted Volume * Compaction Density * Remaining Volume for Future Construction	4,305,890 4,792,780 9,925,630 0.71	Volume Used Volume Constructed Total Permitted Volume * Compaction Density * Remaining Volume for Future
**Nerage Tons per Year 231,535.73 **Average Tons per Year 533,0	7,025,477 11,340,000 17,400,000 0.80 4,314,523 10,374,523	Volume Used Volume Constructed Total Permitted Volume * Compaction Density * Remaining Volume for Future Construction * Remaining Permitted Volume * Approximate Constructed	4,305,890 4,792,780 9,925,630 0.71 486,890	Volume Used Volume Constructed Total Permitted Volume * Compaction Density * Remaining Volume for Future Construction
**Note *	7,025,477 11,340,000 17,400,000 0.80 4,314,523 10,374,523 3,466,719.4	Volume Used Volume Constructed Total Permitted Volume * Compaction Density * Remaining Volume for Future Construction * Remaining Permitted Volume * Approximate Constructed Remaining in Tons * Approximate Constructed	4,305,890 4,792,780 9,925,630 0.71 486,890 5,619,740	Volume Used Volume Constructed Total Permitted Volume * Compaction Density * Remaining Volume for Future Construction * Remaining Permitted Volume * Approximate Constructed
**Average Tons per Year 231,535.73 **Average Tons per Year 533,0 890	7,025,477 11,340,000 17,400,000 0.80 4,314,523 10,374,523 3,466,719.4	Volume Used Volume Constructed Total Permitted Volume * Compaction Density * Remaining Volume for Future Construction * Remaining Permitted Volume * Approximate Constructed Remaining in Tons * Approximate Constructed Remaining in Years * Remaining Constructed in Fiscal	4,305,890 4,792,780 9,925,630 0.71 486,890 5,619,740 343,736.0	Volume Used Volume Constructed Total Permitted Volume * Compaction Density * Remaining Volume for Future Construction * Remaining Permitted Volume * Approximate Constructed Remaining in Tons * Approximate Constructed
**Nerage Tons per Year 231,535.73 **Average Tons per Year 533,0 **Remaining in Tons Permitted Volume 10,374,523 **Remaining in Years Paparoximate Constructed Remaining in Years Paparoximate Total Permitted Vermitted Volume 34,431 **Approximate Total Permitted Volume 34,335,930 **Approximate Total Permitted Vermitted Ve	7,025,477 11,340,000 17,400,000 0.80 4,314,523 10,374,523 3,466,719.4 15.0	Volume Used Volume Constructed Total Permitted Volume * Compaction Density * Remaining Volume for Future Construction * Remaining Permitted Volume * Approximate Constructed Remaining in Tons * Approximate Constructed Remaining in Years * Remaining Constructed in Fiscal Year Tons * Approximate Total Permitted	4,305,890 4,792,780 9,925,630 0.71 486,890 5,619,740 343,736.0	Volume Used Volume Constructed Total Permitted Volume * Compaction Density * Remaining Volume for Future Construction * Remaining Permitted Volume * Approximate Constructed Remaining in Tons * Approximate Constructed Remaining in Years * Remaining Constructed in Fiscal Year Tons * Approximate Total Permitted
**Nerage Tons per Year 231,535.73 **Average Tons per Year 533,0 **Remaining Permitted Volume 10,374,523 **Remaining in Tons **Approximate Constructed Remaining in Years **Approximate Total Permitted Volume 15.0 **Approximate Total Permitted Volume 25.35.0 **Remaining Constructed Remaining in Tons **Approximate Total Permitted Volume 25.35.0 **Remaining Constructed Remaining in Tons **Approximate Total Permitted Volume 25.35.0 **Approximate Total Permitted Volume Remaining in Tons Volume Remaining In To	7,025,477 11,340,000 17,400,000 0.80 4,314,523 10,374,523 3,466,719.4 15.0 10.0	Volume Used Volume Constructed Total Permitted Volume * Compaction Density * Remaining Volume for Future Construction * Remaining Permitted Volume * Approximate Constructed Remaining in Tons * Approximate Constructed Remaining in Years * Remaining Constructed in Fiscal Year Tons * Approximate Total Permitted Volume Remaining in Tons * Approximate Total Permitted	4,305,890 4,792,780 9,925,630 0.71 486,890 5,619,740 343,736.0 2.8	Volume Used Volume Constructed Total Permitted Volume * Compaction Density * Remaining Volume for Future Construction * Remaining Permitted Volume * Approximate Constructed Remaining in Tons * Approximate Constructed Remaining in Years * Remaining Constructed in Fiscal Year Tons

Robeson 7803-MSWLF-1					
	.997 MSW	Rockingham 7904-MSWLF-19	995 MSW	Rowan 8003-MSWLF-19	88 MSW
Robeson County Lan	dfill	Rockingham County La	ndfill	Rowan County Landf	ill
Open Date	1/1/1998	Open Date	5/5/1995	Open Date	12/1/1989
Survey Date	5/31/2022	Survey Date	5/18/2022	Survey Date	5/23/2022
Years Open	24.4	Years Open	27.0	Years Open	32.5
Fiscal Year Tons	127,341.21	Fiscal Year Tons	110,263.86	Fiscal Year Tons	185,316.81
Total Tons Disposed to Date	2,146,387.00	Total Tons Disposed to Date	2,199,159.00	Total Tons Disposed to Date	194,944.00
* Average Tons per Year	87,928.20	* Average Tons per Year	81,341.05	* Average Tons per Year	6,003.14
Volume Used	2,941,721	Volume Used	3,953,270	Volume Used	5,162,987
Volume Constructed	4,421,333	Volume Constructed	8,930,717	Volume Constructed	5,437,000
Total Permitted Volume	6,124,298	Total Permitted Volume	8,930,717	Total Permitted Volume	15,071,000
* Compaction Density	0.73	* Compaction Density	0.56	* Compaction Density	0.04
* Remaining Volume for Future	1,479,612	* Remaining Volume for Future	4,977,447	* Remaining Volume for Future	274,013
Construction		Construction		Construction	
 Remaining Permitted Volume 	3,182,577	* Remaining Permitted Volume	4,977,447	* Remaining Permitted Volume	9,908,013
* Approximate Constructed Remaining in Tons	1,079,578.9	* Approximate Constructed Remaining in Tons	2,768,897.0	* Approximate Constructed Remaining in Tons	10,346.2
* Approximate Constructed Remaining in Years	12.3	* Approximate Constructed Remaining in Years	34.0	* Approximate Constructed Remaining in Years	1.7
Remaining Constructed in Fiscal Year Tons	8.5	* Remaining Constructed in Fiscal Year Tons	25.1	* Remaining Constructed in Fiscal Year Tons	0.1
* Approximate Total Permitted	2,322,124	* Approximate Total Permitted	2,768,897	* Approximate Total Permitted	374,107
Volume Remaining in Tons		Volume Remaining in Tons		Volume Remaining in Tons	
* Approximate Total Permitted Volume Remaining in Years	26.4	* Approximate Total Permitted Volume Remaining in Years	34.0	* Approximate Total Permitted Volume Remaining in Years	62.3
* Approximate Total Tonnage Remaining in Fiscal Year Tons	18.2	 Approximate Total Tonnage Remaining in Fiscal Year Tons 	25.1	 Approximate Total Tonnage Remaining in Fiscal Year Tons 	2.0
Sampson 8202-MSWLF-2	000 MSW	Stanly 8401-MSWLF-19	999 MSW	Surry 8606-MSWLF-19	998 MSW
Sampson County Dispos	sal, LLC	Albemarle, City of Lan	dfill	Surry County MSWL	F
Open Date	2/22/1999	Open Date	5/20/1999	Open Date	12/1/1998
Survey Date	1/6/2022	Survey Date	6/17/2022	Survey Date	7/12/2022
Years Open	22.9	Years Open	23.1	Years Open	
Fiscal Year Tons	1 052 200 40				23.6
	1,853,380.48	Fiscal Year Tons	54,007.41	Fiscal Year Tons	23.6 65,631.52
Total Tons Disposed to Date	1,853,380.48 25,483,526.00	Fiscal Year Tons Total Tons Disposed to Date	54,007.41 1,096,826.00	Fiscal Year Tons Total Tons Disposed to Date	
Total Tons Disposed to Date * Average Tons per Year					65,631.52
	25,483,526.00	Total Tons Disposed to Date	1,096,826.00	Total Tons Disposed to Date	65,631.52 1,462,927.00
* Average Tons per Year	25,483,526.00 1,114,179.78	Total Tons Disposed to Date * Average Tons per Year	1,096,826.00 47,528.26	Total Tons Disposed to Date * Average Tons per Year	65,631.52 1,462,927.00 61,958.96
* Average Tons per Year Volume Used	25,483,526.00 1,114,179.78 28,122,913	Total Tons Disposed to Date * Average Tons per Year Volume Used	1,096,826.00 47,528.26 1,866,267	Total Tons Disposed to Date * Average Tons per Year Volume Used	65,631.52 1,462,927.00 61,958.96 2,667,686
* Average Tons per Year Volume Used Volume Constructed Total Permitted Volume	25,483,526.00 1,114,179.78 28,122,913 39,266,951	* Average Tons per Year Volume Used Volume Constructed	1,096,826.00 47,528.26 1,866,267 2,740,403	* Average Tons per Year Volume Used Volume Constructed	65,631.52 1,462,927.00 61,958.96 2,667,686 5,932,026
* Average Tons per Year Volume Used Volume Constructed	25,483,526.00 1,114,179.78 28,122,913 39,266,951 56,600,000	* Average Tons per Year Volume Used Volume Constructed Total Permitted Volume	1,096,826.00 47,528.26 1,866,267 2,740,403 4,970,842	* Average Tons per Year * Average Tons per Year Volume Used Volume Constructed Total Permitted Volume * Compaction Density * Remaining Volume for Future	65,631.52 1,462,927.00 61,958.96 2,667,686 5,932,026 5,932,026
* Average Tons per Year Volume Used Volume Constructed Total Permitted Volume * Compaction Density * Remaining Volume for Future	25,483,526.00 1,114,179.78 28,122,913 39,266,951 56,600,000 0.91	* Average Tons per Year * Average Tons per Year Volume Used Volume Constructed Total Permitted Volume * Compaction Density * Remaining Volume for Future	1,096,826.00 47,528.26 1,866,267 2,740,403 4,970,842 0.59	* Average Tons per Year Volume Used Volume Constructed Total Permitted Volume * Compaction Density	65,631.52 1,462,927.00 61,958.96 2,667,686 5,932,026 5,932,026 0.55
* Average Tons per Year Volume Used Volume Constructed Total Permitted Volume * Compaction Density * Remaining Volume for Future Construction	25,483,526.00 1,114,179.78 28,122,913 39,266,951 56,600,000 0.91 11,144,038	* Average Tons per Year * Average Tons per Year Volume Used Volume Constructed Total Permitted Volume * Compaction Density * Remaining Volume for Future Construction	1,096,826.00 47,528.26 1,866,267 2,740,403 4,970,842 0.59 874,136	* Average Tons per Year * Average Tons per Year Volume Used Volume Constructed Total Permitted Volume * Compaction Density * Remaining Volume for Future Construction	65,631.52 1,462,927.00 61,958.96 2,667,686 5,932,026 5,932,026 0.55 3,264,340
* Average Tons per Year Volume Used Volume Constructed Total Permitted Volume * Compaction Density * Remaining Volume for Future Construction * Remaining Permitted Volume * Approximate Constructed	25,483,526.00 1,114,179.78 28,122,913 39,266,951 56,600,000 0.91 11,144,038 28,477,087	* Average Tons per Year Volume Used Volume Constructed Total Permitted Volume * Compaction Density * Remaining Volume for Future Construction * Remaining Permitted Volume * Approximate Constructed	1,096,826.00 47,528.26 1,866,267 2,740,403 4,970,842 0.59 874,136 3,104,575	* Average Tons per Year Volume Used Volume Constructed Total Permitted Volume * Compaction Density * Remaining Volume for Future Construction * Remaining Permitted Volume * Approximate Constructed	65,631.52 1,462,927.00 61,958.96 2,667,686 5,932,026 5,932,026 0.55 3,264,340
* Average Tons per Year Volume Used Volume Constructed Total Permitted Volume * Compaction Density * Remaining Volume for Future Construction * Remaining Permitted Volume * Approximate Constructed Remaining in Tons * Approximate Constructed Remaining in Years Remaining Constructed in Fiscal	25,483,526.00 1,114,179.78 28,122,913 39,266,951 56,600,000 0.91 11,144,038 28,477,087 10,098,149.6	* Average Tons per Year Volume Used Volume Constructed Total Permitted Volume * Compaction Density * Remaining Volume for Future Construction * Remaining Permitted Volume * Approximate Constructed Remaining in Tons * Approximate Constructed	1,096,826.00 47,528.26 1,866,267 2,740,403 4,970,842 0.59 874,136 3,104,575 513,739.5	* Average Tons per Year Volume Used Volume Constructed Total Permitted Volume * Compaction Density * Remaining Volume for Future Construction * Remaining Permitted Volume * Approximate Constructed Remaining in Tons * Approximate Constructed Remaining in Years * Remaining Constructed in Fiscal	65,631.52 1,462,927.00 61,958.96 2,667,686 5,932,026 0.55 3,264,340 3,264,340 1,790,124.9
* Average Tons per Year Volume Used Volume Constructed Total Permitted Volume * Compaction Density * Remaining Volume for Future Construction * Remaining Permitted Volume * Approximate Constructed Remaining in Tons * Approximate Constructed Remaining in Years Remaining Constructed in Fiscal Year Tons * Approximate Total Permitted	25,483,526.00 1,114,179.78 28,122,913 39,266,951 56,600,000 0.91 11,144,038 28,477,087 10,098,149.6 9.1	* Average Tons per Year Volume Used Volume Constructed Total Permitted Volume * Compaction Density * Remaining Volume for Future Construction * Remaining Permitted Volume * Approximate Constructed Remaining in Tons * Approximate Constructed Remaining in Years * Remaining Constructed in Fiscal Year Tons * Approximate Total Permitted	1,096,826.00 47,528.26 1,866,267 2,740,403 4,970,842 0.59 874,136 3,104,575 513,739.5	Total Tons Disposed to Date * Average Tons per Year Volume Used Volume Constructed Total Permitted Volume * Compaction Density * Remaining Volume for Future Construction * Remaining Permitted Volume * Approximate Constructed Remaining in Tons * Approximate Constructed Remaining in Years * Remaining Constructed in Fiscal Year Tons * Approximate Total Permitted	65,631.52 1,462,927.00 61,958.96 2,667,686 5,932,026 0.55 3,264,340 3,264,340 1,790,124.9
* Average Tons per Year Volume Used Volume Constructed Total Permitted Volume * Compaction Density * Remaining Volume for Future Construction * Remaining Permitted Volume * Approximate Constructed Remaining in Tons * Approximate Constructed Remaining in Years * Remaining Constructed in Fiscal Year Tons * Approximate Total Permitted Volume Remaining in Tons * Approximate Total Permitted	25,483,526.00 1,114,179.78 28,122,913 39,266,951 56,600,000 0.91 11,144,038 28,477,087 10,098,149.6 9.1 5.4	* Average Tons per Year Volume Used Volume Constructed Total Permitted Volume * Compaction Density * Remaining Volume for Future Construction * Remaining Permitted Volume * Approximate Constructed Remaining in Tons * Approximate Constructed Remaining in Years * Remaining Constructed in Fiscal Year Tons * Approximate Total Permitted Volume Remaining in Tons * Approximate Total Permitted	1,096,826.00 47,528.26 1,866,267 2,740,403 4,970,842 0.59 874,136 3,104,575 513,739.5 10.8	* Average Tons per Year Volume Used Volume Constructed Total Permitted Volume * Compaction Density * Remaining Volume for Future Construction * Remaining Permitted Volume * Approximate Constructed Remaining in Tons * Approximate Constructed Remaining in Years * Remaining Constructed in Fiscal Year Tons * Approximate Total Permitted Volume Remaining in Tons * Approximate Total Permitted	65,631.52 1,462,927.00 61,958.96 2,667,686 5,932,026 0.55 3,264,340 1,790,124.9 28.9
* Average Tons per Year Volume Used Volume Constructed Total Permitted Volume * Compaction Density * Remaining Volume for Future Construction * Remaining Permitted Volume * Approximate Constructed Remaining in Tons * Approximate Constructed Remaining in Years Remaining Constructed in Fiscal Year Tons * Approximate Total Permitted Volume Remaining in Tons	25,483,526.00 1,114,179.78 28,122,913 39,266,951 56,600,000 0.91 11,144,038 28,477,087 10,098,149.6 9.1 5.4 25,804,460	* Average Tons per Year Volume Used Volume Constructed Total Permitted Volume * Compaction Density * Remaining Volume for Future Construction * Remaining Permitted Volume * Approximate Constructed Remaining in Tons * Approximate Constructed Remaining in Years * Remaining Constructed in Fiscal Year Tons * Approximate Total Permitted Volume Remaining in Tons	1,096,826.00 47,528.26 1,866,267 2,740,403 4,970,842 0.59 874,136 3,104,575 513,739.5 10.8 9.5	Total Tons Disposed to Date * Average Tons per Year Volume Used Volume Constructed Total Permitted Volume * Compaction Density * Remaining Volume for Future Construction * Remaining Permitted Volume * Approximate Constructed Remaining in Tons * Approximate Constructed Remaining in Years * Remaining Constructed in Fiscal Year Tons * Approximate Total Permitted Volume Remaining in Tons	65,631.52 1,462,927.00 61,958.96 2,667,686 5,932,026 0.55 3,264,340 1,790,124.9 28.9 27.3

Transylvania 8807-MSWLF-1	1990 MSW	Wake 9222-MSWLF-2	008 MSW	Wayne 9606-MSWLF-19	998 MSW
Transylvania County L		Wake County South Wake		Wayne County Land	
Open Date	6/13/1990	Open Date	2/7/2008	Open Date	1/26/1998
Survey Date	6/13/2022	Survey Date	7/17/2022	Survey Date	6/15/2022
Years Open	32.0	Years Open	14.4	Years Open	24.4
Fiscal Year Tons	33,258.20	Fiscal Year Tons	545,071.16	Fiscal Year Tons	97,561.34
Total Tons Disposed to Date	685,354.00	Total Tons Disposed to Date	6,541,833.00	Total Tons Disposed to Date	1,947,775.00
* Average Tons per Year	21,417.31	* Average Tons per Year	453,053.57	* Average Tons per Year	79,881.52
Volume Used	1,229,141	Volume Used	9,334,730	Volume Used	2,796,753
Volume Constructed	1,387,090	Volume Constructed	9,450,739	Volume Constructed	3,371,831
Total Permitted Volume	1,387,090	Total Permitted Volume	31,075,212	Total Permitted Volume	5,365,695
* Compaction Density	0.56	* Compaction Density	0.70	* Compaction Density	0.70
* Remaining Volume for Future Construction	157,949	* Remaining Volume for Future Construction	116,009	* Remaining Volume for Future Construction	575,078
* Remaining Permitted Volume	157,949	* Remaining Permitted Volume	21,740,482	* Remaining Permitted Volume	2,568,942
* Approximate Constructed Remaining in Tons	88,070.4	* Approximate Constructed Remaining in Tons	81,299.8	* Approximate Constructed Remaining in Tons	400,508.2
 Approximate Constructed Remaining in Years 	4.1	* Approximate Constructed Remaining in Years	0.2	* Approximate Constructed Remaining in Years	5.0
Remaining Constructed in Fiscal Year Tons	2.6	* Remaining Constructed in Fiscal Year Tons	0.1	* Remaining Constructed in Fiscal Year Tons	4.1
* Approximate Total Permitted	88,070	* Approximate Total Permitted	15,235,856	* Approximate Total Permitted	1,789,118
Volume Remaining in Tons	,	Volume Remaining in Tons	,,	Volume Remaining in Tons	-,,
* Approximate Total Permitted	4.1	* Approximate Total Permitted	33.6	* Approximate Total Permitted	22.4
Volume Remaining in Years		Volume Remaining in Years		Volume Remaining in Years	
* Approximate Total Tonnage	2.6	* Approximate Total Tonnage	28.0	* Approximate Total Tonnage	18.3
Remaining in Fiscal Year Tons Wilkes 9704-MSWLF-1	1993 MSW	Remaining in Fiscal Year Tons		Remaining in Fiscal Year Tons	
Wilkes County MSV					
Open Date	10/7/1993	-			
Survey Date	3/21/2022	-			
Years Open	28.5				
Fiscal Year Tons	67,295.84	-			
Total Tons Disposed to Date	1,515,999.00	-			
* Average Tons per Year	53,283.16	-			
Volume Used	3,206,270	-			
Volume Constructed	3,726,224				
Total Permitted Volume	4,629,502				
* Compaction Density	0.47				
* Remaining Volume for Future Construction	519,954				
* Remaining Permitted Volume	1,423,232				
		-			

* Approximate Constructed

* Approximate Constructed Remaining in Years

* Remaining Constructed in Fiscal

* Approximate Total Permitted Volume Remaining in Tons * Approximate Total Permitted

Volume Remaining in Years

* Approximate Total Tonnage
Remaining in Fiscal Year Tons

Remaining in Tons

245,846.3

4.6

3.7

672,937

12.6

10.0

Calculated Values:

Average Tons = (Total Tons Received) / (Years Open) Compaction Density = (Total Tons) / (Volume Used)

Number of Reports:

100

The data for these calculations are collected from Annual Facility

waste stream characteristics or

growth.

Reports.

The calculations are based on historic tonnage and compaction density data. The approximations may be affected by changes in operations,

Remaining Volume for Future Construction = (Volume Constructed) - (Volume Used)

Remaining Permitted Volume = (Volume Overall) - (Volume Used)

Approximate Constructed Remaining in Tons = (Volume Cosntructed Remaining) x (Compaction Density) Approximate Constructed Remaining in Years = (Volume Constructed Remaining in Tons) / (Average Tons)

Remaining Constructed in Fiscal Year Tons = (Volume Constructed Remaining in Tons) / (Fiscal Year Tons)

Approximate Total Permitted Volume Remaining in Tons = (Volume Overall Remaining) x (Comp.

Approximate Total Permitted Volume Remaining in Years = (Volume Overall Remaining in Tons) / (Average Tons)

Approximate Total Tonnage Remaining in Fiscal Year Tons = (Volume Overall Remaining in Tons) / (Fiscal Year Tons)

G. Public and Private Construction and Demolition Disposal, FY 2021-2022

		Tons						
Permit #	Facility	2021-2022	2020-2021	2019-2020	2018-2019	2017-2018		
0104-CDLF-1993	Austin Quarter C&D Unit					3,422		
0105-CDLF-1998	Cobles C&D Landfill	11,292	14,556	17,412	19,487	12,411		
0201-CDLF-1997	Alexander County CDLF	4,416	4,032	4,960	3,205	1,336		
0603-CDLF-1996	Avery County C&D Landfill	34	4,480	4,194	2,991	4,261		
1007-CDLF-1997	Brunswick County CDLF	16,689	18,967	17,007	25,840	14,450		
1107-CDLF-1998	Buncombe County C&D Unit	90,867	47,121	37,232	33,760	43,569		
1203-CDLF-2014	Burke County Johns River Waste Management	7,360	8,005	8,629	9,071	7,804		
1302-CDLF-2006	Cabarrus County CDLF	15,550	17,968	21,089	19,804	16,845		
1306-CDLF-2000	Highway 49 C&D Landfill & Recycling Greenway Waste	147,778	139,872	114,958	114,348	98,166		
1803-CDLF-	Blackburn Resource Recovery C&D Facility	49,399	51,808	46,920	37,075	33,858		
2301-CDLF-1997	Cleveland County CDLF	72,772	56,182	53,191	102,902	62,934		
2601-CDLF-1997	Cumberland County C&D Unit	41,413	44,394	52,066	61,291	39,193		
2803-CDLF-1995	Dare County C&D Landfill	17,846	13,127	12,345	13,464	11,491		
3301-CDLF-1997	Edgecombe County CDLF	14,556	13,946	12,671	9,863	9,111		
3412-CDLF-1995	Winston-Salem, City of Old Salisbury Road CDLF	26,626	48,733	54,269	57,938	38,646		
3606-CDLF-1995	Gaston County C&D Landfill	85,757	91,753	78,902	76,965	71,645		
4002-CDLF-1997	Greene County CDLF	1,829	2,112	2,005	3,388	1,159		
4103-CDLF-1998	Greensboro, City of White Street Landfill	50,733	66,938	46,391	44,980	39,617		
4116-CDLF-2012	WI High Point Landfill, LLC	75,807	54,350	45,776	51,118	32,827		
4117-CDLF-2008	A-I Sandrock C&D Landfill	104,313	109,411	94,394	108,030	85,471		
4204-CDLF-1998	Halifax County Landfill				4,986	5,828		
4204-CDLF-2013	Halifax County Landfill	4,537	8	8				
4302-CDLF-1998	Harnett County CDLF				19,621	23,368		
4302-CDLF-2018	Harnett County Dunn-Erwin C&D Landfill	30,984	23,241	19,532				
4303-CDLF-1997	Harnett Co. Anderson Creek C&D Landfill	16,958	13,166	15,267	13,856	7,085		
5103-CDLF-	Johnston County C&D Landfill		17,066	77,208	53,949	46,846		
5203-CDLF-2013	The Maysville Construction and Demolition Landfill	68,151	20,543	49,452	108,229	2,964		
5403-CDLF-1997	Lenoir County CDLF	29,293	0	13,340	9,804	8,631		
5503-CDLF-1999	Lincoln County C&D Unit		0		8,674	7,628		

		I ons								
Permit #	Facility	2021-2022	2020-2021	2019-2020	2018-2019	2017-2018				
0104-CDLF-1993	Austin Quarter C&D Unit					3,422				
0105-CDLF-1998	Cobles C&D Landfill	11,292	14,556	17,412	19,487	12,411				
0201-CDLF-1997	Alexander County CDLF	4,416	4,032	4,960	3,205	1,336				
0603-CDLF-1996	Avery County C&D Landfill	34	4,480	4,194	2,991	4,261				
1007-CDLF-1997	Brunswick County CDLF	16,689	18,967	17,007	25,840	14,450				
1107-CDLF-1998	Buncombe County C&D Unit	90,867	47,121	37,232	33,760	43,569				
1203-CDLF-2014	Burke County Johns River Waste Management	7,360	8,005	8,629	9,071	7,804				
1302-CDLF-2006	Cabarrus County CDLF	15,550	17,968	21,089	19,804	16,845				
1306-CDLF-2000	Highway 49 C&D Landfill & Recycling Greenway Waste	147,778	139,872	114,958	114,348	98,166				
1803-CDLF-	Blackburn Resource Recovery C&D Facility	49,399	51,808	46,920	37,075	33,858				
2301-CDLF-1997	Cleveland County CDLF	72,772	56,182	53,191	102,902	62,934				
2601-CDLF-1997	Cumberland County C&D Unit	41,413	44,394	52,066	61,291	39,193				
2803-CDLF-1995	Dare County C&D Landfill	17,846	13,127	12,345	13,464	11,491				
3301-CDLF-1997	Edgecombe County CDLF	14,556	13,946	12,671	9,863	9,111				
3412-CDLF-1995	Winston-Salem, City of Old Salisbury Road CDLF	26,626	48,733	54,269	57,938	38,646				
3606-CDLF-1995	Gaston County C&D Landfill	85,757	91,753	78,902	76,965	71,645				
4002-CDLF-1997	Greene County CDLF	1,829	2,112	2,005	3,388	1,159				
4103-CDLF-1998	Greensboro, City of White Street Landfill	50,733	66,938	46,391	44,980	39,617				
4116-CDLF-2012	WI High Point Landfill, LLC	75,807	54,350	45,776	51,118	32,827				
4117-CDLF-2008	A-I Sandrock C&D Landfill	104,313	109,411	94,394	108,030	85,471				
4204-CDLF-1998	Halifax County Landfill				4,986	5,828				
4204-CDLF-2013	Halifax County Landfill	4,537	8	8						
4302-CDLF-1998	Harnett County CDLF				19,621	23,368				
4302-CDLF-2018	Harnett County Dunn-Erwin C&D Landfill	30,984	23,241	19,532						
4303-CDLF-1997	Harnett Co. Anderson Creek C&D Landfill	16,958	13,166	15,267	13,856	7,085				
5103-CDLF-	Johnston County C&D Landfill		17,066	77,208	53,949	46,846				
5203-CDLF-2013	The Maysville Construction and Demolition Landfill	68,151	20,543	49,452	108,229	2,964				
5403-CDLF-1997	Lenoir County CDLF	29,293	0	13,340	9,804	8,631				
5503-CDLF-1999	Lincoln County C&D Unit		0		8,674	7,628				

H. County Population, Waste Disposal, Per Capita Rate and Percent Reduction FY 2021-2022

								Per Cap	ita Rate	% Change from
County	Population		W and CD T	Base Year	FY	1991-1992				
	July 2021	1991-1992	2021-2022	2020-2021	2019-2020	2018-2019	2017-2018	1991-1992	2021-2022	2020-2021**
Alamance	174,212	99,302	166,616	153,229	142,462	155,168	125,669	0.91	0.96	5%
Alexander	36,325	25,716	29,270	28,255	27,605	25,056	20,662	0.90	0.81	-10%
Alleghany	11,120	14,131	12,009	11,330	9,936	9,916	9,222	1.45	1.08	-26%
Anson	21,586	14,229	34,965	27,612	26,536	25,559	21,999	0.61	1.62	166%
Ashe	26,701	18,089	25,332	24,648	24,892	22,409	18,768	18.0	0.95	17%
Avery	17,951	11,130	22,726	23,813	19,804	18,093	4,644	0.74	1.27	71%
Beaufort	44,561	41,796	43,649	45,550	61,092	58,135	53,415	0.99	0.98	-1%
Bertie	17,214	17,372	46,540	18,905	32,715	29,328	19,930	0.86	2.70	214%
Bladen	29,402	25,048	66,145	62,486	47,607	59,198	55,944	0.86	2.25	162%
Brunswick	143,550	78,123	196,190	217,430	222,287	225,786	181,602	1.48	1.37	-8%
Buncombe	271,454	159,040	288,611	352,181	303,257	1,027,266	931,478	0.90	1.06	18%
Burke	87,812	78,006	78,703	80,856	80,657	83,980	78,997	1.02	0.90	-12%
Cabarrus	231,230	95,215	294,511	303,333	283,506	290,693	251,046	0.94	1.27	35%
Caldwell	80,820	65,532	95,900	98,540	87,960	88,870	88,945	0.92	1.19	29%
Camden	10,663	1,850	5,125	5,081	4,846	4,235	4,297	0.31	0.48	55%
Carteret	68,284	86,894	131,060	130,709	153,301	197,552	81,995	1.62	1.92	18%
Caswell	22,402	5,136	10,704	9,516	11,210	10,873	6,996	0.25	0.48	91%
Catawba	161,736	151,559	222,495	230,450	220,359	191,110	186,771	1.26	1.38	9%
Chatham	77,420	33,235	110,600	41,523	43,672	42,890	36,500	0.84	1.43	70%
Cherokee	28,964	16,020	18,758	20,852	19,102	21,225	17,941	0.78	0.65	-17%
Chowan	13,707	13,692	18,570	17,889	15,949	14,058	13,177	0.99	1.35	37%
Clay	11,258	4,172	5,989	5,710	4,131	5,676	4,955	0.57	0.53	-7%
Cleveland	100,934	73,138	249,768	219,971	175,539	231,285	166,481	0.86	2.47	188%
Columbus	50,369	45,199	42,655	47,164	42,451	44,977	38,809	0.91	0.85	-7%
Craven	101,988	86,549	152,744	96,941	97,426	143,478	3,340	1.05	1.50	43%
Cumberland	342,082	227,302	378,993	419,958	408,242	378,930	345,190	18.0	1.11	37%

						Per Capi	ita Rate	% Change from		
County	Population		W and CD T	Base Year	FY	1991-1992				
	July 2021	1991-1992	2021-2022	2020-2021	2019-2020	2018-2019	2017-2018	1991-1992	2021-2022	2020-2021**
Currituck	29,602	13,792	15,975	30,034	53,571	7,870	8,791	1.00	0.54	-46%
Dare	37,481	51,300	97,800	99,123	91,920	89,253	87,812	2.23	2.61	17%
Davidson	170,907	139,617	184,657	184,344	164,884	164,457	150,430	1.08	1.08	0%
Davie	43,280	19,348	35,443	37,531	23,474	31,224	21,733	0.68	0.82	20%
Duplin	48,754	33,310	90,522	86,237	68,771	93,995	61,607	0.82	1.86	126%
Durham	327,957	218,972	367,219	524,081	453,449	371,241	301,377	1.17	1.12	-4%
Edgecombe	48,311	71,471	68,729	67,761	68,245	55,994	51,224	1.25	1.42	14%
Forsyth	384,063	304,290	477,857	543,944	486,031	473,887	398,513	1.14	1.24	9%
Franklin	71,220	28,702	73,792	51,532	65,487	46,238	42,531	0.76	1.04	36%
Gaston	232,789	165,100	372,008	362,287	401,402	346,215	298,994	0.93	1.60	72%
Gates	10,393	5,897	8,540	8,852	8,549	7,583	6,076	0.63	0.82	30%
Graham	8,044	4,508	7,225	7,078	7,779	6,544	6,666	0.62	0.90	45%
Granville	61,150	54,548	50,929	64,230	61,052	54,956	54,156	1.39	0.83	-40%
Greene	20,124	7,428	10,304	15,070	10,375	11,203	8,461	0.48	0.51	7%
Guilford	542,451	471,541	806,989	781,197	735,647	709,033	650,240	1.35	1.49	10%
Halifax	48,214	54,907	90,963	87,535	90,302	90,470	68,668	0.98	1.89	93%
Harnett	136,820	69,073	135,004	125,964	108,718	109,074	97,185	1.01	0.99	-2%
Haywood	62,495	57,842	101,343	83,282	71,404	69,022	66,645	1.21	1.62	34%
Henderson	116,710	81,498	38,539	65,086	76,164	118,446	124,581	1.14	0.33	-71%
Hertford	19,803	14,288	56,087	21,435	57,808	20,122	20,653	0.63	2.83	350%
Hoke	53,773	18,331	40,670	39,203	38,834	34,936	28,718	0.80	0.76	-5%
Hyde	4,603	2,762	4,836	4,984	12,239	4,751	5,951	0.50	1.05	110%
Iredell	191,752	114,539	283,614	276,569	264,183	261,912	201,721	1.19	1.48	24%
Jackson	42,613	18,661	37,344	39,597	37,135	41,629	36,735	0.68	0.88	29%
Johnston	226,661	74,169	177,006	215,143	218,138	189,833	155,487	0.88	0.78	-11%
Jones	9,202	4,360	6,424	5,645	4,914	9,322	9,091	0.47	0.70	49%
Lee	64,068	48,341	71,648	105,728	101,108	89,812	77,390	1.16	1.12	-4%
Lenoir	54,851	67,693	54,692	69,332	68,657	60,286	58,876	1.17	1.00	-15%

County	Population		м		Per Capi Base Year	ita Rate FY	% Change from 1991-1992				
County	July 2021	1991-1992	2021-2022	2020-2021	ons Disposed	2018-2019	2017-2018	1991-1992	2021-2022		
Lincoln	89,556	44,442	68,597	75,157	75,097	73,300	60,565	0.87	0.77	-12%	
Macon	37,347	19,738	43,484	40,777	38,116	40,148	40,779	0.82	1.16	42%	
Madison	21,446	11,676	12,827	12,674	12,768	12,974	11,720	0.68	0.60	-12%	
Martin	21,661	30,112	24,366	26,819	21,994	19,319	18,363	1.19	1.12	-5%	
McDowell	44,688	29,180	43,822	46,767	41,655	47,267	44,321	0.82	0.98	20%	
Mecklenburg	1,121,482	677,573	1,765,703	1,639,517	1,712,436	1,587,153	1,435,270	1.29	1.57	22%	
Mitchell	14,933	15,768	14,149	13,247	12,555	12,151	11,490	1.11	0.95	-15%	
Montgomery	25,782	28,873	51,784	49,627	43,443	48,272	54,007	1.23	2.01	63%	
Moore	102,517	74,062	105,338	104,386	105,348	106,895	94,995	1.23	1.03	-16%	
Nash	95,465	84,594	111,341	140,545	135,401	137,194	126,431	1.09	1.17	7%	
New Hanover	229,943	157,647	402,416	413,138	421,188	471,098	306,013	1.28	1.75	37%	
Northampton	17,116	19,528	9,490	14,042	11,011	13,026	13,130	0.94	0.55	-41%	
Onslow	206,530	158,344	335,022	260,934	318,613	255,727	173,084	1.04	1.62	56%	
Orange	148,197	131,067	75,140	96,571	94,842	87,640	83,383	1.36	0.51	-63%	
Pamlico	12,334	8,541	17,302	16,628	16,228	26,308	107,788	0.75	1.40	87%	
Pasquotank	40,629	30,150	52,596	24,468	49,563	46,022	45,268	0.97	1.29	33%	
Pender	62,978	18,188	46,680	45,379	44,975	78,695	14,428	0.60	0.74	24%	
Perquimans	13,251	7,520	6,219	23,344	23,304	6,967	8,256	0.73	0.47	-36%	
Person	39,486	24,249	50,554	52,451	58,182	54,968	52,805	0.80	1.28	60%	
Pitt	172,014	132,896	172,395	193,026	159,551	162,189	138,146	1.21	1.00	-17%	
Polk	19,559	9,327	24,528	22,987	29,598	24,197	23,509	0.63	1.25	99%	
Randolph	145,044	78,663	126,724	125,751	126,533	146,150	119,036	0.73	0.87	20%	
Richmond	42,522	60,752	65,362	67,469	71,785	78,132	68,443	1.35	1.54	14%	
Robeson	116,485	104,700	185,047	181,971	159,954	177,927	138,583	0.99	1.59	60%	
Rockingham	91,706	71,481	149,807	136,795	148,918	170,601	153,997	0.83	1.63	97%	
Rowan	147,799	90,081	207,496	199,527	171,653	142,744	130,404	0.80	1.40	75%	
Rutherford	64,263	89,175	62,981	67,976	57,393	48,164	47,459	1.56	0.98	-37%	
Sampson	59,019	33,545	65,614	67,679	62,633	64,655	53,672	0.70	1.11	59%	

								Per Capi	ta Rate	% Change from
County	Population		M	SW and CD	Tons Dispose	d		Base Year	FY	1991-1992
	July 2021	1991-1992	2021-2022	2020-2021	2019-2020	2018-2019	2017-2018	1991-1992	2021-2022	2020-2021**
Scotland	33,292	39,867	36,643	42,855	38,861	41,464	22,571	1.17	1.10	-6%
Stanly	62,659	69,288	84,753	79,432	75,169	72,492	65,967	1.32	1.35	2%
Stokes	44,884	17,976	17,327	11,515	11,239	10,716	21,115	0.47	0.39	-18%
Surry	71,401	73,595	66,716	67,676	63,691	60,839	56,411	1.18	0.93	-21%
Swain	14,284	5,651	9,516	9,619	8,851	8,233	8,222	0.50	0.67	33%
Transylvania	33,361	30,072	34,516	32,258	23,284	26,058	38,757	1.16	1.03	-11%
Tyrrell	3,226	2,985	2,461	2,537	2,867	2,916	2,952	0.79	0.76	-3%
Union	242,948	77,842	380,424	378,443	343,465	289,218	262,641	0.90	1.57	74%
Vance	42,270	43,267	44,334	57,296	52,801	48,617	33,386	1.11	1.05	-6%
Wake	1,150,722	569,622	1,826,769	1,704,283	1,658,603	1,487,916	1,242,118	1.29	1.59	23%
Warren	18,850	10,978	9,309	9,515	9,785	6,858	10,602	0.63	0.49	-22%
Washington	10,789	11,699	7,709	8,946	24,594	10,492	7,937	0.84	0.71	-15%
Watauga	54,361	36,755	63,415	68,316	66,285	63,505	53,068	0.99	1.17	18%
Wayne	117,662	106,149	188,043	145,265	144,872	138,852	117,229	1.00	1.60	60%
Wilkes	65,809	58,818	67,846	61,469	61,395	61,082	57,243	0.97	1.03	6%
Wilson	78,559	120,870	148,315	214,120	184,777	189,967	144,724	1.82	1.89	4%
Yadkin	37,164	20,779	35,370	41,846	31,439	33,716	34,197	0.67	0.95	42%
Yancey	18,470	15,576	16,262	27,537	26,436	14,423	13,512	1.01	0.88	-13%
N.C. Waste - Cl	herokee		16,322	19,054	16,114	17,367	15,789			
Reservation	1									
N.C. Waste - Ur County	nspecified		156,839	110,645	440,627	155,979	3,478			
State Totals	10,556,299	7,257,428	14,024,453	13,949,017	13,926,676	13,855,649	11,656,351	1.07	1.33	24%

^{**} Percent Change formula: (current year per capita minus base year per capita) divided by base year per capita

I. NC Waste Disposal Report FY 2021-2022

Alamance Calculated Total: Population: Tons/Person: 166,615.59 174,212 0.96

Calculated Amount of waste disposed by county = [MSW Landfills + CD Landfills] + [Waste Exported out of county to recycling facility or transfer station] - [Waste imported into county to a recycling facility or transfer station]

Landfilled Waste

Solid waste landfilled in the county's name:

Total: 148,023.29

Waste	Total
MSW	135,802.95
CD	12,220.34

Exported Waste

Solid waste sent outside the county to transfer station or recycling facility and subsequently landfilled:

Total: 18,592.30

Waste	Total
MSW	18,506.61
CD	85.69

Imported Waste

Solid waste received in the county at transfer station or recycling facility and subsequently landfilled:

Total: 0.00

Facility Name	Tons Received / Tons Transferre
0104-MSWLF-1994 Alamance County Austin Quarter Road Landfill Facility	130,664.44 / 0.00
0105-CDLF-1998 Cobles C&D Landfill	10,519.16 / 0.00
0403-MSWLF-2010 Chambers Development of North Carolina, Inc. (Anson Landfill)	26.90 / 0.00
1304-MSWLF-1992 BFI-Charlotte Mtr Speedway Landfill V	578.93 / 0.00
3214T-TRANSFER-2001 Stone Park Court Transfer Station	2,825.79 / 2,786.00
3424-TRANSFER-2020 Abbey Green Transfer Station	85.69 / 85.69
4116-CDLF-2012 WI High Point Landfill, LLC	192.72 / 0.00
4117-CDLF-2008 A-1 Sandrock C&D Landfill	1,369.79 / 0.00

4118T-TRANSFER- Bishop Road Transfer Station	18,633.00 / 15,616.24
4120T-TRANSFER- Greensboro, City of Transfer Station	103.51 / 103.51
6204-MSWLF-1995 Uwharrie Env. Reg. Landfill	18.89 / 0.00
7304-MSWLF-1997 Upper Piedmont Regional Landfill	2,756.68 / 0.00
7606-CDLF-2021 Wall Recycling CDLF	125.38 / 0.00
7607-MSWLF-2015 Great Oak Landfill	174.37 / 0.00
8003-MSWLF-1988 Rowan County Landfill	1.86 / 0.00
8202-MSWLF-2000 Sampson County Disposal, LLC	1,580.88 / 0.00

Alexander Calculated Total: Population: Tons/Person: 29,269.75 36,325 0.81

Calculated Amount of waste disposed by county = [MSW Landfills + CD Landfills] + [Waste Exported out of county to recycling facility or transfer station] - [Waste imported into county to a recycling facility or transfer station]

Landfilled Waste

Solid waste landfilled in the county's name:

Total: 29,065.83

Waste	Total
MSW	24,650.19
CD	4,415.64

Exported Waste

Solid waste sent outside the county to transfer station or recycling facility and subsequently landfilled:

Total: 203.92

Waste	Total
MSW	203.92

Imported Waste

Solid waste received in the county at transfer station or recycling facility and subsequently landfilled:

Total: 0.00

Facility Name	Tons Received / Tons Transferre
0201-CDLF-1997 Alexander County CDLF	4,415.64 / 0.00
0202T-TRANSFER-1998 Alexander County Transfer Station	24,187.30 / 24,187.30
1403-MSWLF-1998 Foothills Environmental Landfill	24,650.19 / 0.00
1805-TRANSFER-2001 GDS Recycling Services	1,649.56 / 193.32
3416T-TRANSFER- Overdale Road Transfer Station	10.60 / 10.60

Alleghany Calculated Total: Population: Tons/Person: 12,008.81 11,120 1.08

Calculated Amount of waste disposed by county = [MSW Landfills + CD Landfills] + [Waste Exported out of county to recycling facility or transfer station] - [Waste imported into county to a recycling facility or transfer station]

Landfilled Waste

Solid waste landfilled in the county's name:

Total: 11,921.45

 Waste
 Total

 MSW
 11,921.45

Exported Waste

Solid waste sent outside the county to transfer station or recycling facility and subsequently landfilled:

Total:

Waste Total
MSW 87.36

87.36

Imported Waste

Solid waste received in the county at transfer station or recycling facility and subsequently landfilled:

Total: 0.00

Anson Calculated Total: Population: Tons/Person: 34,965.34 21,586 1.62

Calculated Amount of waste disposed by county = [MSW Landfills + CD Landfills] + [Waste Exported out of county to recycling facility or transfer station] - [Waste imported into county to a recycling facility or transfer station]

Landfilled Waste

Solid waste landfilled in the county's name:

Total: 34,659.02

 Waste
 Total

 MSW
 34,659.02

Exported Waste

Solid waste sent outside the county to transfer station or recycling facility and subsequently landfilled:

Total: 306.32

Waste	Total
MSW	306.32

Imported Waste

Solid waste received in the county at transfer station or recycling facility and subsequently landfilled:

Total: 0.00

Tons Received / Tons Transferred
31,911.40 / 0.00
7.10 / 0.00
1.20 / 1.20
99.16 / 0.00
2,641.36 / 0.00
292.43 / 305.12

Avery Calculated Total: Population: Tons/Person: 22,726.04 17,951 1.27

Calculated Amount of waste disposed by county = [MSW Landfills + CD Landfills] + [Waste Exported out of county to recycling facility or transfer station] - [Waste imported into county to a recycling facility or transfer station]

Landfilled Waste

Solid waste landfilled in the county's name:

Total: 22,724.97

Waste	Total
MSW	20,806.43
MSW	1,281.45
MSW	603.25
CD	33.84

Exported Waste

Solid waste sent outside the county to transfer station or recycling facility and subsequently landfilled:

Total:

Waste	Total
MSW	1.07

1.07

Imported Waste

Solid waste received in the county at transfer station or recycling facility and subsequently landfilled:

Total:

0.00

Facility Name	Tons Received / Tons Transferred
0603-CDLF-1996 Avery County C&D Landfill	33.84 / 0.00
0603-TRANSFER- Avery County Transfer Station	20,931.64 / 20,931.64
1403-MSWLF-1998 Foothills Environmental Landfill	603.25 / 0.00
1805-TRANSFER-2001 GDS Recycling Services	9.13 / 1.07
U0035-MSWLF- Bristol Landfill VA	20,806.43 / 0.00
U0118-MSWLF- Eco Safe Landfill	1,281.45 / 0.00
00210 1100 1100 1100 1100 1100 1100 110	2,202.40 / 0.00

Beaufort 43,648.78 44,561 0.98

Calculated Amount of waste disposed by county = [MSW Landfills + CD Landfills] + [Waste Exported out of county to recycling facility or transfer station] - [Waste imported into county to a recycling facility or transfer station]

Landfilled Waste

Solid waste landfilled in the county's name:

Total: 34,683.88

Waste	Total
MSW	32,148.54
CD	2,535.34

Exported Waste

Solid waste sent outside the county to transfer station or recycling facility and subsequently landfilled:

Total: 10,344.93

Waste	Total
MSW	10,344.93

Imported Waste

Solid waste received in the county at transfer station or recycling facility and subsequently landfilled:

Total:	1.380.03

Waste	Total
MSW	1,380.03

Facility Name	Tons Received / Tons Transferre
0703T-TRANSFER-2012 Beaufort Transfer Station	29,882.33 / 29,882.33
0803-MSWLF-1993 East Carolina Regional Landfill	32,148.54 / 0.00
7404T-MWP-1996 Pitt County Transfer Station	7.38 / 7.20
7406T-TRANSFER-2001 EJE Recycling Transfer Station	10,967.55 / 10,337.73
7407-CDLF-2009 C & D Landfill Inc	2,527.08 / 0.00
9228-CDLF-2001 Red Rock Disposal C&D Landfill	8.26 / 0.00

D a still a	Calculated Total:	Population:	Tons/Person:
Bertie	46,540.24	17,214	2.70

Calculated Amount of waste disposed by county = [MSW Landfills + CD Landfills] + [Waste Exported out of county to recycling facility or transfer station] - [Waste imported into county to a recycling facility or transfer station]

Landfilled Waste

Solid waste landfilled in the county's name:

Total: 46,532.41

Waste	Total
MSW	1,979.39
MSW	15,148.94
CD	29,404.08

Exported Waste

Solid waste sent outside the county to transfer station or recycling facility and subsequently landfilled:

Total: 7.83

Waste	Total
MSW	7.83

Imported Waste

Solid waste received in the county at transfer station or recycling facility and subsequently landfilled:

Total:	0.00

Facility Name	Tons Received / Tons Transferred
0703T-TRANSFER-2012 Beaufort Transfer Station	5.52 / 5.52
0803-MSWLF-1993 East Carolina Regional Landfill	14,474.33 / 0.00
5403-CDLF-1997 Lenoir County CDLF	29,293.26 / 0.00
7406T-TRANSFER-2001 EJE Recycling Transfer Station	2.45 / 2.31
7407-CDLF-2009 C & D Landfill Inc	104.33 / 0.00
8202-MSWLF-2000 Sampson County Disposal, LLC	674.61 / 0.00
9228-CDLF-2001 Red Rock Disposal C&D Landfill	6.49 / 0.00
U0039-MSWLF- Atlantic Waste Disposal, Inc. VA #562	1,979.39 / 0.00

Bladen Calculated Total: Population: Tons/Person: 66,145.32 29,402 2.25

Calculated Amount of waste disposed by county = [MSW Landfills + CD Landfills] + [Waste Exported out of county to recycling facility or transfer station] - [Waste imported into county to a recycling facility or transfer station]

Landfilled Waste

Solid waste landfilled in the county's name:

Total: 61,941.95

Waste	Total
MSW	61,939.85
CD	2.10

Exported Waste

Solid waste sent outside the county to transfer station or recycling facility and subsequently landfilled:

Total: 4,203.37

Waste	Total
MSW	4,203.37

Imported Waste

Solid waste received in the county at transfer station or recycling facility and subsequently landfilled:

Total: 0.00

Facility Name	Tons Received / Tons Transferred
0904T-TRANSFER-1995 Bladen County Transfer Station	23,421.00 / 21,597.00
2609-TRANSFER- Fayetteville, City of Transfer Station	4,203.37 / 4,203.37
8202-MSWLF-2000 Sampson County Disposal, LLC	61,939.85 / 0.00
9228-CDLF-2001 Red Rock Disposal C&D Landfill	2.10 / 0.00

BrunswickCalculated Total:
196,189.86Population:
143,550Tons/Person:
1.37

Calculated Amount of waste disposed by county = [MSW Landfills + CD Landfills] + [Waste Exported out of county to recycling facility or transfer station] - [Waste imported into county to a recycling facility or transfer station]

Landfilled Waste

Solid waste landfilled in the county's name:

Total: 196,189.69

Waste	Total
MSW	179,496.15
CD	16,693.54

Exported Waste

Solid waste sent outside the county to transfer station or recycling facility and subsequently landfilled:

Total: 0.17

Waste	Total
MSW	0.17

Imported Waste

Solid waste received in the county at transfer station or recycling facility and subsequently landfilled:

Total: 0.00

Facility Name	Tons Received / Tons Transferre
1007-CDLF-1997 Brunswick County CDLF	16,689.10 / 0.00
1010T-TRANSFER-1997 Brunswick County Transfer Station	169,052.14 / 169,052.14
8202-MSWLF-2000 Sampson County Disposal, LLC	179,496.15 / 0.00
9215T-TRANSFER-1994 Waste Management Of Raleigh/Durham Transfer Station	1.30 / 0.17
9228-CDLF-2001 Red Rock Disposal C&D Landfill	4.44 / 0.00

Buncombe

Calculated Total: Population:

288,610.92

1.06

Calculated Amount of waste disposed by county = [MSW Landfills + CD Landfills] + [Waste Exported out of county to recycling facility or transfer station] - [Waste imported into county to a recycling facility or transfer station]

Landfilled Waste

Solid waste landfilled in the county's name:

Total: 300,671.09

Waste	Total
MSW	4,129.27
MSW	205,674.58
CD	90,867.24

Exported Waste

Solid waste sent outside the county to transfer station or recycling facility and subsequently landfilled:

0.00 Total:

Imported Waste

271,454

Solid waste received in the county at transfer station or recycling facility and subsequently landfilled:

Total: 12,060.17

Waste	Total
MSW	12,060.17

Facility Name	Tons Received / Tons Transferred
1104-TRANSFER-1993 Waste Management Of Asheville	101,435.08 / 101,435.08
1107-CDLF-1998 Buncombe County C&D Unit	90,867.24 / 0.00
1107-MSWLF-1996 Buncombe County MSW Landfill	140,738.02 / 0.00
1108T-TRANSFER-1996 Buncombe County Transfer Station	167,914.90 / 167,914.90
1304-MSWLF-1992 BFI-Charlotte Mtr Speedway Landfill V	66.21 / 0.00
1403-MSWLF-1998 Foothills Environmental Landfill	101.05 / 0.00
4407-MSWLF-1993 Haywood Co White Oak Landfill	64,624.98 / 0.00
6204-MSWLF-1995 Uwharrie Env. Reg. Landfill	8.35 / 0.00

7607-MSWLF-2015 Great Oak Landfill	135.97 / 0.00
U0048-MSWLF- Union County Landfill dba Upstate Regional Landfill SC	4,129.27 / 0.00

Burke Calculated Total: Population: Tons/Person: 78,703.04 87,812 0.90

Calculated Amount of waste disposed by county = [MSW Landfills + CD Landfills] + [Waste Exported out of county to recycling facility or transfer station] - [Waste imported into county to a recycling facility or transfer station]

Landfilled Waste

Solid waste landfilled in the county's name:

Total: 78,562.56

Waste	Total
MSW	71,202.90
CD	7,359.66

Exported Waste

Solid waste sent outside the county to transfer station or recycling facility and subsequently landfilled:

Total: 140.48

Waste	Total
MSW	140.48

Imported Waste

Solid waste received in the county at transfer station or recycling facility and subsequently landfilled:

Total: 0.00

Facility Name	Tons Received / Tons Transferred
1203-CDLF-2014 Burke County Johns River Waste Management	7,359.66 / 0.00
1205T-TRANSFER-1998 Burke County Transfer Facility	62,291.24 / 62,554.74
1403-MSWLF-1998 Foothills Environmental Landfill	71,200.11 / 0.00
1805-TRANSFER-2001 GDS Recycling Services	1,198.64 / 140.48
3606-MSWLF-1997 Gaston County Landfill	2.79 / 0.00

CabarrusCalculated Total:
294,510.75Population:
294,510.75Tons/Person:
231,230

Calculated Amount of waste disposed by county = [MSW Landfills + CD Landfills] + [Waste Exported out of county to recycling facility or transfer station] - [Waste imported into county to a recycling facility or transfer station]

Landfilled Waste

Solid waste landfilled in the county's name:

Total: 271,061.83

Waste	Total
MSW	129,865.90
CD	141,195.93

Exported Waste

Solid waste sent outside the county to transfer station or recycling facility and subsequently landfilled:

Total: 23,448.92

Waste	Total	
1SW	23,448.92	

Imported Waste

Solid waste received in the county at transfer station or recycling facility and subsequently landfilled:

Total: 0.00

Facility Name	Tons Received / Tons Transferre
0403-MSWLF-2010 Chambers Development of North Carolina, Inc. (Anson Landfill)	473.40 / 0.00
1302-CDLF-2006 Cabarrus County CDLF	15,549.84 / 0.00
1304-MSWLF-1992 BFI-Charlotte Mtr Speedway Landfill V	125,810.76 / 0.00
1306-CDLF-2000 Highway 49 C&D Landfill & Recycling Greenway Waste	125,629.67 / 0.00
1805-TRANSFER-2001 GDS Recycling Services	452.21 / 53.00
3416T-TRANSFER- Overdale Road Transfer Station	68.27 / 68.27
4116-CDLF-2012 WI High Point Landfill, LLC	3.66 / 0.00
4117-CDLF-2008 A-1 Sandrock C&D Landfill	1.33 / 0.00

5504-CDLF-1999 Lake Norman Landfill	7.48 / 0.00
6014-TRANSFER-2009 Queen City Transfer Station	6,771.24 / 6,682.03
6029-TRANSFER-2012 O'Leary Resource Recovery Center	653.84 / 463.26
6038-TRANSFER-2020 South Charlotte Transfer Station	317.91 / 307.25
6204-MSWLF-1995 Uwharrie Env. Reg. Landfill	34.76 / 0.00
7606-CDLF-2021 Wall Recycling CDLF	3.95 / 0.00
7607-MSWLF-2015 Great Oak Landfill	24.57 / 0.00
8003-MSWLF-1988 Rowan County Landfill	3,522.41 / 0.00

CaldwellCalculated Total:
95,900.31Population:
80,820Tons/Person:
1.19

Calculated Amount of waste disposed by county = [MSW Landfills + CD Landfills] + [Waste Exported out of county to recycling facility or transfer station] - [Waste imported into county to a recycling facility or transfer station]

Landfilled Waste

Solid waste landfilled in the county's name:

Total: 95,615.65

Waste Total MSW 95,615.65

Exported Waste

Solid waste sent outside the county to transfer station or recycling facility and subsequently landfilled:

Total: 284.66

Waste	Total
MSW	284.66

Imported Waste

Solid waste received in the county at transfer station or recycling facility and subsequently landfilled:

Total: 0.00

Facility Name	Tons Received / Tons Transferre
1304-MSWLF-1992 BFI-Charlotte Mtr Speedway Landfill V	182.40 / 0.00
1403-MSWLF-1998 Foothills Environmental Landfill	95,433.25 / 0.00
1805-TRANSFER-2001 GDS Recycling Services	2,428.93 / 284.66

CamdenCalculated Total:
5,124.59Population:
10,663Tons/Person:
0.48

Calculated Amount of waste disposed by county = [MSW Landfills + CD Landfills] + [Waste Exported out of county to recycling facility or transfer station] - [Waste imported into county to a recycling facility or transfer station]

Landfilled Waste

Solid waste landfilled in the county's name:

Total: 1,690.17



Exported Waste

Solid waste sent outside the county to transfer station or recycling facility and subsequently landfilled:

Total: 3,434.42

Waste	Total
MSW	3,321.68
CD	112.74

Imported Waste

Solid waste received in the county at transfer station or recycling facility and subsequently landfilled:

Total: 0.00

Facility Name	Tons Received / Tons Transferred
2703T-TRANSFER-1996 Currituck Transfer Station	1.20 / 1.21
2706-TRANSFER-2013 Bay Disposal, LLC	134.90 / 112.74
7002-CDLF-1996 Pasquotank County C&D Landfill	1,676.87 / 0.00
7003T-TRANSFER-1994 Pasquotank County Transfer Station	3,335.52 / 3,320.47
9228-CDLF-2001 Red Rock Disposal C&D Landfill	13.30 / 0.00

Carabarrat	Calculated Total:	Population:	Tons/Person:
Carteret	131,059.79	68,284	1.92

Calculated Amount of waste disposed by county = [MSW Landfills + CD Landfills] + [Waste Exported out of county to recycling facility or transfer station] - [Waste imported into county to a recycling facility or transfer station]

Landfilled Waste

Solid waste landfilled in the county's name:

Total: 135,750.47

Waste Total
MSW 116,727.88
CD 19,022.59

Exported Waste

Solid waste sent outside the county to transfer station or recycling facility and subsequently landfilled:

Total: 1.11

Waste	Total
MSW	1.11

Imported Waste

Solid waste received in the county at transfer station or recycling facility and subsequently landfilled:

Total: 4,691.79

Waste	Total
MSW	3,375.37
CD	1,316.42

Facility Name	Tons Received / Tons Transferred
0803-MSWLF-1993 East Carolina Regional Landfill	487.11 / 0.00
1604-TRANSFER-1993 CRSWMA-Carteret County Transfer Station	111,667.93 / 111,667.93
1607-TRANSFER-2019 Green Recycling Transfer Station	16,653.36 / 16,653.36
2509-MSWLF-1999 CRSWMA - Long Term Regional Landfill	115,337.16 / 0.00
5203-CDLF-2013 Maysville C & D	19,011.06 / 0.00
6903T-TRANSFER-1993 Pamlico County Transfer Station	1.11 / 1.11
7407-CDLF-2009 C & D Landfill Inc	11.53 / 0.00
8202-MSWLF-2000 Sampson County Disposal, LLC	903.61 / 0.00

Calculated Total: Population: Caswell 10,703.69 22,402 0.48

Calculated Amount of waste disposed by county = [MSW Landfills + CD Landfills] + [Waste Exported out of county to recycling facility or transfer station] - [Waste imported into county to a recycling facility or transfer station]

Landfilled Waste

Solid waste landfilled in the county's name:

Total: 1,164.56

Waste	Total
MSW	842.39
CD	322.17

Exported Waste

Solid waste sent outside the county to transfer station or recycling facility and subsequently landfilled:

Total: 9,539.13

Waste	Total
MSW	9,539.13

Imported Waste

Solid waste received in the county at transfer station or recycling facility and subsequently landfilled:

Total: 0.00

Facility Name	Tons Received / Tons Transferre
3416T-TRANSFER- Overdale Road Transfer Station	8.19 / 8.19
4117-CDLF-2008 A-1 Sandrock C&D Landfill	317.00 / 0.00
4118T-TRANSFER- Bishop Road Transfer Station	1,746.00 / 1,463.32
7304-MSWLF-1997 Upper Piedmont Regional Landfill	842.39 / 0.00
9231-CDLF-2012 Brownfield Road C&D Landfill	5.17 / 0.00
U0107-TRANS- First Piedmont Corporation Ringgold Transfer Station	8,067.62 / 8,067.62

Catawba Calculated Total: Population: Tons/Person: 222,494.65 161,736 1.38

Calculated Amount of waste disposed by county = [MSW Landfills + CD Landfills] + [Waste Exported out of county to recycling facility or transfer station] - [Waste imported into county to a recycling facility or transfer station]

Landfilled Waste

Solid waste landfilled in the county's name:

Total: 225,050.13



Exported Waste

Solid waste sent outside the county to transfer station or recycling facility and subsequently landfilled:

Total: 8.09

Waste	Total
MSW	8.09

Imported Waste

Solid waste received in the county at transfer station or recycling facility and subsequently landfilled:

Total: 2,563.58

Waste	Total
MSW	2,563.58

Facility Name	Tons Received / Tons Transferre
1304-MSWLF-1992 BFI-Charlotte Mtr Speedway Landfill V	119.48 / 0.00
1403-MSWLF-1998 Foothills Environmental Landfill	335.39 / 0.00
1803-CDLF- Blackburn Resource Recovery C&D Facility	49,399.26 / 0.00
1803-MSWLF-1997 Blackburn Resource Recovery Landfill Facility	173,994.40 / 0.00
1805-TRANSFER-2001 GDS Recycling Services	17,512.77 / 2,052.44
1808T-TRANSFER- Hickory, City of Transfer Station	22,619.25 / 28,243.96
3606-MSWLF-1997 Gaston County Landfill	29.38 / 0.00
5504-CDLF-1999 Lake Norman Landfill	1,109.29 / 0.00

6014-TRANSFER-2009 Queen City Transfer Station	8.20 / 8.09
6204-MSWLF-1995 Uwharrie Env. Reg. Landfill	14.52 / 0.00
7607-MSWLF-2015 Great Oak Landfill	47.68 / 0.00
8202-CDLF-1996 Sampson County Disposal, LLC	0.73 / 0.00

ChathamCalculated Total:
110,599.94Population:
77,420Tons/Person:
1.43

Calculated Amount of waste disposed by county = [MSW Landfills + CD Landfills] + [Waste Exported out of county to recycling facility or transfer station] - [Waste imported into county to a recycling facility or transfer station]

Landfilled Waste

Solid waste landfilled in the county's name:

Total: 84,900.47



Exported Waste

Solid waste sent outside the county to transfer station or recycling facility and subsequently landfilled:

Total: 25,699.47

Waste	Total
MSW	25,699.47

Imported Waste

Solid waste received in the county at transfer station or recycling facility and subsequently landfilled:

Total: 0.00

Facility Name	Tons Received / Tons Transferre
0105-CDLF-1998 Cobles C&D Landfill	387.08 / 0.00
1912-TP-2022 Triad Transfer Station	18,115.40 / 16,422.72
3212-TRANSFER-2014 Durham, City of Transfer Station	2,677.32 / 2,659.59
3214T-TRANSFER-2001 Stone Park Court Transfer Station	7,671.75 / 7,563.72
3416T-TRANSFER- Overdale Road Transfer Station	31.77 / 31.77
4117-CDLF-2008 A-1 Sandrock C&D Landfill	180.94 / 0.00
4120T-TRANSFER- Greensboro, City of Transfer Station	1.08 / 1.08
5304T-TRANSFER-1993 Waste Man Lee Co. Transfer Station	9,309.87 / 9,309.87

5305-TRANSFER-2013 Sanford Transfer Station	6,120.15 / 6,120.15
6204-MSWLF-1995 Uwharrie Env. Reg. Landfill	2,714.02 / 0.00
7606-CDLF-2021 Wall Recycling CDLF	129.97 / 0.00
7607-MSWLF-2015 Great Oak Landfill	78,539.37 / 0.00
8202-MSWLF-2000 Sampson County Disposal, LLC	2,866.65 / 0.00
9215T-TRANSFER-1994 Waste Management Of Raleigh/Durham Transfer Station	104.70 / 13.29
9228-CDLF-2001 Red Rock Disposal C&D Landfill	82.44 / 0.00

CherokeeCalculated Total:Population:Tons/Person:18,758.4228,9640.65

Calculated Amount of waste disposed by county = [MSW Landfills + CD Landfills] + [Waste Exported out of county to recycling facility or transfer station] - [Waste imported into county to a recycling facility or transfer station]

Landfilled Waste

Total:

Solid waste landfilled in the county's name:

18,758.42

Waste Total MSW 18,758.42

Exported Waste

Solid waste sent outside the county to transfer station or recycling facility and subsequently landfilled:

Total: 0.00

Imported Waste

Solid waste received in the county at transfer station or recycling facility and subsequently landfilled:

Total: 0.00

Facility Name	Tons Received / Tons Transferre
1805-TRANSFER-2001 GDS Recycling Services	82.22 / 9.64
2002-MSWLF-1998 Cherokee County MSW Facility	18,758.42 / 0.00
2003-TRANSFER-2020 Regional Disposal and Metal	5,160.94 / 5,160.94

ChowanCalculated Total:
18,569.85Population:
13,707Tons/Person:
1.35

Calculated Amount of waste disposed by county = [MSW Landfills + CD Landfills] + [Waste Exported out of county to recycling facility or transfer station] - [Waste Imported into county to a recycling facility or transfer station]

Landfilled Waste

Solid waste landfilled in the county's name:

Total: 7,546.54

Waste Total
MSW 7,546.54

Exported Waste

Solid waste sent outside the county to transfer station or recycling facility and subsequently landfilled:

Total: 11,023.31

Waste	Total
MSW	11,023.31

Imported Waste

Solid waste received in the county at transfer station or recycling facility and subsequently landfilled:

Total: 0.00

Facility Name	Tons Received / Tons Transferre
0803-MSWLF-1993 East Carolina Regional Landfill	7,546.54 / 0.00
2101T-TRANSFER-2001 Edenton, Town of Transfer Station	3,634.42 / 3,634.42
7202T-TRANSFER-1995 Perquimans- Chowan-Gates Transfer	11,857.52 / 11,023.31

Clay Calculated Total: Population: Tons/Person: 5,988.68 11,258 0.53

Calculated Amount of waste disposed by county = [MSW Landfills + CD Landfills] + [Waste Exported out of county to recycling facility or transfer station] - [Waste imported into county to a recycling facility or transfer station]

Landfilled Waste

Facility Name

Solid waste landfilled in the county's name:

Total: 5,988.68

Waste Total
MSW 5,988.68

Exported Waste

Tons Received / Tons Transferred

Solid waste sent outside the county to transfer station or recycling facility and subsequently landfilled:

Total: 0.00

Imported Waste

Solid waste received in the county at transfer station or recycling facility and subsequently landfilled:

Total: 0.00

2202T-TRANSFER-1997 Clay County Transfer Station	5,800.89 / 5,800.89
U0038-MSWLF- R & B Landfill	5,988.68 / 0.00

Cleveland

Calculated Total: 249,767.98

opulation:

/Person:

100,934

2.47

Calculated Amount of waste disposed by county = [MSW Landfills + CD Landfills] + [Waste Exported out of county to recycling facility or transfer station] - [Waste Imported into county to a recycling facility or transfer station]

Landfilled Waste

Solid waste landfilled in the county's name:

Total: 249,045.43

Waste	Total
MSW	176,254.74
CD	72,790.69

Exported Waste

Solid waste sent outside the county to transfer station or recycling facility and subsequently landfilled:

Total: 722.55

Waste	Total
MSW	722.55

Imported Waste

Solid waste received in the county at transfer station or recycling facility and subsequently landfilled:

Total: 0.00

Facility Name	Tons Received / Tons Transferre
0403-MSWLF-2010 Chambers Development of North Carolina, Inc. (Anson Landfill)	66,265.50 / 0.00
1304-MSWLF-1992 BFI-Charlotte Mtr Speedway Landfill V	8,091.39 / 0.00
1403-MSWLF-1998 Foothills Environmental Landfill	8.84 / 0.00
1805-TRANSFER-2001 GDS Recycling Services	22.24 / 2.61
2301-CDLF-1997 Cleveland County CDLF	72,771.76 / 0.00
2301-MSWLF-2009 Cleveland County Landfill Self-McNeilly	99,427.10 / 0.00
3606-CDLF-1995 Gaston County C&D Landfill	18.93 / 0.00
3606-MSWLF-1997 Gaston County Landfill	2,201.97 / 0.00

3608-TRANSFER-1993 Waste Management Of Carolinas	730.53 / 719.94
7607-MSWLF-2015 Great Oak Landfill	259.94 / 0.00

ColumbusCalculated Total:
42,655.12Population:
50,369Tons/Person:
0.85

Calculated Amount of waste disposed by county = [MSW Landfills + CD Landfills] + [Waste Exported out of county to recycling facility or transfer station] - [Waste imported into county to a recycling facility or transfer station]

Landfilled Waste

Waste

Solid waste landfilled in the county's name:

Total:

MSW

CD

CD

42,192.46

42,090.59

70.17

31.70

Total



Exported Waste Solid waste sent outsid

Solid waste sent outside the county to transfer station or recycling facility and subsequently landfilled:

Total:

Waste	Total
MSW	462.66

462.66

Imported Waste

Solid waste received in the county at transfer station or recycling facility and subsequently landfilled:

Total: 0.00

Facility Name	Tons Received / Tons Transferred
2403T-TRANSFER-1997 Columbus County Transfer Station	40,445.68 / 39,848.71
2609-TRANSFER- Fayetteville, City of Transfer Station	462.66 / 462.66
6204-MSWLF-1995 Uwharrie Env. Reg. Landfill	1.72 / 0.00
7607-MSWLF-2015 Great Oak Landfill	48.08 / 0.00
8202-CDLF-1996 Sampson County Disposal, LLC	31.70 / 0.00
8202-MSWLF-2000 Sampson County Disposal, LLC	42,040.79 / 0.00
U0124-CDLF- Marion Co. C & D Reclamation SC	70.17 / 0.00

Craven Calculated Total: Population: Tons/Person: 152,744.06 101,988 1.50

Calculated Amount of waste disposed by county = [MSW Landfills + CD Landfills] + [Waste Exported out of county to recycling facility or transfer station] - [Waste imported into county to a recycling facility or transfer station]

Landfilled Waste

Solid waste landfilled in the county's name:

Total: 147,693.76

Waste	Total
MSW	144,297.84
CD	3,395.92

Exported Waste

Solid waste sent outside the county to transfer station or recycling facility and subsequently landfilled:

Total: 5,050.30

Waste	Total
MSW	3,733.88
CD	1,316.42

Imported Waste

Solid waste received in the county at transfer station or recycling facility and subsequently landfilled:

Total:	0.00
--------	------

Facility Name	Tons Received / Tons Transferre
0703T-TRANSFER-2012 Beaufort Transfer Station	0.94 / 0.94
0803-MSWLF-1993 East Carolina Regional Landfill	39,156.77 / 0.00
1604-TRANSFER-1993 CRSWMA-Carteret County Transfer Station	3,375.37 / 3,375.37
1607-TRANSFER-2019 Green Recycling Transfer Station	1,316.42 / 1,316.42
2509-MSWLF-1999 CRSWMA - Long Term Regional Landfill	103,756.73 / 0.00
2510T-TRANSFER-1997 Cherry Point Transfer Station	3,131.24 / 3,131.24
5203-CDLF-2013 Maysville C & D	3,214.03 / 0.00
5408-TRANSFER-2014 Deep Run Transfer Station	262.28 / 278.66

6903T-TRANSFER-1993 Pamlico County	76.30 / 76.30
Transfer Station	
7404T-MWP-1996 Pitt County Transfer Station	2.68 / 2.61
7407-CDLF-2009 C & D Landfill Inc	160.91 / 0.00
7607-MSWLF-2015 Great Oak Landfill	59.51 / 0.00
8202-MSWLF-2000 Sampson County Disposal, LLC	1,324.83 / 0.00
9228-CDLF-2001 Red Rock Disposal C&D Landfill	20.98 / 0.00

Cumberland Calculated Total: Population: Tons/Person: 378,993.44 342,082 1.11

Calculated Amount of waste disposed by county = [MSW Landfills + CD Landfills] + [Waste Exported out of county to recycling facility or transfer station] - [Waste imported into county to a recycling facility or transfer station]

Landfilled Waste

Solid waste landfilled in the county's name:

Total:

416,680.64

Waste	Total
MSW	375,048.83
CD	41,631.81

Exported Waste

Solid waste sent outside the county to transfer station or recycling facility and subsequently landfilled:

Total: 1,171.50

Waste	Total
MSW	1,171.50

Imported Waste

Solid waste received in the county at transfer station or recycling facility and subsequently landfilled:

Total: 38,858.70

Waste	Total
MSW	38,858.70

Facility Name	Tons Received / Tons Transferre
0403-MSWLF-2010 Chambers Development of North Carolina, Inc. (Anson Landfill)	4.80 / 0.00
2601-CDLF-1997 Cumberland County C&D Unit	41,412.76 / 0.00
2601-MSWLF-1997 Ann Street Cumberland County Landfill	139,077.26 / 0.00
2609-TRANSFER- Fayetteville, City of Transfer Station	156,584.44 / 156,584.44
5304T-TRANSFER-1993 Waste Man Lee Co. Transfer Station	23.73 / 23.73
5305-TRANSFER-2013 Sanford Transfer Station	1,147.77 / 1,147.77
6204-MSWLF-1995 Uwharrie Env. Reg. Landfill	1,898.54 / 0.00
7607-MSWLF-2015 Great Oak Landfill	315.28 / 0.00

8202-CDLF-1996 Sampson County Disposal, LLC	128.33 / 0.00
8202-MSWLF-2000 Sampson County Disposal, LLC	233,752.95 / 0.00
8301-CDLF-1997 Scotland County CDLF	8.17 / 0.00
9228-CDLF-2001 Red Rock Disposal C&D Landfill	82.55 / 0.00

Currituck 15,974.54 29,602 0.54

Calculated Amount of waste disposed by county = [MSW Landfills + CD Landfills] + [Waste Exported out of county to recycling facility or transfer station] - [Waste imported into county to a recycling facility or transfer station]

Landfilled Waste

Solid waste landfilled in the county's name:

Total:

MSW

Waste Total MSW 7,300.89 28,976.08

36,276.97

Exported Waste

Solid waste sent outside the county to transfer station or recycling facility and subsequently landfilled:

Total: 0.00

Imported Waste

Solid waste received in the county at transfer station or recycling facility and subsequently landfilled:

Total: 20,302.43

Waste	Total
MSW	1,343.02
CD	18,959.41

Facility Name	Tons Received / Tons Transferre
0803-MSWLF-1993 East Carolina Regional Landfill	28,976.08 / 0.00
2703T-TRANSFER-1996 Currituck Transfer Station	30,025.83 / 30,189.32
270ST-TRANSFER-2011 Soundside C&D Waste Transfer & Recycling Center	3,194.17 / 2,911.92
2706-TRANSFER-2013 Bay Disposal, LLC	15,400.73 / 12,870.64
U0039-MSWLF- Atlantic Waste Disposal, Inc. VA #562	7,300.89 / 0.00

Dare Calculated Total: Population: Tons/Person: 97,799.58 37,481 2.61

Calculated Amount of waste disposed by county = [MSW Landfills + CD Landfills] + [Waste Exported out of county to recycling facility or transfer station] - [Waste imported into county to a recycling facility or transfer station]

Landfilled Waste

Solid waste landfilled in the county's name:

Total:

78,147.31

Waste	Total
MSW	60,301.27
CD	17,846.04

Exported Waste

Solid waste sent outside the county to transfer station or recycling facility and subsequently landfilled:

Total: 19,652.27

Waste	Total
MSW	1,352.52
CD	18,299.74

Imported Waste

Solid waste received in the county at transfer station or recycling facility and subsequently landfilled:

Total: 0.00

Facility Name	Tons Received / Tons Transferre
0703T-TRANSFER-2012 Beaufort Transfer Station	11.10 / 11.10
0803-MSWLF-1993 East Carolina Regional Landfill	60,301.27 / 0.00
2703T-TRANSFER-1996 Currituck Transfer Station	1,334.16 / 1,341.42
2705T-TRANSFER-2011 Soundside C&D Waste Transfer & Recycling Center	4,235.80 / 3,861.50
2706-TRANSFER-2013 Bay Disposal, LLC	17,276.49 / 14,438.24
2803-CDLF-1995 Dare County C&D Landfill	17,846.04 / 0.00
2805T-TRANSFER- Dare County Transfer Station	60,913.18 / 60,913.18

- --- ·/ ···· ·p···· ·p···

Davidson Calculated Total: Population: 184,656.75 170,907

Calculated Amount of waste disposed by county = [MSW Landfills + CD Landfills] + [Waste Exported out of county to recycling facility or transfer station] - [Waste imported into county to a recycling facility or transfer station]

Landfilled Waste

Solid waste landfilled in the county's name:

Total: 176,731.92

Waste	Total
MSW	175,102.15
MSW	801.85
CD	827.92

Exported Waste

Solid waste sent outside the county to transfer station or recycling facility and subsequently landfilled:

Total: 7,924.83

Waste	Total
MSW	4,465.13
CD	3,459.70

Imported Waste

Solid waste received in the county at transfer station or recycling facility and subsequently landfilled:

Tokolo	0.00
Total:	
TOTAL.	0.00

Facility Name	Tons Received / Tons Transferred
1304-MSWLF-1992 BFI-Charlotte Mtr Speedway Landfill V	424.00 / 0.00
2906-MSWLF-2008 Davidson County MSW Lined Landfill	168,430.49 / 0.00
3416T-TRANSFER- Overdale Road Transfer Station	2,008.40 / 2,008.40
4116-CDLF-2012 WI High Point Landfill, LLC	378.63 / 0.00
4117-CDLF-2008 A-1 Sandrock C&D Landfill	123.48 / 0.00
4120T-TRANSFER- Greensboro, City of Transfer Station	22.55 / 22.55
4122T-TRANSFER-2012 WI Burnt Poplar Transfer LLC	3,423.03 / 3,459.70
6204-MSWLF-1995 Uwharrie Env. Reg. Landfill	4,781.10 / 0.00

325.81 / 0.00
1,456.85 / 0.00
9.71 / 0.00
2,441.16 / 2,434.18
801.85 / 0.00

Davie

Calculated Total: Population: Tons/Person:
35,442.79 43,280 0.82

Calculated Amount of waste disposed by county = [MSW Landfills + CD Landfills] + [Waste Exported out of county to recycling facility or transfer station] - [Waste imported into county to a recycling facility or transfer station]

Landfilled Waste

Solid waste landfilled in the county's name:

Total: 31,671.23

Waste	Total
MSW	31,643.92
CD	27.31

Exported Waste

Solid waste sent outside the county to transfer station or recycling facility and subsequently landfilled:

Total: 3,771.56

Waste	Total
MSW	3,771.56

Imported Waste

Solid waste received in the county at transfer station or recycling facility and subsequently landfilled:

Total: 0.00

Facility Name	Tons Received / Tons Transferre
1304-MSWLF-1992 BFI-Charlotte Mtr Speedway Landfill V	131.93 / 0.00
1805-TRANSFER-2001 GDS Recycling Services	3,701.45 / 433.80
3416T-TRANSFER- Overdale Road Transfer Station	3,097.77 / 3,097.77
4117-CDLF-2008 A-1 Sandrock C&D Landfill	27.31 / 0.00
4120T-TRANSFER- Greensboro, City of Transfer Station	3.96 / 3.96
8003-MSWLF-1988 Rowan County Landfill	31,511.99 / 0.00
8004T-TRANSFER-1995 East Spencer Waste Transfer Facility	236.71 / 236.03

DuplinCalculated Total:
90,521.78Population:
48,754Tons/Person:
1.86

Calculated Amount of waste disposed by county = [MSW Landfills + CD Landfills] + [Waste Exported out of county to recycling facility or transfer station] - [Waste imported into county to a recycling facility or transfer station]

Landfilled Waste

Solid waste landfilled in the county's name:

Total: 84,476.44

 Waste
 Total

 MSW
 84,469.89

 CD
 6.55

Exported Waste

Solid waste sent outside the county to transfer station or recycling facility and subsequently landfilled:

Total: 6,045.34

Waste	Total
MSW	6,045.34

Imported Waste

Solid waste received in the county at transfer station or recycling facility and subsequently landfilled:

Total: 0.00

Transfer Station 3103-TRANSFER-2007 Duplin County Transfer Station 5408-TRANSFER-2014 Deep Run Transfer Station 8202-CDLF-1996 Sampson County Disposal, LLC 8202-MSWLF-2000 Sampson County Disposal, LLC 84,469.89 / 0.00	Transfer Station 3103-TRANSFER-2007 Duplin County Transfer Station 5408-TRANSFER-2014 Deep Run Transfer Station 8202-CDLF-1996 Sampson County Disposal, LLC 8202-MSWLF-2000 Sampson County Disposal, LLC 9808T-TRANSFER-2000 Black Creek Road 237.69 / 234.36	Facility Name	Tons Received / Tons Transferre
Transfer Station 5408-TRANSFER-2014 Deep Run Transfer Station 8202-CDLF-1996 Sampson County Disposal, LLC 8202-MSWLF-2000 Sampson County Disposal, LLC 9808T-TRANSFER-2000 Black Creek Road 237.69 / 234.36	Transfer Station 5408-TRANSFER-2014 Deep Run Transfer Station 8202-CDLF-1996 Sampson County Disposal, LLC 8202-MSWLF-2000 Sampson County Disposal, LLC 9808T-TRANSFER-2000 Black Creek Road 237.69 / 234.36		1,340.85 / 1,340.85
Station 8202-CDLF-1996 Sampson County Disposal, 6.55 / 0.00 LLC 8202-MSWLF-2000 Sampson County 84,469.89 / 0.00 Disposal, LLC 9808T-TRANSFER-2000 Black Creek Road 237.69 / 234.36	Station 8202-CDLF-1996 Sampson County Disposal, 6.55 / 0.00 LLC 8202-MSWLF-2000 Sampson County 84,469.89 / 0.00 Disposal, LLC 9808T-TRANSFER-2000 Black Creek Road 237.69 / 234.36		41,854.02 / 40,774.81
LLC 8202-MSWLF-2000 Sampson County 84,469.89 / 0.00 Disposal, LLC 9808T-TRANSFER-2000 Black Creek Road 237.69 / 234.36	LLC 8202-MSWLF-2000 Sampson County 84,469.89 / 0.00 Disposal, LLC 9808T-TRANSFER-2000 Black Creek Road 237.69 / 234.36		4,207.41 / 4,470.13
Disposal, LLC 9808T-TRANSFER-2000 Black Creek Road 237.69 / 234.36	Disposal, LLC 9808T-TRANSFER-2000 Black Creek Road 237.69 / 234.36		6.55 / 0.00
, , , , , , , , , , , , , , , , , , , ,			84,469.89 / 0.00
			237.69 / 234.36
		Transfer Station	

DurhamCalculated Total:
367,218.78Population:
327,957Tons/Person:
1.12

Calculated Amount of waste disposed by county = [MSW Landfills + CD Landfills] + [Waste Exported out of county to recycling facility or transfer station] - [Waste imported into county to a recycling facility or transfer station]

Landfilled Waste

Solid waste landfilled in the county's name:

Total: 464,774.80

Waste Total
MSW 365,556.24
CD 99,218.56

Exported Waste

Solid waste sent outside the county to transfer station or recycling facility and subsequently landfilled:

Total:

Waste Total
MSW 4,788.29

4,788.29

Imported Waste

Solid waste received in the county at transfer station or recycling facility and subsequently landfilled:

Total: 102,344.32

Waste Total
MSW 102,344.32

Facility Name	Tons Received / Tons Transferre
1304-MSWLF-1992 BFI-Charlotte Mtr Speedway Landfill V	69.69 / 0.00
3212-TRANSFER-2014 Durham, City of Transfer Station	145,919.41 / 144,952.94
3214T-TRANSFER-2001 Stone Park Court Transfer Station	134,485.61 / 132,591.91
3901-MSWLF-2012 Oxford Subtitle D MSWLF	4.50 / 0.00
4117-CDLF-2008 A-1 Sandrock C&D Landfill	0.00 / 0.00
7304-MSWLF-1997 Upper Piedmont Regional Landfill	22,464.12 / 0.00
7607-MSWLF-2015 Great Oak Landfill	21.03 / 0.00
8202-CDLF-1996 Sampson County Disposal, LLC	1.90 / 0.00

8202-MSWLF-2000 Sampson County Disposal, LLC	342,996.90 / 0.00
9215T-TRANSFER-1994 Waste Management Of Raleigh/Durham Transfer Station	19,385.32 / 2,460.93
9228-CDLF-2001 Red Rock Disposal C&D Landfill	99,173.53 / 0.00
9231-CDLF-2012 Brownfield Road C&D Landfill	43.13 / 0.00
9242-TRANSFER-2020 Wall Recycling - Garner Road	2,517.13 / 2,327.36

Edgecombe

Calculated Total: 68,728.97 Population:

ons/Person:

28.97 48,311

1.42

Calculated Amount of waste disposed by county = [MSW Landfills + CD Landfills] + [Waste Exported out of county to recycling facility or transfer station] - [Waste imported into county to a recycling facility or transfer station]

Landfilled Waste

Solid waste landfilled in the county's name:

Total: 46,397.38

Waste	Total
MSW	2,595.03
MSW	29,210.48
CD	14,591.87

Exported Waste

Solid waste sent outside the county to transfer station or recycling facility and subsequently landfilled:

Total: 22,664.50

Waste	Total
MSW	22,664.50

Imported Waste

Solid waste received in the county at transfer station or recycling facility and subsequently landfilled:

Total: 332.91

Waste	Total
MSW	332.91

Facility Name	Tons Received / Tons Transferre
0803-MSWLF-1993 East Carolina Regional Landfill	21,621.28 / 0.00
3301-CDLF-1997 Edgecombe County CDLF	14,555.77 / 0.00
3302T-TRANSFER-1998 Edgecombe County Transfer Station	19,085.55 / 19,085.55
6405T-TRANSFER-2001 Rocky Mount, City of Transfer Station #2	17,339.74 / 17,339.88
7404T-MWP-1996 Pitt County Transfer Station	196.79 / 191.90
7406T-TRANSFER-2001 EJE Recycling Transfer Station	38.09 / 35.90
7407-CDLF-2009 C & D Landfill Inc	29.29 / 0.00
7607-MSWLF-2015 Great Oak Landfill	0.83 / 0.00

8202-MSWLF-2000 Sampson County Disposal, LLC	7,588.37 / 0.00
9228-CDLF-2001 Red Rock Disposal C&D Landfill	6.81 / 0.00
9808T-TRANSFER-2000 Black Creek Road Transfer Station	5,169.27 / 5,096.83
U0024-MSWLF- Brunswick Waste Management Facility LLC VA	2,595.03 / 0.00

Forsyth Calculated Total: Population: Tons/Person: 477,857.19 384,063 1.24

Calculated Amount of waste disposed by county = [MSW Landfills + CD Landfills] + [Waste Exported out of county to recycling facility or transfer station] - [Waste imported into county to a recycling facility or transfer station]

Landfilled Waste

Solid waste landfilled in the county's name:

Total: 509,828.18

Waste	Total
MSW	427,115.35
MSW	131.96
CD	82,580.87

Exported Waste

Solid waste sent outside the county to transfer station or recycling facility and subsequently landfilled:

Total: 15,229.39

Waste	Total
MSW	14,160.66
CD	1,068.73

Imported Waste

Solid waste received in the county at transfer station or recycling facility and subsequently landfilled:

Total:	47,200.38
--------	-----------

Waste	Total
MSW	46,914.12
CD	286.26

Facility Name	Tons Received / Tons Transferr
3402-MSWLF-1997 Hanes Mill Road Landfill	281,085.83 / 0.00
3412-CDLF-1995 Winston-Salem, City of Old Salisbury Road CDLF	26,625.70 / 0.00
3416T-TRANSFER- Overdale Road Transfer Station	90,623.18 / 90,623.18
3424-TRANSFER-2020 Abbey Green Transfer Station	54,842.29 / 54,842.02
4116-CDLF-2012 WI High Point Landfill, LLC	26,294.27 / 0.00
4117-CDLF-2008 A-1 Sandrock C&D Landfill	27,834.71 / 0.00
4120T-TRANSFER- Greensboro, City of Transfer Station	14,160.66 / 14,160.66
4122T-TRANSFER-2012 WI Burnt Poplar Transfer LLC	1,057.40 / 1,068.73

6204-MSWLF-1995 Uwharrie Env. Reg. Landfill	82,321.33 / 0.00
7606-CDLF-2021 Wall Recycling CDLF	1,818.87 / 0.00
7607-MSWLF-2015 Great Oak Landfill	63,661.74 / 0.00
8003-MSWLF-1988 Rowan County Landfill	46.45 / 0.00
9228-CDLF-2001 Red Rock Disposal C&D Landfill	7.32 / 0.00
U0038-MSWLF- R & B Landfill	131.96 / 0.00

Franklin Calculated Total: Population: Tons/Person: 73,791.57 71,220 1.04

Calculated Amount of waste disposed by county = [MSW Landfills + CD Landfills] + [Waste Exported out of county to recycling facility or transfer station] - [Waste imported into county to a recycling facility or transfer station]

Landfilled Waste

Solid waste landfilled in the county's name:

Total: 69,886.45

Waste	Total
MSW	51,255.29
CD	18,631.16

Exported Waste

Solid waste sent outside the county to transfer station or recycling facility and subsequently landfilled:

Total: 3,938.36

Waste	Total
MSW	3,571.13
CD	367.23

Imported Waste

Solid waste received in the county at transfer station or recycling facility and subsequently landfilled:

Total: 33.24

Waste	Total
MSW	33.24

Facility Name	Tons Received / Tons Transferre
3503-TRANSFER- Franklin County Transfer Station	49,551.68 / 50,252.87
3901-MSWLF-2012 Oxford Subtitle D MSWLF	772.90 / 0.00
7304-MSWLF-1997 Upper Piedmont Regional Landfill	46,551.19 / 0.00
8202-MSWLF-2000 Sampson County Disposal, LLC	3,931.20 / 0.00
9102T-TRANSFER-1997 Vance County Transfer Station	3,394.90 / 3,394.90
9215T-TRANSFER-1994 Waste Management Of Raleigh/Durham Transfer Station	71.09 / 9.02
9228-CDLF-2001 Red Rock Disposal C&D Landfill	440.22 / 0.00
9231-CDLF-2012 Brownfield Road C&D Landfill	18,190.94 / 0.00

9234-TRANSFER-2012 Wake Transfer Station	367.23 / 367.23
9242-TRANSFER-2020 Wall Recycling - Garner Road	180.84 / 167.21

Gaston

Calculated Total: Population: Tons/Person:
372,007.96 232,789 1.60

Calculated Amount of waste disposed by county = [MSW Landfills + CD Landfills] + [Waste Exported out of county to recycling facility or transfer station] - [Waste imported into county to a recycling facility or transfer station]

Landfilled Waste

Solid waste landfilled in the county's name:

Total: 383,244.71

Waste	Total
MSW	47,088.80
MSW	261,591.54
CD	74,564.37

Exported Waste

Solid waste sent outside the county to transfer station or recycling facility and subsequently landfilled:

Total: 8,296.53

Waste	Total
MSW	8,296.53

Imported Waste

Solid waste received in the county at transfer station or recycling facility and subsequently landfilled:

Total: 19,533.28

Waste	Total
MSW	19,533.28

Facility Name	Tons Received / Tons Transferre
0403-MSWLF-2010 Chambers Development of North Carolina, Inc. (Anson Landfill)	51,492.00 / 0.00
1304-MSWLF-1992 BFI-Charlotte Mtr Speedway Landfill V	15,237.64 / 0.00
1403-MSWLF-1998 Foothills Environmental Landfill	1,234.02 / 0.00
1805-TRANSFER-2001 GDS Recycling Services	448.25 / 52.53
3606-CDLF-1995 Gaston County C&D Landfill	73,315.26 / 0.00
3606-MSWLF-1997 Gaston County Landfill	193,538.43 / 0.00
3608-TRANSFER-1993 Waste Management Of Carolinas	34,798.63 / 34,294.13
5504-CDLF-1999 Lake Norman Landfill	1,249.11 / 0.00

6014-TRANSFER-2009 Queen City Transfer Station	2,944.01 / 2,905.22
6204-MSWLF-1995 Uwharrie Env. Reg. Landfill	89.45 / 0.00
9014-TRANSFER-2014 Waste Connections Monroe Transfer Station	1.10 / 1.15
U0045-TRANS- Fort Mill Transfer Station SC	5,742.89 / 5,337.62
U0050-MSWLF- Richland Landfill, Inc. SC	47,088.80 / 0.00

 Gates
 Calculated Total: Population: Tons/Person:

 8,540.37
 10,393
 0.82

Calculated Amount of waste disposed by county = [MSW Landfills + CD Landfills] + [Waste Exported out of county to recycling facility or transfer station] - [Waste imported into county to a recycling facility or transfer station]

Landfilled Waste

Facility Name

Solid waste landfilled in the county's name:

Total: 1,309.13

Waste Total
MSW 1,309.13

Exported Waste

Tons Received / Tons Transferred

Solid waste sent outside the county to transfer station or recycling facility and subsequently landfilled:

Total: 7,231.24

Waste	Total
MSW	7,231.24

Imported Waste

Solid waste received in the county at transfer station or recycling facility and subsequently landfilled:

Total: 0.00

racinty realife	Totis Neceiveu / Totis Transferre
0803-MSWLF-1993 East Carolina Regional Landfill	1,309.13 / 0.00
7202T-TRANSFER-1995 Perquimans- Chowan-Gates Transfer	7,778.47 / 7,231.24
2010 11 31 30 10 10 10 10 10 10 10 10 10 10 10 10 10	

GrahamCalculated Total:
7,225.11Population:
8,044Tons/Person:
0.90

Calculated Amount of waste disposed by county = [MSW Landfills + CD Landfills] + [Waste Exported out of county to recycling facility or transfer station] - [Waste imported into county to a recycling facility or transfer station]

Landfilled Waste

Total:

Solid waste landfilled in the county's name:

7,225.11

 Waste
 Total

 MSW
 7,225.11

Exported Waste

Solid waste sent outside the county to transfer station or recycling facility and subsequently landfilled:

Total: 0.00

Imported Waste

Solid waste received in the county at transfer station or recycling facility and subsequently landfilled:

Total: 0.00

Facility Name	Tons Received / Tons Transferred
3803-TRANSFER- Graham County Transfer Station	7,274.72 / 7,274.72
4407-MSWLF-1993 Haywood Co White Oak Landfill	7,225.11 / 0.00

Granville Calculated Total: Population: Tons/Person: 50,929.24 61,150 0.83

Calculated Amount of waste disposed by county = [MSW Landfills + CD Landfills] + [Waste Exported out of county to recycling facility or transfer station] - [Waste imported into county to a recycling facility or transfer station]

Landfilled Waste

Solid waste landfilled in the county's name:

Total: 40,421.76

Waste	Total
MSW	40,396.09
CD	25.67

Exported Waste

Solid waste sent outside the county to transfer station or recycling facility and subsequently landfilled:

Total: 10,507.48

Waste	Total
MSW	10,507.48

Imported Waste

Solid waste received in the county at transfer station or recycling facility and subsequently landfilled:

Total: 0.00

Facility Name	Tons Received / Tons Transferre
3212-TRANSFER-2014 Durham, City of Transfer Station	4,309.69 / 4,281.15
3214T-TRANSFER-2001 Stone Park Court Transfer Station	123.28 / 121.54
3901-MSWLF-2012 Oxford Subtitle D MSWLF	32,210.56 / 0.00
7304-MSWLF-1997 Upper Piedmont Regional Landfill	8,184.97 / 0.00
8202-MSWLF-2000 Sampson County Disposal, LLC	0.56 / 0.00
9102T-TRANSFER-1997 Vance County Transfer Station	6,104.79 / 6,104.79
9228-CDLF-2001 Red Rock Disposal C&D Landfill	25.67 / 0.00

Cuasus	Calculated Total:	Population:	Tons/Person:
Greene	10,303.78	20,124	0.51

Calculated Amount of waste disposed by county = [MSW Landfills + CD Landfills] + [Waste Exported out of county to recycling facility or transfer station] - [Waste imported into county to a recycling facility or transfer station]

Landfilled Waste

Solid waste landfilled in the county's name:

Total:

Waste Total
CD 1,837.59

1,837.59

Exported Waste

Solid waste sent outside the county to transfer station or recycling facility and subsequently landfilled:

Total: 8,466.19

Waste	Total
MSW	8,466.19

Imported Waste

Solid waste received in the county at transfer station or recycling facility and subsequently landfilled:

Total: 0.00

Facility Name	Tons Received / Tons Transferred
4002-CDLF-1997 Greene County CDLF	1,829.05 / 0.00
5408-TRANSFER-2014 Deep Run Transfer Station	2,863.48 / 3,042.28
7404T-MWP-1996 Pitt County Transfer Station	1,519.08 / 1,481.32
7406T-TRANSFER-2001 EJE Recycling Transfer Station	33.15 / 31.25
7407-CDLF-2009 C & D Landfill Inc	8.54 / 0.00
9808T-TRANSFER-2000 Black Creek Road Transfer Station	3,966.94 / 3,911.35

Guilford Calculated Total: Population: Tons/Person: 806,989.22 542,451 1.49

Calculated Amount of waste disposed by county = [MSW Landfills + CD Landfills] + [Waste Exported out of county to recycling facility or transfer station] - [Waste imported into county to a recycling facility or transfer station]

Landfilled Waste

Solid waste landfilled in the county's name:

Total: 807,006.62

Waste Total
MSW 631,912.94
CD 175,093.68

Exported Waste

Solid waste sent outside the county to transfer station or recycling facility and subsequently landfilled:

Total: 40,240.29

Waste	Total
MSW	40,053.49
CD	186.80

Imported Waste

Solid waste received in the county at transfer station or recycling facility and subsequently landfilled:

Total: 40,257.68

Waste	Total
MSW	35,717.74
CD	4,539.94

Facility Name	Tons Received / Tons Transferre
0105-CDLF-1998 Cobles C&D Landfill	91.68 / 0.00
0403-MSWLF-2010 Chambers Development of North Carolina, Inc. (Anson Landfill)	490.70 / 0.00
1304-MSWLF-1992 BFI-Charlotte Mtr Speedway Landfill V	452.31 / 0.00
1805-TRANSFER-2001 GDS Recycling Services	123.34 / 14.46
3214T-TRANSFER-2001 Stone Park Court Transfer Station	1.72 / 1.70
3416T-TRANSFER- Overdale Road Transfer Station	40,037.26 / 40,037.26
3424-TRANSFER-2020 Abbey Green Transfer Station	186.80 / 186.80
4103-CDLF-1998 Greensboro, City of White Street Landfill	50,733.09 / 0.00

4104-MSWLF-1991 High Point, City of Kersey Valley Landfill	125,669.16 / 0.00
4112-MSWLF-1997 Greensboro, City of White Street MSWLF	8,880.62 / 0.00
4116-CDLF-2012 WI High Point Landfill, LLC	48,757.20 / 0.00
4117-CDLF-2008 A-1 Sandrock C&D Landfill	72,642.45 / 0.00
4118T-TRANSFER- Bishop Road Transfer Station	158,682.00 / 132,990.70
4120T-TRANSFER- Greensboro, City of Transfer Station	222,439.84 / 222,439.84
4122T-TRANSFER-2012 WI Burnt Poplar Transfer LLC	58,575.41 / 59,202.90
6204-MSWLF-1995 Uwharrie Env. Reg. Landfill	243,663.08 / 0.00

Halifax Calculated Total: Population: Tons/Person: 90,962.84 48,214 1.89

Calculated Amount of waste disposed by county = [MSW Landfills + CD Landfills] + [Waste Exported out of county to recycling facility or transfer station] - [Waste imported into county to a recycling facility or transfer station]

Landfilled Waste

Solid waste landfilled in the county's name:

Total:

100,189.13

Waste	Total
MSW	38,057.19
MSW	57,589.99
CD	4,541.95

Exported Waste

Solid waste sent outside the county to transfer station or recycling facility and subsequently landfilled:

Total: 44.11

Waste	Total
MSW	44.11

Imported Waste

Solid waste received in the county at transfer station or recycling facility and subsequently landfilled:

Total: 9,270.40

Waste	Total
MSW	9,270.40

Facility Name	Tons Received / Tons Transferre
0803-MSWLF-1993 East Carolina Regional Landfill	251.32 / 0.00
3302T-TRANSFER-1998 Edgecombe County Transfer Station	44.11 / 44.11
4204-CDLF-2013 Halifax County Landfill	4,536.66 / 0.00
4204-TRANSFER-2013 Halifax County Landfill	18,446.86 / 18,446.86
420ST-TRANSFER-1997 Weldon, Town of Transfer Facility	47,935.83 / 47,935.83
7407-CDLF-2009 C & D Landfill Inc	5.26 / 0.00
7607-MSWLF-2015 Great Oak Landfill	39.99 / 0.00
8202-MSWLF-2000 Sampson County Disposal, LLC	57,298.68 / 0.00

9228-CDLF-2001 Red Rock Disposal C&D Landfill	0.03 / 0.00
U0024-MSWLF- Brunswick Waste Management Facility LLC VA	29,830.62 / 0.00
U0039-MSWLF- Atlantic Waste Disposal, Inc. VA #562	8,226.57 / 0.00

Harnett Calculated Total: Population: Tons/Person: 135,003.60 136,820 0.99

Calculated Amount of waste disposed by county = [MSW Landfills + CD Landfills] + [Waste Exported out of county to recycling facility or transfer station] - [Waste Imported into county to a recycling facility or transfer station]

Landfilled Waste

Solid waste landfilled in the county's name:

Total: 126,950.30



Exported Waste

Solid waste sent outside the county to transfer station or recycling facility and subsequently landfilled:

Total: 8,053.30

Waste	Total	
MSW	8,053.30	

Imported Waste

Solid waste received in the county at transfer station or recycling facility and subsequently landfilled:

Total:	0.00
--------	------

Facility Name	Tons Received / Tons Transferred
2609-TRANSFER- Fayetteville, City of Transfer Station	2,754.97 / 2,754.97
4117-CDLF-2008 A-1 Sandrock C&D Landfill	0.00 / 0.00
4302-CDLF-2018 Harnett County Dunn- Erwin C&D Landfill	30,983.95 / 0.00
4303-CDLF-1997 Harnett Co. Anderson Creek C&D Landfill	16,957.81 / 0.00
4307T-TRANSFER-1997 Harnett County Transfer Station	46,825.52 / 46,825.52
4309T-TRANSFER- Anderson Creek Landfill Transfer Station	35,565.74 / 35,565.74
5304T-TRANSFER-1993 Waste Man Lee Co. Transfer Station	2,089.74 / 2,089.74
5305-TRANSFER-2013 Sanford Transfer Station	2,746.88 / 2,746.88

6204-MSWLF-1995 Uwharrie Env. Reg. Landfill	63.00 / 0.00
8202-CDLF-1996 Sampson County Disposal, LLC	3.66 / 0.00
8202-MSWLF-2000 Sampson County Disposal, LLC	78,553.22 / 0.00
9228-CDLF-2001 Red Rock Disposal C&D Landfill	388.66 / 0.00
9242-TRANSFER-2020 Wall Recycling - Garner Road	499.36 / 461.71

Tons/Person: Haywood 101,343.41 62,495 1.62

Calculated Amount of waste disposed by county = [MSW Landfills + CD Landfills] + [Waste Exported out of county to recycling facility or transfer station] - [Waste imported into county to a recycling facility or transfer station)

Landfilled Waste

Waste

Solid waste landfilled in the county's name:

Total:

MSW

MSW

MSW

101,194.13

Total

100,961.53

25.43

207.17



Exported Waste

Solid waste sent outside the county to transfer station or recycling facility and subsequently landfilled:

Total:

149.28

Waste	Total
MSW	149.28

Imported Waste

Solid waste received in the county at transfer station or recycling facility and subsequently landfilled:

Total: 0.00

Fac

F	acility Name	Tons Received / Tons Transferred
	04-TRANSFER-1993 Waste Management Asheville	149.28 / 149.28
	07-MSWLF-1993 Haywood Co White Oak ndfill	100,961.53 / 0.00
UO	038-MSWLF- R & B Landfill	207.17 / 0.00
	048-MSWLF- Union County Landfill dba state Regional Landfill SC	25.43 / 0.00

HendersonCalculated Total:
38,539.45Population:
116,710Tons/Person:
0.33

Calculated Amount of waste disposed by county = [MSW Landfills + CD Landfills] + [Waste Exported out of county to recycling facility or transfer station] - [Waste imported into county to a recycling facility or transfer station]

Landfilled Waste

Solid waste landfilled in the county's name:

Total: 27,530.64

Waste	Total
MSW	21,319.11
MSW	6,210.29
CD	1.24

Exported Waste

Solid waste sent outside the county to transfer station or recycling facility and subsequently landfilled:

Total: 11,008.81

Waste	Total
MSW	11,008.81

Imported Waste

Solid waste received in the county at transfer station or recycling facility and subsequently landfilled:

Total: 0.00

Facility Name	Tons Received / Tons Transferre
0403-MSWLF-2010 Chambers Development of North Carolina, Inc. (Anson Landfill)	1,219.60 / 0.00
1104-TRANSFER-1993 Waste Management Of Asheville	10,992.99 / 10,992.99
1805-TRANSFER-2001 GDS Recycling Services	134.95 / 15.82
4407-MSWLF-1993 Haywood Co White Oak Landfill	4,982.40 / 0.00
4504T-TRANSFER-1998 Henderson County Transfer Facility	116,013.23 / 116,013.23
7607-MSWLF-2015 Great Oak Landfill	8.29 / 0.00
8202-CDLF-1996 Sampson County Disposal, LLC	1.24 / 0.00
U0048-MSWLF- Union County Landfill dba Upstate Regional Landfill SC	21,319.11 / 0.00

Hertford Calculated Total: Population: Tons/Person: 56,086.69 19,803 2.83

Calculated Amount of waste disposed by county = [MSW Landfills + CD Landfills] + [Waste Exported out of county to recycling facility or transfer station] - [Waste imported into county to a recycling facility or transfer station]

Landfilled Waste

Solid waste landfilled in the county's name:

Total: 54,772.48

Waste	Total
MSW	36,435.20
MSW	18,337.28

Exported Waste

Solid waste sent outside the county to transfer station or recycling facility and subsequently landfilled:

Total: 1,314.21

Waste	Total
MSW	1,314.21

Imported Waste

Solid waste received in the county at transfer station or recycling facility and subsequently landfilled:

Total: 0.00

Facility Name	Tons Received / Tons Transferred
0803-MSWLF-1993 East Carolina Regional Landfill	18,337.28 / 0.00
420ST-TRANSFER-1997 Weldon, Town of Transfer Facility	1,309.52 / 1,309.52
4602T-TRANSFER-1995 Hertford County Transfer Station	1,970.39 / 1,970.39
7202T-TRANSFER-1995 Perquimans- Chowan-Gates Transfer	5.05 / 4.69
U0039-MSWLF- Atlantic Waste Disposal, Inc. VA #562	36,435.20 / 0.00

Hoke Calculated Total: Population: Tons/Person: 40,669.77 53,773 0.76

Calculated Amount of waste disposed by county = [MSW Landfills + CD Landfills] + [Waste Exported out of county to recycling facility or transfer station] - [Waste imported into county to a recycling facility or transfer station]

Landfilled Waste

Solid waste landfilled in the county's name:

Total: 39,204.29



Exported Waste

Solid waste sent outside the county to transfer station or recycling facility and subsequently landfilled:

Total: 1,465.48

Waste	Total
NSW	1,465.48

Imported Waste

Solid waste received in the county at transfer station or recycling facility and subsequently landfilled:

Total: 0.00

Facility Name	Tons Received / Tons Transferred
2609-TRANSFER- Fayetteville, City of Transfer Station	1,437.64 / 1,437.64
4702-TRANSFER-1994 Hoke County Transfer Station	38,861.81 / 38,458.00
5305-TRANSFER-2013 Sanford Transfer Station	27.02 / 27.02
6204-MSWLF-1995 Uwharrie Env. Reg. Landfill	342.48 / 0.00
8202-MSWLF-2000 Sampson County Disposal, LLC	38,861.81 / 0.00
8302T-TRANSFER-1997 Scotland County Transfer Station	0.83 / 0.82

Unida	Calculated Total:	Population:	Tons/Person:
Hyde	4,836.25	4,603	1.05

Calculated Amount of waste disposed by county = [MSW Landfills + CD Landfills] + [Waste Exported out of county to recycling facility or transfer station] - [Waste imported into county to a recycling facility or transfer station]

Landfilled Waste

Solid waste landfilled in the county's name:

Total:

Waste Total
MSW 4,763.11
CD 14.89

4,778.00

Exported Waste

Solid waste sent outside the county to transfer station or recycling facility and subsequently landfilled:

Total: 58.25

Waste	Total
MSW	58.25

Imported Waste

Solid waste received in the county at transfer station or recycling facility and subsequently landfilled:

Total: 0.00

Facility Name	Tons Received / Tons Transferred
0703T-TRANSFER-2012 Beaufort Transfer Station	36.79 / 36.79
0803-MSWLF-1993 East Carolina Regional Landfill	4,763.11 / 0.00
7406T-TRANSFER-2001 EJE Recycling Transfer Station	22.77 / 21.46
7407-CDLF-2009 C & D Landfill Inc	14.89 / 0.00

IredellCalculated Total:Population:Tons/Person:283,614.45191,7521.48

Calculated Amount of waste disposed by county = [MSW Landfills + CD Landfills] + [Waste Exported out of county to recycling facility or transfer station] - [Waste imported into county to a recycling facility or transfer station]

Landfilled Waste

Solid waste landfilled in the county's name:

Total: 281,248.14



Exported Waste

Solid waste sent outside the county to transfer station or recycling facility and subsequently landfilled:

Total: 2,366.31

Waste	Total
MSW	2,366.31

Imported Waste

Solid waste received in the county at transfer station or recycling facility and subsequently landfilled:

Total: 0.00

Facility Name	Tons Received / Tons Transferre
0403-MSWLF-2010 Chambers Development of North Carolina, Inc. (Anson Landfill)	58.30 / 0.00
1304-MSWLF-1992 BFI-Charlotte Mtr Speedway Landfill V	18,227.49 / 0.00
1805-TRANSFER-2001 GDS Recycling Services	603.62 / 70.74
3606-CDLF-1995 Gaston County C&D Landfill	0.87 / 0.00
3606-MSWLF-1997 Gaston County Landfill	0.10 / 0.00
4903-MSWLF-1993 Iredell County Sanitary LF	261,211.97 / 0.00
4904T-TRANSFER-1998 Iredell County Transfer Station	63,735.33 / 63,765.33
5504-CDLF-1999 Lake Norman Landfill	62.59 / 0.00

6014-TRANSFER-2009 Queen City Transfer Station	196.59 / 194.00
6029-TRANSFER-2012 O'Leary Resource Recovery Center	34.98 / 24.78
6038-TRANSFER-2020 South Charlotte Transfer Station	13.02 / 12.58
7607-MSWLF-2015 Great Oak Landfill	23.24 / 0.00
8003-MSWLF-1988 Rowan County Landfill	1,659.72 / 0.00
8004T-TRANSFER-1995 East Spencer Waste Transfer Facility	2,070.12 / 2,064.20
9228-CDLF-2001 Red Rock Disposal C&D Landfill	3.86 / 0.00

Lashaan	Calculated Total:	Population:	Tons/Person:
Jackson	37,344.33	42,613	0.88

Calculated Amount of waste disposed by county = [MSW Landfills + CD Landfills] + [Waste Exported out of county to recycling facility or transfer station] - [Waste imported into county to a recycling facility or transfer station]

Landfilled Waste

Solid waste landfilled in the county's name:

Total: 37,329.19

Waste	Total
MSW	626.04
MSW	36,703.15

Exported Waste

Solid waste sent outside the county to transfer station or recycling facility and subsequently landfilled:

Total: 15.14

Waste	Total
MSW	15.14

Imported Waste

Solid waste received in the county at transfer station or recycling facility and subsequently landfilled:

Total: 0.00

Facility Name	Tons Received / Tons Transferred
1104-TRANSFER-1993 Waste Management Of Asheville	15.14 / 15.14
4407-MSWLF-1993 Haywood Co White Oak Landfill	626.04 / 0.00
5003T-TRANSFER- Jackson County Scott Creek Transfer Station	34,958.09 / 34,958.09
U0038-MSWLF- R & B Landfill	36,703.15 / 0.00

Johnston

Calculated Total: 177,005.67 Population: 226,661 ons/Person:

0.78

Calculated Amount of waste disposed by county = [MSW Landfills + CD Landfills] + [Waste Exported out of county to recycling facility or transfer station] - [Waste imported into county to a recycling facility or transfer station]

Landfilled Waste

Total:

Solid waste landfilled in the county's name:

157,644.55



Exported Waste

Solid waste sent outside the county to transfer station or recycling facility and subsequently landfilled:

Total: 19,361.12

Waste	Total
MSW	19,361.12

Imported Waste

Solid waste received in the county at transfer station or recycling facility and subsequently landfilled:

Total:	0.00
--------	------

Facility Name	Tons Received / Tons Transferre
2609-TRANSFER- Fayetteville, City of	2,742.03 / 2,742.03
Transfer Station	
5103-MSWLF- Johnston County MSW Landfill	148,916.60 / 0.00
5304T-TRANSFER-1993 Waste Man Lee Co. Transfer Station	18.15 / 18.15
5305-TRANSFER-2013 Sanford Transfer Station	14.16 / 14.16
6204-MSWLF-1995 Uwharrie Env. Reg. Landfill	450.91 / 0.00
7607-MSWLF-2015 Great Oak Landfill	89.77 / 0.00
8202-MSWLF-2000 Sampson County Disposal, LLC	8,081.49 / 0.00
9215T-TRANSFER-1994 Waste Management Of Raleigh/Durham Transfer Station	3,230.28 / 410.08

9228-CDLF-2001 Red Rock Disposal C&D Landfill	55.06 / 0.00
9231-CDLF-2012 Brownfield Road C&D Landfill	50.72 / 0.00
9242-TRANSFER-2020 Wall Recycling - Garner Road	139.06 / 128.58
9808T-TRANSFER-2000 Black Creek Road Transfer Station	16,276.22 / 16,048.12

Jones Calculated Total: Population: Tons/Person: 6,423.90 9,202 0.70

Calculated Amount of waste disposed by county = [MSW Landfills + CD Landfills] + [Waste Exported out of county to recycling facility or transfer station] - [Waste imported into county to a recycling facility or transfer station]

Landfilled Waste

Solid waste landfilled in the county's name:

Total:

CD

2,952.65

1,723.95



Exported Waste

Solid waste sent outside the county to transfer station or recycling facility and subsequently landfilled:

Total: 3,471.25

Waste	Total
MSW	3,471.25

Imported Waste

Solid waste received in the county at transfer station or recycling facility and subsequently landfilled:

Total: 0.00

Facility Name	Tons Received / Tons Transferrer
2509-MSWLF-1999 CRSWMA - Long Term Regional Landfill	690.15 / 0.00
5203-CDLF-2013 Maysville C & D	1,723.95 / 0.00
5408-TRANSFER-2014 Deep Run Transfer Station	3,267.24 / 3,471.25
7607-MSWLF-2015 Great Oak Landfill	528.77 / 0.00
8202-MSWLF-2000 Sampson County Disposal, LLC	9.78 / 0.00

Lee Calculated Total: Population: Tons/Person: 71,648.27 64,068 1.12

Calculated Amount of waste disposed by county = [MSW Landfills + CD Landfills] + [Waste Exported out of county to recycling facility or transfer station] - [Waste imported into county to a recycling facility or transfer station]

Landfilled Waste

Solid waste landfilled in the county's name:

Total: 101,161.09

Waste Total
MSW 100,792.62
CD 368.47

Exported Waste

Solid waste sent outside the county to transfer station or recycling facility and subsequently landfilled:

Total: 189.45

Waste	Total
MSW	175.68
CD	13.77

Imported Waste

Solid waste received in the county at transfer station or recycling facility and subsequently landfilled:

Total: 29,702.27

Waste	Total
MSW	29,702.27

Facility Name	Tons Received / Tons Transferre
2609-TRANSFER- Fayetteville, City of Transfer Station	175.68 / 175.68
3424-TRANSFER-2020 Abbey Green Transfer Station	13.77 / 13.77
5304T-TRANSFER-1993 Waste Man Lee Co. Transfer Station	17,231.41 / 17,231.41
5305-TRANSFER-2013 Sanford Transfer Station	42,997.00 / 42,997.00
6204-MSWLF-1995 Uwharrie Env. Reg. Landfill	8,901.30 / 0.00
7607-MSWLF-2015 Great Oak Landfill	32,096.17 / 0.00
8202-MSWLF-2000 Sampson County Disposal, LLC	59,795.15 / 0.00
9228-CDLF-2001 Red Rock Disposal C&D Landfill	368.47 / 0.00

LenoirCalculated Total:
54,692.45Population:
54,851Tons/Person:
1.00

Calculated Amount of waste disposed by county = [MSW Landfills + CD Landfills] + [Waste Exported out of county to recycling facility or transfer station] - [Waste imported into county to a recycling facility or transfer station]

Landfilled Waste

Solid waste landfilled in the county's name:

Total: 69,205.67



Exported Waste

Solid waste sent outside the county to transfer station or recycling facility and subsequently landfilled:

Total: 31.92

Waste	Total
MSW	31.92

Imported Waste

Solid waste received in the county at transfer station or recycling facility and subsequently landfilled:

Total: 14,545.14

Waste	Total
MSW	14,545.14

Facility Name	Tons Received / Tons Transferre
0803-MSWLF-1993 East Carolina Regional Landfill	29,963.54 / 0.00
5203-CDLF-2013 Maysville C & D	45.10 / 0.00
5405T-TRANSFER-1998 Lenoir County Transfer Facility	29,293.26 / 29,293.26
5408-TRANSFER-2014 Deep Run Transfer Station	21,046.31 / 22,360.47
5409-MSWLF- Lenoir County MSW Landfill	0.00 / 0.00
7404T-MWP-1996 Pitt County Transfer Station	31.77 / 30.98
7406T-TRANSFER-2001 EJE Recycling Transfer Station	1.00 / 0.94
7407-CDLF-2009 C & D Landfill Inc	23.08 / 0.00

8202-MSWLF-2000 Sampson County Disposal, LLC	39,173.79 / 0.00
9228-CDLF-2001 Red Rock Disposal C&D Landfill	0.16 / 0.00

Lincoln Calculated Total: Population: Tons/Person: 68,596.68 89,556 0.77

Calculated Amount of waste disposed by county = [MSW Landfills + CD Landfills] + [Waste Exported out of county to recycling facility or transfer station] - [Waste imported into county to a recycling facility or transfer station]

Landfilled Waste

Solid waste landfilled in the county's name:

Total: 66,343.38

Waste	Total
MSW	59,305.11
CD	7,038.27

Exported Waste

Solid waste sent outside the county to transfer station or recycling facility and subsequently landfilled:

Total: 2,253.30

Waste	Total
MSW	2,253.30

Imported Waste

Solid waste received in the county at transfer station or recycling facility and subsequently landfilled:

Total: 0.00

Facility Name	Tons Received / Tons Transferre
0403-MSWLF-2010 Chambers Development of North Carolina, Inc. (Anson Landfill)	307.70 / 0.00
1304-MSWLF-1992 BFI-Charlotte Mtr Speedway Landfill V	44.69 / 0.00
1403-MSWLF-1998 Foothills Environmental Landfill	786.60 / 0.00
1805-TRANSFER-2001 GDS Recycling Services	717.50 / 84.09
3606-CDLF-1995 Gaston County C&D Landfill	1,479.07 / 0.00
3606-MSWLF-1997 Gaston County Landfill	11,439.14 / 0.00
3608-TRANSFER-1993 Waste Management Of Carolinas	775.68 / 764.43
5503-MSWLF-1986 Lincoln County Landfill	46,726.98 / 0.00

5504-CDLF-1999 Lake Norman Landfill	5,559.20 / 0.00
6014-TRANSFER-2009 Queen City Transfer Station	1,421.53 / 1,402.80
U0045-TRANS- Fort Mill Transfer Station SC	2.13 / 1.98

Macon Calculated Total: Population: Tons/Person: 43,483.53 37,347 1.16

Calculated Amount of waste disposed by county = [MSW Landfills + CD Landfills] + [Waste Exported out of county to recycling facility or transfer station] - [Waste imported into county to a recycling facility or transfer station]

Landfilled Waste

Solid waste landfilled in the county's name:

Total: 43,483.53

 Waste
 Total

 MSW
 43,483.53

Exported Waste

Solid waste sent outside the county to transfer station or recycling facility and subsequently landfilled:

Total:

0.00

Imported Waste

Solid waste received in the county at transfer station or recycling facility and subsequently landfilled:

Total:

0.00

Facility Name	Tons Received / Tons Transferred
1304-MSWLF-1992 BFI-Charlotte Mtr Speedway Landfill V	5.70 / 0.00
4407-MSWLF-1993 Haywood Co White Oak Landfill	62.00 / 0.00
5703-MSWLF-1992 Macon County Landfill Open	43,415.83 / 0.00
5704T-TRANSFER-2008 Highlands Transfer Station	11,375.03 / 11,375.03

Madison Calculated Total: Population: Tons/Person: 12,826.85 21,446 0.60

Calculated Amount of waste disposed by county = [MSW Landfills + CD Landfills] + [Waste Exported out of county to recycling facility or transfer station] - [Waste imported into county to a recycling facility or transfer station]

Landfilled Waste

Solid waste landfilled in the county's name:

Total: 12,826.85

Waste	Total
MSW	11,588.12
MSW	7.74
CD	1,230.99

Exported Waste

Solid waste sent outside the county to transfer station or recycling facility and subsequently landfilled:

Total: 0.00

Imported Waste

Solid waste received in the county at transfer station or recycling facility and subsequently landfilled:

Total: 0.00

Facility Name	Tons Received / Tons Transferred
1304-MSWLF-1992 BFI-Charlotte Mtr Speedway Landfill V	7.74 / 0.00
5803-CDLF-1995 Madison County C&D Unit	1,230.99 / 0.00
5803T-TRANSFER-2002 Madison County Transfer	12,018.32 / 12,018.32
U0051-MSWLF- Lakeway Recycling and Sanitation	11,588.12 / 0.00

 Martin
 Calculated Total: 24,365.57
 Population: Tons/Person: 21,661
 Tons/Person: 1.12

Calculated Amount of waste disposed by county = [MSW Landfills + CD Landfills] + [Waste Exported out of county to recycling facility or transfer station] - [Waste Imported into county to a recycling facility or transfer station]

Landfilled Waste

Solid waste landfilled in the county's name:

Total: 16,241.25

Waste	Total
MSW	10,288.19
CD	5,953.06

Exported Waste

Solid waste sent outside the county to transfer station or recycling facility and subsequently landfilled:

Total: 8,124.32

Waste	Total
MSW	8,124.32

Imported Waste

Solid waste received in the county at transfer station or recycling facility and subsequently landfilled:

Total: 0.00

Facility Name	Tons Received / Tons Transferre
0703T-TRANSFER-2012 Beaufort Transfer Station	2.67 / 2.67
0803-MSWLF-1993 East Carolina Regional Landfill	10,288.19 / 0.00
5901-CDLF-1995 Martin County C&D Landfill	4,638.46 / 0.00
7404T-MWP-1996 Pitt County Transfer Station	71.80 / 70.02
7406T-TRANSFER-2001 EJE Recycling Transfer Station	8,542.18 / 8,051.64
7407-CDLF-2009 C & D Landfill Inc	1,306.84 / 0.00
9228-CDLF-2001 Red Rock Disposal C&D Landfill	7.76 / 0.00

McDowell

Calculated Total: Population: Tons/Person:
43,822.35

44,688

0.98

Calculated Amount of waste disposed by county = [MSW Landfills + CD Landfills] + [Waste Exported out of county to recycling facility or transfer station] - [Waste imported into county to a recycling facility or transfer station]

Landfilled Waste

Solid waste landfilled in the county's name:

Total: 43,618.86

 Waste
 Total

 MSW
 3.17

 MSW
 43,615.69

Exported Waste

Solid waste sent outside the county to transfer station or recycling facility and subsequently landfilled:

Total: 203.49

Waste	Total	
MSW	203.49	

Imported Waste

Solid waste received in the county at transfer station or recycling facility and subsequently landfilled:

Total:	0.00
--------	------

Facility Name	Tons Received / Tons Transferred
1403-MSWLF-1998 Foothills Environmental Landfill	43,615.69 / 0.00
1805-TRANSFER-2001 GDS Recycling Services	1,736.30 / 203.49
5602T-TRANSFER-1995 McDowell Co Transfer Facility	85,939.08 / 85,939.08
U0048-MSWLF- Union County Landfill dba Upstate Regional Landfill SC	3.17 / 0.00

Mecklenburg

Calculated Total:

Population:

ns/Person:

1,765,702.57

1,121,482

1.57

Calculated Amount of waste disposed by county = [MSW Landfills + CD Landfills] + [Waste Exported out of county to recycling facility or transfer station] - [Waste imported into county to a recycling facility or transfer station]

Landfilled Waste

Solid waste landfilled in the county's name:

Total: 1,644,742.09

Waste	Total
MSW	17,077.57
MSW	1,441,924.12
CD	185,740.40

Exported Waste

Solid waste sent outside the county to transfer station or recycling facility and subsequently landfilled:

Total: 144,721.74

Waste	Total
MSW	144,721.74

Imported Waste

Solid waste received in the county at transfer station or recycling facility and subsequently landfilled:

Total: 23,761.26

Waste	Total
MSW	23,761.26

Facility Name	Tons Received / Tons Transferre
0403-MSWLF-2010 Chambers Development of North Carolina, Inc. (Anson Landfill)	450,908.90 / 0.00
1304-MSWLF-1992 BFI-Charlotte Mtr Speedway Landfill V	848,120.91 / 0.00
1306-CDLF-2000 Highway 49 C&D Landfill & Recycling Greenway Waste	22,148.22 / 0.00
1805-TRANSFER-2001 GDS Recycling Services	2,108.30 / 247.09
3606-CDLF-1995 Gaston County C&D Landfill	10,942.87 / 0.00
3606-MSWLF-1997 Gaston County Landfill	2,246.82 / 0.00
3608-TRANSFER-1993 Waste Management Of Carolinas	15,547.09 / 15,321.69
5504-CDLF-1999 Lake Norman Landfill	30,408.57 / 0.00

6013-CDLF-2021 Greenway Waste Solutions of North Meck	122,217.61 / 0.00
6014-TRANSFER-2009 Queen City Transfer Station	270,103.92 / 266,545.36
6019-MSWLF-2000 Mecklenburg County Landfill	133,176.89 / 0.00
6029-TRANSFER-2012 O'Leary Resource Recovery Center	47,923.69 / 33,955.11
6038-TRANSFER-2020 South Charlotte Transfer Station	135,782.20 / 131,228.36
6204-MSWLF-1995 Uwharrie Env. Reg. Landfill	38.84 / 0.00
7304-MSWLF-1997 Upper Pledmont Regional Landfill	69.82 / 0.00
7606-CDLF-2021 Wall Recycling CDLF	16.93 / 0.00

N 4:4 ala all	Calculated Total: Population: Tons/Person:				
Mitchell	14,148.7	0	14,933	0.95	

Calculated Amount of waste disposed by county = [MSW Landfills + CD Landfills] + [Waste Exported out of county to recycling facility or transfer station] - [Waste imported into county to a recycling facility or transfer station]

Landfilled Waste

Solid waste landfilled in the county's name:

Total: 1,191.43

Waste	Total
MSW	377.26
MSW	814.17

Exported Waste

Solid waste sent outside the county to transfer station or recycling facility and subsequently landfilled:

Total: 12,957.27

Waste	Total
MSW	12,957.27

Imported Waste

Solid waste received in the county at transfer station or recycling facility and subsequently landfilled:

Total:	0.00
otal.	0.00

Facility Name	Tons Received / Tons Transferred
10003T-TRANSFER-1995 Yancey-Mitchell Transfer Station	11,809.63 / 12,926.39
1403-MSWLF-1998 Foothills Environmental Landfill	814.17 / 0.00
1805-TRANSFER-2001 GDS Recycling Services	263.52 / 30.88
U0035-MSWLF- Bristol Landfill VA	377.26 / 0.00

Montgomery

Calculated Total: 51,783.87

Population: 25,782 ons/Person: 2.01

Calculated Amount of waste disposed by county = [MSW Landfills + CD Landfills] + [Waste Exported out of county to recycling facility or transfer station] - [Waste imported into county to a recycling facility or transfer station]

Landfilled Waste

Solid waste landfilled in the county's name:

Total: 51,447.60

Waste	Total
MSW	51,435.34
CD	12.26

Exported Waste

Solid waste sent outside the county to transfer station or recycling facility and subsequently landfilled:

Total: 336.27

Waste	Total
MSW	336.27

Imported Waste

Solid waste received in the county at transfer station or recycling facility and subsequently landfilled:

Total: 0.00

Facility Name	Tons Received / Tons Transferre
1304-MSWLF-1992 BFI-Charlotte Mtr Speedway Landfill V	5.75 / 0.00
1805-TRANSFER-2001 GDS Recycling Services	2,837.48 / 332.54
2609-TRANSFER- Fayetteville, City of Transfer Station	2.83 / 2.83
4120T-TRANSFER- Greensboro, City of Transfer Station	0.90 / 0.90
6204-MSWLF-1995 Uwharrie Env. Reg. Landfill	51,429.59 / 0.00
7606-CDLF-2021 Wall Recycling CDLF	12.26 / 0.00

Moore Calculated Total: 105,337.51 Population: Tons/Person: 1.03

Calculated Amount of waste disposed by county = [MSW Landfills + CD Landfills] + [Waste Exported out of county to recycling facility or transfer station] - [Waste imported into county to a recycling facility or transfer station]

Landfilled Waste

Solid waste landfilled in the county's name:

Total: 92,871.45

Waste	Total
MSW	63,454.64
CD	29,416.81

Exported Waste

M

Solid waste sent outside the county to transfer station or recycling facility and subsequently landfilled:

Total: 12,466.06

Waste	Total
SW	12,466.06

Imported Waste

Solid waste received in the county at transfer station or recycling facility and subsequently landfilled:

Total:	0.00
--------	------

Facility Name	Tons Received / Tons Transferred
0403-MSWLF-2010 Chambers Development of North Carolina, Inc. (Anson Landfill)	2,481.70 / 0.00
2609-TRANSFER- Fayetteville, City of Transfer Station	5,377.02 / 5,377.02
5304T-TRANSFER-1993 Waste Man Lee Co. Transfer Station	2,338.64 / 2,338.64
5305-TRANSFER-2013 Sanford Transfer Station	4,750.40 / 4,750.40
6204-MSWLF-1995 Uwharrie Env. Reg. Landfill	60,972.94 / 0.00
6301-CDLF-1992 Moore County C&D Landfill	29,313.13 / 0.00
6302-TRANSFER-1994 Uwharrie Env Inc/Moore Cty Transfer Station	55,707.06 / 55,707.06
7606-CDLF-2021 Wall Recycling CDLF	1.00 / 0.00

8202-CDLF-1996 Sampson County Disposal, LLC	10.42 / 0.00
9228-CDLF-2001 Red Rock Disposal C&D Landfill	92.26 / 0.00

Nash

Calculated Total: Population: Tons/Person:
111,340.58 95,465 1.17

Calculated Amount of waste disposed by county = [MSW Landfills + CD Landfills] + [Waste Exported out of county to recycling facility or transfer station] - [Waste imported into county to a recycling facility or transfer station]

Landfilled Waste

Solid waste landfilled in the county's name:

Total: 103,866.75

Waste Total
MSW 88,490.87
CD 15,375.88

Exported Waste

Solid waste sent outside the county to transfer station or recycling facility and subsequently landfilled:

Total: 24,813.71

 Waste
 Total

 MSW
 24,813.71

Imported Waste

Solid waste received in the county at transfer station or recycling facility and subsequently landfilled:

Total: 17,339.88

Waste Total
MSW 17,339.88

Tons Received / Tons Transferre
81,559.99 / 0.00
35.50 / 35.50
14,922.26 / 0.00
69,243.51 / 69,244.05
0.00 / 0.00
3.68 / 3.47
430.03 / 0.00
130.28 / 0.00

8202-MSWLF-2000 Sampson County Disposal, LLC	6,800.60 / 0.00
9228-CDLF-2001 Red Rock Disposal C&D Landfill	23.59 / 0.00
9242-TRANSFER-2020 Wall Recycling - Garner Road	147.79 / 136.65
9808T-TRANSFER-2000 Black Creek Road Transfer Station	24,988.28 / 24,638.09

New Hanover

Calculated Total: 402,415.66

opulation: 229,943 ons/Person:

1.75

Calculated Amount of waste disposed by county = [MSW Landfills + CD Landfills] + [Waste Exported out of county to recycling facility or transfer station] - [Waste imported into county to a recycling facility or transfer station]

Landfilled Waste

Solid waste landfilled in the county's name:

Total: 402,326.10

Waste Total
MSW 402,064.19
CD 261.91

Exported Waste

Solid waste sent outside the county to transfer station or recycling facility and subsequently landfilled:

Total: 89.56

Waste	Total
MSW	79.17
CD	10.39

Imported Waste

Solid waste received in the county at transfer station or recycling facility and subsequently landfilled:

Total: 0.00

Facility Name	Tons Received / Tons Transferre
6504-MSWLF-2017 New Hanover County Landfill	373,078.56 / 0.00
6712-TRANSFER-2016 Folkstone C&D Recycling Collection/Transfer Facility	10.39 / 10.39
7103T-TRANSFER-1990 Pender County Transfer Station	98.06 / 79.17
7407-CDLF-2009 C & D Landfill Inc	43.56 / 0.00
8202-CDLF-1996 Sampson County Disposal, LLC	212.31 / 0.00
8202-MSWLF-2000 Sampson County Disposal, LLC	28,985.63 / 0.00
9228-CDLF-2001 Red Rock Disposal C&D Landfill	6.04 / 0.00

Northampton

9,489.56 17,116 0.55

Calculated Amount of waste disposed by county = [MSW Landfills + CD Landfills] + [Waste Exported out of county to recycling facility or transfer station] - [Waste imported into county to a recycling facility or transfer station]

Landfilled Waste

Solid waste landfilled in the county's name:

Total: 1,528.93

Total Waste MSW 1,528.93 Exported Waste

Solid waste sent outside the county to transfer station or recycling facility and subsequently landfilled:

7,960.63 Total:

Waste	Total
MSW	7,960.63

Imported Waste

Solid waste received in the county at transfer station or recycling facility and subsequently landfilled:

0.00 Total:

Facility Name	Tons Received / Tons Transferre
0803-MSWLF-1993 East Carolina Regional Landfill	1,528.93 / 0.00
420ST-TRANSFER-1997 Weldon, Town of Transfer Facility	7,960.63 / 7,960.63

Onslow

Calculated Total:

Population:

ns/Person:

335,022.44 206,530 1.62

Calculated Amount of waste disposed by county = [MSW Landfills + CD Landfills] + [Waste Exported out of county to recycling facility or transfer station] - [Waste imported into county to a recycling facility or transfer station]

Landfilled Waste

Solid waste landfilled in the county's name:

Total:

337,171.16



Exported Waste

Solid waste sent outside the county to transfer station or recycling facility and subsequently landfilled:

Total:

Waste	Total
MSW	962.76

Imported Waste

Solid waste received in the county at transfer station or recycling facility and subsequently landfilled:

Total:

3,111.48

Waste	Total
CD	3,111.48

Facilities Listing County as Source of Waste

Facility Name	Tons Received / Tons Transferred
5203-CDLF-2013 Maysville C & D	43,945.13 / 0.00
5408-TRANSFER-2014 Deep Run Transfer Station	895.74 / 951.67
6708-MSWLF-1997 Camp Lejeune MSW Landfill	18,876.54 / 0.00
6709-MSWLF-1997 Onslow County Landfill	173,494.33 / 0.00
6712-TRANSFER-2016 Folkstone C&D Recycling Collection/Transfer Facility	19,867.38 / 19,867.38
7103T-TRANSFER-1990 Pender County Transfer Station	13.73 / 11.08
7407-CDLF-2009 C & D Landfill Inc	90.76 / 0.00
8202-CDLF-1996 Sampson County Disposal, LLC	1.51 / 0.00

8202-MSWLF-2000 Sampson County Disposal, LLC

962.76

100,762.89 / 0.00

Orange

Calculated Total:

Population:

ons/Person:

75,139.99

148,197

0.51

Calculated Amount of waste disposed by county = [MSW Landfills + CD Landfills] + [Waste Exported out of county to recycling facility or transfer station] - [Waste imported into county to a recycling facility or transfer station]

Landfilled Waste

Solid waste landfilled in the county's name:

Total: 24,743.85

Waste	Total
MSW	189.26
CD	24,554.59

Exported Waste

Solid waste sent outside the county to transfer station or recycling facility and subsequently landfilled:

Total: 50,396.14

Waste	Total
MSW	50,396.14

Imported Waste

Solid waste received in the county at transfer station or recycling facility and subsequently landfilled:

Total:	0.00
C. Con.	0.00

Facility Name	Tons Received / Tons Transferre
0105-CDLF-1998 Cobles C&D Landfill	169.53 / 0.00
3212-TRANSFER-2014 Durham, City of Transfer Station	5,547.83 / 5,511.08
3214T-TRANSFER-2001 Stone Park Court Transfer Station	42,313.07 / 41,717.26
4118T-TRANSFER- Bishop Road Transfer Station	2,822.00 / 2,365.11
6204-MSWLF-1995 Uwharrie Env. Reg. Landfill	1.82 / 0.00
6804-CDLF-2005 Orange County CDLF	22,799.17 / 0.00
7304-MSWLF-1997 Upper Piedmont Regional Landfill	6.55 / 0.00
7607-MSWLF-2015 Great Oak Landfill	106.39 / 0.00

8202-MSWLF-2000 Sampson County Disposal, LLC	74.50 / 0.00
9215T-TRANSFER-1994 Waste Management Of Raleigh/Durham Transfer Station	6,322.98 / 802.69
9228-CDLF-2001 Red Rock Disposal C&D Landfill	1,585.89 / 0.00

Pamlico Calculated Total: Population: Tons/Person: 17,302.13 12,334 1.40

Calculated Amount of waste disposed by county = [MSW Landfills + CD Landfills] + [Waste Exported out of county to recycling facility or transfer station] - [Waste imported into county to a recycling facility or transfer station]

Landfilled Waste

Solid waste landfilled in the county's name:

Total: 17,372.20

Waste	Total
MSW	17,359.43
CD	12.77

Exported Waste

Solid waste sent outside the county to transfer station or recycling facility and subsequently landfilled:

Total: 7.34

Waste	Total
CD	7.34

Imported Waste

Solid waste received in the county at transfer station or recycling facility and subsequently landfilled:

Total: 77.41

Waste	Total
MSW	77.41

Facility Name	Tons Received / Tons Transferred
2509-MSWLF-1999 CRSWMA - Long Term Regional Landfill	17,359.43 / 0.00
6712-TRANSFER-2016 Folkstone C&D Recycling Collection/Transfer Facility	7.34 / 7.34
6903T-TRANSFER-1993 Pamlico County Transfer Station	16,909.79 / 16,909.79
7407-CDLF-2009 C & D Landfill Inc	12.77 / 0.00

Pasquotank

52,596.43

40,629

1.29

Calculated Amount of waste disposed by county = [MSW Landfills + CD Landfills] + [Waste Exported out of county to recycling facility or transfer station] - [Waste imported into county to a recycling facility or transfer station]

Landfilled Waste

Solid waste landfilled in the county's name:

Total: 55,368.73

Waste	Total
MSW	29,207.59
MSW	10,643.24
CD	15,517.90

Exported Waste

Solid waste sent outside the county to transfer station or recycling facility and subsequently landfilled:

Total:	548.17
--------	--------

Waste	Total
MSW	1.25
CD	546.93

Imported Waste

Solid waste received in the county at transfer station or recycling facility and subsequently landfilled:

10tal. 3,320.47	Total:	3,320.47
-----------------	--------	----------

Waste	Total
MSW	3,320.47

Facility Name	Tons Received / Tons Transferre
0803-MSWLF-1993 East Carolina Regional Landfill	10,643.24 / 0.00
2703T-TRANSFER-1996 Currituck Transfer Station	0.39 / 0.39
2706-TRANSFER-2013 Bay Disposal, LLC	654.44 / 546.93
7002-CDLF-1996 Pasquotank County C&D Landfill	15,517.90 / 0.00
7003T-TRANSFER-1994 Pasquotank County Transfer Station	24,584.53 / 24,473.64
7202T-TRANSFER-1995 Perquimans- Chowan-Gates Transfer	0.92 / 0.86
U0039-MSWLF- Atlantic Waste Disposal, Inc. VA #562	29,207.59 / 0.00

Pender 46,680.20 62,978 0.74

Calculated Amount of waste disposed by county = [MSW Landfills] + [Waste Exported out of county to recycling facility or transfer station] - [Waste imported into county to a recycling facility or transfer station]

Landfilled Waste

Waste

Solid waste landfilled in the county's name:

Total:

MSW

CD

43,676.70

298.77



43,676.70	
Total	
43,377.93	

-					
H- W	DOL	ted	1/0/	35	
-		C	W W	0.31	6.50

Solid waste sent outside the county to transfer station or recycling facility and subsequently landfilled:

Total:

CD

Waste Total

3,093.75

3,093.75

Imported Waste

Solid waste received in the county at transfer station or recycling facility and subsequently landfilled:

Total:

90.25

Waste	Total
MSW	90.25

Facility Name	Tons Received / Tons Transferred
5203-CDLF-2013 Maysville C & D	211.58 / 0.00
6504-MSWLF-2017 New Hanover County Landfill	1,276.16 / 0.00
6712-TRANSFER-2016 Folkstone C&D Recycling Collection/Transfer Facility	3,093.75 / 3,093.75
7103T-TRANSFER-1990 Pender County Transfer Station	37,116.49 / 29,965.61
8202-CDLF-1996 Sampson County Disposal, LLC	82.69 / 0.00
8202-MSWLF-2000 Sampson County Disposal, LLC	42,101.77 / 0.00
9228-CDLF-2001 Red Rock Disposal C&D Landfill	4.50 / 0.00

PerquimansCalculated Total:
6,219.02Population:
13,251Tons/Person:
0.47

Calculated Amount of waste disposed by county = [MSW Landfills + CD Landfills] + [Waste Exported out of county to recycling facility or transfer station] - [Waste imported into county to a recycling facility or transfer station]

Landfilled Waste

Solid waste landfilled in the county's name:

Total: 24,479.12

 Waste
 Total

 MSW
 24,479.12

Exported Waste

Solid waste sent outside the county to transfer station or recycling facility and subsequently landfilled:

Total: 0.00

Imported Waste

Solid waste received in the county at transfer station or recycling facility and subsequently landfilled:

Total: 18,260.10

 Waste
 Total

 MSW
 18,260.10

Facility Name	Tons Received / Tons Transferred
0803-MSWLF-1993 East Carolina Regional Landfill	24,479.12 / 0.00
7202T-TRANSFER-1995 Perquimans- Chowan-Gates Transfer	11,224.76 / 10,435.07

Person Calculated Total: Population: Tons/Person: 50,553.68 39,486 1.28

Calculated Amount of waste disposed by county = [MSW Landfills + CD Landfills] + [Waste Exported out of county to recycling facility or transfer station] - [Waste imported into county to a recycling facility or transfer station]

Landfilled Waste

Solid waste landfilled in the county's name:

Total: 49,727.05

Waste	Total
MSW	49,725.05
CD	2.00

Exported Waste

Solid waste sent outside the county to transfer station or recycling facility and subsequently landfilled:

Total: 826.63

Waste	Total
MSW	826.63

Imported Waste

Solid waste received in the county at transfer station or recycling facility and subsequently landfilled:

Total: 0.00

Facility Name	Tons Received / Tons Transferred
4117-CDLF-2008 A-1 Sandrock C&D Landfill	2.00 / 0.00
7304-MSWLF-1997 Upper Pledmont Regional Landfill	49,721.70 / 0.00
7607-MSWLF-2015 Great Oak Landfill	3.35 / 0.00
U0107-TRANS- First Piedmont Corporation Ringgold Transfer Station	826.63 / 826.63
THE BOOK TO THE STATE OF THE ST	

 Pitt
 Calculated Total: 172,395.13
 Population: Tons/Person: 1.00

Calculated Amount of waste disposed by county = [MSW Landfills + CD Landfills] + [Waste Exported out of county to recycling facility or transfer station] - [Waste imported into county to a recycling facility or transfer station]

Landfilled Waste

Solid waste landfilled in the county's name:

Total: 190,434.06

Waste	Total
MSW	161,373.15
CD	29,060.91

Exported Waste

Solid waste sent outside the county to transfer station or recycling facility and subsequently landfilled:

Total: 2,387.56

Waste	Total
MSW	2,387.56

Imported Waste

Solid waste received in the county at transfer station or recycling facility and subsequently landfilled:

Total: 20,426.49

Waste	Total
MSW	20,426.49

Facility Name	Tons Received / Tons Transferre
0703T-TRANSFER-2012 Beaufort Transfer Station	1,323.01 / 1,323.01
0803-MSWLF-1993 East Carolina Regional Landfill	158,673.16 / 0.00
5408-TRANSFER-2014 Deep Run Transfer Station	5.68 / 6.03
7404T-MWP-1996 Pitt County Transfer Station	136,688.78 / 133,291.19
7406T-TRANSFER-2001 EJE Recycling Transfer Station	11,491.22 / 10,831.33
7407-CDLF-2009 C & D Landfill Inc	29,054.68 / 0.00
7607-MSWLF-2015 Great Oak Landfill	1,237.83 / 0.00
8202-CDLF-1996 Sampson County Disposal, LLC	4.89 / 0.00

8202-MSWLF-2000 Sampson County Disposal, LLC	1,462.16 / 0.00
9228-CDLF-2001 Red Rock Disposal C&D Landfill	1.34 / 0.00
9808T-TRANSFER-2000 Black Creek Road Transfer Station	1,073.56 / 1,058.51

D - II.	Calculated Total:	Population:	n: Tons/Person: 9,559 1.25	
Polk	24,528.41	19,559	1.25	


Calculated Amount of waste disposed by county = [MSW Landfills + CD Landfills] + [Waste Exported out of county to recycling facility or transfer station] - [Waste imported into county to a recycling facility or transfer station]

Landfilled Waste

Solid waste landfilled in the county's name:

Total:

24,528.41



Exported Waste

Solid waste sent outside the county to transfer station or recycling facility and subsequently landfilled:

0.00

Total:

Imported Waste

Solid waste received in the county at transfer station or recycling facility and subsequently landfilled:

Total:

0.00

Randolph

126,723.88

145,044


0.87

Calculated Amount of waste disposed by county = [MSW Landfills + CD Landfills] + [Waste Exported out of county to recycling facility or transfer station] - [Waste imported into county to a recycling facility or transfer station]

Landfilled Waste

Solid waste landfilled in the county's name:

Total: 126,654.49



Exported Waste

Solid waste sent outside the county to transfer station or recycling facility and subsequently landfilled:

Total: 69.39

Waste	Total
MSW	57.88
CD	11.51

Imported Waste

Solid waste received in the county at transfer station or recycling facility and subsequently landfilled:

0.00 Total:

Facility Name	Tons Received / Tons Transferre
0105-CDLF-1998 Cobles C&D Landfill	124.63 / 0.00
1304-MSWLF-1992 BFI-Charlotte Mtr Speedway Landfill V	21.57 / 0.00
3416T-TRANSFER- Overdale Road Transfer Station	3.70 / 3.70
4116-CDLF-2012 WI High Point Landfill, LLC	180.79 / 0.00
4117-CDLF-2008 A-1 Sandrock C&D Landfill	1,207.53 / 0.00
4120T-TRANSFER- Greensboro, City of Transfer Station	54.18 / 54.18
4122T-TRANSFER-2012 WI Burnt Poplar Transfer LLC	11.39 / 11.51
6204-MSWLF-1995 Uwharrie Env. Reg. Landfill	17,717.90 / 0.00

7605T-TRANSFER-2002 Asheboro, City of Recycling/SW Transfer Station	11,938.16 / 13,812.74
7606-CDLF-2021 Wall Recycling CDLF	21,635.32 / 0.00
7607-MSWLF-2015 Great Oak Landfill	85,719.29 / 0.00
9228-CDLF-2001 Red Rock Disposal C&D Landfill	47.46 / 0.00


Richmond Calculated Total: Population: Tons/Person: 65,362.23 42,522 1.54

Calculated Amount of waste disposed by county = [MSW Landfills + CD Landfills] + [Waste Exported out of county to recycling facility or transfer station] - [Waste imported into county to a recycling facility or transfer station]

Landfilled Waste

Solid waste landfilled in the county's name:

Total: 63,805.07



Exported Waste

Solid waste sent outside the county to transfer station or recycling facility and subsequently landfilled:

Total: 1,557.16

Waste	Total
MSW	1,557.16

Imported Waste

Solid waste received in the county at transfer station or recycling facility and subsequently landfilled:

Total: 0.00

Facility Name	Tons Received / Tons Transferre
0403-MSWLF-2010 Chambers Development of North Carolina, Inc. (Anson Landfill)	22,213.80 / 0.00
2609-TRANSFER- Fayetteville, City of Transfer Station	450.12 / 450.12
5304T-TRANSFER-1993 Waste Man Lee Co. Transfer Station	816.19 / 816.19
5305-TRANSFER-2013 Sanford Transfer Station	282.58 / 282.58
6204-MSWLF-1995 Uwharrie Env. Reg. Landfill	41,568.49 / 0.00
7607-MSWLF-2015 Great Oak Landfill	1.97 / 0.00
7703T-TRANSFER-1994 Richmond County Transfer Facility	38,251.04 / 39,624.38
8302T-TRANSFER-1997 Scotland County Transfer Station	0.22 / 0.22

9014-TRANSFER-2014 Waste Connections Monroe Transfer Station	7.72 / 8.06
9228-CDLF-2001 Red Rock Disposal C&D Landfill	20.81 / 0.00

Robeson

Calculated Total: 185,046.63

Population:

ons/Person:

116,485 1.59

Calculated Amount of waste disposed by county = [MSW Landfills + CD Landfills] + [Waste Exported out of county to recycling facility or transfer station] - [Waste imported into county to a recycling facility or transfer station]

Landfilled Waste

Solid waste landfilled in the county's name:

Total: 169,302.04

Waste Total
MSW 139,344.25
CD 29,957.79

Exported Waste

Solid waste sent outside the county to transfer station or recycling facility and subsequently landfilled;

Total: 15,744.59

Waste	Total
MSW	15,744.59

Imported Waste

Solid waste received in the county at transfer station or recycling facility and subsequently landfilled:

Total:	0.00
11.56.5530 (1)	0.00

Facility Name	Tons Received / Tons Transfero
0403-MSWLF-2010 Chambers Development of North Carolina, Inc. (Anson Landfill)	150.90 / 0.00
2609-TRANSFER- Fayetteville, City of Transfer Station	15,009.04 / 15,009.04
7607-MSWLF-2015 Great Oak Landfill	21.73 / 0.00
7803-CDLF-1997 Robeson County CDLF	29,733.25 / 0.00
7803-MSWLF-1997 Robeson County Landfill	127,341.21 / 0.00
8202-CDLF-1996 Sampson County Disposal, LLC	2.03 / 0.00
8202-MSWLF-2000 Sampson County Disposal, LLC	13,830.41 / 0.00
8301-CDLF-1997 Scotland County CDLF	213.55 / 0.00

8302T-TRANSFER-1997 Scotland County Transfer Station	740.81 / 735.55
9228-CDLF-2001 Red Rock Disposal C&D Landfill	8.96 / 0.00

Rockingham

Calculated Total: 149,806.77

opulation:

ns/Person:

91,706 1.63

Calculated Amount of waste disposed by county = [MSW Landfills + CD Landfills] + [Waste Exported out of county to recycling facility or transfer station] - [Waste imported into county to a recycling facility or transfer station]

Landfilled Waste

Solid waste landfilled in the county's name:

Total: 145,754.32



Exported Waste

Solid waste sent outside the county to transfer station or recycling facility and subsequently landfilled:

Total: 4,052.45

Waste	Total
MSW	4,052.45

Imported Waste

Solid waste received in the county at transfer station or recycling facility and subsequently landfilled:

Total:	0.00

Facility Name	Tons Received / Tons Transferred
4117-CDLF-2008 A-1 Sandrock C&D Landfill	408.26 / 0.00
4118T-TRANSFER- Bishop Road Transfer Station	2,181.00 / 1,827.89
4120T-TRANSFER- Greensboro, City of Transfer Station	65.42 / 65.42
6204-MSWLF-1995 Uwharrie Env. Reg. Landfill	28.40 / 0.00
7606-CDLF-2021 Wall Recycling CDLF	129.27 / 0.00
7607-MSWLF-2015 Great Oak Landfill	34,004.80 / 0.00
7902T-TRANSFER-1991 Rockingham CountyTransfer Facility	7,174.65 / 7,174.65
7903T-TRANSFER-1991 Eden, City of Transfer Station	6,784.46 / 6,784.46

7904-M5WLF-1995 Rockingham County Landfill	110,263.86 / 0.00
8202-MSWLF-2000 Sampson County Disposal, LLC	919.73 / 0.00
U0107-TRANS- First Piedmont Corporation Binggold Transfer Station	2,159.14 / 2,159.14

Rowan Calculated Total: Population: Tons/Person: 207,496.44 147,799 1.40

Calculated Amount of waste disposed by county = [MSW Landfills + CD Landfills] + [Waste Exported out of county to recycling facility or transfer station] - [Waste imported into county to a recycling facility or transfer station]

Landfilled Waste

Solid waste landfilled in the county's name:

Total: 234,601.18

Waste	Total
MSW	234,562.24
CD	38.94

Exported Waste

Solid waste sent outside the county to transfer station or recycling facility and subsequently landfilled:

Total: 127.18

Waste	Total
MSW	127.18

Imported Waste

Solid waste received in the county at transfer station or recycling facility and subsequently landfilled:

Total: 27,231.92

Waste	Total
MSW	27,231.92

Facility Name	Tons Received / Tons Transferre
0403-MSWLF-2010 Chambers Development of North Carolina, Inc. (Anson Landfill)	16.40 / 0.00
1304-MSWLF-1992 BFI-Charlotte Mtr Speedway Landfill V	1,565.42 / 0.00
1805-TRANSFER-2001 GDS Recycling Services	1,038.34 / 121.69
3416T-TRANSFER- Overdale Road Transfer Station	5.49 / 5.49
5504-CDLF-1999 Lake Norman Landfill	4.37 / 0.00
6204-MSWLF-1995 Uwharrie Env. Reg. Landfill	875.81 / 0.00
7606-CDLF-2021 Wall Recycling CDLF	34.57 / 0.00
7607-MSWLF-2015 Great Oak Landfill	83,557.49 / 0.00

8003-M5WLF-1988 Rowan County Landfill	148,547.12 / 0.00
8004T-TRANSFER-1995 East Spencer Waste Transfer Facility	18,230.44 / 18,178.34

Rutherford Calculated Total: Population: Tons/Person: 62,980.82 64,263 0.98

Calculated Amount of waste disposed by county = [MSW Landfills + CD Landfills] + [Waste Exported out of county to recycling facility or transfer station] - [Waste imported into county to a recycling facility or transfer station]

Landfilled Waste

Solid waste landfilled in the county's name:

Total: 62,974.72

Waste	Total
MSW	64.60
MSW	47,730.17
CD	15,179.95

Exported Waste

Solid waste sent outside the county to transfer station or recycling facility and subsequently landfilled:

Total: 6.10

Waste	Total
MSW	6.10

Imported Waste

Solid waste received in the county at transfer station or recycling facility and subsequently landfilled:

Total:	0.00
--------	------

Facility Name	Tons Received / Tons Transferred
1304-MSWLF-1992 BFI-Charlotte Mtr Speedway Landfill V	1.69 / 0.00
1403-MSWLF-1998 Foothills Environmental Landfill	47,728.48 / 0.00
1805-TRANSFER-2001 GDS Recycling Services	52.05 / 6.10
8103-CDLF-2002 Rutherford County C&D	15,179.95 / 0.00
8104T-TRANSFER-1998 Rutherford County Transfer Facility	48,140.31 / 48,140.31
U0048-MSWLF- Union County Landfill dba Upstate Regional Landfill SC	64.60 / 0.00

Sampson Calculated Total: Population: Tons/Person: 65,614.14 59,019 1.11

Calculated Amount of waste disposed by county = [MSW Landfills + CD Landfills] + [Waste Exported out of county to recycling facility or transfer station] - [Waste imported into county to a recycling facility or transfer station]

Landfilled Waste

Solid waste landfilled in the county's name:

Total:

60,922.61 te Total

Waste	Total
MSW	60,845.02
CD	77.59

Exported Waste

Solid waste sent outside the county to transfer station or recycling facility and subsequently landfilled:

Total: 4,691.53

Waste	Total
MSW	4,691.53

Imported Waste

Solid waste received in the county at transfer station or recycling facility and subsequently landfilled:

Total: 0.00

Facility Name	Tons Received / Tons Transferred
2609-TRANSFER- Fayetteville, City of Transfer Station	4,691.53 / 4,691.53
8202-CDLF-1996 Sampson County Disposal, LLC	29.60 / 0.00
8202-MSWLF-2000 Sampson County Disposal, LLC	60,845.02 / 0.00
9228-CDLF-2001 Red Rock Disposal C&D Landfill	47.99 / 0.00

Scotland 36,643.43

33,292

1.10

Calculated Amount of waste disposed by county = [MSW Landfills + CD Landfills] + [Waste Exported out of county to recycling facility or transfer station] - [Waste imported into county to a recycling facility or transfer station]

Landfilled Waste

Solid waste landfilled in the county's name:

37,169.07 Total:

Waste	Total
MSW	30,890.51
CD	6,278.56

Exported Waste

Solid waste sent outside the county to transfer station or recycling facility and subsequently landfilled:

Total: 210.96

Waste	Total
MSW	210.96

Imported Waste

Solid waste received in the county at transfer station or recycling facility and subsequently landfilled:

Total: 736.60

Waste	Total
MSW	736.60

Facility Name	Tons Received / Tons Transferred
0403-MSWLF-2010 Chambers Development of North Carolina, Inc. (Anson Landfill)	200.50 / 0.00
2609-TRANSFER- Fayetteville, City of Transfer Station	210.96 / 210.96
6204-MSWLF-1995 Uwharrie Env. Reg. Landfill	30,690.01 / 0.00
8202-CDLF-1996 Sampson County Disposal, LLC	9.91 / 0.00
8301-CDLF-1997 Scotland County CDLF	6,268.65 / 0.00
8302T-TRANSFER-1997 Scotland County Transfer Station	30,167.43 / 29,953.41


 Stanly
 Calculated Total: 84,752.53
 Population: Tons/Person: 62,659
 Tons/Person: 1.35

Calculated Amount of waste disposed by county = [MSW Landfills + CD Landfills] + [Waste Exported out of county to recycling facility or transfer station] - [Waste imported into county to a recycling facility or transfer station]

Landfilled Waste

Solid waste landfilled in the county's name:

Total: 80,856.38



Exported Waste

Solid waste sent outside the county to transfer station or recycling facility and subsequently landfilled:

Total: 3,896.15

Waste	Total
MSW	3,896.15

Imported Waste

Solid waste received in the county at transfer station or recycling facility and subsequently landfilled:

Total: 0.00

Facility Name	Tons Received / Tons Transferred
0403-MSWLF-2010 Chambers Development of North Carolina, Inc. (Anson Landfill)	24.40 / 0.00
1304-MSWLF-1992 BFI-Charlotte Mtr Speedway Landfill V	1.30 / 0.00
6204-MSWLF-1995 Uwharrie Env. Reg. Landfill	8,799.79 / 0.00
7606-CDLF-2021 Wall Recycling CDLF	36.10 / 0.00
8003-MSWLF-1988 Rowan County Landfill	1.38 / 0.00
8004T-TRANSFER-1995 East Spencer Waste Transfer Facility	3,788.38 / 3,777.55
8202-MSWLF-2000 Sampson County Disposal, LLC	1.88 / 0.00
8401-CDLF-1997 Albemarle, City of CDLF	17,984.12 / 0.00

8401-MSWLF-1999 Albemarle, City of Landfill	54,007.41 / 0.00
9014-TRANSFER-2014 Waste Connections Monroe Transfer Station	113.66 / 118.59

Stokes Calculated Total: Population: Tons/Person: 17,326.59 44,884 0.39

Calculated Amount of waste disposed by county = [MSW Landfills + CD Landfills] + [Waste Exported out of county to recycling facility or transfer station] - [Waste imported into county to a recycling facility or transfer station]

Landfilled Waste

Solid waste landfilled in the county's name:

Total: 16,684.55

Waste Total
MSW 16,491.30
CD 193.25

Exported Waste

Solid waste sent outside the county to transfer station or recycling facility and subsequently landfilled:

Total: 642.04

Waste	Total
MSW	642.04

Imported Waste

Solid waste received in the county at transfer station or recycling facility and subsequently landfilled:

Total: 0.00

Facility Name	Tons Received / Tons Transferred
3402-MSWLF-1997 Hanes Mill Road Landfill	16,340.31 / 0.00
3416T-TRANSFER- Overdale Road Transfer Station	609.10 / 609.10
4117-CDLF-2008 A-1 Sandrock C&D Landfill	193.25 / 0.00
4120T-TRANSFER- Greensboro, City of Transfer Station	32.94 / 32.94
7607-MSWLF-2015 Great Oak Landfill	143.50 / 0.00
8202-MSWLF-2000 Sampson County Disposal, LLC	7.49 / 0.00

C	Calculated Total:	Population:	Tons/Person:
Surry	66,715.60	71,401	0.93

Calculated Amount of waste disposed by county = [MSW Landfills + CD Landfills] + [Waste Exported out of county to recycling facility or transfer station] - [Waste imported into county to a recycling facility or transfer station]

Landfilled Waste

Solid waste landfilled in the county's name:

Total: 66,425.05

Waste	Total
MSW	529.71
MSW	65,890.39
CD	4.95

Exported Waste

Solid waste sent outside the county to transfer station or recycling facility and subsequently landfilled:

Total: 290.55

Waste	Total
MSW	290.55

Imported Waste

Solid waste received in the county at transfer station or recycling facility and subsequently landfilled:

Total: 0.00

Facility Name	Tons Received / Tons Transferred
1403-MSWLF-1998 Foothills Environmental Landfill	258.87 / 0.00
3416T-TRANSFER- Overdale Road Transfer Station	290.55 / 290.55
4117-CDLF-2008 A-1 Sandrock C&D Landfill	4.95 / 0.00
8606-MSWLF-1998 Surry County MSWLF	65,631.52 / 0.00
U0051-MSWLF- Lakeway Recycling and Sanitation	529.71 / 0.00

Swain

Calculated Total: Population: Tons/Person:
9,516.17
14,284
0.67

Calculated Amount of waste disposed by county = [MSW Landfills + CD Landfills] + [Waste Exported out of county to recycling facility or transfer station] - [Waste imported into county to a recycling facility or transfer station]

Landfilled Waste

Solid waste landfilled in the county's name:

Total: 9,516.17

Waste	Total
MSW	109.16
MSW	9,407.01

Exported Waste

Solid waste sent outside the county to transfer station or recycling facility and subsequently landfilled:

Total: 0.00

Imported Waste

Solid waste received in the county at transfer station or recycling facility and subsequently landfilled:

Total: 0.00

Facility Name	Tons Received / Tons Transferred
4407-MSWLF-1993 Haywood Co White Oak Landfill	109.16 / 0.00
8702T-TRANSFER- Swain County Transfer Facility	9,313.41 / 9,313.41
U0038-MSWLF- R & B Landfill	9,407.01 / 0.00

Transylvania

Calculated Total: 34,515.87 Population: 33,361 ns/Person:

1.03

Calculated Amount of waste disposed by county = [MSW Landfills + CD Landfills] + [Waste Exported out of county to recycling facility or transfer station] - [Waste imported into county to a recycling facility or transfer station]

Landfilled Waste

Solid waste landfilled in the county's name:

Total:

33,613.11

Waste Total
MSW 33,613.11

Exported Waste

Solid waste sent outside the county to transfer station or recycling facility and subsequently landfilled:

Total: 902.76

Waste	Total
MSW	902.76

Imported Waste

Solid waste received in the county at transfer station or recycling facility and subsequently landfilled:

Total: 0.00

Facility Name	Tons Received / Tons Transferre
1104-TRANSFER-1993 Waste Management Of Asheville	902.76 / 902.76
4407-MSWLF-1993 Haywood Co White Oak Landfill	354.91 / 0.00
8807-MSWLF-1990 Transylvania County Landfill	33,258.20 / 0.00

Tyrrell 2,460.50 3,226 0.76

Calculated Amount of waste disposed by county = [MSW Landfills + CD Landfills] + [Waste Exported out of county to recycling facility or transfer station] - [Waste imported into county to a recycling facility or transfer station]

Landfilled Waste

Solid waste landfilled in the county's name:

Total: 2,434.91

Waste	Total
MSW	2,339.12
CD	95.79

Exported Waste

Solid waste sent outside the county to transfer station or recycling facility and subsequently landfilled:

Total: 25.59

Waste	Total
MSW	25.59

Imported Waste

Solid waste received in the county at transfer station or recycling facility and subsequently landfilled:

Total:	0.00

Facility Name	Tons Received / Tons Transferred
0803-MSWLF-1993 East Carolina Regional Landfill	2,339.12 / 0.00
7406T-TRANSFER-2001 EJE Recycling Transfer Station	27.15 / 25.59
7407-CDLF-2009 C & D Landfill Inc	95.79 / 0.00

Union Calculated Total: Population: Tons/Person: 380,423.93 242,948 1.57

Calculated Amount of waste disposed by county = [MSW Landfills + CD Landfills] + [Waste Exported out of county to recycling facility or transfer station] - [Waste imported into county to a recycling facility or transfer station]

Landfilled Waste

Solid waste landfilled in the county's name:

Total: 386,935.17

Waste Total
MSW 311,751.24
CD 75,183.93

Exported Waste

Solid waste sent outside the county to transfer station or recycling facility and subsequently landfilled:

Total: 2,861.76

Waste	Total
MSW	2,861.76

Imported Waste

Solid waste received in the county at transfer station or recycling facility and subsequently landfilled:

Total: 9,373.01

Waste	Total
MSW	9,373.01

Facility Name	Tons Received / Tons Transferred
0403-MSWLF-2010 Chambers Development of North Carolina, Inc. (Anson Landfill)	308,452.70 / 0.00
1304-MSWLF-1992 BFI-Charlotte Mtr Speedway Landfill V	538.81 / 0.00
3608-TRANSFER-1993 Waste Management Of Carolinas	2.56 / 2.52
6014-TRANSFER-2009 Queen City Transfer Station	2.83 / 2.79
G019-MSWLF-2000 Mecklenburg County Landfill	2,704.87 / 0.00
6029-TRANSFER-2012 O'Leary Resource Recovery Center	451.37 / 319.81
6038-TRANSFER-2020 South Charlotte Transfer Station	5.98 / 5.78
6204-MSWLF-1995 Uwharrie Env. Reg. Landfill	1.30 / 0.00

7607-MSWLF-2015 Great Oak Landfill	53.56 / 0.00
9001-CDLF-1998 Union County C&D	75,183.93 / 0.00
9005T-TRANSFER-1999 Union County Transfer Station	152,927.65 / 152,927.65
9014-TRANSFER-2014 Waste Connections Monroe Transfer Station	92,102.76 / 96,099.89
U0045-TRANS- Fort Mill Transfer Station SC	2,723.02 / 2,530.86

Marana		ted Total: Po		Tons/Person:
Vance		44,334.09	42,270	1.05

Calculated Amount of waste disposed by county = [MSW Landfills + CD Landfills] + [Waste Exported out of county to recycling facility or transfer station] - [Waste imported into county to a recycling facility or transfer station]

Landfilled Waste

Solid waste landfilled in the county's name:

Total: 55,519.60

 Waste
 Total

 MSW
 55,519.60

Exported Waste

Solid waste sent outside the county to transfer station or recycling facility and subsequently landfilled:

Total: 0.25

Waste	Total
MSW	0.25

Imported Waste

Solid waste received in the county at transfer station or recycling facility and subsequently landfilled:

Total: 11,185.76

Waste	Total	
MSW	11,185.76	

Facility Name	Tons Received / Tons Transferred
3901-MSWLF-2012 Oxford Subtitle D MSWLF	2,862.30 / 0.00
4205T-TRANSFER-1997 Weldon, Town of Transfer Facility	0.25 / 0.25
7304-MSWLF-1997 Upper Piedmont Regional Landfill	52,272.23 / 0.00
7607-MSWLF-2015 Great Oak Landfill	17.75 / 0.00
8202-MSWLF-2000 Sampson County Disposal, LLC	367.32 / 0.00
9102T-TRANSFER-1997 Vance County Transfer Station	38,430.36 / 38,430.36

Wake Calculated Total: Population: Tons/Person: 1,826,768.59 Tons/Person: 1.59

Calculated Amount of waste disposed by county = [MSW Landfills + CD Landfills] + [Waste Exported out of county to recycling facility or transfer station] - [Waste imported into county to a recycling facility or transfer station]

Landfilled Waste

Solid waste landfilled in the county's name:

Total: 1,796,744.63

Waste	Total	
MSW	159.55	
MSW	887,967.35	
CD	908,617.73	

Exported Waste

Solid waste sent outside the county to transfer station or recycling facility and subsequently landfilled:

Total: 37,751.31

MSW	37,751.31	
Waste	Total	

Imported Waste

Solid waste received in the county at transfer station or recycling facility and subsequently landfilled:

Total: 7,727.36

Waste	Total	
MSW	7,360.13	
CD	367.23	

Facility Name	Tons Received / Tons Transferred
1304-MSWLF-1992 BFI-Charlotte Mtr Speedway Landfill V	0.74 / 0.00
3212-TRANSFER-2014 Durham, City of Transfer Station	9.46 / 9.40
3214T-TRANSFER-2001 Stone Park Court Transfer Station	38,231.22 / 37,692.88
3503-TRANSFER- Franklin County Transfer Station	32.78 / 33.24
5304T-TRANSFER-1993 Waste Man Lee Co. Transfer Station	15.79 / 15.79
6204-MSWLF-1995 Uwharrie Env. Reg. Landfill	12.46 / 0.00
7304-MSWLF-1997 Upper Piedmont Regional Landfill	117,756.92 / 0.00
7606-CDLF-2021 Wall Recycling CDLF	1.00 / 0.00
7606-CDLF-2021 Wall Recycling CDLF	1.00 / 0.00

7607-MSWLF-2015 Great Oak Landfill	80,799.94 / 0.00
8202-CDLF-1996 Sampson County Disposal, LLC	0.20 / 0.00
8202-MSWLF-2000 Sampson County Disposal, LLC	144,326.13 / 0.00
9211T-TRANSFER-1990 Cary, Town of Transfer Station	1,621.89 / 1,621.89
9215T-TRANSFER-1994 Waste Management Of Raleigh/Durham Transfer Station	77,495.77 / 9,837.96
9217-TRANSFER-1994 WI Garner Transfer Station	39,403.54 / 39,403.54
9222-MSWLF-2008 Wake County South Wake MSWLF	545,071.16 / 0.00
9226-CDLF-2020 Shotwell Landfill, Inc	139,683.48 / 0.00

Warren Calculated Total: Population: Tons/Person: 9,308.52 18,850 0.49

Calculated Amount of waste disposed by county = [MSW Landfills + CD Landfills] + [Waste Exported out of county to recycling facility or transfer station] - [Waste imported into county to a recycling facility or transfer station]

Landfilled Waste

Solid waste landfilled in the county's name:

Total: 7,622.45

Waste	Total
MSW	7,618.41
CD	4.04

Exported Waste

Solid waste sent outside the county to transfer station or recycling facility and subsequently landfilled:

Total: 1,686.07

Waste	Total	
MSW	1,686.07	

Imported Waste

Solid waste received in the county at transfer station or recycling facility and subsequently landfilled:

Total:	0.00
--------	------

Facility Name	Tons Received / Tons Transferred
9102T-TRANSFER-1997 Vance County Transfer Station	1,686.07 / 1,686.07
9228-CDLF-2001 Red Rock Disposal C&D Landfill	4.04 / 0.00
9302T-TRANSFER-1995 Warren County Transfer Station	7,608.50 / 8,658.50
U0024-MSWLF- Brunswick Waste Management Facility LLC VA	7,618.41 / 0.00

Washington

132.17

7,708.55

10,789

0.71

Calculated Amount of waste disposed by county = [MSW Landfills + CD Landfills] + [Waste Exported out of county to recycling facility or transfer station] - [Waste imported into county to a recycling facility or transfer station]

Landfilled Waste

Waste

Total:

MSW

CD

Solid waste landfilled in the county's name:

I	
ı	
١	

7,576.38

6,834.92

741.46

Total

Exported Waste Solid waste sent outside the county to transfer station or recycling facility and

subsequently landfilled:

Total:

Waste	Total
1SW	132.17

Imported Waste

Solid waste received in the county at transfer station or recycling facility and subsequently landfilled:

Total: 0.00

Facility Name	Tons Received / Tons Transferred
0803-MSWLF-1993 East Carolina Regional Landfill	6,834.92 / 0.00
7406T-TRANSFER-2001 EJE Recycling Transfer Station	140.22 / 132.17
7407-CDLF-2009 C & D Landfill Inc	3.52 / 0.00
9404-CDLF-1996 Washington County C&D Landfill	737.94 / 0.00

Watauga Calculated Total: Population: Tons/Person: 63,414.70 54,361 1.17

Calculated Amount of waste disposed by county = [MSW Landfills + CD Landfills] + [Waste Exported out of county to recycling facility or transfer station] - [Waste imported into county to a recycling facility or transfer station]

Landfilled Waste

Solid waste landfilled in the county's name:

Total: 63,211.16

Waste	Total
MSW	0.00
MSW	51,153.86
MSW	12,057.30

Exported Waste

Solid waste sent outside the county to transfer station or recycling facility and subsequently landfilled:

Total: 203.54

Waste	Total
MSW	203.54

Imported Waste

Solid waste received in the county at transfer station or recycling facility and subsequently landfilled:

Total:	0.00
--------	------

Facility Name	Tons Received / Tons Transferred
1403-MSWLF-1998 Foothills Environmental Landfill	12,057.30 / 0.00
1805-TRANSFER-2001 GDS Recycling Services	1,736.77 / 203.54
9503T-TRANSFER-1996 Watauga Co Transfer Facility	50,822.80 / 50,822.80
U0035-MSWLF- Bristol Landfill VA	0.00 / 0.00
U0118-MSWLF- Eco Safe Landfill	51,153.86 / 0.00

Wayne Calculated Total: Population: Tons/Person: 188,043.17 117,662 1.60

Calculated Amount of waste disposed by county = [MSW Landfills + CD Landfills] + [Waste Exported out of county to recycling facility or transfer station] - [Waste imported into county to a recycling facility or transfer station]

Landfilled Waste

Solid waste landfilled in the county's name:

Total: 172,607.46



Exported Waste

Solid waste sent outside the county to transfer station or recycling facility and subsequently landfilled:

Total: 15,435.71

Waste	Total
MSW	15,435.71

Imported Waste

Solid waste received in the county at transfer station or recycling facility and subsequently landfilled:

0.00

Facility Name	Tons Received / Tons Transferred
0803-MSWLF-1993 East Carolina Regional Landfill	7.01 / 0.00
5408-TRANSFER-2014 Deep Run Transfer Station	2,188.47 / 2,325.12
6204-MSWLF-1995 Uwharrie Env. Reg. Landfill	554.48 / 0.00
7407-CDLF-2009 C & D Landfill Inc	3.79 / 0.00
7607-MSWLF-2015 Great Oak Landfill	12.07 / 0.00
8202-MSWLF-2000 Sampson County Disposal, LLC	44,890.29 / 0.00
9228-CDLF-2001 Red Rock Disposal C&D Landfill	1.43 / 0.00
9231-CDLF-2012 Brownfield Road C&D Landfill	2,106.75 / 0.00

9242-TRANSFER-2020 Wall Recycling - Garner Road	199.59 / 184.54
9601-CDLF-1997 Wayne County CDLF	27,470.30 / 0.00
9606-MSWLF-1998 Wayne County Landfill	97,561.34 / 0.00
9607T-TRANSFER-1997 Goldsboro, City of Transfer Station	12,751.01 / 12,751.01
9808T-TRANSFER-2000 Black Creek Road Transfer Station	13,109.77 / 12,926.05

Wilkes

Calculated Total:

Population:

ons/Person:

67,846.18 65,809

1.03

Calculated Amount of waste disposed by county = [MSW Landfills + CD Landfills] + [Waste Exported out of county to recycling facility or transfer station] - [Waste imported into county to a recycling facility or transfer station]

Landfilled Waste

Total:

Solid waste landfilled in the county's name:

67,840.47

Waste Total MSW 67,840.47 Exported Waste

Solid waste sent outside the county to transfer station or recycling facility and subsequently landfilled:

Total: 5.71

Waste	Total
MSW	5.71

Imported Waste

Solid waste received in the county at transfer station or recycling facility and subsequently landfilled:

Total: 0.00

Facility Name	Tons Received / Tons Transferred
0403-MSWLF-2010 Chambers Development of North Carolina, Inc. (Anson Landfill)	18.00 / 0.00
1403-MSWLF-1998 Foothills Environmental Landfill	505.90 / 0.00
3416T-TRANSFER- Overdale Road Transfer Station	5.71 / 5.71
6204-MSWLF-1995 Uwharrie Env. Reg. Landfill	4.69 / 0.00
8202-MSWLF-2000 Sampson County Disposal, LLC	16.04 / 0.00
9704-MSWLF-1993 Wilkes County MSWLF	67,295.84 / 0.00

Wilson Calculated Total: Population: Tons/Person: 148,314.84 78,559 1.89

Calculated Amount of waste disposed by county = [MSW Landfills + CD Landfills] + [Waste Exported out of county to recycling facility or transfer station] - [Waste imported into county to a recycling facility or transfer station]

Landfilled Waste

Solid waste landfilled in the county's name:

Total:

211,717.89

Waste	Total	
MSW	22,232.47	
MSW	162,008.43	
CD	27,476.99	

Exported Waste

Solid waste sent outside the county to transfer station or recycling facility and subsequently landfilled:

Total:

Waste	Total
MSW	510.26

510.26

Imported Waste

Solid waste received in the county at transfer station or recycling facility and subsequently landfilled:

Total: 63,913.31

Waste	Total
MSW	63,913.31

Facility Name	Tons Received / Tons Transferre
0803-MSWLF-1993 East Carolina Regional Landfill	123.18 / 0.00
3302T-TRANSFER-1998 Edgecombe County Transfer Station	253.30 / 253.30
7407-CDLF-2009 C & D Landfill Inc	36.02 / 0.00
7607-MSWLF-2015 Great Oak Landfill	9.23 / 0.00
8202-MSWLF-2000 Sampson County Disposal, LLC	161,876.02 / 0.00
9228-CDLF-2001 Red Rock Disposal C&D Landfill	8.11 / 0.00
9242-TRANSFER-2020 Wall Recycling - Garner Road	277.91 / 256.96
9808T-TRANSFER-2000 Black Creek Road Transfer Station	81,840.90 / 80,693.97

9809-CDLF-2004 Wilson County Westside C&D Landfill	27,432.86 / 0.00
U0024-MSWLF- Brunswick Waste Management Facility LLC VA	22,232.47 / 0.00

 Yadkin
 Calculated Total: Population: Tons/Person: 35,370.07
 Tons/Person: 0.95

Calculated Amount of waste disposed by county = [MSW Landfills + CD Landfills] + [Waste Exported out of county to recycling facility or transfer station] - [Waste imported into county to a recycling facility or transfer station]

Landfilled Waste

Solid waste landfilled in the county's name:

Total: 34,658.09

Waste	Total
MSW	34,657.76
CD	0.33

Exported Waste

Solid waste sent outside the county to transfer station or recycling facility and subsequently landfilled:

Total: 711.98

Waste	Total	
MSW	711.98	

Imported Waste

Solid waste received in the county at transfer station or recycling facility and subsequently landfilled:

Total:	0.00
--------	------

Facility Name	Tons Received / Tons Transferred
1304-MSWLF-1992 BFI-Charlotte Mtr Speedway Landfill V	14.12 / 0.00
1403-MSWLF-1998 Foothills Environmental Landfill	31,353.67 / 0.00
1805-TRANSFER-2001 GDS Recycling Services	529.27 / 62.03
3416T-TRANSFER- Overdale Road Transfer Station	649.95 / 649.95
7607-MSWLF-2015 Great Oak Landfill	3,289.38 / 0.00
8003-MSWLF-1988 Rowan County Landfill	0.59 / 0.00
9228-CDLF-2001 Red Rock Disposal C&D Landfill	0.33 / 0.00
9903T-TRANSFER-1994 Yadkin County Transfer Facility	60,615.84 / 60,615.84

Yancey Calculated Total: Population: Tons/Person: 16,262.04 18,470 0.88

Calculated Amount of waste disposed by county = [MSW Landfills + CD Landfills] + [Waste Exported out of county to recycling facility or transfer station] - [Waste imported into county to a recycling facility or transfer station]

Landfilled Waste

Solid waste landfilled in the county's name:

Total: 29,188.43

Waste Total
MSW 29,188.43

Exported Waste

Solid waste sent outside the county to transfer station or recycling facility and subsequently landfilled:

Total:

0.00

Imported Waste

Solid waste received in the county at transfer station or recycling facility and subsequently landfilled:

Total: 12,926.39

Waste	Total	
MSW	12,926.39	

Facility Name	Tons Received / Tons Transferred
10003T-TRANSFER-1995 Yancey-Mitchell Transfer Station	14,540.50 / 15,915.49
1403-MSWLF-1998 Foothills Environmental Landfill	29,100.19 / 0.00
4407-MSWLF-1993 Haywood Co White Oak Landfill	88.24 / 0.00

J. Municipal Solid Waste and construction and Demolition Waste – Exports and Imports FY 2021-2022

Imports			
BFI-Charlotte Mtr Speedway Landfill V	SC	MSW	181,172.65
Upper Piedmont Regional Landfill	VA	MSW	44,250.93
Chambers Development of North Carolina, Inc. (Anson Landfill)	SC	MSW	42,735.10
Lake Norman Landfill	SC	CD	15,007.78
South Charlotte Transfer Station	SC	MSW	11,442.55
Mecklenburg County Landfill	SC	MSW	5,070.57
Waste Management Of Carolinas	SC	MSW	2,764.77
Waste Connections Monroe Transfer Station	SC	MSW	2,647.59
O'Leary Resource Recovery Center	SC	MSW	1,161.53
Scotland County CDLF	SC	CD	685.39
Queen City Transfer Station	TN	MSW	520.64
Queen City Transfer Station	SC	MSW	497.59
GDS Recycling Services	SC	MSW	82.22
Total			308,039.31

VA SC SC	MSW MSW CD	11,053.39 151.36 70.17
VA	MSW	,
		11,053.39
IIN		
Thi	MSW	12,117.83
VA	MSW	21,190.86
TN	MSW	52,435.31
VA	MSW	62,436.08
SC	MSW	66,945.20
GA	MSW	69,561.35
VA	MSW	83,149.64
SC	MSW	125,157.10
SC	MSW	139,755.75
	SC VA GA SC VA	SC MSW VA MSW GA MSW SC MSW VA MSW

K Industrial Waste Disposal FY 2021-2022

					Tons		
Permit #	Status	Facility	2021-2022	2020-2021	2019-2020	2018-2019	2017-2018
1119-INDUS-2020	Active	Duke Energy Progress - Asheville	1,057,828	370,123			
1812-INDUS-2008	Active	Duke Energy Carolinas - Marshall, Industrial	1,306,356	311,584	359,736	350,613	441,692
2402-INDUS-2005	Active	International Paper	92,458	56,101	60,321	141,531	41,008
3612-INDUS-2008	Active	Duke Energy Carolinas - Allen	30,542	50,898	77,044	37,822	74,501
4204-INDUS-1994	Post-Closure	Halifax County Coal Ash Landfill					6,528
4406-INDUS-1984	Active	Blue Ridge Paper Products, Inc.	352,960	285,929	326,342	359,795	370,991
6004-INDUS-1981	Active	Duke Energy Carolinas - McGuire	1,134	5,617	2,990	2,774	2,377
6512-INDUS-2016	Post-Closure	Duke Energy Progress - Sutton Energy Complex			865,371	2,885,004	1,888,383
7302-INDUS-1988	Active	Duke Energy Progress - Roxboro	1,092,256	671,081	345,759	265,809	240,468
7305-INDUS-2012	Active	Duke Energy, Mayo Steam Electric Plant	284,699	71,670	224,685	67,314	94,917
7906-INDUS-2016	Post-Closure	Duke Energy Carolinas - Dan River			317,166	1,238,469	902,529
8106-INDUS-2009	Active	Duke Energy Carolinas - Rogers	1,360,685	537,242	252,929	259,979	403,389
8504-INDUS-2007	Active	Duke Energy Carolinas - Belews Creek, Craig Road	153,502	184,835	167,323	106,927	98,403
8505-INDUS-2008	Active	Duke Energy Carolinas - Belews Creek, Craig Road	-284,108	-64,678	15,605	68,427	1,132
9401-INDUS-2008	Active	Domtar Paper Company Landfill, Lined #3	1,917	1,468	939	1,874	2,762
9703-INDUS-1981	Active	Louisiana-Pacific Corporation			6,278	8,905	9,770
Total		All Landfills	5,450,229	2,481,869	3,022,488	5,795,242	4,578,851

Notes: - 8505-INDUS- Duke Energy Corp.-Belews Creek FGD Residue Landfill has recovered tonnage from the landfill for re-use resulting in a net negative disposal the bast 2 Fiscal Years.

L. Public and Private Municipal Solid Waste and Construction and Demolition Disposal FY 2021-2022

Permit #	Facility	2021-2022	2020-2021	Tons 2019-2020	2018-2019	2017-2018
0104-CDLF-1993	Austin Quarter C&D Unit					3,422
0104-MSWLF-1994	Alamance County Austin Quarter Road Landfill Facility	130,664	129,889	118,024	118,863	93,543
0105-CDLF-1998	Cobles C&D Landfill	11,292	14,556	17,412	19,487	12,411
0201-CDLF-1997	Alexander County CDLF	4,416	4,032	4,960	3,205	1,336
0403-MSWLF-2010	Anson Landfill	979,453	893,176	800,151	797,245	688,282
0501-MSWLF-1993	Ashe County Landfill	25,287	24,595	23,355	22,353	18,712
0603-CDLF-1996	Avery County C&D Landfill	34	4,480	4,194	2,991	4,261
0803-MSWLF-1993	East Carolina Regional Landfill	555,813	527,992	528,641	495,068	493,364
1007-CDLF-1997	Brunswick County CDLF	16,689	18,967	17,007	25,840	14,450
1107-CDLF-1998	Buncombe County C&D Unit	90,867	47,121	37,232	33,760	43,569
1107-MSWLF-1996	Buncombe County MSW Landfill	140,738	185,387	189,039	158,150	139,886
1203-CDLF-2014	Burke County Johns River Waste Management	7,360	8,005	8,629	9,071	7,804
1302-CDLF-2006	Cabarrus County CDLF	15,550	17,968	21,089	19,804	16,845
1304-MSWLF-1992	BFI-Charlotte Mtr Speedway Landfill V	1,200,920	1,072,588	1,215,991	1,253,897	880,863
1306-CDLF-2000	Highway 49 C&D Landfill & Recycling Greenway Waste	147,778	139,872	114,958	114,348	98,166
1403-MSWLF-1998	Foothills Environmental Landfill	371,727	385,653	359,543	383,003	384,722
1803-CDLF-	Blackburn Resource Recovery C&D Facility	49,399	51,808	46,920	37,075	33,858
1803-MSWLF-1997	Blackburn Resource Recovery Facility	173,994	177,352	159,175	157,455	153,207
2002-MSWLF-1998	Cherokee County MSW Facility	18,758	20,630	18,573	20,491	17,941
2301-CDLF-1997	Cleveland County CDLF	72,772	56,182	53,191	102,902	62,934
2301-MSWLF-2009	Cleveland County Landfill Self-McNeilly	99,427	95,171	95,948	113,580	91,867
2509-MSWLF-1999	CRSWMA - Long Term Regional Landfill	237,143	230,367	244,810	326,054	199,102
2601-CDLF-1997	Cumberland County C&D Unit	41,413	44,394	52,066	61,291	39,193
2601-MSWLF-1997	Ann Street Cumberland County Landfill	139,077	139,318	136,850	134,999	144,366
2803-CDLF-1995	Dare County C&D Landfill	17,846	13,127	12,345	13,464	11,491
2906-MSWLF-2008	Davidson County MSW Lined Landfill	168,430	166,162	151,981	149,294	137,226
3301-CDLF-1997	Edgecombe County CDLF	14,556	13,946	12,671	9,863	9,111
3402-MSWLF-1997	Hanes Mill Road Landfill	297,426	281,228	276,064	283,949	259,420

Permit #	Facility	2021-2022	2020-2021	Tons 2019-2020	2018-2019	2017-2018
3412-CDLF-1995	Winston-Salem, City of Old Salisbury Road CDLF	26,626	48,733	54,269	57,938	38,646
3606-CDLF-1995	Gaston County C&D Landfill	85,757	91,753	78,902	76,965	71,645
3606-MSWLF-1997	Gaston County Landfill	209,459	195,126	191,123	188,991	181,347
3901-CDLF-1997	Granville County CDLF					0
3901-MSWLF-2012	Oxford Subtitle D MSWLF	35,850	43,809	43,998	47,597	41,326
4002-CDLF-1997	Greene County CDLF	1,829	2,112	2,005	3,388	1,159
4103-CDLF-1998	Greensboro, City of White Street Landfill	50,733	66,938	46,391	44,980	39,617
4104-MSWLF-1991	High Point, City of Kersey Valley Landfill	125,669	137,642	154,932	135,807	116,024
4112-MSWLF-1997	Greensboro, City of White Street MSWLF	8,881	7,584	8,285	7,533	6,663
4116-CDLF-2012	WI High Point Landfill, LLC	75,807	54,350	45,776	51,118	32,827
4117-CDLF-2008	A-I Sandrock C&D Landfill	104,313	109,411	94,394	108,030	85,471
4204-CDLF-1998	Halifax County Landfill				4,986	5,828
4204-CDLF-2013	Halifax County Landfill	4,537	8	8		
4302-CDLF-1998	Harnett County CDLF				19,621	23,368
4302-CDLF-2018	Harnett County Dunn-Erwin C&D Landfill	30,984	23,241	19,532		
4303-CDLF-1997	Harnett Co. Anderson Creek C&D Landfill	16,958	13,166	15,267	13,856	7,085
4407-MSWLF-1993	Haywood Co White Oak Landfill	179,034	159,304	160,354	143,683	160,479
4903-MSWLF-1993	Iredell County Sanitary LF	261,212	251,172	240,738	237,964	194,480
5103-CDLF-	Johnston County C&D Landfill		17,066	77,208	53,949	46,846
5103-MSWLF-	Johnston County MSW Landfill	148,917	175,706	112,223	106,880	89,595
5203-CDLF-2013	The Maysville Construction and Demolition Landfill	68,151	20,543	49,452	108,229	2,964
5403-CDLF-1997	Lenoir County CDLF	29,293	0	13,340	9,804	8,631
5503-CDLF-1999	Lincoln County C&D Unit		0		8,674	7,628
5503-MSWLF-1986	Lincoln County Landfill	46,727	49,985	51,114	41,173	33,085
5504-CDLF-1999	Lake Norman Landfill	53,408	45,519	56,489	42,731	48,382
5703-MSWLF-1992	Macon County Landfill Open	43,416	40,775	38,114	40,135	40,779
5803-CDLF-1995	Madison County C&D Unit	1,231	1,215	1,429	2,444	1,654
5901-CDLF-1995	Martin County C&D Landfill	4,638	5,636	4,402	4,972	2,427
6013-CDLF-1993	Greenway Waste Solutions at North Meck		112,655	116,104	97,607	88,336
6019-MSWLF-2000	Mecklenburg County Landfill	140,952	154,005	144,609	128,944	153,467

Permit #	Facility	2021-2022	2020-2021	Tons 2019-2020	2018-2019	2017-2018
6204-MSWLF-1995	Uwharrie Env. Reg. Landfill	558,099	491,999	456,366	464,672	461,928
6301-CDLF-1992	Moore County C&D Landfill	29,313	27,317	30,816	32,107	26,884
6403-CDLF-2000	Nash County C&D Landfill	14,922	20,876	15,749	13,663	9,433
6504-MSWLF-1981	New Hanover County Landfill			37,395	286,808	296,861
6504-MSWLF-2017	New Hanover County Landfill	374,355	374,871	359,867	164,634	
6708-MSWLF-1997	Camp Lejeune MSW Landfill	18,877	21,609	55,949	26,694	23,308
6709-MSWLF-1997	Onslow County Subtitle D Landfill	173,494	181,803	178,768	175,750	117,400
6804-CDLF-2005	Orange County CDLF	22,799	23,629	12,398	12,795	9,517
7002-CDLF-1996	Pasquotank County C&D Landfill	17,195	16,654	17,050	14,600	13,425
7304-MSWLF-1997	Upper Piedmont Regional Landfill	345,514	319,794	270,889	254,420	256,920
7407-CDLF-2009	C & D Landfill Inc	33,963	35,828	31,715	37,803	31,327
7606-CDLF-2001	Wall Recycling CDLF			19,149	22,760	15,039
7606-CDLF-2021	Wall Recycling CDLF	27,131	20,993			
7607-MSWLF-2015	Great Oak Landfill	725,977	643,036	559,029	556,126	401,733
7803-CDLF-1997	Robeson County CDLF	29,733	38,042	31,323	34,853	27,301
7803-MSWLF-1997	Robeson County Landfill	127,341	117,755	108,328	115,689	96,403
7904-MSWLF-1995	Rockingham County Landfill	110,264	107,759	126,046	137,337	99,783
8003-MSWLF-1988	Rowan County Landfill	185,317	175,954	150,707	142,631	138,284
8103-CDLF-2002	Rutherford County C&D	15,180	11,682	8,463	8,254	8,189
8202-CDLF-1996	Sampson County Disposal, LLC	530	3,966	16,876	3,480	2,184
8202-MSWLF-2000	Sampson County Disposal, LLC	1,853,380	1,740,095	1,615,337	1,767,087	1,656,397
8301-CDLF-1997	Scotland County CDLF	7,176	8,587	11,672	24,157	7,735
8401-CDLF-1997	Albemarle, City of CDLF	17,984	18,962	20,621	10,910	11,378
8401-MSWLF-1999	Albemarle, City of Landfill	54,007	52,204	47,796	54,137	50,670
8606-MSWLF-1998	Surry County MSWLF	65,632	67,398	63,402	59,413	55,706
8807-MSWLF-1990	Transylvania County Landfill	33,258	30,227	23,160	25,385	25,551
9001-CDLF-1998	Union County C&D	75,184	63,489	53,031	44,971	34,991
9222-MSWLF-2008	Wake County South Wake MSWLF	545,071	552,767	529,870	506,581	463,683
9226-CDLF-2001	Shotwell Landfill, Inc.				142,470	91,018
9226-CDLF-2020	Shotwell Landfill, Inc	139,683	161,192	149,836		

Permit #	Facility	2021-2022	2020-2021	Tons 2019-2020	2018-2019	2017-2018
9228-CDLF-2001	Red Rock Disposal C&D Landfill	425,689	449,167	416,806	350,854	160,093
9230-CDLF-2014	Greenway Waste Solutions of Apex, LLC	81,362	112,208	98,458	88,405	102,044
9231-CDLF-2012	Brownfield Road C&D Landfill	384,856	201,742	205,309	199,998	143,431
9404-CDLF-1996	Washington County C&D Landfill	738	1,461	16,950	3,600	1,025
9601-CDLF-1997	Wayne County CDLF	27,470	29,949	35,802	38,451	22,229
9606-MSWLF-1998	Wayne County Landfill	97,561	97,145	91,377	82,807	75,429
9704-MSWLF-1993	Wilkes County MSWLF	67,296	61,439	61,392	61,061	57,243
9809-CDLF-2004	Wilson County Westside C&D Landfill	27,433	28,455			
U0024-MSWLF-	Brunswick Waste Management Facility	62,436	57,589	139,992	145,418	122,188
U0033-MSWLF-	Pine Bluff Landfill		0	2,448	5,676	11,513
U0035-MSWLF-	Bristol Landfill VA #588	21,191	18,105	15,506	14,823	
U0038-MSWLF-	R & B Landfill	69,561	79,386	413,102	838,469	720,501
U0039-MSWLF-	Atlantic Waste Disposal, Inc. VA #562	83,150		52,759	48,232	28,518
U0047-MSWLF-	Eagle Point MSWLF GA #058-012D				6,500	
U0048-MSWLF-	Union County (SC) Landfill SC #442441-1101	125,157	204,372	148,318	191,489	146,521
U0050-MSWLF-	Richland Landfill, Inc.	66,945	101,704	99,914	88,754	95,398
U0051-MSWLF-	Lakeway Recycling & Sanitation, Inc.TN #32-0280	12,118	11,347	11,338	10,501	9,992
U0111-MSWLF-	Waste Management-Hickory Hill Landfill #272401-110	0	42		976	480
U0117-CDLF-	Hampton Roads Recovery Center VA #603	0		20,825		
U0118-MSWLF-	Advanced Disposal Eco-Safe Landfill	52,435	55,073	51,147		
U0120-MSWLF-	Twin Chimneys Landfill SC	151	540	30,886	37,975	40,421
U0124-CDLF-	Marion Co. C & D Reclamation	70	5,598			
Total	All Landfills	13,990,212	13,435,231	13,455,217	14,009,671	11,761,184

Includes out-of-state landfills that received North Carolina waste. Also includes out-of-state waste disposed in North Carolina facilities.

M. Public and Private Municipal Solid Waste FY 2021-2022

		Tons				
Permit #	Facility	2021-2022	2020-2021	2019-2020	2018-2019	2017-2018
0104-MSWLF-1994	Alamance County Austin Quarter Road Landfill Facility	130,664	129,889	118,024	118,863	93,543
0403-MSWLF-2010	Anson Landfill	979,453	893,176	800,151	797,245	688,282
0501-MSWLF-1993	Ashe County Landfill	25,287	24,595	23,355	22,353	18,712
0803-MSWLF-1993	East Carolina Regional Landfill	555,813	527,992	528,641	495,068	493,364
1107-MSWLF-1996	Buncombe County MSW Landfill	140,738	185,387	189,039	158,150	139,886
1304-MSWLF-1992	BFI-Charlotte Mtr Speedway Landfill V	1,200,920	1,072,588	1,215,991	1,253,897	880,863
1403-MSWLF-1998	Foothills Environmental Landfill	371,727	385,653	359,543	383,003	384,722
1803-MSWLF-1997	Blackburn Resource Recovery Facility	173,994	177,352	159,175	157,455	153,207
2002-MSWLF-1998	Cherokee County MSW Facility	18,758	20,630	18,573	20,491	17,941
2301-MSWLF-2009	Cleveland County Landfill Self-McNeilly	99,427	95,171	95,948	113,580	91,867
2509-MSWLF-1999	CRSWMA - Long Term Regional Landfill	237,143	230,367	244,810	326,054	199,102
2601-MSWLF-1997	Ann Street Cumberland County Landfill	139,077	139,318	136,850	134,999	144,366
2906-MSWLF-2008	Davidson County MSW Lined Landfill	168,430	166,162	151,981	149,294	137,226
3402-MSWLF-1997	Hanes Mill Road Landfill	297,426	281,228	276,064	283,949	259,420
3606-MSWLF-1997	Gaston County Landfill	209,459	195,126	191,123	188,991	181,347
3901-MSWLF-2012	Oxford Subtitle D MSWLF	35,850	43,809	43,998	47,597	41,326
4104-MSWLF-1991	High Point, City of Kersey Valley Landfill	125,669	137,642	154,932	135,807	116,024
4112-MSWLF-1997	Greensboro, City of White Street MSWLF	8,881	7,584	8,285	7,533	6,663
4407-MSWLF-1993	Haywood Co White Oak Landfill	179,034	159,304	160,354	143,683	160,479
4903-MSWLF-1993	Iredell County Sanitary LF	261,212	251,172	240,738	237,964	194,480
5103-MSWLF-	Johnston County MSW Landfill	148,917	175,706	112,223	106,880	89,595
5503-MSWLF-1986	Lincoln County Landfill	46,727	49,985	51,114	41,173	33,085
5703-MSWLF-1992	Macon County Landfill Open	43,416	40,775	38,114	40,135	40,779
6019-MSWLF-2000	Mecklenburg County Landfill	140,952	154,005	144,609	128,944	153,467
6204-MSWLF-1995	Uwharrie Env. Reg. Landfill	558,099	491,999	456,366	464,672	461,928
6504-MSWLF-1981	New Hanover County Landfill			37,395	286,808	296,861
6504-MSWLF-2017	New Hanover County Landfill	374,355	374,871	359,867	164,634	
6708-MSWLF-1997	Camp Lejeune MSW Landfill	18,877	21,609	55,949	26,694	23,308

		Tons					
Permit #	Facility	2021-2022	2020-2021	2019-2020	2018-2019	2017-2018	
6709-MSWLF-1997	Onslow County Subtitle D Landfill	173,494	181,803	178,768	175,750	117,400	
7304-MSWLF-1997	Upper Piedmont Regional Landfill	345,514	319,794	270,889	254,420	256,920	
7607-MSWLF-2015	Great Oak Landfill	725,977	643,036	559,029	556,126	401,733	
7803-MSWLF-1997	Robeson County Landfill	127,341	117,755	108,328	115,689	96,403	
7904-MSWLF-1995	Rockingham County Landfill	110,264	107,759	126,046	137,337	99,783	
8003-MSWLF-1988	Rowan County Landfill	185,317	175,954	150,707	142,631	138,284	
8202-MSWLF-2000	Sampson County Disposal, LLC	1,853,380	1,740,095	1,615,337	1,767,087	1,656,397	
8401-MSWLF-1999	Albemarle, City of Landfill	54,007	52,204	47,796	54,137	50,670	
8606-MSWLF-1998	Surry County MSWLF	65,632	67,398	63,402	59,413	55,706	
8807-MSWLF-1990	Transylvania County Landfill	33,258	30,227	23,160	25,385	25,551	
9222-MSWLF-2008	Wake County South Wake MSWLF	545,071	552,767	529,870	506,581	463,683	
9606-MSWLF-1998	Wayne County Landfill	97,561	97,145	91,377	82,807	75,429	
9704-MSWLF-1993	Wilkes County MSWLF	67,296	61,439	61,392	61,061	57,243	
U0024-MSWLF-	Brunswick Waste Management Facility	62,436	57,589	139,992	145,418	122,188	
U0033-MSWLF-	Pine Bluff Landfill		0	2,448	5,676	11,513	
U0035-MSWLF-	Bristol Landfill VA #588	21,191	18,105	15,506	14,823		
U0038-MSWLF-	R & B Landfill	69,561	79,386	413,102	838,469	720,501	
U0039-MSWLF-	Atlantic Waste Disposal, Inc. VA #562	83,150		52,759	48,232	28,518	
U0047-MSWLF-	Eagle Point MSWLF GA #058-012D				6,500		
U0048-MSWLF-	Union County (SC) Landfill SC #442441-1101	125,157	204,372	148,318	191,489	146,521	
U0050-MSWLF-	Richland Landfill, Inc.	66,945	101,704	99,914	88,754	95,398	
U0051-MSWLF-	Lakeway Recycling & Sanitation, Inc.TN #32-0280	12,118	11,347	11,338	10,501	9,992	
U0111-MSWLF-	Waste Management-Hickory Hill Landfill #272401-110	0	42		976	480	
U0118-MSWLF-	Advanced Disposal Eco-Safe Landfill	52,435	55,073	51,147			
U0120-MSWLF-	Twin Chimneys Landfill SC	151	540	30,886	37,975	40,421	
Total	All MSW Landfills	11,567,564	11,108,629	11,164,724	11,763,150	10,172,577	

Includes out-of-state landfills that received North Carolina waste.

Permit #'s beginning with "U" represent unpermitted or out-of-state facilities.

	_	Tons					
Permit #	Facility	2021-2022	2020-2021	2019-2020	2018-2019	2017-2018	
6709-MSWLF-1997	Onslow County Subtitle D Landfill	173,494	181,803	178,768	175,750	117,400	
7304-MSWLF-1997	Upper Piedmont Regional Landfill	345,514	319,794	270,889	254,420	256,920	
7607-MSWLF-2015	Great Oak Landfill	725,977	643,036	559,029	556,126	401,733	
7803-MSWLF-1997	Robeson County Landfill	127,341	117,755	108,328	115,689	96,403	
7904-MSWLF-1995	Rockingham County Landfill	110,264	107,759	126,046	137,337	99,783	
8003-MSWLF-1988	Rowan County Landfill	185,317	175,954	150,707	142,631	138,284	
8202-MSWLF-2000	Sampson County Disposal, LLC	1,853,380	1,740,095	1,615,337	1,767,087	1,656,397	
8401-MSWLF-1999	Albemarle, City of Landfill	54,007	52,204	47,796	54,137	50,670	
8606-MSWLF-1998	Surry County MSWLF	65,632	67,398	63,402	59,413	55,706	
8807-MSWLF-1990	Transylvania County Landfill	33,258	30,227	23,160	25,385	25,551	
9222-MSWLF-2008	Wake County South Wake MSWLF	545,071	552,767	529,870	506,581	463,683	
9606-MSWLF-1998	Wayne County Landfill	97,561	97,145	91,377	82,807	75,429	
9704-MSWLF-1993	Wilkes County MSWLF	67,296	61,439	61,392	61,061	57,243	
U0024-MSWLF-	Brunswick Waste Management Facility	62,436	57,589	139,992	145,418	122,188	
U0033-MSWLF-	Pine Bluff Landfill		0	2,448	5,676	11,513	
U0035-MSWLF-	Bristol Landfill VA #588	21,191	18,105	15,506	14,823		
U0038-MSWLF-	R & B Landfill	69,561	79,386	413,102	838,469	720,501	
U0039-MSWLF-	Atlantic Waste Disposal, Inc. VA #562	83,150		52,759	48,232	28,518	
U0047-MSWLF-	Eagle Point MSWLF GA #058-012D				6,500		
U0048-MSWLF-	Union County (SC) Landfill SC #442441-1101	125,157	204,372	148,318	191,489	146,521	
U0050-MSWLF-	Richland Landfill, Inc.	66,945	101,704	99,914	88,754	95,398	
U0051-MSWLF-	Lakeway Recycling & Sanitation, Inc.TN #32-0280	12,118	11,347	11,338	10,501	9,992	
U0111-MSWLF-	Waste Management-Hickory Hill Landfill #272401-110	0	42		976	480	
U0118-MSWLF-	Advanced Disposal Eco-Safe Landfill	52,435	55,073	51,147			
U0120-MSWLF-	Twin Chimneys Landfill SC	151	540	30,886	37,975	40,421	
Total	All MSW Landfills	11,567,564	11,108,629	11,164,724	11,763,150	10,172,577	

Includes out-of-state landfills that received North Carolina waste.

Permit #'s beginning with "U" represent unpermitted or out-of-state facilities.

N. Public and Private Tipping Fees FY 2021-2022

County	Permit Number	Permit Name	Facility Type	Operation Type	Tipping Fee Fee Incl Tax
Alamance	0102-INCIN-M-	Stericycle, Inc.	Medical	Incin	\$0.00 N/a
Alamance	0104-MSWLF-1994	Alamance County Austin Quarter Road Landfill Facility	MSW	LF	\$40.00 Yes
Alamance	0105-CDLF-1998	Cobles C&D Landfill	CD	LF	\$38.00 No
Alamance	0105-TP-	Cobles C&D T&P	CD	TP	\$38.00 No
Alamance	0106-TP-2012	Carolina Resource Recovery LCID T&P Facility	LCID	TP	\$0.00 N/a
Alexander	0201-CDLF-1997	Alexander County CDLF	CD	LF	\$55.00 Yes
Alexander	0202T-TRANSFER-1998	Alexander County Transfer Station	MSW	Trans	\$65.00 Yes
Alleghany	0303T-TRANSFER-1994	Alleghany County Transfer Facility	MSW	Trans	\$75.00 Yes
Anson	0403-MSWLF-2010	Chambers Development of North Carolina, Inc. (Anson Landfill)	MSW	LF	\$49.15 Yes
Ashe	0501-MSWLF-1993	Ashe County Landfill	MSW	LF	\$62.00 Yes
Avery	0603-CDLF-1996	Avery County C&D Landfill	CD	LF	\$55.00 Yes
Avery	0603-TRANSFER-	Avery County Transfer Station	MSW	Trans	\$55.00 Yes
Beaufort	0703T-TRANSFER-2012	Beaufort Transfer Station	MSW	Trans	\$79.70 No
Bertie	0803-MSWLF-1993	East Carolina Regional Landfill	MSW	LF	\$95.43 Yes
Bladen	0904T-TRANSFER-1995	Bladen County Transfer Station	MSW	Trans	\$55.00 Yes
Brunswick	1007-CDLF-1997	Brunswick County CDLF	CD	LF	\$59.00 Yes
Brunswick	1010T-TRANSFER-1997	Brunswick County Transfer Station	MSW	Trans	\$59.00 Yes
Buncombe	1104-TRANSFER-1993	Waste Management Of Asheville	MSW	Trans	\$47.50 Yes
Buncombe	1107-CDLF-1998	Buncombe County C&D Unit	CD	LF	\$43.75 Yes
Buncombe	1107-MSWLF-1996	Buncombe County MSW Landfill	MSW	LF	\$43.75 Yes
Buncombe	1108T-TRANSFER-1996	Buncombe County Transfer Station	MSW	Trans	\$47.75 Yes
Buncombe	1111-TP-	Riverside Stump Dump at Asheville	LCID	TP	\$0.00 N/a
Burke	1203-CDLF-2014	Burke County Johns River Waste Management	CD	LF	\$40.00 Yes
Burke	1205T-TRANSFER-1998	Burke County Transfer Facility	MSW	Trans	\$73.00 Yes
Cabarrus	1302-CDLF-2006	Cabarrus County CDLF	CD	LF	\$39.00 No
Cabarrus	1303-TIRELF-1988	US Tire Recycling Partners LP	Tire	LF	\$0.00 No
Cabarrus	1304-MSWLF-1992	BFI-Charlotte Mtr Speedway Landfill V	MSW	LF	\$76.34 No
Cabarrus	1305TP-TP-	Stericycle	Medical	TP	\$0.00 No
Cabarrus	1306-CDLF-2000	Highway 49 C&D Landfill & Recycling Greenway Waste	CD	LF	\$43.50 Yes
Cabarrus	1306-TP-2019	Highway 49 C&D Landfill & Recycling Greenway Waste	LCID	TP	\$35.50 N/a
Cabarrus	1307-TP-2009	Tarheel Bark Company - A Division of Garick LLC	Indus	TP	\$70.00 N/a
Cabarrus	1310-TIRETP-2012	US Tire Recycling Partners LP	Tire	TP	\$0.00 Yes
Caldwell	1403-MSWLF-1998	Foothills Environmental Landfill	MSW	LF	\$46.95 No
Carteret	1604-TRANSFER-1993	CRSWMA-Carteret County Transfer Station	MSW	Trans	\$52.50 Yes
Carteret	1607-TRANSFER-2019	Green Recycling Transfer Station	CD	Trans	\$53.50 Yes
Catawba	1803-CDLF-	Blackburn Resource Recovery C&D Facility	CD	LF	\$27.00 Yes
Catawba	1803-MSWLF-1997	Blackburn Resource Recovery Landfill Facility	MSW	LF	\$37.22 Yes
Catawba	1803-TP-	Blackburn Resource Recovery T&P Facility	LCID	TP	\$18.00 N/a

Catawba 180 Chatham 191 Cherokee 200	08T-TRANSFER-	GDS Recycling Services Hickory, City of Transfer Station	MSW MSW	Trans	\$37.22	
Chatham 191 Cherokee 200		Hickory, City of Transfer Station	MACNAL			
Cherokee 200	12 TD 2022		IVISVV	Trans	\$0.00	N/a
	12-TP-2022	Triad Transfer Station	CD	Trans	\$45.00	N/a
Character 200	002-MSWLF-1998	Cherokee County MSW Facility	MSW	LF	\$57.00	Yes
Cherokee 200	03-TRANSFER-2020	Regional Disposal and Metal	MSW	Trans	\$80.00	No
Chowan 210	.01T-TRANSFER-2001	Edenton, Town of Transfer Station	MSW	Trans	\$49.74	Yes
Clay 220	02T-TRANSFER-1997	Clay County Transfer Station	MSW	Trans	\$88.00	Yes
Cleveland 230	01-CDLF-1997	Cleveland County CDLF	CD	LF	\$29.14	Yes
Cleveland 230	01-MSWLF-2009	Cleveland County Landfill Self-McNeilly	MSW	LF	\$51.51	Yes
Cleveland 230	04-TP-2020	Shelby, City of T & P Facility	LCID	TP	\$0.00	N/a
Columbus 240	03T-TRANSFER-1997	Columbus County Transfer Station	MSW	Trans	\$58.93	Yes
Columbus 240	04-TRANSFER-2020	Big D T&P Facility	CD	TP	\$0.00	N/a
Craven 250	609-MSWLF-1999	CRSWMA - Long Term Regional Landfill	MSW	LF	\$40.00	Yes
Craven 251	10T-TRANSFER-1997	Cherry Point Transfer Station	MSW	Trans	\$0.00	No
Cumberland 260	01-CDLF-1997	Cumberland County C&D Unit	CD	LF	\$36.00	No
Cumberland 260	01-MSWLF-1997	Ann Street Cumberland County Landfill	MSW	LF	\$38.00	No
Cumberland 260	609-TRANSFER-	Fayetteville, City of Transfer Station	MSW	Trans	\$52.42	Yes
Currituck 270	03T-TRANSFER-1996	Currituck Transfer Station	MSW	Trans	\$0.00	
Currituck 270	05T-TRANSFER-2011	Soundside C&D Waste Transfer & Recycling Center	CD	Trans	\$75.00	
Currituck 270		Bay Disposal, LLC	CD	Trans	\$78.44	
		Dare County C&D Landfill	CD	LF	\$65.00	
Dare 280		Dare County Transfer Station	MSW	Trans	\$75.94	No
Davidson 290	006-MSWLF-2008	Davidson County MSW Lined Landfill	MSW	LF	\$36.00	
Davidson 290	08-TP-	Todco, Inc. Wood Recycling	Type I	TP	\$26.00	N/a
Duplin 310		Duplin County Transfer Station	MSW	Trans	\$55.00	No
		Durham, City of Transfer Station	MSW	Trans	\$49.00	Yes
Durham 321	14T-TRANSFER-2001	Stone Park Court Transfer Station	MSW	Trans	\$47.50	Yes
Durham 321	217-MWP-2019	Wall Recycling Holman Street Facility	CD	TP	\$38.00	N/a
Edgecombe 330	01-CDLF-1997	Edgecombe County CDLF	CD	LF	\$46.00	Yes
Edgecombe 330	02T-TRANSFER-1998	Edgecombe County Transfer Station	MSW	Trans	\$61.50	Yes
	02-MSWLF-1997	Hanes Mill Road Landfill	MSW	LF	\$34.00	No
Forsyth 340	09-TP-	Overdale Yard Waste Facility	YW	TP	\$32.00	N/a
	12-CDLF-1995	Winston-Salem, City of Old Salisbury Road CDLF	CD	LF	\$33.00	No
		Overdale Road Transfer Station	MSW	Trans	\$58.00	Yes
	19-TP-	Lowder Recycling And Disposal, LLC	LCID	TP	\$38.00	
		Slater Industries Treatment and Processing Facility	LCID	TP	\$20.00	-
		Abbey Green Transfer Station	CD	Trans	\$45.00	
-		Winston-Salem, City of Treatment & Processing Site	YW	TP	\$0.00	
		Franklin County Transfer Station	MSW	Trans	\$65.00	

		_ _				
Franklin	3505-MWP-2020	Wall Recycling	CD	MatRecovery	\$50.00 N/a	
Franklin	3505-TP-2020	Wall Recycling	CD	TP	\$50.00 N/a	
Franklin	3507-TIRETP-2016	PRTI, INC.	Tire	TP	\$0.00 No	
Gaston	3606-CDLF-1995	Gaston County C&D Landfill	CD	LF	\$30.00 Yes	
Gaston	3606-MSWLF-1997	Gaston County Landfill	MSW	LF	\$38.00 Yes	
Gaston	3608-TRANSFER-1993	Waste Management Of Carolinas	MSW	Trans	\$55.82 Yes	
Gaston	3615-TP-2018	Trilogy MedWaste Southeast LLC	Medical	TP	\$75.00 Yes	
Gaston	3617-MWP-2016	Daniels Sharpsmart, Inc.	Medical	TP	\$0.00 N/a	
Graham	3803-TRANSFER-	Graham County Transfer Station	MSW	Trans	\$60.00 Yes	
Granville	3901-MSWLF-2012	Oxford Subtitle D MSWLF	MSW	LF	\$38.00 No	
Granville	3903TP-TP-2009	John Bryan Yard Waste Recycling	YW	TP	\$45.00 No	
Greene	4002-CDLF-1997	Greene County CDLF	CD	LF	\$46.00 Yes	
Guilford	4104-MSWLF-1991	High Point, City of Kersey Valley Landfill	MSW	LF	\$44.00 Yes	
Guilford	4116-CDLF-2012	WI High Point Landfill, LLC	CD	LF	\$37.00 Yes	
Guilford	4116-MWP-2012	High Point C&D Waste Reclamation	MatRecovery	TP	\$37.00 N/a	
Guilford	4117-CDLF-2008	A-1 Sandrock C&D Landfill	CD	LF	\$42.00 Yes	
Guilford	4118T-TRANSFER-	Bishop Road Transfer Station	MSW	Trans	\$55.00 Yes	
Guilford	4119TP-TIRETP-	Guilford Cty Scrap Tire & White Goods Collection Facility	Tire	TP	\$80.07 Yes	
Guilford	4120T-TRANSFER-	Greensboro, City of Transfer Station	MSW	Trans	\$44.00 Yes	
Guilford	4122T-TRANSFER-2012	WI Burnt Poplar Transfer LLC	CD	Trans	\$44.00 Yes	
Halifax	4204-CDLF-2013	Halifax County Landfill	CD	LF	\$63.43 Yes	
Halifax	4204-TRANSFER-2013	Halifax County Landfill	MSW	Trans	\$63.43 Yes	
Halifax	4205T-TRANSFER-1997	Weldon, Town of Transfer Facility	MSW	Trans	\$62.50 Yes	
Harnett	4302-CDLF-2018	Harnett County Dunn-Erwin C&D Landfill	CD	LF	\$48.00 Yes	
Harnett	4303-CDLF-1997	Harnett Co. Anderson Creek C&D Landfill	CD	LF	\$48.00 Yes	
Harnett	4304-TIRELF-1992	Central Carolina Tire Monofill	Tire	LF	\$0.00 No	
Harnett	4307T-TRANSFER-1997	Harnett County Transfer Station	MSW	Trans	\$48.00 Yes	
Harnett	4308-TIRETP-	Central Carolina Tire Processing	Tire	TP	\$0.00 Yes	
Harnett	4309T-TRANSFER-	Anderson Creek Landfill Transfer Station	MSW	Trans	\$48.00 Yes	
Haywood	4407-MSWLF-1993	Haywood Co White Oak Landfill	MSW	LF	\$25.50 Yes	
Haywood	4408-MWP-	Haywood County MWP Facility	MatRecovery	TP	\$55.00 Yes	
Henderson	4504T-TRANSFER-1998	Henderson County Transfer Facility	MSW	Trans	\$60.00 Yes	
Henderson	4507-TP-	Riverside Stump Dump at Mills River	LCID	TP	\$0.00 N/a	
Henderson	4508-TP-2020	Garbage Pal, LLC	CD	TP	\$51.00 N/a	
Hertford	4602T-TRANSFER-1995	Hertford County Transfer Station	MSW	Trans	\$80.00 Yes	
Hoke	4702-TRANSFER-1994	Hoke County Transfer Station	MSW	Trans	\$52.75 Yes	
Iredell	4903-MSWLF-1993	Iredell County Sanitary LF	MSW	LF	\$38.00 No	
Iredell	4904T-TRANSFER-1998	Iredell County Transfer Station	MSW	Trans	\$48.00 No	
Jackson	5003T-TRANSFER-	Jackson County Scott Creek Transfer Station	MSW	Trans	\$64.00 Yes	

Johnston	5103-MSWLF-	Johnston County MSW Landfill	MSW	LF	\$40.00 Yes
Johnston	5106-TP-2019	West Farms Wood Products T&P	LCID	TP	\$0.00 N/a
Jones	5202-TP-2012	Maysville C&D Recycling & Recovery Facility	CD	TP	\$51.00 Yes
Jones	5203-CDLF-2013	Maysville C & D	CD	LF	\$51.00 Yes
Lee	5304T-TRANSFER-1993	Waste Man Lee Co. Transfer Station	MSW	Trans	\$53.83 Yes
Lee	5305-TRANSFER-2013	Sanford Transfer Station	MSW	Trans	\$65.70 Yes
Lenoir	5403-CDLF-1997	Lenoir County CDLF	CD	LF	\$45.00 Yes
Lenoir	5405T-TRANSFER-1998	Lenoir County Transfer Facility	MSW	Trans	\$50.00 Yes
Lenoir	5408-TRANSFER-2014	Deep Run Transfer Station	MSW	Trans	\$54.06 Yes
Lenoir	5409-MSWLF-	Lenoir County MSW Landfill	MSW	LF	\$50.00 Yes
Lincoln	5503-MSWLF-1986	Lincoln County Landfill	MSW	LF	\$41.00 Yes
Lincoln	5504-CDLF-1999	Lake Norman Landfill	CD	LF	\$55.65 No
Macon	5703-MSWLF-1992	Macon County Landfill Open	MSW	LF	\$66.00 Yes
Macon	5704T-TRANSFER-2008	Highlands Transfer Station	MSW	Trans	\$74.75 Yes
Madison	5803-CDLF-1995	Madison County C&D Unit	CD	LF	\$45.00 Yes
Madison	5803T-TRANSFER-2002	Madison County Transfer	MSW	Trans	\$55.00 Yes
Martin	5901-CDLF-1995	Martin County C&D Landfill	CD	LF	\$40.00 Yes
McDowell	5602T-TRANSFER-1995	McDowell Co Transfer Facility	MSW	Trans	\$60.00 No
Mecklenburg	6013-CDLF-2021	Greenway Waste Solutions of North Meck	CD	LF	\$55.00 Yes
Mecklenburg	6014-TRANSFER-2009	Queen City Transfer Station	MSW	Trans	\$70.00 Yes
Mecklenburg	6016TP-HHW-TP	North Mecklenburg HHW Facility	YW	TP	\$28.00 N/a
Mecklenburg	6017TP-HHW-TP	Hickory Grove HHW Recycling Facility	YW	TP	\$28.00 N/a
Mecklenburg	6019-MSWLF-2000	Mecklenburg County Landfill	MSW	LF	\$52.50 Yes
Mecklenburg	6021-TP-	Metromont Natural Recycling Center	LCID	TP	\$0.00 N/a
Mecklenburg	6025-TP-	Soil Supply, Inc.	LCID	TP	\$0.00 N/a
Mecklenburg	6029-TRANSFER-2012	O'Leary Resource Recovery Center	MSW	Trans	\$0.00 N/a
Mecklenburg	6034-TP-2016	Kamps, Inc.	LCID	TP	\$0.00 N/a
Mecklenburg	6037-TP-2020	Greenway Recycling of North Meck, LLC	CD	TP	\$55.00 N/a
Mecklenburg	6038-TRANSFER-2020	South Charlotte Transfer Station	MSW	Trans	\$70.00 Yes
Montgomery	6202MRF-MWP-	Uwharrie Environmental MRF	MSW	MatRecovery	\$130.18 N/a
Montgomery	6204-MSWLF-1995	Uwharrie Env. Reg. Landfill	MSW	LF	\$56.84 Yes
Montgomery	6204-TP-2011	Uwharrie T&P Facility	YW	TP	\$34.27 No
Moore	6301-CDLF-1992	Moore County C&D Landfill	CD	LF	\$59.50 Yes
Moore	6301-TP-2013	Moore County Yard Waste Collection Units	YW	TP	\$29.00 Yes
Moore	6302-TRANSFER-1994	Uwharrie Env Inc/Moore Cty Transfer Station	MSW	Trans	\$52.72 Yes
Nash	6403-CDLF-2000	Nash County C&D Landfill	CD	LF	\$48.00 Yes
Nash	6405T-TRANSFER-2001	Rocky Mount, City of Transfer Station #2	MSW	Trans	\$67.00 No
New Hanover	6504-MSWLF-2017	New Hanover County Landfill	MSW	LF	\$48.00 Yes
New Hanover	6504-MWP-2016	New Hanover County Materials Recovery & Recycling Facility	CD	MatRecovery	\$48.00 Yes

New Hanover	6511-TP-	American Property Experts	LCID	TP	\$0.00 N/a	
Onslow	6708-MSWLF-1997	Camp Lejeune MSW Landfill	MSW	LF	\$26.33 No	
Onslow	6709-MSWLF-1997	Onslow County Landfill	MSW	LF	\$57.00 Yes	
Onslow	6712-TRANSFER-2016	Folkstone C&D Recycling Collection/Transfer Facility	CD	Trans	\$64.00 Yes	
Orange	6804-CDLF-2005	Orange County CDLF	CD	LF	\$42.00 Yes	
Pamlico	6903T-TRANSFER-1993	Pamlico County Transfer Station	MSW	Trans	\$52.50 Yes	
Pamlico	9226-CDLF-2020	Shotwell Landfill, Inc	CD	LF	\$65.00 Yes	
Pasquotank	7002-CDLF-1996	Pasquotank County C&D Landfill	CD	LF	\$53.00 Yes	
Pasquotank	7003T-TRANSFER-1994	Pasquotank County Transfer Station	MSW	Trans	\$72.00 Yes	
Pender	7103T-TRANSFER-1990	Pender County Transfer Station	MSW	Trans	\$78.00 Yes	
Perquimans	7202T-TRANSFER-1995	Perquimans-Chowan-Gates Transfer	MSW	Trans	\$70.00 Yes	
Person	7304-MSWLF-1997	Upper Piedmont Regional Landfill	MSW	LF	\$46.64 No	
Person	7306-TIRECOLL-2014	Person County Recycling Center	Tire	Collection	\$0.00 No	
Pitt	7404-MWP-2016	Pitt County Materials Recovery & Recycling Facility	CD	MatRecovery	\$45.00 N/a	
Pitt	7404T-MWP-1996	Pitt County Transfer Station	MSW	Trans	\$50.00 N/a	
Pitt	7406T-TRANSFER-2001	EJE Recycling Transfer Station	MSW	Trans	\$53.25 Yes	
Pitt	7407-CDLF-2009	C & D Landfill Inc	CD	LF	\$43.00 Yes	
Polk	7504T-TRANSFER-2005	Polk County Transfer Station	MSW	Trans	\$55.00 Yes	
Randolph	4117-TP-2009	A-1 Sandrock Treatment and Processing Facility	CD	TP	\$42.00 Yes	
Randolph	7605T-TRANSFER-2002	Asheboro, City of Recycling/SW Transfer Station	MSW	Trans	\$0.00 Yes	
Randolph	7606-CDLF-2021	Wall Recycling CDLF	CD	LF	\$38.00 Yes	
Randolph	7606-TP-2021	Wall Recycling Facility	CD	TP	\$38.00 Yes	
Randolph	7607-MSWLF-2015	Great Oak Landfill	MSW	LF	\$37.93 No	
Richmond	7703T-TRANSFER-1994	Richmond County Transfer Facility	MSW	Trans	\$61.75 Yes	
Robeson	7803-CDLF-1997	Robeson County CDLF	CD	LF	\$36.50 No	
Robeson	7803-MSWLF-1997	Robeson County Landfill	MSW	LF	\$38.50 No	
Rockingham	7902T-TRANSFER-1991	Rockingham CountyTransfer Facility	MSW	Trans	\$37.00 No	
Rockingham	7903T-TRANSFER-1991	Eden, City of Transfer Station	MSW	Trans	\$37.00 N/a	
Rockingham	7904-MSWLF-1995	Rockingham County Landfill	MSW	LF	\$37.00 No	
Rowan	8003-MSWLF-1988	Rowan County Landfill	MSW	LF	\$0.00 Yes	
Rowan	8004T-TRANSFER-1995	East Spencer Waste Transfer Facility	MSW	Trans	\$50.22 No	
Rutherford	8103-CDLF-2002	Rutherford County C&D	CD	LF	\$47.00 Yes	
Rutherford	8104T-TRANSFER-1998	Rutherford County Transfer Facility	MSW	Trans	\$64.00 Yes	
Sampson	8202-CDLF-1996	Sampson County Disposal, LLC	CD	LF	\$48.71 Yes	
Sampson	8202-MSWLF-2000	Sampson County Disposal, LLC	MSW	LF	\$48.71 Yes	
Scotland	8301-CDLF-1997	Scotland County CDLF	CD	LF	\$47.25 Yes	
Scotland	8302T-TRANSFER-1997	Scotland County Transfer Station	MSW	Trans	\$57.75 Yes	
Stanly	8401-CDLF-1997	Albemarle, City of CDLF	CD	LF	\$41.00 No	
Stanly	8401-MSWLF-1999	Albemarle, City of Landfill	MSW	LF	\$41.00 No	

Surry	8606-MSWLF-1998	Surry County MSWLF	MSW	LF	\$47.00 Yes
Surry	8607-TIRETP-2013	New River Tire Recycling, LLC	Tire	TP	\$125.00 No
Swain	8702T-TRANSFER-	Swain County Transfer Facility	MSW	Trans	\$2.00 Yes
Transylvania	8807-MSWLF-1990	Transylvania County Landfill	MSW	LF	\$62.00 Yes
	9001-CDLF-1998		CD	LF	\$36.00 Yes
Union		Union County C&D			•
Union	9005T-TRANSFER-1999	Union County Transfer Station	MSW	Trans	\$42.00 No
Union	9014-TRANSFER-2014	Waste Connections Monroe Transfer Station	MSW	Trans	\$72.00 Yes
Vance	9102T-TRANSFER-1997	Vance County Transfer Station	MSW	Trans	\$64.24 Yes
Wake	9211T-TRANSFER-1990	Cary, Town of Transfer Station	MSW	Trans	\$0.00 N/a
Wake	9215T-TRANSFER-1994	Waste Management Of Raleigh/Durham Transfer Station	MSW	Trans	\$51.72 No
Wake	9217-TRANSFER-1994	WI Garner Transfer Station	MSW	Trans	\$40.14 Yes
Wake	9222-MSWLF-2008	Wake County South Wake MSWLF	MSW	LF	\$32.00 Yes
Wake	9223TP-TP-	Buffaloe Wood Recycling Facility	LCID	TP	\$0.00 N/a
Wake	9224-MWP-2012	Wake Reclamation, LLC	CD	TP	\$40.00 No
Wake	9227T-TRANSFER-2012	Thornton Road Mixed Waste Transfer and Recycling Center	CD	Trans	\$0.00 No
Wake	9228-CDLF-2001	Red Rock Disposal C&D Landfill	CD	LF	\$40.00 No
Wake	9230-CDLF-2014	Greenway Waste Solutions of Apex, LLC	CD	LF	\$43.50 Yes
Wake	9231-CDLF-2012	Brownfield Road C&D Landfill	CD	LF	\$60.00 No
Wake	9233T-TRANSFER-2008	Raleigh, City of East Wake Transfer Station	MSW	Trans	\$41.00 Yes
Wake	9234-TRANSFER-2012	Wake Transfer Station	CD	Trans	\$65.00 No
Wake	9237T-TRANSFER-2020	Capitol Waste Transfer, LLC	CD	Trans	\$58.00 Yes
Wake	9240-MWP-2017	Elite Waste Services Pristine Water Facility	CD	MatRecovery	\$38.00 N/a
Wake	9241-TRANSFER-2020	Morrisville Transfer Station	MSW	Trans	\$64.00 Yes
Wake	9242-MWP-2020	Wall Recycling - Garner Road	CD	MatRecovery	\$38.00 N/a
Wake	9242-TRANSFER-2020	Wall Recycling - Garner Road	MSW	Trans	\$50.00 N/a
Warren	9302T-TRANSFER-1995	Warren County Transfer Station	MSW	Trans	\$67.00 Yes
Washington	9404-CDLF-1996	Washington County C&D Landfill	CD	LF	\$60.00 No
Watauga	9502-LCID-2016	Watauga County Landclearing	LCID	TP	\$59.00 N/a
Watauga	9503T-TRANSFER-1996	Watauga Co Transfer Facility	MSW	Trans	\$59.00 Yes
Wayne	9601-CDLF-1997	Wayne County CDLF	CD	LF	\$31.50 No
Wayne	9606-MSWLF-1998	Wayne County Landfill	MSW	LF	\$31.50 No
Wayne	9607T-TRANSFER-1997	Goldsboro, City of Transfer Station	MSW	Trans	\$31.50 Yes
Wilkes	9704-MSWLF-1993	Wilkes County MSWLF	MSW	LF	\$43.00 Yes
Wilson	9808T-TRANSFER-2000	Black Creek Road Transfer Station	MSW	Trans	\$62.50 Yes
Wilson	9809-CDLF-2004	Wilson County Westside C&D Landfill	CD	LF	\$40.00 Yes
Yadkin	9903T-TRANSFER-1994	Yadkin County Transfer Facility	MSW	Trans	\$70.00 No
Yancey	10003T-TRANSFER-1995	Yancey-Mitchell Transfer Station	MSW	Trans	\$58.68 No
rancey	100031-11(ANS) E1(-1333	Turiocy Witchell Hallslei Station	IVISAA	110113	

O. Transfer and Mixed Waste Processing Facilities FY 2021-2022

Permit #	Facility	2021-2022	Disposal Destination	Permit #
0105-TP-	Cobles C&D T&P	643	Foss Recycling	Recycling
0202T-TRANSFER-1998	Alexander County Transfer Station	24,187	Foothills Environmental Landfill	1403-MSWLF-1998
0303T-TRANSFER-1994	Alleghany County Transfer Facility	12,005	Foothills Environmental Landfill	1403-MSWLF-1998
0603-TRANSFER-	Avery County Transfer Station	20,932	Bristol Integrated Solid Waste Management F	U0035-MSWLF-
0703T-TRANSFER-1994	Beaufort County Transfer Station	31,262	East Carolina Regional Landfill	0803-MSWLF-1993
0904T-TRANSFER-1995	Bladen County Transfer Station	21,597	Sampson County Disposal, LLC	8202-MSWLF-2000
10003T-TRANSFER-1995	Yancey-Mitchell Transfer Station	28,842	Foothills Environmental Landfill	1403-MSWLF-1998
1010T-TRANSFER-1997	Brunswick County Transfer Station	159,678	Sampson County Disposal, LLC	8202-MSWLF-2000
1010T-TRANSFER-1997	Brunswick County Transfer Station	9,374	Sonoco Recycling	Recycling
1104-TRANSFER-1993	Waste Management Of Asheville	58,717	Union County Landfill	U0048-MSWLF-
1104-TRANSFER-1993	Waste Management Of Asheville	54,778	Haywood Co White Oak Landfill	4407-MSWLF-1993
1108T-TRANSFER-1996	Buncombe County Transfer Station	109,484	Buncombe County MSW Landfill	1107-MSWLF-1996
1108T-TRANSFER-1996	Buncombe County Transfer Station	58,431	Buncombe County C&D Unit	1107-CDLF-1998
1205T-TRANSFER-1998	Burke County Transfer Facility	62,555	Foothills Environmental Landfill	1403-MSWLF-1998
1604-TRANSFER-1993	Coastal Regional Solid Waste Management Autho	115,043	CRSWMA - Long Term Regional Landfill	2509-MSWLF-1999
1607-TRANSFER-2019	Green Recycling Transfer Station at Hibbs Road	17,970	Maysville C&D Recycling & Recovery Facility	5202-TP-2012
1805-TRANSFER-2001	GDS Recycling Services	4,616	Blackburn Resource Recovery Landfill Facility	1803-MSWLF-1997
1808T-TRANSFER-	Hickory, City of Transfer Station	28,244	Blackburn Resource Recovery Landfill Facility	1803-MSWLF-1997
1912-TP-2022	Triad Transfer Station	16,423	Great Oak Landfill	7607-MSWLF-2015
2003-TRANSFER-2020	Regional Disposal and Metal	3,235	Pine Bluff Landfill GA	U0033-MSWLF-
2003-TRANSFER-2020	Regional Disposal and Metal	1,926	Whitestone Valley C&D Landfill GA	U0125-CDLF-
2101T-TRANSFER-2001	Edenton, Town of Transfer Station	3,634	East Carolina Regional Landfill	0803-MSWLF-1993
2202T-TRANSFER-1997	Clay County Transfer Station	5,801	R & B Landfill GA	U0038-MSWLF-
2403T-TRANSFER-1997	Columbus County Transfer Station	39,849	Sampson County Disposal, LLC	8202-MSWLF-2000
2404-TRANSFER-2020	Big D T&P Facility	5,865	Marion Co. C & D Reclamation	U0124-CDLF-
2510T-TRANSFER-1997	Cherry Point Transfer Station	3,131	CRSWMA - Long Term Regional Landfill	2509-MSWLF-1999
2609-TRANSFER-	Fayetteville, City of Transfer Station	193,044	Sampson County Disposal, LLC	8202-MSWLF-2000
2609-TRANSFER-	Fayetteville, City of Transfer Station	2,391	Sonoco Recycling	Recycling
2609-TRANSFER-	Fayetteville, City of Transfer Station	8	Wheelabrator Portsmouth Inc VA	U0108-INCIN-

Permit #	Facility	2021-2022	Disposal Destination	Permit #
2703T-TRANSFER-1996	Currituck County Transfer Station	28,976	East Carolina Regional Landfill	0803-MSWLF-1993
2703T-TRANSFER-1996	Currituck County Transfer Station	2,038	Soundside C&D Waste Transfer & Recycling	2705T-TRANSFER-2011
2703T-TRANSFER-1996	Currituck County Transfer Station	447	Sims Metal Management	VAD: 988207619
2703T-TRANSFER-1996	Currituck County Transfer Station	72	SPSA Regional Landfill Recycling	PBR-072
2705T-TRANSFER-2011	Soundside C&D Waste Transfer & Recycling Cent	6,773	Atlantic Waste Disposal Inc VA	U0039-MSWLF-
2706-TRANSFER-2013	Bay Disposal, LLC	23,094	Centerville Turnpike CDD Landfill VA	U0117-CDLF-
2706-TRANSFER-2013	Bay Disposal, LLC	2,590	RDS	RECYCLING
2706-TRANSFER-2013	Bay Disposal, LLC	2,285	Wheelabrator Portsmouth Inc VA	U0108-INCIN-
2805T-TRANSFER-	Dare County Transfer Station	60,913	East Carolina Regional Landfill	0803-MSWLF-1993
3103-TRANSFER-2007	Duplin County Transfer Station	40,775	Sampson County Disposal, LLC	8202-MSWLF-2000
3212-TRANSFER-2014	Durham, City of Transfer Station	157,414	Sampson County Disposal, LLC	8202-MSWLF-2000
3214T-TRANSFER-2001	Durham Transfer Station	186,281	Sampson County Disposal, LLC	8202-MSWLF-2000
3214T-TRANSFER-2001	Durham Transfer Station	30,737	Red Rock Disposal C&D Landfill	9228-CDLF-2001
3214T-TRANSFER-2001	Durham Transfer Station	4,878	Wake Reclamation, LLC	9224-MWP-2012
3214T-TRANSFER-2001	Durham Transfer Station	579	Wheelabrator Portsmouth Inc VA	U0108-INCIN-
3217-MWP-2019	Wall Recycling Holman Street Facility	61,099	Red Rock Disposal C&D Landfill	9228-CDLF-2001
3302T-TRANSFER-1998	Edgecombe County Transfer Station	19,418	East Carolina Regional Landfill	0803-MSWLF-1993
3416T-TRANSFER-	Overdale Road Transfer Station	83,922	Uwharrie Env. Reg. Landfill	6204-MSWLF-1995
3416T-TRANSFER-	Overdale Road Transfer Station	53,615	Great Oak Landfill	7607-MSWLF-2015
3424-TRANSFER-2020	Abbey Green Transfer Station	26,456	A-I Sandrock C&D Landfill	4117-CDLF-2008
3424-TRANSFER-2020	Abbey Green Transfer Station	25,946	WI High Point Landfill, LLC	4116-CDLF-2012
3424-TRANSFER-2020	Abbey Green Transfer Station	2,726	Hanes Mill Road Landfill	3402-MSWLF-1997
3503-TRANSFER-	Franklin County Transfer Station	46,446	Upper Piedmont Regional Landfill	7304-MSWLF-1997
3503-TRANSFER-	Franklin County Transfer Station	1,800	Barham Farms	Agricultural
3503-TRANSFER-	Franklin County Transfer Station	1,110	Sonoco	Recycling
3503-TRANSFER-	Franklin County Transfer Station	77 I	Central Carolina Tire Processing	4308-TIRETP-
3503-TRANSFER-	Franklin County Transfer Station	75	Freindship Used Clothing	Reuse
3503-TRANSFER-	Franklin County Transfer Station	52	Noble Oil	Energy
3503-TRANSFER-	Franklin County Transfer Station	28	Metech Electronic Recycling	Electronics
3503-TRANSFER-	Franklin County Transfer Station	4	Greasecycle	Grease

Permit #	Facility	2021-2022	Disposal Destination	Permit #
3505-MWP-2020	Wall Recycling	24,926	Brownfield Road C&D Landfill	9231-CDLF-2012
3505-TP-2020	Wall Recycling	24,926	Brownfield Road C&D Landfill	9231-CDLF-2012
3608-TRANSFER-1993	Waste Management Of Carolinas	52,899	Richland Landfill, Inc. SC	U0050-MSWLF-
3608-TRANSFER-1993	Waste Management Of Carolinas	929	BFI-Charlotte Mtr Speedway Landfill V	1304-MSWLF-1992
3803-TRANSFER-	Graham County Transfer Station	7,082	Haywood Co White Oak Landfill	4407-MSWLF-1993
3803-TRANSFER-	Graham County Transfer Station	193	Pine Bluff	U0033-MSWLF-
4116-MWP-2012	High Point C&D Waste Reclamation	1,116	WI High Point Landfill, LLC	4116-CDLF-2012
4118T-TRANSFER-	Bishop Road Transfer Station	153,861	Uwharrie Env. Reg. Landfill	6204-MSWLF-1995
4118T-TRANSFER-	Bishop Road Transfer Station	402	Great Oak Landfill	7607-MSWLF-2015
4120T-TRANSFER-	Greensboro, City of Transfer Station	236,885	Great Oak Landfill	7607-MSWLF-2015
4122T-TRANSFER-2012	Burnt Poplar Transfer Station	63,660	Uwharrie Env. Reg. Landfill	6204-MSWLF-1995
4122T-TRANSFER-2012	Burnt Poplar Transfer Station	83	Sampson County Disposal, LLC	8202-MSWLF-2000
4204-TRANSFER-2013	Halifax County Landfill	18,447	Atlantic Waste Disposal Inc VA	U0039-MSWLF-
4205T-TRANSFER-1997	Weldon, Town of Transfer Facility	57,206	Sampson County Disposal, LLC	8202-MSWLF-2000
4307T-TRANSFER-1997	Harnett County Transfer Station	46,826	Sampson County Disposal, LLC	8202-MSWLF-2000
4309T-TRANSFER-	Anderson Creek Transfer Station	35,566	Sampson County Disposal, LLC	8202-MSWLF-2000
4408-MWP-	Haywood County MWP Facility	22,506	Haywood Co White Oak Landfill	4407-MSWLF-1993
4504T-TRANSFER-1998	Henderson County Transfer Facility	116,013	Upstate Regional Landfill, Union County	442441-1101
4508-TP-2020	Garbage Pal, LLC	3,717	Buncombe County Transfer Station	1108T-TRANSFER-1996
4508-TP-2020	Garbage Pal, LLC	2,345	Twin Chimneys Landfill SC	U0120-MSWLF-
4508-TP-2020	Garbage Pal, LLC	1,200	Henderson County Transfer Facility	4504T-TRANSFER-1998
4508-TP-2020	Garbage Pal, LLC	326	Enterprise Material Handling SC	U0129-CDLF-
4602T-TRANSFER-1995	Hertford County Transfer Station	1,970	East Carolina Regional Landfill	0803-MSWLF-1993
4702-TRANSFER-1994	Hoke County Transfer Station	38,458	Sampson County Disposal, LLC	8202-MSWLF-2000
4904T-TRANSFER-1998	Iredell County Transfer Station	63,765	Iredell County Sanitary LF	4903-MSWLF-1993
5003T-TRANSFER-	Jackson County Scott Creek Transfer Station	34,958	R & B Landfill GA	U0038-MSWLF-
5202-TP-2012	Maysville Recycling and Recovery	52,832	Maysville C & D	5203-CDLF-2013
5202-TP-2012	Maysville Recycling and Recovery	34	CRSWMA - Long Term Regional Landfill	2509-MSWLF-1999
5304T-TRANSFER-1993	Waste Man Lee Co. Transfer Station	31,542	Great Oak Landfill	7607-MSWLF-2015
5305-TRANSFER-2013	Sanford Transfer Station	53,231	Sampson County Disposal, LLC	8202-MSWLF-2000

Permit #	Facility	2021-2022	Disposal Destination	Permit #
5305-TRANSFER-2013	Sanford Transfer Station	4,855	Sonoco Recycling	Recycling
5405T-TRANSFER-1998	Lenoir County Transfer Facility	29,293	East Carolina Regional Landfill	0803-MSWLF-1993
5408-TRANSFER-2014	Deep Run Transfer Station	34,737	Sampson County Disposal, LLC	8202-MSWLF-2000
5408-TRANSFER-2014	Deep Run Transfer Station	1,831	Sonoco - Hartsville, SC	Processing
5408-TRANSFER-2014	Deep Run Transfer Station	338	Onslow County Solid Waste Recycling	Recycling
5602T-TRANSFER-1995	McDowell Co Transfer Facility	85,939	Foothills Environmental Landfill	1403-MSWLF-1998
5704T-TRANSFER-2008	Highlands Transfer Station	11,375	Macon County Landfill Open	5703-MSWLF-1992
5803T-TRANSFER-2002	Madison County Transfer	12,018	Lakeway Recycling & Sanitation, Inc.	U0051-MSWLF-
6014-TRANSFER-2009	Queen City Transfer Station	266,233	Chambers Development of North Carolina, I	0403-MSWLF-2010
6014-TRANSFER-2009	Queen City Transfer Station	12,512	Richland Landfill, Inc. SC	U0050-MSWLF-
6029-TRANSFER-2012	O'Leary Resource Recovery Center	35,343	Chambers Development of North Carolina, I	0403-MSWLF-2010
6029-TRANSFER-2012	O'Leary Resource Recovery Center	206	BFI-Charlotte Mtr Speedway Landfill V	1304-MSWLF-1992
6029-TRANSFER-2012	O'Leary Resource Recovery Center	37	Queen City Transfer Station	6014-TRANSFER-2009
6037-TP-2020	Greenway Recycling of North Meck, LLC	1,101	Highway 49 C&D Landfill & Recycling Green	1306-CDLF-2000
6037-TP-2020	Greenway Recycling of North Meck, LLC	876	Mining Road Landfill	U0128-CDLF-
6038-TRANSFER-2020	South Charlotte Transfer Station	134,919	Chambers Development of North Carolina, I	0403-MSWLF-2010
6038-TRANSFER-2020	South Charlotte Transfer Station	7,694	Richland Landfill, Inc. SC	U0050-MSWLF-
6202MRF-MWP-	Uwharrie Environmental MRF	2,837	GDS Recycling Services	1805-TRANSFER-2001
6202MRF-MWP-	Uwharrie Environmental MRF	128	Sonoco	Recycling
6202MRF-MWP-	Uwharrie Environmental MRF	58	D H Griffin Wrecking Co Inc	Recovery
6202MRF-MWP-	Uwharrie Environmental MRF	6	Electronic Recyclers	Electronics
6302-TRANSFER-1994	Uwharrie Env Inc/Moore Cty Transfer Station	55,707	Uwharrie Env. Reg. Landfill	6204-MSWLF-1995
6405T-TRANSFER-2001	Rocky Mount, City of Transfer Station #2	84,262	East Carolina Regional Landfill	0803-MSWLF-1993
6405T-TRANSFER-2001	Rocky Mount, City of Transfer Station #2	2,322	Sonoco	Recycling
6504-MWP-2016	New Hanover County Materials Recovery & Recy	2,175	New Hanover County Landfill	6504-MSWLF-2017
6712-TRANSFER-2016	Folkstone C&D Recycling Collection/Transfer Stat	22,979	Maysville C&D Recycling & Recovery Facility	5202-TP-2012
6903T-TRANSFER-1993	Pamlico County Transfer Station	16,987	CRSWMA - Long Term Regional Landfill	2509-MSWLF-1999
7003T-TRANSFER-1994	Pasquotank County Transfer Station	27,443	Atlantic Waste Disposal Inc VA	U0039-MSWLF-
7003T-TRANSFER-1994	Pasquotank County Transfer Station	267	East Carolina Regional Landfill	0803-MSWLF-1993
7003T-TRANSFER-1994	Pasquotank County Transfer Station	61	Brunswick Waste Management Facility LLC	U0024-MSWLF-

Permit #	Facility	2021-2022	Disposal Destination	Permit #
7003T-TRANSFER-1994	Pasquotank County Transfer Station	15	Empire Recycling of Morgan's Corner	Recycling
7003T-TRANSFER-1994	Pasquotank County Transfer Station	8	Hi-Tech Recycling & Sales	Recovery
7103T-TRANSFER-1990	Pender County Transfer Station	30,056	Sampson County Disposal, LLC	8202-MSWLF-2000
7202T-TRANSFER-1995	Perquimans-Chowan-Gates Transfer	26,811	East Carolina Environmental Regional Landfill	East Carolina Regional L
7202T-TRANSFER-1995	Perquimans-Chowan-Gates Transfer	654	Central Carolina Tire Processing	4308-TIRETP-
7202T-TRANSFER-1995	Perquimans-Chowan-Gates Transfer	521	SIMS Metal Management	Scrap Metal
7202T-TRANSFER-1995	Perquimans-Chowan-Gates Transfer	481	RDS	Recycling
7202T-TRANSFER-1995	Perquimans-Chowan-Gates Transfer	116	Strategic Materials	Glass
7202T-TRANSFER-1995	Perquimans-Chowan-Gates Transfer	78	Chowan Metal	Metal
7202T-TRANSFER-1995	Perquimans-Chowan-Gates Transfer	35	American Greenz	Electroncis
7404-MWP-2016	Pitt County Materials Recovery & Recycling Facilit	29,573	C & D Landfill Inc	7407-CDLF-2009
7404T-MWP-1996	Pitt County Transfer Station	120,525	East Carolina Regional Landfill	0803-MSWLF-1993
7404T-MWP-1996	Pitt County Transfer Station	6,870	Craven Wood Energy	Recovery
7404T-MWP-1996	Pitt County Transfer Station	3,636	NC Mulch	Mulch
7404T-MWP-1996	Pitt County Transfer Station	3,528	Central Carolina Tire Monofill	4304-TIRELF-1992
7404T-MWP-1996	Pitt County Transfer Station	517	Craven Ag Service Compost Facility	2514-COMPOST-2014
7406T-TRANSFER-2001	EJE Recycling Transfer Station	29,474	East Carolina Regional Landfill	0803-MSWLF-1993
7504T-TRANSFER-2005	Polk County Transfer Station	24,342	Union County Landfill Upstate Reg LF SC	U0048-MSWLF-
7605T-TRANSFER-2002	Asheboro, City of Recycling/SW Transfer Station	13,464	Great Oak Landfill	7607-MSWLF-2015
7605T-TRANSFER-2002	Asheboro, City of Recycling/SW Transfer Station	349	North Davidson Recycle	Recycling
7606-TP-2021	Wall Recycling Facility	20,821	Wall Recycling CDLF	7606-CDLF-2021
7703T-TRANSFER-1994	Richmond County Transfer Facility	38,251	Uwharrie Env. Reg. Landfill	6204-MSWLF-1995
7703T-TRANSFER-1994	Richmond County Transfer Facility	889	Central Carolina Tire Processing	4308-TIRETP-
7703T-TRANSFER-1994	Richmond County Transfer Facility	186	Cross Creek Metal	Metal
7703T-TRANSFER-1994	Richmond County Transfer Facility	182	Uwharrie Environmental	Recycling
7703T-TRANSFER-1994	Richmond County Transfer Facility	65	Oil Mill Salvage Recyclers, Inc	Metals
7703T-TRANSFER-1994	Richmond County Transfer Facility	30	Heritage Crystal Clean, LLC	Recyclings
7703T-TRANSFER-1994	Richmond County Transfer Facility	11	Southern Environmental Solutions of the Car	Recovery
7703T-TRANSFER-1994	Richmond County Transfer Facility	10	Green Energy	Non Permitted
7902T-TRANSFER-1991	Rockingham CountyTransfer Facility	7,175	Rockingham County Landfill	7904-MSWLF-1995

Permit #	Facility	2021-2022	Disposal Destination	Permit #
7903T-TRANSFER-1991	Eden, City of Transfer Station	6,784	Rockingham County Landfill	7904-MSWLF-1995
8004T-TRANSFER-1995	East Spencer Waste Transfer Facility	45,178	Great Oak Landfill	7607-MSWLF-2015
8004T-TRANSFER-1995	East Spencer Waste Transfer Facility	233	Winston-Salem Recycle Center	Recycling
8104T-TRANSFER-1998	Rutherford County Transfer Station	48,140	Foothills Environmental Landfill	1403-MSWLF-1998
8302T-TRANSFER-1997	Scotland County Transfer Station	30,690	Uwharrie Env. Reg. Landfill	6204-MSWLF-1995
8702T-TRANSFER-	Swain County Transfer Facility	9,313	R & B Landfill GA	U0038-MSWLF-
9005T-TRANSFER-1999	Union County Transfer Station	152,928	Chambers Development of North Carolina, I	0403-MSWLF-2010
9014-TRANSFER-2014	Waste Connections Monroe Transfer Station	103,715	Chambers Development of North Carolina, I	0403-MSWLF-2010
9014-TRANSFER-2014	Waste Connections Monroe Transfer Station	4,501	ReCommunity Republic MRF	Recycling
9102T-TRANSFER-1997	Vance County Transfer Station	49,616	Upper Piedmont Regional Landfill	7304-MSWLF-1997
9211T-TRANSFER-1990	Cary, Town of Transfer Station	1,622	Wake County South Wake MSWLF	9222-MSWLF-2008
9215T-TRANSFER-1994	Waste Management Of Raleigh/Durham Transfer	13,535	Great Oak Landfill	7607-MSWLF-2015
9217-TRANSFER-1994	WI Garner Transfer Station	39,404	Sampson County Disposal, LLC	8202-MSWLF-2000
9224-MWP-2012	Wake Reclamation, LLC	41,307	Brownfield Road C&D Landfill	9231-CDLF-2012
9227T-TRANSFER-2012	Thornton Road Mixed Waste Transfer and Recycl	59,712	Upper Piedmont Regional Landfill	7304-MSWLF-1997
9227T-TRANSFER-2012	Thornton Road Mixed Waste Transfer and Recycl	87	Wake County South Wake MSWLF	9222-MSWLF-2008
9227T-TRANSFER-2012	Thornton Road Mixed Waste Transfer and Recycl	74	Brunswick Waste Management Facility LLC	U0024-MSWLF-
9233T-TRANSFER-2008	Raleigh, City of East Wake Transfer Station	354,262	Wake County South Wake MSWLF	9222-MSWLF-2008
9234-TRANSFER-2012	Durant Road Transfer Station	38,582	Brownfield Road C&D Landfill	9231-CDLF-2012
9237T-TRANSFER-2020	Capitol Waste Transfer, LLC	30,088	Shotwell Landfill, Inc	9226-CDLF-2020
9240-MWP-2017	Apex - Wall Recycling, LLC	45,768	Red Rock Disposal C&D Landfill	9228-CDLF-2001
9241-TRANSFER-2020	Morrisville Transfer Station, LLC	49,710	Shotwell Landfill, Inc	9226-CDLF-2020
9241-TRANSFER-2020	Morrisville Transfer Station, LLC	12,592	Upper Piedmont Regional Landfill	7304-MSWLF-1997
9241-TRANSFER-2020	Morrisville Transfer Station, LLC	11,005	Red Rock Disposal C&D Landfill	9228-CDLF-2001
9241-TRANSFER-2020	Morrisville Transfer Station, LLC	7,802	Brownfield Road C&D Landfill	9231-CDLF-2012
9241-TRANSFER-2020	Morrisville Transfer Station, LLC	1,754	Lunenburg County Sanitary Lf VA	U0127-MSWLF-
9242-MWP-2020	Wall Recycling - Garner Road	71,155	Brownfield Road C&D Landfill	9231-CDLF-2012
9242-TRANSFER-2020	Wall Recycling - Garner Road	23,102	Upper Piedmont Regional Landfill	7304-MSWLF-1997
9302T-TRANSFER-1995	Warren County Transfer Station	7,609	Brunswick Waste Management Facility LLC	U0024-MSWLF-
9302T-TRANSFER-1995	Warren County Transfer Station	1,050	Vance County Transfer Station	9102T-TRANSFER-199

Permit #	Facility	2021-2022	Disposal Destination	Permit #
9503T-TRANSFER-1996	Watauga Co Transfer Facility	50,823	Eco-Safe Landfill TN	U0118-MSWLF-
9607T-TRANSFER-1997	Goldsboro, City of Transfer Station	12,500	Wayne County Landfill	9606-MSWLF-1998
9607T-TRANSFER-1997	Goldsboro, City of Transfer Station	251	Sonoco Recycling	Recycling
9808T-TRANSFER-2000	Black Creek Road Transfer Station	142,780	Sampson County Disposal, LLC	8202-MSWLF-2000
9808T-TRANSFER-2000	Black Creek Road Transfer Station	1,828	Sonoco Recycling	Recycling
9903T-TRANSFER-1994	Yadkin County Transfer Facility	60,616	Foothills Environmental Landfill	1403-MSWLF-1998
U0045-TRANS-	Fort Mill Transfer Station SC #453323-6001	172,824	BFI-Charlotte Mtr Speedway Landfill V	1304-MSWLF-1992
U0045-TRANS-	Fort Mill Transfer Station SC #453323-6001	8,733	Lake Norman Landfill	5504-CDLF-1999
U0107-TRANS-	First Piedmont Corporation Ringgold Transfer Sta	11,053	Upper Piedmont Reg Landfill	7304-MSWLF-1997
Total		6,048,828		

Permit #'s beginning with "U" represent out-of-state facilities.

P. Recycling and Solid Waste Management Report for Highway Construction, Maintenance Projects and Office Products.

FY 2021-2022



North Carolina Department of Transportation Materials and Tests Unit Resource Conservation Program



Recycling and Solid Waste Management Report For Highway Construction, Maintenance Projects, and Office Products



State Fiscal Year 2021-2022





INTRODUCTION

This report is a summary of the recycling and solid waste management efforts on highway construction and maintenance projects within the North Carolina Department of Transportation (NCDOT) for State Fiscal Year (FY) 2022 (July 1, 2021 - June 30, 2022) as required by NC General Statue (G.S.) 136-28.8(g) and G.S. 130A-309.14(3). These statutes mandate that the Department prepare an annual report on the amounts and types of recycled materials specified or used in construction and maintenance projects during the previous state fiscal year and review of bid procedures, respectively. The types of recycled materials incorporated into this report would routinely contribute to the consumer and industrial waste streams if not reused/recycled, compounding the problem of declining space in landfills, and resources.

Efforts to utilize recycled and solid waste materials are in response to the requirements of G.S 136-28.8(b) which mandates the Department use recycled materials in highway projects, where possible. All applications of recycled materials are to be consistent with economic feasibility, applicable engineering and environmental quality standards. In addition, the Department continues to comply with Chapter 136 of the General Statues to encourage the purchase or use of reusable, refillable, repairable, more durable, and less toxic supplies, and products.

In addition to recycled/recyclable materials from Department construction and maintenance activities, this report also contains information regarding common recyclable items such as glass, plastics, aluminum cans, office paper, etc. that were previously reported separately. Requirements for the submission of this office and rest area data are required by G.S. 130A-309.07 through 309.14, G.S. 143-58.2(f), and Executive Order 156.

One new component that is now being included in this annual report is the addition of recycling data from the NCDOT Roadside Environmental Unit's (REU) Litter Cleanup Programs. There are a total of five programs that remove both litter and recyclable materials that are collected along the Right-of-Way of various NCDOT roadways every year. Only the recycled portion of which is being reported here.

RESEARCH

NCDOT is continuously looking for new and innovative ways to reuse materials, reduce waste, recycle used products, and use products comprised of recycled content. To improve the types of materials recycled, their quantities, and improve overall accuracy of data collection, the Resource Conservation Program (RCP) Engineer has been seeking funding opportunities for new research ideas. However, due to recent events regarding the COVID-19 situation and current funding limitations, further pursuit of this proposed research project has been put on hold. The RCP Engineer will continue to evaluate possible changes to the composition of the recycled material data collected without a formal research project.





BID PROCEDURE REVIEW

The Department continues to review bidding procedures and processes yearly to encourage the purchase and use of recycled and reusable products and practices in construction and maintenance projects. Section 104-13 of the NCDOT Standard Specifications for Roads and Structures encourages Contractors to not only use recycled or solid waste materials in their projects, but also allows them the opportunity to initiate and develop the use of recycled products and construction methods that promotes sustainability. Furthermore, the contractor is required to report the use of recycled materials by July 1st each year.

DATA COLLECTION

All offices submitted data for this report via an online webform. The online <u>webform</u> is separated into two sections, one for the "construction and maintenance" data, and one for "DOT/DMV Offices and Rest Areas" data (formerly the "3R Report").

The totality of data included in this report comes from three separate sources:

- 1. HiCAMS (Highway Construction and Materials System) database,
- 2. Various NCDOT Offices (entered in a SharePoint form), and
- NCDOT Roadside Environmental Unit's Litter Cleanup Programs

The data reported in Table 1 from HiCAMS is denoted by an asterisk (*). HiCAMS is NCDOT's main repository of project and material level information. The HiCAMS information, however, is not conclusive, as many county maintenance project materials are not included. The online data collection form that was implemented in FY 2017 was adjusted to collect these materials that would not traditionally be found in HiCAMS. Contractor data reporting continues to be an area in which the RCP Engineer is working on additional methods to increase compliance. NCDOT Standard Specification Section 104-13 states that contractors are to report the quantities of reused or recycled materials for each contract and any practice that minimized the environmental impacts by July 1st each year, but the reporting response rate remains low.

The data reported in Table 1 are all rounded down to the nearest whole number for each item. Several important points regarding data collection need to be made for clarification and consistency purposes:

- This is the first year that Reclaimed Asphalt Pavement (RAP) quantities and Reclaimed Asphalt Shingles (RAS) quantities are being reported as one item. This is necessary since changes were made to NCDOT's HiCAMS database that now require the combined reporting of these two constituents.
- The glass beads (Section 5) contained in pavement markings can come from recycled sources, however the exact percentage and quantity is not completely known. Therefore, the entire quantity of glass beads is currently listed as a recycled/recyclable product.
- The Plastics section (Section 6) includes products that contain recycled components and products that could be recycled in the future. The plastic pipe





component is composed of all dimensions and compositions of plastic pipe. The exact amount of recycled plastic and recyclable plastic cannot be determined given the limited amount of data present. Therefore, all plastic pipe types and sizes were combined in a single category.

- 4. The Metals section (Section 8) is presumed to be composed of steel. However, various grades and types of steels are included, and our office cannot verify that this section does not include other metals such as Aluminum. Furthermore, the materials listed do not specify a recycled content amount. The materials are included as a product that will be, or could be recycled in the future, and one that contains an unknown quantity of recycled metals presently. It is therefore included as both a recyclable product and a recycled product.
- Scrap metal is listed as one line item in Section 8; some of the scraps are presumed to be recycled guardrail, sheet piles, and pipes, but their individual quantities cannot be determined at this time.
- Section 3 (Coal Combustion Products) contains Fly Ash quantities that are derived from HiCAMS, but do not currently include those quantities that are included in concrete mix designs, and any that may be contained in pre-cast concrete pipes or structural elements.

Table 1: NCDOT Recycled Products & Solid Waste Utilization in Construction & Maintenance Projects

Product Category / Description	Quantity	Unit of Measure
1-Asphalt:		
Reclaimed Asphalt Pavement (RAP)	1,975,724	Tons
Reclaimed Asphalt Shingles (RAS)	1,873,724	
2-Organics:		
Mulch (wood)	22,955	Cubic Yards
Mulch (hydromulch)	7,275	Bales
Earth/Soil Fill (not for compost)	54,003	Tons
Vegetative Debris (not for compost)	43	Tons
Silt Fence Posts	8,570	Each
Scrap Wood/Lumber/Piles/Posts	618	Tons
Wood Pallets	25	Each
Sign Posts	2,282	Each
3-Coal Combustion Products:		
Fly Ash	80	Tons
4-Concrete:		
Recycled Concrete	1,233,178	Tons
5-Glass:		
Glass Beads	7,998	Tons
6-Plastics:		
Plastic Guardrail Offset Blocks	273,219	Each
Plastic Pipe (All Types and Sizes)	186,256	Linear Feet
Type III Barricades	30,361	Linear Feet
7-Rubber:		
Tire Sidewalls	65,840	Each





Miscellaneous Rubber	27	Tons	
8-Metals:			
Steel Beams	851	Each	
Signal Heads	140	Each	
Scrap Metal	588	Tons	
Cable Guiderail	398,561	Linear Feet	
Guardrail	395,491	Linear Feet	
Signposts	46,051	Each	
Signs	44	Tons	
Sheet Piles	33	Tons	
9-Other:			
Comingled Items	37	Ton	

- (*) Data pulled from HiCAMS as of 9/13/2022
- (^) Data pulled from HiCAMS and combined with data reported by NCDOT field offices on 9/23/2022

The data reported in Table 2 are all rounded down to the nearest whole number for each item. Several offices and rest areas report their recycling report data as comingled recycling. As such, it is not possible to determine the quantities of each constituent material, and therefore a "comingled" product line is listed in Table 2.

Table 2: NCDOT Recycled Materials from NCDOT Offices and Rest Areas
(formerly the "3R Report" data)

Product Category	Quantity	Unit of Measure
Office Paper	55,443	Pounds
Aluminum Cans	14,219	Pounds
Plastic - Soda/Drink Bottles	21,344	Pounds
Plastic - Other than Bottles	26,743	Pounds
Glass Bottles	7,424	Pounds
Cardboard	214,130	Pounds
Fluorescent Light Bulbs	365	Each
Appliances (Various)	6	Each
Toner Cartridges	842	Each
Petroleum Products	14,242	Gallons
Pesticide Containers	1,265	Each
Batteries	29,539	Pounds
Comingled Recycling	29,782	Pounds

The total weight of office and rest area recycling is 398,624 pounds. This total does not include items for which the unit of measure for a recycled item was listed as each or gallon. Table 3 contains the reported recycling data from the NCDOT Roadside Environmental Unit's various litter cleanup programs.





Table 3: Comingled Recycling from NCDOT Roadside Environmental Unit's Litter
Cleanup Programs

REU Program	Quantity (lbs.)	
Adopt-A-Highway	87,255	
Contracted Removal	145,410	
NCDOT Personnel	21,105	
Sponsor-A-Highway	170,925	
Other	2,895	
Total	427,590	

FUTURE PLANNED WORK

Future data collection and reporting efforts will include several updates to the current data collection and reporting formats. These planned changes include:

- Adding charts and graphs of the past several reports' recycling totals to depict recycling trends in such products over time
- A separation into three distinct tables of the following product categories:
 - Products currently recycled by NCDOT
 - Recyclable products that can/could be recycled in the future
 - Products which were recycled by other entities in conjunction with NCDOT projects
- Modifying the data inputs and reporting capabilities of the NCDOT HiCAMS system to better capture constituent data, and thereby increasing the granularity of data included in this report.
 - The Fly-Ash category will be changed to incorporate fly-ash used in all concrete mixes and pre-cast elements
 - The RAP and RAS will eventually be separated out into two different constituents again
 - Additional changes may occur to the reporting of recycled concrete and glass beads constituents as well



Department of Administration Environmentally Preferred Purchasing

For more information regarding this report, please contact:

David O'Neal, State Purchasing Officer and Director of the N.C. Division of Purchase and Contract, at 984-236-0210 or david.o-neal@doa.nc.gov.

The N.C. Department of Administration promotes the purchase and use of sustainable, efficient supplies and products. As the department progresses with this effort, more of these products are being added to statewide term contracts and agency specific term contracts awarded through open market bids. For more information, visit the Division of Purchase and Contract's website at: https://ncadmin.nc.gov/about-doa/divisions/purchase-contract.

Solicitations advertised by the Division to Comply with NC G.S. 130A - 309.14(a1)

Bids advertised in the N.C. Division of Purchase and Contract contain a Recycling and Source Reduction section in the Instructions to Bidders. Also, in the Sustainability section, the division encourages bidders to support its sustainability efforts by requesting bidders to reduce use of paper and non-recyclable elements in their bid submission. When developing bid invitation language, requirements and specifications, purchasers continue to look at alternative methods and products that result in waste reduction, practicality, and cost-effectiveness.

Recycling and source reduction information provided by the contractors on bids received during the 2021-22 fiscal year indicate the sustainable features or criteria of those products. Sustainability descriptions include reusable, more durable, energy efficient, water efficient, washable, used, refillable, repairable, refurbished/rebuilt, less toxic, longer lasting, and recyclable.

Table 1 lists the IPS purchase awards by the type and dollar amounts awarded by the N.C. Division of Purchase and Contract.

Table 1

IPS Purchase by Bid Type	Number of	Percentage	Award Dollars by Bid	Percentage of
	Awards by	of Awards	Type	Award Dollar by
	Bid Type	by Bid Type		Bid Type
Agency RFP (Including	52	8%	\$508,862,874.85	43%
Services)				
Contractual Service	2	<1%	\$1,785,900.75	<1%
Open Market Purchase	39	6%	\$6,412,841.55	1%
Purchase from Quote	70	10%	\$31,493,050.02	3%
State Term Contract	20	3%	\$292,483,209.97	25%
Wavier of Competition	494	75%	\$348,811,568.44	29%
Grand Total	657	100%	\$1,189,849,445.58	100%



NC E-Procurement @ Your Service

As of February 13th, 2023, the enterprise-wide system has 37,375 registered vendors, 133 Ariba Buying users, 25 Ariba Contracts users and 25 Ariba Sourcing users who represent 133 entities across the State. This includes state agencies, hospitals and institutions, community colleges, K-12 public schools, universities, and local governments. NC eProcurement continues to contribute to a sustainable environment through significant reductions in hard copy document reproduction (paper, printers, and supplies) by utilizing electronic business transactions and electronic documents. NC eProcurement also continues to support State priorities for environmentally preferable products with over 9,527 catalog items clearly marked as "Recycled" of the total 359,453 catalog items.

Purchasing Compliance Reviews

North Carolina Administrative Code (01 NCAC 05B .1605) mandates that the Division of Purchase & Contract (P&C) conduct compliance reviews on purchasing practices of all state agencies (departments, institutions, hospitals, community colleges, and universities). All compliance reviews, except universities, are conducted using data from the NC E-Procurement system. Electronic data reduces the necessity of conducting most phases of the analysis on-site, thereby increasing efficiency as well as reducing travel costs, fuel emissions and operating expenses. In addition, all P&C compliance files are maintained electronically, improving sustainability.

Procurement Education

The Division of Purchase & Contract's (P&C) education programs offer North Carolina public procurement personnel and contract administrators the skills necessary to carry out their duties efficiently and effectively. The classes are offered free of charge. The only costs incurred by North Carolina agencies are travel-related expenses. To minimize impact to agency business operations and travel-related expenses, the classes are offered regionally throughout the state. NC E-Procurement web-based trainings are also available for those who are unable to travel. Overall, P&C's training program prepares purchasers across the state to recognize and seek out opportunities to provide reused, recycled, and sustainable items to satisfy the state's needs.

Procurement Applications

In its continued commitment to efficiency, the Division of Purchase and Contract will merge functionality of the current eVP, IPS and NC BIDS systems into one efficient platform to optimize the way state purchasers and vendors do business. Among other improved functions, the new eVP will increase transparency through enhanced public vendor search features, consolidate vendor account data, automate bid/contract extension postings, and streamline HUB and NCSBE certification processes.

Statewide Term Contracts

As existing term contracts are re-bid and new term contracts are developed, the state Division of Purchase and Contract continues to improve contracts by offering a wide range of sustainable or environmentally friendly products. Recycled content is encouraged pursuant to G.S. 143-58.2. Examples of the sustainable features of these term contracts are listed below.

Correction Enterprise Products, 001A - Oils, Lubricants, Greases, and Antifreeze - Correction
Enterprise offers synthetic and synthetic blend lubricant choices. Synthetic lubricants are
longer-lasting than conventional ones. Under this contract, the following synthetic lubricants



were purchased: synthetic blend motor oil, synthetic motor oil, synthetic gear oil pails, synthetic automatic transmission fluid, antifreeze and synthetic grease. As biodegradable lubricants are better for the environment, the following types were purchased: bar & chain oil, two-cycle oil, hydraulic oil and tractor transmission fluid. Several fluids are also available in biosynthetic formulations: two-cycle oil, motor oil, hydraulic oil and marine oil. State Surplus Property disposes of waste oil and antifreeze under contract.

- Rain Barrels These rain barrels are made from recycled pickle barrels.
- Reupholstery Services Recovering furniture prolongs its service life.
- HVAC Air Filters, 031A Extended-surface and electrostatically-enhanced filter offerings result
 in lower HVAC pressure drop, resulting in less energy use. Extended-surface filters also last
 much longer than traditional panel filters.
- Automotive, Industrial Parts and Supplies, 060A ¶ome products included have recycled
 materials with 10 percent-20 percent post-consume content.
- Storage Batteries, 060B Typical lead-acid batteries contain 60 80% recycled lead and plastic, according to the EPA. Battery cores (spent batteries) are considered an environmental hazard (G.S. 130A-309.70 prohibits the landfilling or incineration of lead-acid batteries) and are otherwise expensive to properly remove. All State agencies are required to dispose of battery cores under a separate battery recycle contract (LAB082714) administered by the State Surplus Property Agency.
- Vehicles, 070A Per the Steel Recycling Institute, 60% of a typical vehicle is steel or iron. Of
 that steel or iron, 25% of the shell of a vehicle is recycled material. Nearly 100% of the steel and
 iron of a retired vehicle is recycled. The current contract focuses on providing fuel-efficient
 vehicles, while also reducing fossil-fuel reliance through alternative fuels (E85 ethanol flex-fuel,
 CNG compressed natural gas, LPG liquefied petroleum gas (propane), AFV gasoline/electric
 hybrids, all-electric, B20 biodiesel), and meeting strict emissions standards.
 - Cars: All newer models (2017-2022) gas-model sedans are 4-cylinder compacts or mid-sized, with options for E85-capable or CNG/LPG-capable engines (Ford Focus, Ford Fusion). Also available are hybrids (Ford CMax, Chevrolet Volt). Gas model emissions are rated ULEV II (ultra-low-emission vehicle).
 - SUVs: All newer models (2017-2022) have an option for CNG/LPG-capable engines and include a 4-cylinder crossover (Dodge Journey) and a 6-cylinder mid-size (Nissan Pathfinder). Gas model emissions are rated ULEV II (ultra-low-emission vehicle).
 - Vans: Passenger vans all have an option for CNG/LPG-capable engines and include a
 4-cylinder compact (Dodge Caravan), plus full-size 6-cylinder models with E85-capable
 engines (Ford Transit Wagon, Ford Transit 350). Cargo vans also all have an option for
 CNG/LPG-capable engines and include a 4-cylinder compact (Nissan NV200) with an
 emission rating of SULEV II (super-ultra-low-emission vehicle), plus full-size 6-cylinder
 models with E85-capable engines (Ford Transit 250, Ford Transit 350). The cube van
 also has an option for a CNG/LPG-capable engine. The mobility van for wheelchair
 transport has an E85-capable engine, with an option for a CNG/LPG-capable engine.



- Pick-up trucks: These trucks include a 6-cylinder (Ford F150), or 8-cylinders with an
 option for ultra-low sulfur or B20 fuel capability (Ford F250, Ford F350). All pick-ups
 have an option for CNG/LPG-capable engines. Gas model emissions are rated LEV II
 (low-emission vehicle).
- Law Enforcement Vehicles: Requiring more power for pursuit purposes, there is still a
 6-cylinder sedan and a 6-cylinder SUV, in addition to 8-cylinder models. There are
 options for E85-capable or CNG/LPG-capable engines. Gas model emissions are rated
 ULEV II (ultra-low-emission vehicle).
- Cab and Chassis Trucks, 070E: Most gasoline versions may be purchased as diesels with ultralow sulfur or B20 fuel capability, and all versions have an option for a CNG/LPG-capable engine. Gas models' emissions are rated LEV II (low-emission vehicle). A conventional cab truck with diesel engine is also available.
- Type C (Conventional) School and Activity Buses, 071C Vehicles typically contain
 approximately 20% post-consumer recycled material by weight and 80 percent of the vehicle
 by weight is recovered for reuse. Used school buses are usually sold or are used for spare
 parts (the Department of Public Instruction, Transportation Services Section lists used school
 buses for sale on their website). There is an option to have a propane-powered engine.
- Utility, Transportation & Golf Vehicles & Related Accessories, Equipment, Parts and Services, 070G - These contracts cover an assortment of electric vehicles, all of which are quiet and release no emissions.
- Floor Coverings and Installations Services, 360A Recycled or recyclable content is required by the carpet covered within the nylon carpet specification.
- Propane, 405A Propane is the third most popular vehicle fuel in the world. It is produced as a
 by-product of petroleum refining or natural gas processing, with about 90% of the US supply
 produced domestically. Propane is a cleaner and cheaper fuel than the other two, with a
 higher-octane rating.
- Diesel, 405B This contract covers biodiesel (B20) and ultra-low-sulfur diesel (ULSD) #2. B20 blended fuel contains 80% diesel fuel and 20% virgin soy or reprocessed vegetable oil, resulting in a reduction of crude oil consumption. Compared to regular diesel, B20 biodiesel reduces emissions as follows: unburned hydrocarbons 20%, carbon monoxide 12%, particulate matter 12%. Nearly 2 billion gallons of biodiesel were produced in the U.S. in 2015. Ultra-low-sulfur diesel has 15 parts per million (ppm) of sulfur content compared to 500 parts per million sulfur content of the diesel primarily used in the past, resulting in less black soot and smell. Additionally, use of ULSD enables the use of advanced emissions control devices that reduce the precursors of ozone.
- Gasohol, 405C A mixture of gasoline and ethanol, the ethanol content reduces emissions.
 Under the right conditions, carbon monoxide emissions may be reduced by up to 30%.
 Ethanol is derived from biomass, including crop waste that would otherwise be left in the field.
 As such, ethanol is a renewable energy source that reduces dependence on fossil fuels. E10
 (10% ethanol) is compatible with any gasoline vehicle. E85 (85% ethanol) is for flex-fuel vehicles (FFV) only.



- Natural Gas, 405N Originally an unwanted by-product of producing oil, natural gas used to
 be burned off at the oil fields if cost-effective transportation for it was not available. Today, it is
 considered a valued commodity that is often returned to its reservoir for future recapture if
 transportation is problematic. Natural gas produces less carbon dioxide per joule of energy
 delivered than oil (29% less) and coal (44% less).
- Furniture, All Types, 420A Contains cabinets with 10% recycled content. Corrugated
 cardboard boxes contain 50% post-consumer waste and are 100% recyclable after use. Wood
 furniture manufacturers support sustainability through different practices, although the end
 product does not contain recycled content but is made from a renewable source. Packaging is
 recycled. Wood scraps are turned into mulch; blanket wrapping is used for shipping and wood
 is recycled to make particleboard. Solid wood furniture is also more durable. Ergonomic
 chairs, contain metal parts and wood seat pan can be disassembled, and recycled. Some
 furniture contains 65% post-consumer recycled content. 95% total recycled content.
- Mattresses, 420E Mattresses comprised of innersprings (like the type used primarily in the
 residential and hospitality bedding industries) now require successful evaluation to the 16 CFR
 Part 1633, the Consumer Product Safety Commission's new mattress flammability testing
 standard, "Standard for the Flammability (Open Flame) of Mattress Sets." Successful evaluation
 of products offered continue to require the 16 CFR Part 1632, Standard for the Flammability of
 Mattresses and Mattress Pads (directed toward cigarette ignition of mattresses). The revised
 specifications promote increased safety and durability to extend product life.
- Automated External Defibrillators (AED) and Accessories, 465B Defibrillators can be refurbished and packaging materials can be recycled.
- Medical Products Distribution, 475A Items which were offered under the following contracts
 are now covered under this contract: Ballasts (926B), Energy Saving Devices (926C). Lamps
 may contain up to 65% recycled content, including glass and mercury. Lamp packaging that
 may contain 73% recycled content. Some of the lamps are low mercury (TCLP compliant), nonhazardous. Low flow plumbing fixtures are offered to reduce water consumption.
 - Ballasts electronic types are available that are up to 30% more energy efficient, last longer, support variable illumination and reduce electromagnetic radiation compared to the older magnetic ones. Electronic ballasts contain no PCBs and can be disposed in the trash. Reduced product shape and size (form factor) also minimizes packaging and metal enclosure requirements.
 - LED Lighting Contract consists of lamps for cove lighting, area lighting, downlights, troffers, and wall packs employing LED illumination for energy savings. Packaging is 60% recycled materials. LED illumination uses 80% less energy than incandescent bulbs and lasts up to 25 times longer.
 - Energy Saving Devices Contract includes T8 size tubular fluorescent retrofit kits, LED exit signs, LED exit sign retrofit kits, occupancy/vacancy sensors, electronic dimmable ballasts, and controls. Products use LED illumination and dimmable ballasts for energy savings. T8 fluorescent lighting provides higher energy efficiency and less heat generation than older T12 lighting.



- Grounds Maintenance Equipment, 2210B According to the NC General Statute 143-58.2, it is
 the policy of this State to encourage and promote the purchase of products with recycled
 content and to purchase items that are reusable, refillable, repairable, more durable and less
 toxic to the extent that the purchase or use is practicable and cost effective. Contract includes,
 walk behind products/equipment, mowers and lawn and garden tractors, hand-held
 equipment, tractors, utility vehicles, golf and turf equipment, and other equipment. This
 equipment typically contains 20% recycled steel and plastic.
- Lathe & Metalworking Machine, 545A Various recyclable components.
- Traffic Control Devices, 4616A Sustainable product with small environmental impact.
 Recycled materials make up to 60% of the product and 29% of the components are rapidly
 renewable materials, primarily from pine trees. Other natural resources used come from
 cotton, sunflowers, and soya. The intermix beads are made from recycled glass.
- Vehicle Dedicated & Bi-Fuel Propane Conversion Kits, Accessories, Fuel Infrastructure and Installation, 557A - This contract enables existing vehicles to be converted from 100% gasoline-fueled into cleaner-burning propane or natural gas-fueled.
- Office Supplies, 615A Contains recycled products. Remanufactured Toner Cartridges are Refillable and avoid being added to the waste stream. plastic pens, recycled copy paper. Cardboard boxes for shipping are made with 100% recycled materials.
- Napkins, Bathroom Tissue, Paper Towels and Toilet Seat Covers, 640A Contains 20%-50% Post-Consumer Recycled Content, 100 % Recycled Content. Some Products are GreenSeal Certified, EPA Compliant, and Chlorine Free.
- Office Paper, 645A Contains both 100% and 50% post-consumer and chlorine free copy
 paper. In addition, all paper on this contract contains a certain % of recycled products. Lowest
 carbon footprint in all categories of US made carpet tile according to published EPD data.
- Agricultural Chemicals, 675A Recyclable containers are encouraged when available.
- Ammunition and Firearms, 680A Brass shell casings can be saved and recycled, and other
 casings can be reloaded.
- Law Enforcement Vehicle Upfits & Installation Services, 680D Vendors hired by the end user shall be responsible for any costs (direct or indirect) associated with damage and/or cleanup of a hazardous substance and/or oil spill caused by the Vendor or their agent. This responsibility shall extend to freight carriers who were hired by the Vendor to deliver the commodity or service to the end user. While on end user premises, the Vendor shall comply with all local, State and Federal requirement for the proper handling of hazardous substances and/or oil. For the purpose of this section, hazardous substances shall be defined as any substance, other than oil, which when discharged in any quantity may present an imminent and substantial danger to the public health, welfare AND/OR environment. Oil shall be defined as any oil of any kind and in any form, including but specifically not limited to petroleum, crude oil, diesel oil, fuel oil, gasoline, lubrication oil, oil refuse, oil mixed with other waste, oil sludge, petroleum related products or by-products, and all other liquid hydrocarbons, regardless of specific gravity, whether singly or in combination with other substances. In addition, the Vendor agrees to indemnify and hold the end user harmless against all claims, liabilities, and costs,



including attorney's fees, incurred in the defense of any claim brought against the end user resulting from such as spill.

- Manikins, Accessories, Software & Services, 785A Various recyclable components
- Veterinary Supplies & Equipment, STC 875A post-Consumer recycled content 80% and total recycled content 80%
- Audio Visual and Photographic Equipment and Accessories, STC 880A Packaging is recycled.
- Recycling Services for Electronic Equipment, 7612B North Carolina requires that its recycled
 electronics not contribute to unsafe and environmentally damaging processing practices. The
 purpose of this contract is to assist agencies in complying with the state's electronic recycling
 requirements (G.S. 130A-309.130 thru .142) by providing recycling service options for end-oflife electronic equipment, including the collection, de-manufacturing, and recycling of
 computer monitors, televisions, desktop CPUs, laptop computers, printers, scanners,
 keyboards and mice, copy machines, tablets, DVD players, VCRs, stereo systems, tape players,
 CD players, radios, telephones, cell phones, readers, network equipment, servers, fax
 machines, electronic games, cable and wire, batteries, and other consumer electronics
 generated by State of North Carolina agencies and other eligible users. Eligible contract users
 include county and municipal governments, local education agencies, community colleges,
 state universities, and other local public agencies or authorities. Some recycled products
 generate a revenue stream that may be used to pay for the recycling of other products.
- Procurement Card, 946A Cards are made from recyclable plastic.
- Pharmaceutical Returned Goods Processing, 948B Vendor will work with End Users to limit Hazardous Waste when processing returns.
- Document Destruction Services, 962B All shredded materials are recyclable.
- Vehicle Rental Services, 975B Among the vehicles available are compacts, hybrids, and alternative fuel vehicles.
- Equipment Rental, 983A Various recycled products, metal, aluminum.

Purchase & Contract Department of Administration

Department of Administration Environmentally Preferred Purchasing

Items Aiding Waste Reduction Purchased by State Agencies through Term Contracts and Open Market Purchases

The following items purchased by state agencies meet the criteria for aiding waste reduction by being reusable, refillable, repairable, more durable, and/or less toxic than their traditional counterparts:

Reusable

Refrigerant Recovery System (filters reusable refrigerant), Recycled Carpet Fiber, Re-refined Motor Oil, Recycled Paper Fiber, Recycled Antifreeze, Recycled Content Furniture (not traditional wood), Printers, Toner Cartridges, Uniforms

More Durable

Above-Ground Vaulted Fuel Storage Tanks, Classroom Furniture, Electronic Lamps & Ballasts, Vacuum Cleaners, Floor Polish, Grader Slope Attachment, Plastic Lumber, Mattresses, Vertical File Cabinets, Wood Case Goods, Wood Library Furniture, LED Lighting

Energy Efficient - Energy Star

Audio Visual System, Changeable Message Signs - Solar Powered, Lighting Fixtures, Lamps, Warning Lights - Vehicles Safety, Water Coolers

Water Efficient - Low Flow Plumbing Fixtures

0.5 GPM lavatory facet nozzles and 1.5 GPM showerheads support the Governor's water conservation initiative during severe water restrictions throughout the state.

Recycled content

Office Paper, Napkins, Paper Towels, Bathroom Tissue, Toilet Seat Covers, Plastic Trash Bags, Tires Locks, Vehicles, Furniture, Re-refined Motor Oil, Recycled Antifreeze, Storage Batteries, Traffic Cones, Tires

Refillable

Ammunition - Cartridge Refills, Drums - Steel, Fire Extinguishers, Cylinders for Welding, Medical & Specialty Gases Fuel Tanks, Self-Contained Breathing Apparatus, Toner Cartridges

Repairable

Defibrillators, Musical Instruments

Used

Sweeper, Heavy Machinery, Helicopters, Printing Press, Vehicles (automobiles, <u>buses</u> and trucks), Piano, Generator, Forklift, Golf Cart, Rail Car Mover, 3-Position Fill Station

Refurbished/Rebuilt

Heart Monitor, Ultrasound, Defibrillators & ECG Monitors, Beds, Remanufactured Toner Cartridges

Longer Lasting

Floor Maintenance Machine Batteries, Library Furniture, Aluminum Nuts and Bolts - non-rusting alloys, Fluorescent Electronic Ballasts permit longer lamp life, LED lighting, extended-surface HVAC Air Filters, Synthetic Lubricants, Traffic Cones, Tires

Less Toxic

Alternative Fuel Vehicles, Compact Vehicles, Hybrid Vehicles, Electric Vehicles, Dry Cell Batteries, Electronic Lamps & Ballasts, Fertilizers/Farm Chemicals, Inks for printing (using non-petroleum inks), Instructional Art Materials, based Markerboard Markers, Mattresses, Scientific Products (eliminating Freon), Refrigeration and A/C Synthetic and Biodegradable Lubricants, Chlorine-free Sanitary Paper Products (napkins, paper towels, bathroom tissue, toilet seat covers), Cleaner Fuels (propane, gasohol, natural gas, bio-diesel), Diesel Exhaust Fluid, Vehicle Fuel Conversion Kits, Disposal/Recycle Programs (mercury content, electronics, oil, antifreeze, pallets, tires, batteries, steel)

Recyclable

Commodity Packaging, Commodity Metal Enclosures & Parts, Plastics, Steel & Reinforced Concrete Pipe, Chain Link Fencing, Electrical Wire, Treated Lumber, HVAC & Refrigeration Equipment - Refrigerants, Toner Cartridges, Motor Oil, Antifreeze