
Supplement to the

State of North Carolina's

Recommendation on Boundaries

For the 2008 8-Hour Ozone Standard



March 12, 2009 Revised October 28, 2011 Governor Beverly Perdue





Table of Contents

| Introduction | 1 |
|--|---|
| Background | 1 |
| Summary of Recommendations | 3 |
| Area Specific Recommendations on Boundaries for 8-hour Ozone Nonattainment | 7 |
| Charlotte-Gastonia-Salisbury Metropolitan Area Discussion | 7 |
| EPA's Presumptive 8-Hour Ozone Nonattainment Boundary: | |
| North Carolina's Recommended 8-Hour Ozone Nonattainment Boundary: | |
| Charlotte-Gastonia-Salisbury CSA 8-Hour Ozone Design Values: | |
| Anson County | |
| Cleveland County | |
| Iredell County | |
| Table of Figures | |
| Figure 1: North Carolina's 2009-2011 8-Hour Ozone Design Values Map | 2 |
| Figure 2: North Carolina's Revised Recommendation For 8-Hour Ozone Nonattainment Area Boundaries | |
| Figure 3: Charlotte-Gastonia-Salisbury Regional 2009-2011 8-Hour Ozone Design Values Figure 4. Population Density Map for the Charlotte-Gastonia-Salisbury CSA based on the 2010 | 8 |
| Census | |
| Table of Tables | |
| Table 1: North Carolina Boundary Recommendation for 8-Hour Ozone Standard | |

Table of Appendices

Appendix A: North Carolina's 2009-2011 8-Hour Ozone Design Values Map & Table



Introduction

The purpose of this document is to provide the State of North Carolina's revised recommendations on boundaries for the 2008 8-hour ozone standard.

On March 12, 2008, the United States Environmental Protection Agency (EPA) promulgated a revised 8-hour ozone National Ambient Air Quality Standard (NAAQS) of 75 parts per billion (ppb). On March 12, 2009, the State of North Carolina submitted its boundary recommendation for nonattainment areas based on the ambient air quality data for 2006-2008. However, in September 2009, the EPA announced that they were going to reconsider the 2008 ozone standard and postponed implementation of this standard. It was announced that the reconsideration of the 2008 ozone standard would be withdrawn on September 2, 2011.

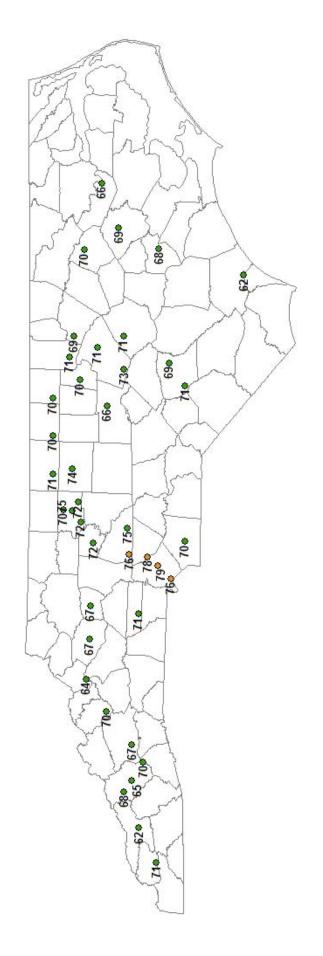
The EPA is now moving forward with the implementation of the 2008 ozone standard. Since most states had submitted boundary recommendations in 2009, the EPA has advised states that they will use the boundary recommendations previously submitted and update them based on the 2008-2010 ambient air quality data. The EPA has requested states wishing to revise their boundary recommendations to submit them by October 28, 2011. The EPA also agreed to use 2009-2011 ambient air quality data for the designation process if a state planned to certify their 2011 data early.

North Carolina has elected to certify the 2011 ambient air quality data early and has made its revised boundary recommendations based on the 2009-2011 data.

Background

The Clean Air Act (CAA) requires the EPA to designate areas as attainment or nonattainment following the promulgation of a new NAAQS. The nonattainment boundaries are to be based on the data collected at the ambient air monitoring stations. The State and local air programs operate the ozone monitoring sites. The data is quality assured, and then submitted to the EPA where it becomes part of a national database. The CAA requires that the monitoring data be evaluated to determine which monitors meet the standard and which monitors violate the standard. For the 8-hour ozone standard, three years worth of data for each monitor is evaluated. The fourth highest daily maximum 8-hour average ozone value for each of the three years is averaged together, and the resulting average is then compared to the standard. The three-year average is referred to as the design value. With their action on March 12, 2008, the EPA revised the 8-hour ozone standard to 75 ppb. Therefore, a monitored three-year average of 75 ppb is considered to meet or attain the standard, while a three-year average of 76 ppb or greater is considered to violate the ambient standard.

North Carolina has evaluated the ozone monitoring data for the State for the three-year period of 2009-2011, and has determined that a total of 4 out of 40 monitors currently violate the 2008 8-hour ozone standard based on the pre-certified data for 2011. Figure 1 displays a map of the 2009-2011 8-hour ozone design values for North Carolina. This map and a table used for calculating the respective design values are included in Appendix A. The four violating monitors are all located in the Charlotte-Gastonia-Salisbury metropolitan area.



Statewide 8-Hour Ozone Design Values

2009-2011 8-Hour Ozone Design Values

- Attaining (75 ppb or less)
- Nonattaining (76 ppb or greater)

Figure 1: North Carolina's 2009-2011 8-Hour Ozone Design Values Map

(Please Note That All Design Value Concentrations Presented Above Are In Parts Per Billion (ppb) and that the 2011 ambient air quality data has not been certified)

Summary of Recommendations

The State of North Carolina's revised recommendations for the designation of areas of the state for the 2008 8-hour ozone standard is nonattainment for Cabarrus, Gaston, Lincoln, Mecklenburg, Rowan, Union Counties, a partial county nonattainment recommendation for Iredell County; and attainment designation for the remaining areas in North Carolina. The nonattainment area boundary recommendation for the Charlotte-Gastonia-Salisbury metropolitan area is displayed in Figure 2. This is the same area in North Carolina that was designated nonattainment for the 1997 8-hour ozone standard for the Charlotte-Gastonia-Salisbury metropolitan area. Table 1 summarizes North Carolina's recommendation of areas as nonattainment or attainment for the 2008 8-hour ozone NAAQS.

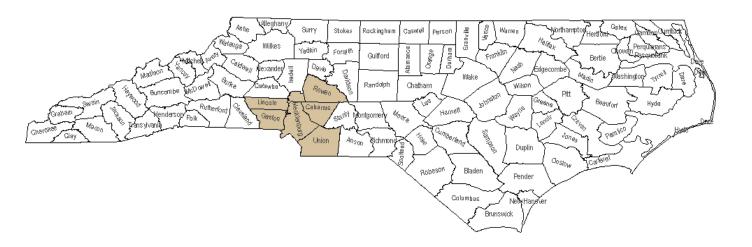


Figure 2: North Carolina's Revised Recommendation For 8-Hour Ozone Nonattainment Area Boundaries

Table 1 is North Carolina's revised recommendation of areas as nonattainment or attainment under the revised 8-hour ozone standard.

Table 1: North Carolina Boundary Recommendation for 8-Hour Ozone Standard

| Designated Area | Designation Type |
|------------------------------------|------------------|
| Charlotte-Gastonia-Salisbury Area: | Nonattainment |
| Cabarrus County | |
| Gaston County | |
| Iredell County (part) | |
| Davidson Township | |
| Coddle Creek Township | |
| Lincoln County | |
| Mecklenburg County | |
| Rowan County | |
| Union County | |
| Rest of State | |
| Alamance County | Attainment |

 Table 1: North Carolina Boundary Recommendation for 8-Hour Ozone Standard

| Designated Area | Designation Type |
|-------------------|------------------|
| Alexander County | Attainment |
| Alleghany County | Attainment |
| Anson County | Attainment |
| Ashe County | Attainment |
| Avery County | Attainment |
| Beaufort County | Attainment |
| Bertie County | Attainment |
| Bladen County | Attainment |
| Brunswick County | Attainment |
| Buncombe County | Attainment |
| Burke County | Attainment |
| Caldwell County | Attainment |
| Camden County | Attainment |
| Carteret County | Attainment |
| Caswell County | Attainment |
| Catawba County | Attainment |
| Chatham County | Attainment |
| Cherokee County | Attainment |
| Chowan County | Attainment |
| Clay County | Attainment |
| Cleveland County | Attainment |
| Columbus County | Attainment |
| Craven County | Attainment |
| Cumberland County | Attainment |
| Currituck County | Attainment |
| Dare County | Attainment |
| Davidson County | Attainment |
| Davie County | Attainment |
| Duplin County | Attainment |
| Durham County | Attainment |
| Edgecombe County | Attainment |
| Forsyth County | Attainment |
| Franklin County | Attainment |
| Gates County | Attainment |
| Graham County | Attainment |
| Granville County | Attainment |
| Greene County | Attainment |
| Guilford County | Attainment |
| Halifax County | Attainment |
| Harnett County | Attainment |
| Haywood County | Attainment |
| Henderson County | Attainment |
| Hertford County | Attainment |
| Hoke County | Attainment |
| Hyde County | Attainment |

 Table 1: North Carolina Boundary Recommendation for 8-Hour Ozone Standard

| Designated Area | Designation Type |
|---------------------------------------|------------------|
| Iredell County (part) | Attainment |
| Barringer Township | Attainment |
| Bethany Township | Attainment |
| Chambersburg Township | Attainment |
| Concord Township | Attainment |
| Cool Springs Township | Attainment |
| Eagle Mills Township | Attainment |
| Fallstown Township | Attainment |
| New Hope Township | Attainment |
| Olin Township | Attainment |
| Sharpesburg Township | Attainment |
| Shiloh Township | Attainment |
| Statesville Township | Attainment |
| Turnersburg Township | Attainment |
| Union Grove Township | Attainment |
| Jackson County | Attainment |
| Johnston County | Attainment |
| Jones County | Attainment |
| Lee County | Attainment |
| Lenoir County | Attainment |
| Macon County | Attainment |
| Madison County | Attainment |
| Martin County | Attainment |
| McDowell County | Attainment |
| Mitchell County | Attainment |
| Montgomery County | Attainment |
| Moore County | Attainment |
| Nash County | Attainment |
| New Hanover County | Attainment |
| Northampton County | Attainment |
| Onslow County | Attainment |
| Orange County | Attainment |
| Pamlico County | Attainment |
| Pasquotank County | Attainment |
| Pender County | Attainment |
| Perquimans County | Attainment |
| Person County | Attainment |
| Pitt County | Attainment |
| Polk County | Attainment |
| · · · · · · · · · · · · · · · · · · · | Attainment |
| Randolph County | Attainment |
| Richmond County | |
| Robeson County | Attainment |
| Rockingham County | Attainment |
| Rutherford County | Attainment |
| Sampson County | Attainment |

 Table 1: North Carolina Boundary Recommendation for 8-Hour Ozone Standard

| Designated Area | Designation Type |
|---------------------|------------------|
| Scotland County | Attainment |
| Stanly County | Attainment |
| Stokes County | Attainment |
| Surry County | Attainment |
| Swain County | Attainment |
| Transylvania County | Attainment |
| Tyrrell County | Attainment |
| Vance County | Attainment |
| Wake County | Attainment |
| Warren County | Attainment |
| Washington County | Attainment |
| Watauga County | Attainment |
| Wayne County | Attainment |
| Wilkes County | Attainment |
| Wilson County | Attainment |
| Yadkin County | Attainment |
| Yancey County | Attainment |
| • | |

Area Specific Recommendations on Boundaries for 8-hour Ozone Nonattainment

The revised recommendations address the designation area boundary criteria laid out in the December 4, 2008 memo from Robert J. Meyers, Principal Deputy Assistant Administrator entitled, "Area Designations for the 2008 Revised Ozone National Ambient Air Quality Standards". The designation recommendations are also consistent with the methodology behind the establishment of all existing and previous 8-hour ozone nonattainment area boundaries in North Carolina.

The purpose of the remainder of this document is to address the criteria that EPA established for considering boundaries less than the full Core Based Statistical Area (CBSA) or Combined Statistical Area (CSA) for nonattainment designation. The remaining documentation only addresses in detail those areas where North Carolina's revised recommendation is less than the full CBSA or CSA.

Charlotte-Gastonia-Salisbury Metropolitan Area Discussion

EPA's Presumptive 8-Hour Ozone Nonattainment Boundary:

The EPA's presumptive nonattainment boundary would include Anson, Cabarrus, Cleveland, Gaston, Iredell, Lincoln, Mecklenburg, Rowan, Stanly, and Union Counties.

North Carolina's Recommended 8-Hour Ozone Nonattainment Boundary:

North Carolina's recommended nonattainment boundary includes Cabarrus, Gaston, Lincoln, Mecklenburg, Rowan and Union Counties and the Townships of Davidson and Coddle Creek in Iredell County.

Charlotte-Gastonia-Salisbury CSA 8-Hour Ozone Design Values:

Table 2 below contains the design values for the monitors located in the Charlotte-Gastonia-Salisbury CSA, along with the fourth highest 8-hour average ozone concentrations for 2009 through 2011 which are used to calculate the design values. Figure 3 displays the design values in the monitor locations.

Table 2: Charlotte-Gastonia-Salisbury Regional Ozone Design Value Table

| Manitarina Sitas | County | Annual 4 | Design Value | | |
|-------------------------|-------------|----------|--------------|-------|-----------|
| Monitoring Sites | | 2009 | 2010 | 2011 | 2009-2011 |
| | | | | | |
| Crouse | Lincoln | 0.065 | 0.072 | 0.077 | 0.071 |
| Arrowood | Mecklenburg | 0.068 | 0.078 | 0.082 | 0.076 |
| County Line | Mecklenburg | 0.071 | 0.082 | 0.083 | 0.078 |
| Garinger (Plaza) | Mecklenburg | 0.069 | 0.082 | 0.088 | 0.079 |
| Enochville | Rowan | 0.073 | 0.078 | 0.078 | 0.076 |
| Rockwell | Rowan | 0.071 | 0.077 | 0.077 | 0.075 |
| Monroe | Union | 0.067 | 0.071 | 0.073 | 0.070 |



Figure 3: Charlotte-Gastonia-Salisbury Regional 2009-2011 8-Hour Ozone Design Values

Four of the monitors in the Charlotte-Gastonia-Salisbury metropolitan area currently measure the highest ozone values in the State. North Carolina recommends that the whole counties of Cabarrus, Gaston, Lincoln, Mecklenburg, Rowan and Union and the partial county of Iredell be designated as nonattainment. This is the same area in North Carolina that was designated nonattainment for the 1997 8-hour ozone standard for the Charlotte-Gastonia-Salisbury metropolitan area. Additionally, North Carolina effectively attained the 1997 8-hour ozone standard with this recommended nonattainment boundary area.

The counties not recommended and the partial county recommendation are discussed below, along with the 9 criteria the EPA identified in their nonattainment boundary guidance that should be addressed.

Anson County

This is a Micropolitan Statistical Area county within the Charlotte-Gastonia-Salisbury CSA, and it does not have a monitor located in the county. This is a mostly rural county with a low impact from commuting traffic into the urbanized core of the CSA. Therefore, North Carolina is recommending no portion of the county be designated as nonattainment.

Air Quality Data:

As shown in Figure 3 above, this area has 7 monitors with design values ranging from 70 to 79 ppb. The monitor located nearest Anson County is in neighboring Union County in Monroe with a design value of 70 ppb. On days when this monitor has the highest readings, the winds generally are out of the southwest. Since Anson County is east of this monitor, the emissions from this county are not expected to impact the air quality on days when this monitor would observe an exceedance of the 2008 ozone standard.

Emissions Data:

Based on 2009 emissions inventories, Anson County has annual point source emissions of 129 tons and 66 tons of nitrogen oxides (NOx) and volatile organic compounds (VOCs), respectively. There are no major point sources located within the county.

Population Density and Degree of Urbanization:

26,948 people live in Anson County. The northern portion of Anson County is a largely rural county with no census tracts having a population density greater than 250 people per square mile. Figure 4 below displays the population density map for the Charlotte-Gastonia-Salisbury CSA.

Traffic and Commuting Patterns:

Anson County has 828,400 Daily VMT, according to 2009 data. Anson County contributes less than half of 1 percent of the commuters who drive into Mecklenburg County to work each day. Based upon historic trends over the last ten years, the VMT are not expected to change significantly over the next ten years.

Growth Rates and Patterns:

The population in Anson County increased by 6.6% from 2000 to 2010, contrary to the 2000 census prediction that the population would decrease by 1.7% during this time period. However, even with the population increase, this is a very modest growth rate compared to the more urban areas of North Carolina and Anson County remains a very rural area. The population is expected to slightly increase from 2010 to 2020 by 1.9%. This county is not expected to grow enough to become a significant contributor to ozone exceedances in the Charlotte-Gastonia-Salisbury CSA.

Meteorology:

Winds across Anson County are climatologically from the southwest. With this climatological wind pattern, the emissions in the county are not expected to impact the ambient air quality in the CSA.

Geography/Topography:

There are no special geography or topography issues to consider in this region.

Jurisdictional Boundaries:

The existing 1997 8-hour ozone standard nonattainment area does not include Anson County and it is not included in North Carolina's recommendations for nonattainment areas under the 2008 8-hour ozone standard.

Level of control of emissions sources:

There are no major point sources to consider controls within the county. Mobile sources are another source of NOx emissions. The combined Federal and state control programs for mobile sources address these emissions. Anson County does not currently have an on-board diagnostic (OBD) based inspection and maintenance (I/M) program, but requires an annual visual inspection of emissions equipment. Low-sulfur gasoline is required statewide.

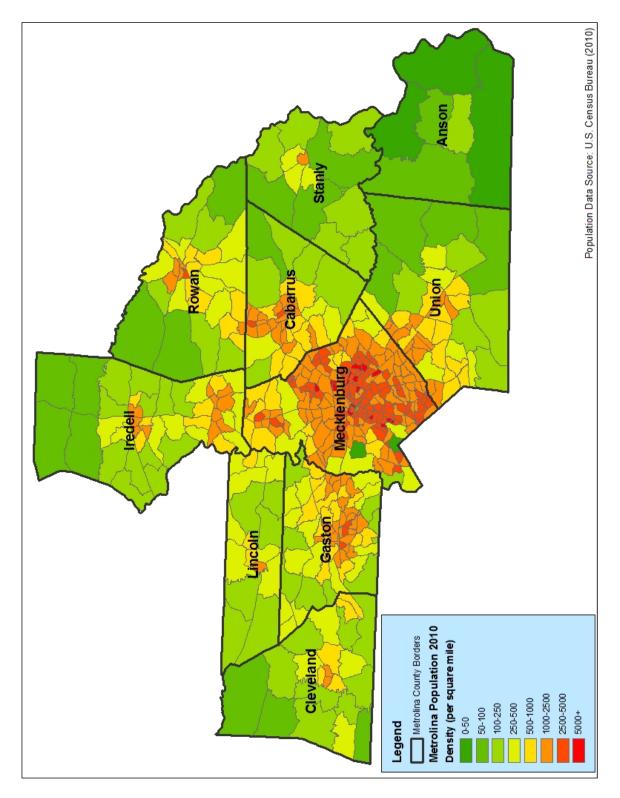


Figure 4. Population Density Map for the Charlotte-Gastonia-Salisbury CSA based on the 2010 Census

Cleveland County

This is a Micropolitan Statistical Area county within the Charlotte-Gastonia-Salisbury CSA, and it does not have a monitor located in the county. This is a mostly rural county with a low impact from commuting traffic into the urbanized core of the CSA. Therefore, North Carolina is recommending no portion of the county be designated as nonattainment.

Air Quality Data:

As shown in Figure 3 above, this CSA has 7 monitors with design values ranging from 70 to 79 ppb. The monitor located nearest Cleveland County is in neighboring Lincoln County in Crouse with a design value of 71 ppb. On days when this monitor has the highest readings, the winds generally are out of the southwest. Portions of Cleveland County are located southwest of this monitor, however, since there are no major NOx sources located in Cleveland County and this monitor is attaining the 2008 ozone standard, it is not likely that emissions from this county would contribute to a violation of the 2008 standard in the CSA.

Emissions Data:

Based on 2009 emissions inventories, Cleveland County has annual point source emissions of 150 tons and 412 tons of NOx and VOC, respectively. There is one major VOC point source in the county and no major sources of NOx.

Population Density and Degree of Urbanization:

98, 078 people live in Cleveland County. Cleveland County is predominantly a rural county with eleven large census tracks with 250 people or less per square mile. In Shelby, located in central Cleveland County, the population density ranges from 250 to 2500 people per square mile. In Kings Mountain, located in southeast Cleveland County, the population density is 500 to 1000 people per square mile. (See Figure 4)

Traffic and Commuting Patterns:

Cleveland County has 2,709,540 Daily VMT, according to 2009 data. Cleveland County contributes less than 1 percent of the commuters who drive into Mecklenburg County to work each day. Based on the historic trends, the VMT are expected to increase by less than one percent annually over the next ten years.

Growth Rates and Patterns:

The population of Cleveland Country grew by 1.9% between 2000 and 2010. The population in Cleveland County is expected to grow slightly between 2010 and 2020, with an increase of 3.2%. These are very small growth rates compared to other parts of North Carolina. This county is not expected to grow enough to become a significant contributor to ozone exceedances in the Charlotte-Gastonia-Salisbury CSA.

Meteorology:

Winds across Cleveland County are climatologically from the southwest, which is in the direction of the closest monitor located in Lincoln County. However, the Lincoln County monitor is attaining the 2008 ozone standard and there are no major NOx sources located in Cleveland County. Therefore, it is not likely that emissions from Cleveland County would contribute to a violation of the 2008 ozone standard.

Geography/Topography:

There are no special geography or topography issues to consider in this region.

Jurisdictional Boundaries:

The existing 1997 8-hour ozone standard nonattainment area does not include Cleveland County and it is not included in North Carolina's recommendations for nonattainment areas under the 2008 8-hour ozone standard.

Level of control of emissions sources:

Cleveland County currently has one major VOC point source and no major NOx sources. Since North Carolina is NOx limited with respect to ozone formation, controlling man-made VOC sources does not reduce ozone concentrations. Therefore, the level of control for this VOC source should not be of consideration for nonattainment boundary designation. Mobile sources are another source of NOx emissions. The combined Federal and state control programs for mobile sources address these emissions. Cleveland County currently has an OBD based I/M program and low-sulfur gasoline is required statewide.

Iredell County

This is a Micropolitan Statistical Area county within the Charlotte-Gastonia-Salisbury CSA, and it does not have a monitor located in the county. This is a high commuter county into the Charlotte area along the I-77 corridor. The northern portion of the county is rural, so the recommendation is for a smaller area than the entire county.

The recommendation is that the two townships in the southern portion of Iredell County, Coddle Creek and Davidson Townships, be designated as nonattainment.

Air Quality Data:

As shown in Figure 3 above, this CSA has 7 monitors with design values ranging from 70 ppb to 79 ppb. The monitor located closest to Iredell County is in neighboring Rowan County in Enochville with a design value of 76 ppb. However, on days when this monitor has the highest readings, the winds are generally out of the southwest, indicating that the emissions from the northern portion of Iredell County are not likely to contribute to the Enochville monitor's high ozone levels since this area is north and east this monitor. Since a significant amount of commuter traffic from the southern two townships travel into Mecklenburg County, the lower two townships may be impacting the ambient air quality data in this CSA. Therefore, North Carolina is recommending just the two lower townships be designated nonattainment.

Emissions Data:

Based on 2009 emissions inventories, Iredell County has annual point source emissions of 2,087 tons and 927 tons of NOx and VOC, respectively. There are some industrial sources in the county, including a natural gas pumping station, which is subject to the NOx SIP call.

Population Density and Degree of Urbanization:

159,437 people live in Iredell County and 65,385 people live in the two townships recommended as nonattainment, which is 41% of the County's population. The northern, eastern and western portions of Iredell County have low population density with 16 census tracks containing 250 people or less per square mile. Statesville, located in central Iredell County, has population density ranging from 250 to 2500 people per square mile. The southern portion of Iredell County, where Mooresville is located, is

more densely populated. Mooresville's population density ranges from 1000 to 2500 people per square mile (see Figure 4). This more densely populated area is located in the two townships being recommended for nonattainment.

Traffic and Commuting Patterns:

Iredell County has 5,762,800 average daily vehicle miles traveled (VMT), according to 2009 data. Iredell County contributes 2.02 percent of the commuters who drive into Mecklenburg County to work each day. Iredell ranks number 5 in the commuting counties into Mecklenburg. These VMT are expected to increase to approximately 7,300,000 by 2020.

Growth Rates and Patterns:

The population in Iredell County grew considerably from 2000 to 2010, increasing by 30%, and an additional growth of 17.2% is expected between 2010 and 2020. The majority of this growth occurred in the two southern townships being recommended for nonattainment. Figure 5 displays the percent growth between 2000 and 2010 for each township. Davidson Township's population growth was 90 percent and Coddle Creek Township's growth was 43 percent. All other townships were less than 40 percent with most being less than 20 percent.

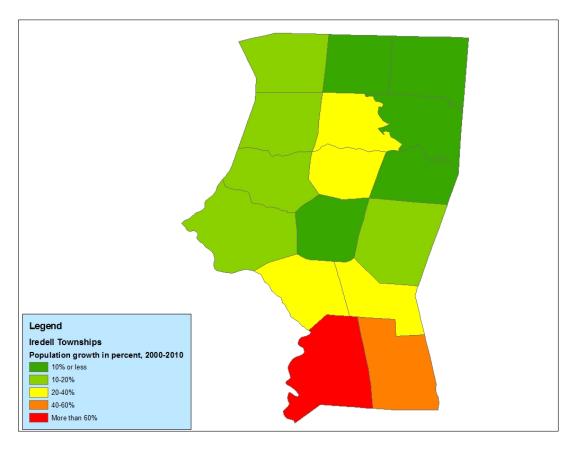


Figure 5. Percent Growth Between 2000 and 2010 for Iredell County

Meteorology:

Winds across Iredell County are climatologically from the southwest. With this climatological wind pattern, the emissions in the county are more likely to impact areas outside of the CSA. However, the

commuter traffic emissions from the southern two townships would still impact the air quality in the CSA even with southwest winds. Therefore, North Carolina is recommending just the two lower townships be designated nonattainment. On days when the winds are from the north, the emissions will add to the Charlotte area's pollution.

Geography/Topography:

There are no special geography or topography issues to consider in this region.

Jurisdictional Boundaries:

The existing 1997 8-hour ozone standard nonattainment area includes the southern portion of Iredell County, and is consistent with North Carolina's recommendations for nonattainment areas under the 2008 8-hour ozone standard.

Level of control of emissions sources:

Iredell County currently has 2 major point sources for NOx and one major point source for VOCs. The natural gas pumping station, located in Davidson Township, is subject to the NOx SIP Call and has taken permit limits to address the requirements of the NOx SIP Call. The other large NOx source is a glass manufacturer located just outside of the recommended nonattainment area, which burns only natural gas, a lower emitting fossil fuel. Mobile sources are another source of NOx emissions. The combined Federal and state control programs for mobile sources address these emissions. Iredell County currently has an OBD based I/M program and low-sulfur gasoline is required statewide.

Stanly County

This is a Micropolitan Statistical Area county within the Charlotte-Gastonia-Salisbury CSA, and it does not have a monitor located in the county. This is a mostly rural county with a low impact on commuting traffic into the urbanized core of the CSA. Therefore, North Carolina is recommending no portion of the county be designated as nonattainment.

Air Quality Data:

As shown in Figure 3 above, this CSA has 7 monitors with design values ranging from 70 to 79 ppb. The monitor located nearest Stanly County is in neighboring Rowan County in Rockwell with a design value of 75 ppb. On days when this monitor has the highest readings, the winds are generally out of the southwest. Since Stanly County is located south and east of this monitor and there are no large NOx sources located in this county, it is not likely that the emissions from this county would impact the air quality in the CSA when this monitor observes an exceedance of the 2008 ozone standard.

Emissions Data:

Based on 2009 emissions inventories, Stanly County has annual point source emissions of 269 tons and 371 tons of NOx and VOC, respectively. There is one major VOC point source and no major sources of NOx emissions in Stanly County.

Population Density and Degree of Urbanization:

60, 585 people live in Stanly County. Stanly County is a predominantly rural area with most of the county having a population density of 250 people or less per square mile. Albemarle, located in northeast Stanly County, is the only populous area with a population density of 1000 to 2500 people per square mile (Figure 4).

Traffic and Commuting Patterns:

Stanly County has 1,342,620 Daily VMT, according to 2009 data. Stanly County contributes less than 1 percent of the commuters who drive into Mecklenburg County to work each day. Based on historic trends, the VMT are expected to increase by less than 0.5% annually over the next ten years.

Growth Rates and Patterns:

The population in Stanly County increased slightly from 2000 to 2010 by a rate of 4.3%, with a further population increase of 7.3% expected from 2010 to 2020. This is a very modest growth rate compared to the more urban areas of North Carolina and Stanly County remains predominantly a rural area. This county is not expected to grow enough to become a significant contributor to ozone exceedances in the Charlotte-Gastonia-Salisbury CSA.

Meteorology:

Winds across Stanly County are climatologically from the southwest. With this climatological wind pattern, the emissions in the county are not expected to impact the air quality in the CSA.

Geography/Topography:

There are no special geography or topography issues to consider in this region.

Jurisdictional Boundaries:

The existing 1997 8-hour ozone standard nonattainment area does not include Stanly County and it is not included in North Carolina's recommendations for nonattainment areas under the 2008 8-hour ozone standard.

Level of control of emissions sources:

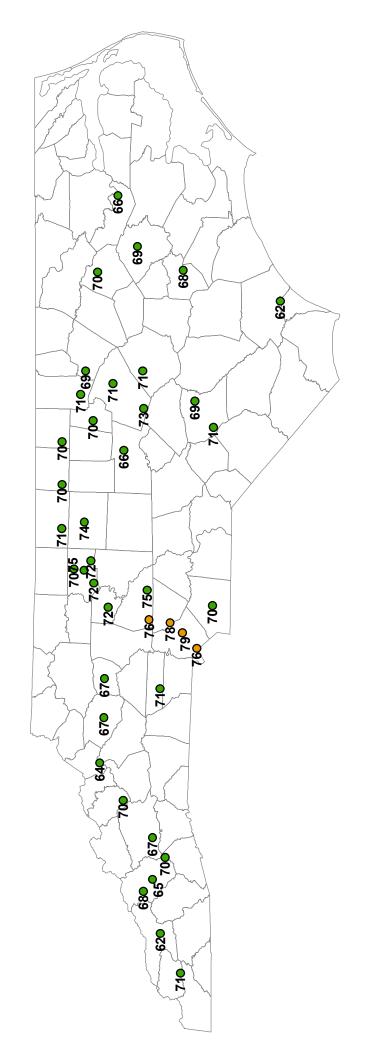
Stanly County currently has one major VOC point source and no major NOx sources. Since North Carolina is NOx limited with respect to ozone formation, controlling man-made VOC sources does not reduce ozone concentrations. Therefore, the level of control for this VOC source should not be of consideration for nonattainment boundary designation. Mobile sources are another source of NOx emissions. The combined Federal and state control programs for mobile sources address these emissions. Stanly County does not currently have an OBD based I/M program, but requires an annual visual inspection of emissions equipment. Low-sulfur gasoline is required statewide.

Appendix A

North Carolina's 2009-2011 8-Hour Ozone Design Values Map & Table

| Region | Monitoring Sites | AIRS ID | | | | |
|--------|------------------|-------------|-------|-------|-------|-------|
| Region | monitoring ones | AINOID | 2009 | 2010 | 2011 | 09-11 |
| | Waggin Trail | 37-003-0004 | 0.063 | 0.071 | 0.067 | 0.067 |
| | Linville | 37-011-0002 | 0.061 | 0.071 | 0.062 | 0.064 |
| | Bent Creek | 37-021-0030 | 0.064 | 0.071 | 0.067 | 0.067 |
| | Lenoir | 37-027-0003 | 0.064 | 0.071 | 0.066 | 0.067 |
| | Cherry Grove | 37-033-0001 | 0.067 | 0.073 | 0.070 | 0.070 |
| | Pittsboro | 37-037-0004 | 0.063 | 0.070 | 0.067 | 0.066 |
| | Wade | 37-051-0008 | 0.065 | 0.071 | 0.073 | 0.069 |
| | Golfview | 37-051-1003 | 0.066 | 0.073 | 0.076 | 0.071 |
| | Cooleemee | 37-059-0002 | 0.068 | | | |
| | Mocksville | 37-059-0003 | | 0.072 | 0.072 | 0.072 |
| | Durham Armory | 37-063-0015 | 0.066 | 0.074 | 0.070 | 0.070 |
| | Leggett | 37-065-0099 | 0.066 | 0.072 | 0.072 | 0.070 |
| | Hattie Ave. | 37-067-0022 | 0.068 | 0.081 | 0.076 | 0.075 |
| | Shiloh Church | 37-067-0028 | 0.066 | 0.076 | 0.068 | 0.070 |
| | Clemmons | 37-067-0030 | 0.062 | 0.081 | 0.074 | 0.072 |
| | Union Cross | 37-067-1008 | 0.066 | 0.078 | 0.074 | 0.072 |
| | Franklinton | 37-069-0001 | 0.064 | 0.071 | 0.072 | 0.069 |
| | Joanna Bald | 37-075-0001 | 0.066 | 0.075 | 0.074 | 0.071 |
| | Butner | 37-077-0001 | 0.068 | 0.074 | 0.072 | 0.071 |
| | Mendenhall | 37-081-0013 | 0.072 | 0.076 | 0.076 | 0.074 |
| | Waynesville | 37-087-0004 | 0.060 | 0.070 | 0.065 | 0.065 |
| | Frying Pan | 37-087-0035 | 0.066 | 0.075 | 0.070 | 0.070 |
| | Purchase Knob | 37-087-0036 | 0.065 | 0.072 | 0.067 | 0.068 |
| | Barnet Knob | 37-099-0005 | 0.063 | | | |
| | W. Johnston | 37-101-0002 | 0.066 | 0.074 | 0.074 | 0.071 |
| | Lenoir College | 37-107-0004 | 0.064 | 0.069 | 0.071 | 0.068 |
| | Crouse | 37-109-0004 | 0.065 | 0.072 | 0.077 | 0.071 |
| | Jamesville | 37-117-0001 | 0.064 | 0.070 | 0.066 | 0.066 |
| | Garinger | 37-119-0041 | 0.069 | 0.082 | 0.088 | 0.079 |
| | Arrowood | 37-119-1005 | 0.068 | 0.078 | 0.082 | 0.076 |
| | County Line | 37-119-1009 | 0.071 | 0.082 | 0.083 | 0.078 |
| | Castle Hayne | 37-129-0002 | 0.060 | 0.062 | 0.064 | 0.062 |

| Region | Monitoring Sites | AIRS ID | | | | |
|--------|-----------------------|-------------|--------------|-------|-------|-------|
| Region | Monitoring Sites | AIKS ID | 2009 2010 20 | | 2011 | 09-11 |
| | Bushy Fork | 37-145-0003 | 0.065 | 0.074 | 0.072 | 0.070 |
| | Pitt County Ag Center | 37-147-0006 | 0.066 | 0.069 | 0.074 | 0.069 |
| | Bethany | 37-157-0099 | 0.068 | 0.074 | 0.071 | 0.071 |
| | Rockwell | 37-159-0021 | 0.071 | 0.077 | 0.077 | 0.075 |
| | Enochville | 37-159-0022 | 0.073 | 0.078 | 0.078 | 0.076 |
| | Bryson | 37-173-0002 | 0.060 | 0.066 | 0.060 | 0.062 |
| | Monroe | 37-179-0003 | 0.067 | 0.071 | 0.073 | 0.070 |
| | Millbrook | 37-183-0014 | 0.068 | 0.071 | 0.074 | 0.071 |
| | Fuquay-Varina | 37-183-0016 | 0.069 | 0.073 | 0.078 | 0.073 |
| | Mt. Mitchell | 37-199-0004 | 0.066 | 0.074 | 0.071 | 0.070 |



Statewide 8-Hour Ozone Design Values

2009-2011 8-Hour Ozone Design Values

- Attaining (75 ppb or less)
- Nonattaining (76 ppb or greater)

0