# **Barrier Islands**

### Joe Long Director, Coastal Engineering Program University of North Carolina Wilmington



THE NORTH CAROLINA NATIONAL ESTUARINE RESEARCH'S COASTAL TRAINING PROGRAM & CAPE FEAR REALTORS PRESENT:

Living on a Barrier Island – A Workshop for Real Estate Professionals

2149 barrier islands worldwide

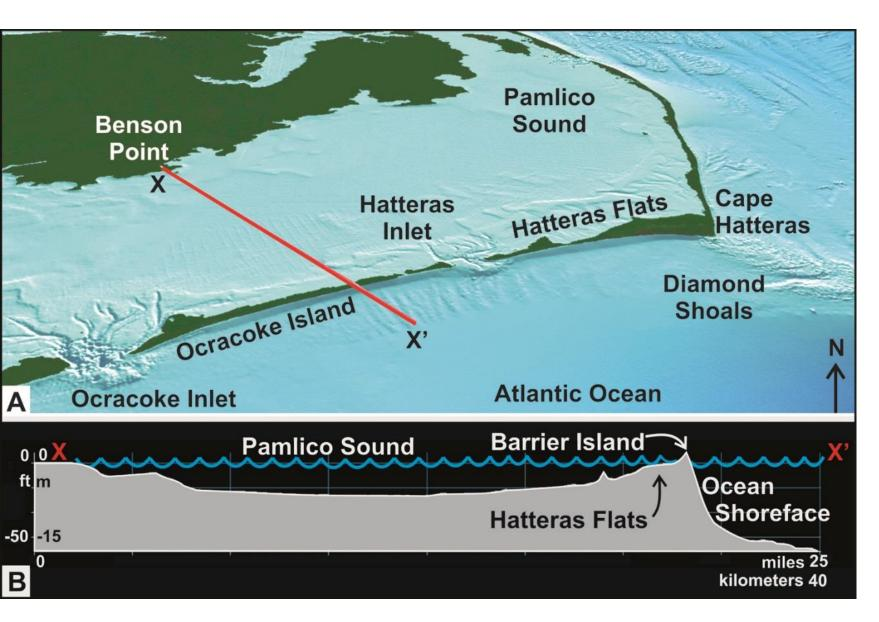
**300 ring the Atlantic and Gulf coasts of the US** 

Low-lying Ecologically diverse and important Protect mainland from waves and surge Long, narrow offshore sand deposits

Parallel to the coast


Separated from mainland by a bay/lagoon/sound

Separated from each other by tidal inlets




Barriers islands persist because;

- 1) Gently sloping coastal plaincontinental shelf
- 2) Adequate sediment supply
- 3) Rising sea level
- 4) High energy storms to move redistribute sediment



### Nearshore:

- High energy environment
- Wave breaking and wave runup
- Cross-shore and alongshore sand transport
- Sand bars and troughs
- Home to small fish, shellfish, mole crabs





Beach:

- Primarily bare sand
- Exposed to wave runup and tides
- Shifting sands, sun, strong winds, salt spray
- Foraging grounds for shorebirds (gulls, terns, plovers)
- Sea turtle nesting areas

Dune:

- Large sand ridges; highest part of the barrier island
- Formed by aeolian transport (sand moved by winds)
- Stabilized by vegetation; roots catch and hold sand
- Sea oats, American beachgrass and other species



### Barrier Flats:

- Protected areas behind dunes
- Maritime grasslands to maritime herbaceous plants and shrubs
- It not impacted by large storms and saltwater forests can grow



Salt Marsh:

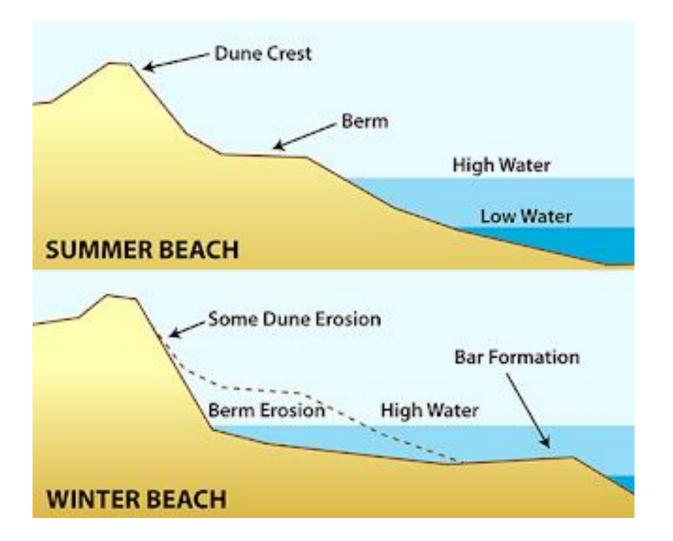
- High marsh flooded only at high tide
- Low marsh flooded at almost any tide level
- Plants that cannot regulate high salinity compete for higher ground
- Cordgrasses are common



Lagoon:

- Sheltered from waves
- Variable salinity values
- Estuarine waters support species like diamondback terrapin and fish

# Barrier Islands are small, but DYNAMIC



### Beach changes seasonally

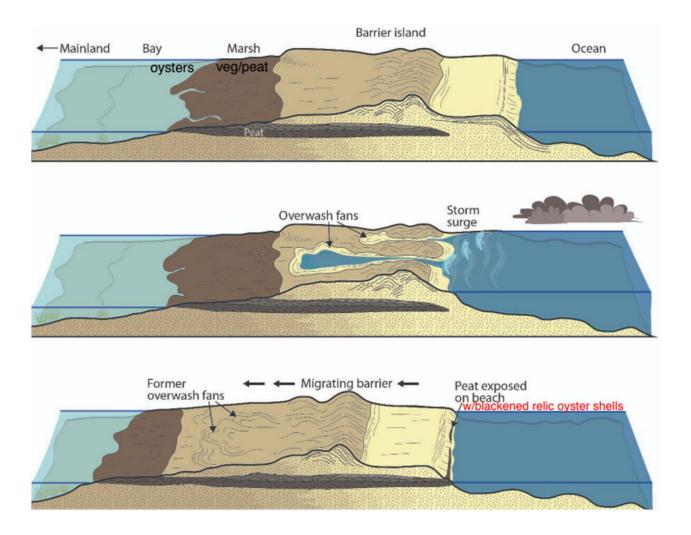
### Summer:

- Waves push sand from the bar up onto the beach
- Wide berm

#### Winter:

- Larger waves take sand from the beach and 'store' it in the sandbar
- Narrow berm/beach


# Barrier Islands are small, but DYNAMIC

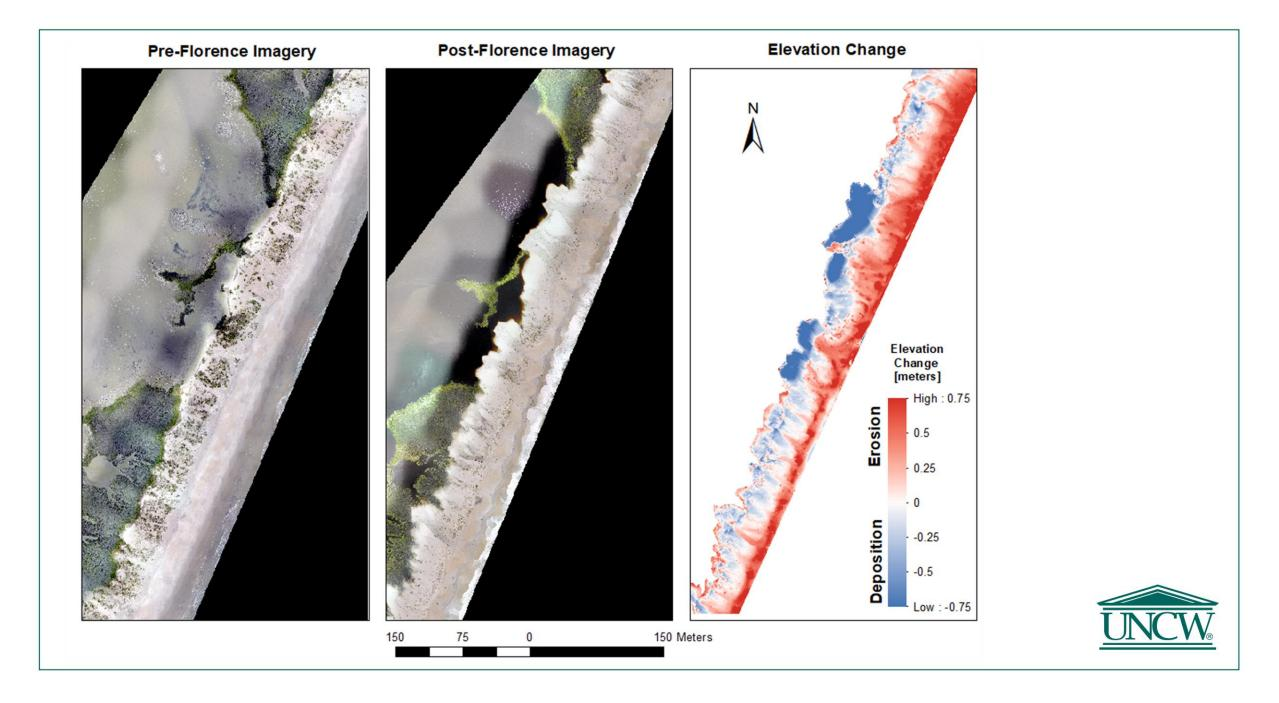


- Over longer time periods, barrier islands respond to storms by 'rolling-over'
- High water levels and wave push sand from the beach and dune to the barrier flat or lagoon
- Over decades the barrier island marches landward

### Storms Promote Barrier Island Rollover







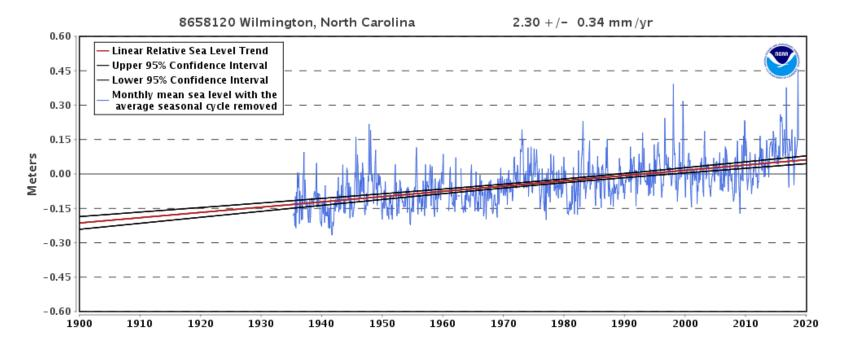
### Overwash



- Overwash is part of the rollover process
- Pushes sand behind the dunes
- Vegetation will reestablish over time
- Some species like overwash 'fans' for habitat

### Sea level will impact barrier island rollover

#### Relative Sea Level Trend 8658120 Wilmington, North Carolina

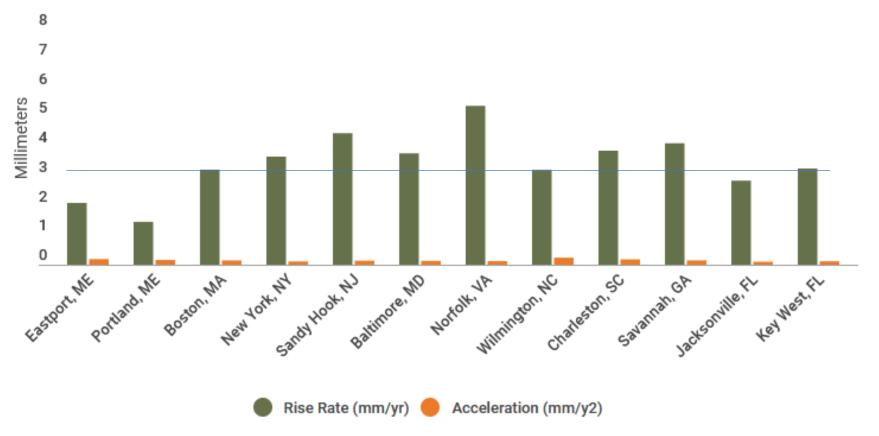


Higher sea level leads to more overwash even for less severe storms

Can barrier islands rollover fast enough?

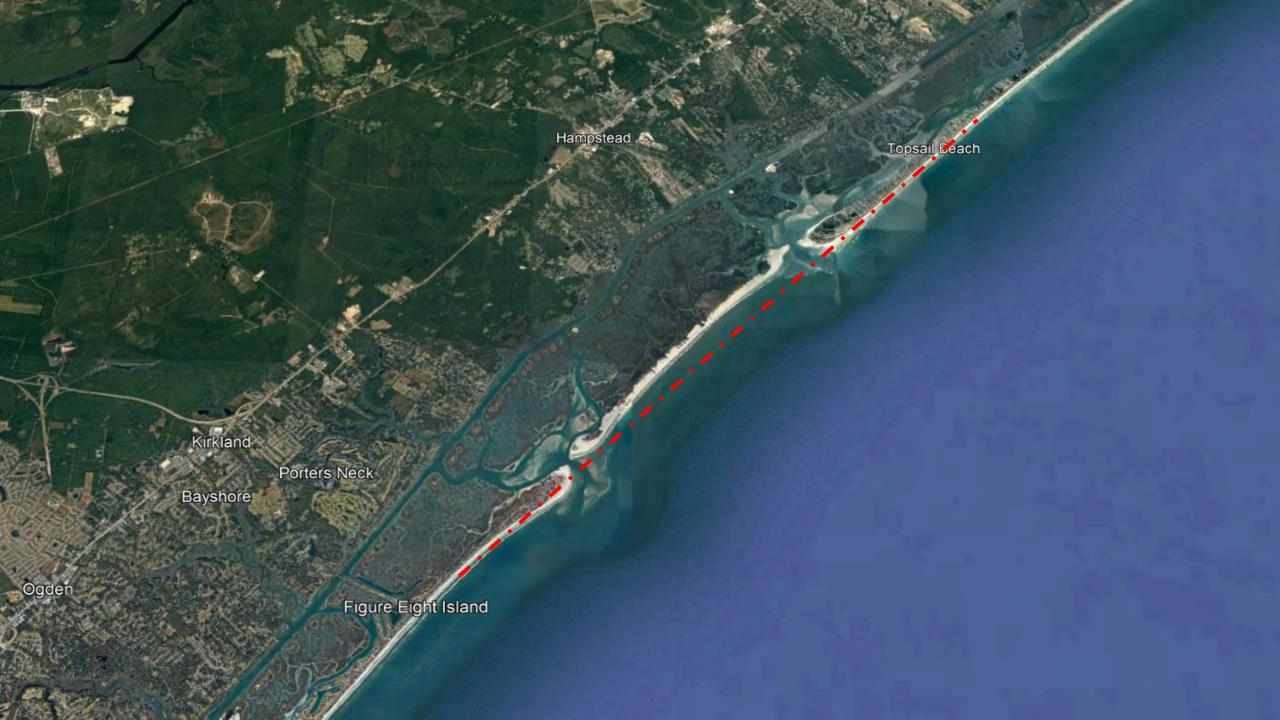
### Sea level will impact barrier island rollover

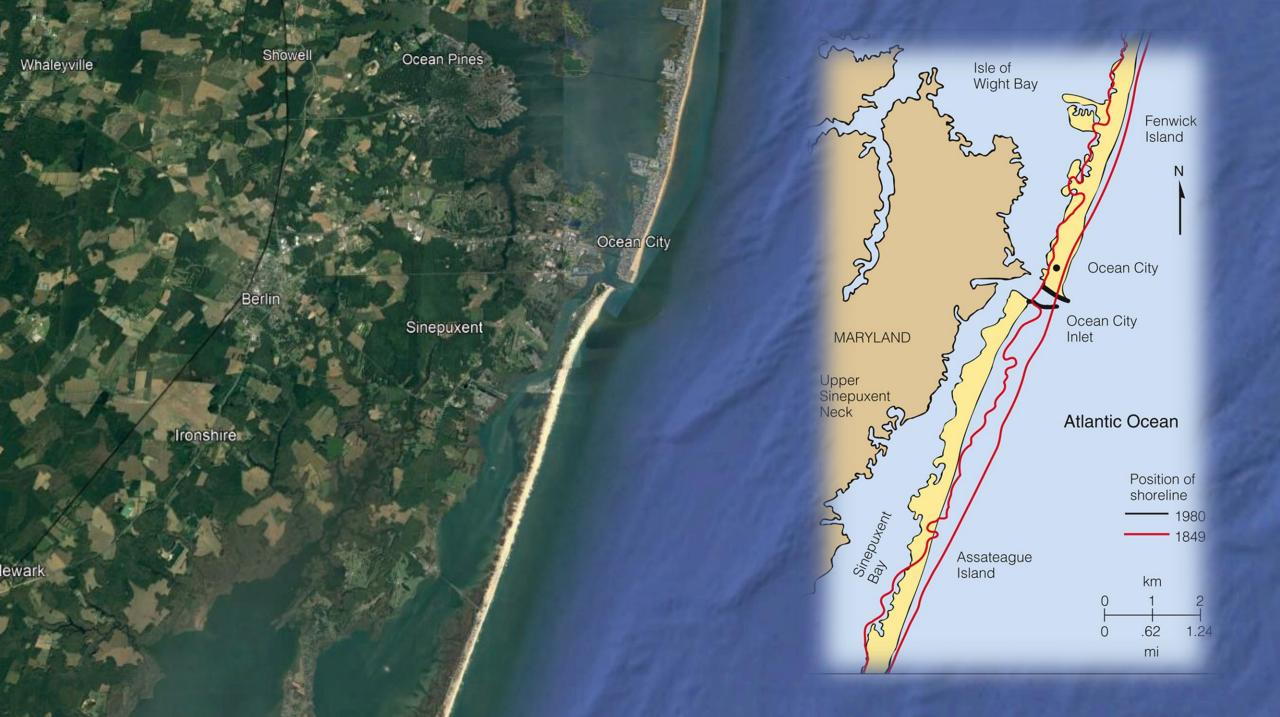
**Trend Values for 2021** 




https://www.vims.edu/research/products/slrc/index.php

Many barrier islands are narrow but may are HEAVILY populated





# The ends of islands are REALLY dynamic



Longshore currents can move sand towards the ends

2017

2010

### The ends of islands are REALLY dynamic



Combination of tidal currents and alongshore currents **Barrier Islands:** 

### unique, diverse, dynamic, vulnerable



Contact: longjw@uncw.edu