

# DONALD R. VAN DER VAART Secretary

TO: The Coastal Resources Commission

FROM: Christine A. Goebel, Assistant General Counsel

DATE: June 28, 2016 (for the July 12-13, 2016 CRC Meeting)

**RE:** Variance Request by Mark and Kellyanne Engel (CRC-VR-16-01)

Petitioners Mark and Kellyanne Engel ("Petitioners") own an oceanfront lot on the west end of the Town of Oak Island. The property is located within the Commission's Ocean Hazard Area of Environmental Concern ("AEC"). On January 21, 2016, Petitioners, through counsel, filed a CAMA Minor Permit application in order to deck over a hole in an oceanfront deck which used have a swimming pool in it until the pool was undermined and removed. On February 12, 2016, the Town of Oak Island's Coastal Area Management Act ("CAMA") Local Permitting Officer ("LPO") denied Petitioner's CAMA Minor Permit application as it was inconsistent with the applicable setback rules, where the remaining pool deck is currently waterward of the vegetation line. On March 10, 2016, Petitioners, though counsel, filed this variance petition in order to have the oceanfront setback rules varied so they could deck over the hole in the deck, as proposed in their permit application.

The following additional information is attached to this memorandum:

Attachment A: Relevant Rules
Attachment B: Stipulated Facts

Attachment C: Petitioner's Positions and Staff's Responses to Variance Criteria

Attachment D: Petitioner's Variance Request Materials
Attachment E: Stipulated Exhibits including powerpoint

cc(w/enc.): Gary Lawrence, Petitioners' Attorney, electronically

Mary Lucasse, Special Deputy AG and CRC Counsel, electronically Donna Coleman, Town of Oak Island CAMA LPO, electronically

## 15A NCAC 07H .0301 OCEAN HAZARD CATEGORIES

The next broad grouping is composed of those AECs that are considered natural hazard areas along the Atlantic Ocean shoreline where, because of their special vulnerability to erosion or other adverse effects of sand, wind, and water, uncontrolled or incompatible development could unreasonably endanger life or property. **Ocean hazard areas include beaches**, frontal dunes, inlet lands, and other areas in which geologic, vegetative and soil conditions indicate a substantial possibility of excessive erosion or flood damage.

### 15A NCAC 07H .0302 SIGNIFICANCE OF THE OCEAN HAZARD CATEGORY

- (a) The primary causes of the hazards peculiar to the Atlantic shoreline are the constant forces exerted by waves, winds, and currents upon the unstable sands that form the shore. During storms, these forces are intensified and can cause significant changes in the bordering landforms and to structures located on them. Ocean hazard area property is in the ownership of a large number of private individuals as well as several public agencies and is used by a vast number of visitors to the coast. Ocean hazard areas are critical, therefore, because of both the severity of the hazards and the intensity of interest in the areas.
- (b) The location and form of the various hazard area landforms, in particular the beaches, dunes, and inlets, are in a permanent state of flux, responding to meteorologically induced changes in the wave climate. For this reason, the appropriate location of structures on and near these landforms must be reviewed carefully in order to avoid their loss or damage. As a whole, the same flexible nature of these landforms which presents hazards to development situated immediately on them offers protection to the land, water, and structures located landward of them. The value of each landform lies in the particular role it plays in affording protection to life and property. (The role of each landform is described in detail in Technical Appendix 2 in terms of the physical processes most important to each.) Overall, however, the energy dissipation and sand storage capacities of the landforms are most essential for the maintenance of the landforms' protective function.

### 15A NCAC 07H .0303 MANAGEMENT OBJECTIVE OF OCEAN HAZARD AREAS

- (a) The CRC recognizes that absolute safety from the destructive forces indigenous to the Atlantic shoreline is an impossibility for development located adjacent to the coast. The loss of life and property to these forces, however, can be greatly reduced by the proper location and design of structures and by care taken in prevention of damage to natural protective features particularly primary and frontal dunes. Therefore, it is the CRC's objective to provide management policies and standards for ocean hazard areas that serve to eliminate unreasonable danger to life and property and achieve a balance between the financial, safety, and social factors that are involved in hazard area development.
- (b) The purpose of these Rules shall be to further the goals set out in G.S. 113A-102(b), with particular attention to minimizing losses to life and property resulting from storms and long-term erosion, preventing encroachment of permanent structures on public beach areas, preserving the natural ecological conditions of the barrier dune and beach systems, and reducing the public costs of inappropriately sited development. Furthermore, it is the objective of the Coastal Resources Commission to protect present common-law and statutory public rights of access to and use of the lands and waters of the coastal area.

## 15A NCAC 07H .0304 AECS WITHIN OCEAN HAZARD AREAS

The ocean hazard AECs contain all of the following areas:

- (1) Ocean Erodible Area. This is the area where there exists a substantial possibility of excessive erosion and significant shoreline fluctuation. The oceanward boundary of this area is the mean low water line. The landward extent of this area is determined as follows:
- (a) a distance landward from the first line of stable and natural vegetation as defined in 15A NCAC 07H .0305(a)(5) to the recession line established by multiplying the long-term annual erosion rate times 60; provided that, where there has been no long-term erosion or the rate is less than two feet per year, this distance shall be set at 120 feet landward from the first line of stable natural vegetation. For the purposes of this Rule, the erosion rates are the long-term average based on available historical data. The current long-term average erosion rate data for each segment of the North Carolina coast is depicted on maps entitled "2011 Long-Term Average Annual Shoreline Rate Update" and approved by the Coastal Resources Commission on May 5, 2011 (except as such rates may be varied in individual contested cases, declaratory, or interpretive rulings). In all cases, the rate of shoreline change shall be no less than two feet of erosion per year. The maps are available without cost from any Local Permit Officer or the Division of Coastal Management on the internet at http://www.nccoastalmanagement.net; and (b) a distance landward from the recession line established in Sub-Item (1)(a) of this Rule to the recession line that would be generated by a storm having a one percent chance of being equaled or exceeded in any given year.

#### 15A NCAC 07H .0306 GENERAL USE STANDARDS FOR OCEAN HAZARD AREAS

- (a) In order to protect life and property, all development not otherwise specifically exempted or allowed by law or elsewhere in the Coastal Resources Commission's rules shall be located according to whichever of the following is applicable:
- (1) The ocean hazard setback for development is measured in a landward direction from the vegetation line, the static vegetation line, or the measurement line, whichever is applicable.
- (2) In areas with a development line, the ocean hazard setback line shall be set at a distance in accordance with Subparagraphs (a)(3) through (9) of this Rule. In no case shall new development be sited seaward of the development line.
- (3) In no case shall a development line be created or established below the mean high water line.
- (4) The setback distance shall be determined by both the size of development and the shoreline long term erosion rate as defined in Rule .0304 of this Section. "Development size" is defined by total floor area for structures and buildings or total area of footprint for development other than structures and buildings. Total floor area includes the following:
- (A) The total square footage of heated or air-conditioned living space;
- (B) The total square footage of parking elevated above ground level; and
- (C) The total square footage of non-heated or non-air-conditioned areas elevated above ground level, excluding attic space that is not designed to be load-bearing.

Decks, roof-covered porches, and walkways are not included in the total floor area unless they are enclosed with material other than screen mesh or are being converted into an enclosed space with material other than screen mesh.

- (5) With the exception of those types of development defined in 15A NCAC 07H .0309, no development, including any portion of a building or structure, shall extend oceanward of the ocean hazard setback distance. This includes roof overhangs and elevated structural components that are cantilevered, knee braced, or otherwise extended beyond the support of pilings or footings. The ocean hazard setback is established based on the following criteria:
- (A) A building or other structure less than 5,000 square feet requires a minimum setback of 60 feet or 30 times the shoreline erosion rate, whichever is greater;

## 15A NCAC 07H .0309 USE STANDARDS FOR OCEAN HAZARD AREAS: EXCEPTIONS

- (a) The following types of development shall be permitted seaward of the oceanfront setback requirements of Rule .0306(a) of the Subchapter if all other provisions of this Subchapter and other state and local regulations are met:

  \*\*\*
- (3) elevated decks not exceeding a footprint of 500 square feet;
- (4) beach accessways consistent with Rule .0308(c) of this Subchapter;
- (9) swimming pools.

In all cases, this development shall be permitted only if it is landward of the vegetation line or static vegetation line, whichever is applicable; involves no alteration or removal of primary or frontal dunes which would compromise the integrity of the dune as a protective landform or the dune vegetation; has overwalks to protect any existing dunes; is not essential to the continued existence or use of an associated principal development; is not required to satisfy minimum requirements

### STIPULATED FACTS

#### ATTACHMENT B

- 1. Petitioners Mark and Kellyanne Engel ("Petitioners") are the owners of an oceanfront lot and home, located at 6601 West Beach Drive in Oak Island, Brunswick County, North Carolina (the "Site"). The deed for the sale of the Site was recorded on April 17, 2014 in the Brunswick County Registry, a copy of which is attached as a Stipulated Exhibit. This deed transferred Lot 5 and the eastern half of Lot 6, Block 135 of King's Lynn of Long Beach (now Oak Is.), as shown on Map Book 3, Page 113.
- 2. Between 2014 when Petitioners purchased the Site and 1974, there are six deeds transferring the Site which all describe the property as Lot 5 and the eastern half of Lot 6, Block 135 of King's Lynn of Long Beach as shown on Map Book 3, Page 113 of the Brunswick County registry. See deeds recorded at deed 3518/1382 in 2014, deed 1754/397 in 2003, deed 562/893 in 1984, deed 369/44 in 1977, and deed 317/514 in 1974. Copies of these deeds are attached. None of these deeds purport to transfer riparian rights.
- 3. In the deed dated July 1, 1960 and recorded at Deed Book 150, Page 737 of the Brunswick County Registry, a copy of which is attached, the Grantors Jetton King and wife Mary King, and L.P. McLendon Jr. and wife Mary I. McLendon transferred to the Grantees Melvin and Jane Anne Clanton, Lot 5 and the eastern half of Lot 6, Block 135 of King's Lynn and also state "It is the intent and purpose of this deed to convey to the parties of the second part both riparian and accretive rights incident to the ownership of said lands."
- 4. Map Book 3, Page 113 has no indications on it that riparian rights were being transferred with the individual lots, and shows the Site as having 150' long side boundaries. A copy of this Map is attached.
- 5. The Site is located within the Ocean Erodible Area of Environmental Concern (AEC). The Site is NOT located within the Inlet Hazard AEC and the boundary of the Inlet Hazard AEC is approximately 0.15 miles to the west of the Site. N.C.G.S. 113A-118 requires that a CAMA permit be obtained before any development takes place in an AEC, on the Site or otherwise.
- 6. Current conditions on the Site include an existing two-story piling-supported residence with a heated area of 3,898 square feet, and a non-heated area of 1,010 square feet per the tax card, a copy of which is attached. The Site also has an existing beach accessway and deck at the waterward end of the walkway.
- 7. The Commission's current Average Annual Erosion Rate for the Site is 2-feet per year.
- 8. This portion of Oak Island where the Site is located is NOT located within the bounds of a large-scale beach nourishment project and so is NOT subject to a static vegetation line (while other parts of Oak Is. are subject to a static vegetation line). The applicable measurement line is the first line of stable and natural vegetation (FLSNV) per 15A NCAC 07H .0305 (a)(5) and (a)(9).
- 9. Currently, the FLSNV is located landward of the deck, and an approximation of this line can be seen in the powerpoint. In the attached powerpoint, a 2014 aerial photograph shows the

deck landward of the FLSNV and a January 26, 2016 aerial photograph shows the deck waterward of the FLSNV. The applicable 60-foot setback currently bisects the house, based on the current location of the FLSNV.

- 10. Based on the applicable 2 feet per year erosion rate, the applicable Ocean Hazard Setback for development on this Site, being a structure less than 5,000 square feet is 60-feet landward of the FLSNV.
- 11. The Commission's rules at 15A NCAC 07H .0309 allow for some development within the setback, but all must be landward of the FLSNV, including elevated decks not exceeding a footprint of 500 square feet, beach accessways, and gazebos. Pursuant to 15A NCAC 07H .0306(a)(5) and .0309(a), no development is allowed waterward of the FLSNV.
- 12. On or about February 15, 2006, the prior owners of the Site, Fran & Paula Daily, applied for a CAMA Minor Permit through their agents Southland Construction Company, Inc., to develop the house, septic, driveway and a swimming pool. A copy of the application materials is attached. On March 8, 2006, the Oak Island LPO Ms. Coleman, responded with a letter identifying materials their application was lacking. On June 6, 2006, the LPO issued CAMA Minor Permit OI-06-18 authorizing, among other things, a deck, walkway and pool within the oceanward deck on the Site located landward of the FLSNV as located on November 11, 2005. A copy of this permit and the site plan are attached. The site plan shows the waterward property line bisecting the waterward deck with the pool in it.
- 13. Between its installation in 2006 and the present, sand underneath the pool washed away and the pool was left unsupported. Since their purchase in 2014, Petitioners had the pool removed and now there is an existing hole, approximately 8'8" by 20'4" in the deck where the pool used to be. This can be seen in attached site photos.
- 14. On or about January 21, 2016, Petitioners, through their attorney Gary Lawrence, applied for a CAMA Minor Permit in order to "board up the hole left when the pool moved." A copy of the application materials is attached. While there were references to a hot tub on the site plan, no hot tub is proposed as part of this variance.
- 15. On the site plan used for the 2016 permit application, the waterward property line is shown to bisect the deck where the pool was located. The site plan also shows that the "vegetation line" is located landward of the deck at issue. A copy of this site plan is attached.
- 16. When Petitioners purchased the Site, the realtor and closing attorney indicated that the property line bisected the existing deck, but that unless the deck was destroyed more than 50%, they could repair the structure.
- 17. DCM lacks jurisdiction to make determinations of property ownership and made no such determination by either processing the Petitioners' various permit applications or by proceeding with the variance process.
- 18. The deck at issue is 16' by 30' and the existing squared-off hole is approximately 8'8" by 20'4" or approximately 176 square feet.

- 19. The CAMA LPO for the Town of Oak Island received no objections or comments regarding Petitioners' CAMA Minor Permit application from the public or adjacent owners.
- 20. On February 12, 2016, the Town of Oak Island's CAMA LPO denied Petitioners' permit application as it was inconsistent with the Commission's rules at 15A NCAC 07H .0309(a)(3) as the site of the proposed development is located seaward of the 1998 static line. However, this Site is not located within an area subject to the static line. The static line's application ends approximately 0.25 miles west of the Site. The parties stipulate that the mention of the 1998 static line in the denial letter was incorrect, and the denial should have been based on .0309(a) and .0306(a) in that no development is authorized waterward of the FLSNV.
- 21. On March 10, 2016, Petitioners, through their counsel Gary Lawrence, filed this variance petition seeking a variance from the Commission's rules which prohibit development seaward of the "vegetation line" (in this case, the FLSNV).
- 22. In the spring of 2015, Petitioners planted dune vegetation seaward of their residence in an effort to stabilize the area, but these plantings are not yet considered stable or natural vegetation as those terms are used in the definition of a FLSNV. These plantings can be seen in the powerpoint slide.
- 23. There are houses with sandbags less than two years old and issued pursuant to a 2014 variance (to Golob, et al), approximately 125 feet to the west of the Site. These houses can be seen on the powerpoint slides.
- 24. Aerial and ground-level site photographs are attached as exhibits which depict the Site, Petitioners' home and deck, and the surrounding lots and homes.
- 25. In this matter, the Division of Coastal Management is represented by Christine Goebel, Assistant General Counsel for DEQ. The Petitioner is represented by Gary Lawrence, Esq. of Southport.

### **Stipulated Exhibits**

- 1. 2014 Deed to Petitioners recorded at Book 3518, Page 1382
- 2. Map Book 3, Page 113 sowing this site
- 3. Back deeds to the property including:
  - a. 2003 deed at 1754/397
  - b. 1984 deed at 562/893
  - c. 1977 deed at 369/44
  - d. 1974 deed at 317/514
- 4. 1960 Developer's deed at 150/737
- 5. Tax Card for Petitioner's Site
- 6. 2006 Daily CAMA minor permit application and Site Plan
- 7. CAMA Minor Permit OI-06-18 issued February 15, 2006 to Daily
- 8. 2016 CAMA Minor Permit application for Petitioners including Site Plan
- 9. February 12, 2016 CAMA Permit Denial Letter to Petitioners
- 10. Powerpoint with aerial and ground level site photographs

I. Will strict application of the applicable development rules, standards, or orders issued by the Commission cause the petitioner unnecessary hardships? If so, the petitioner must identify the hardships.

## **Petitioners' Position: Yes.**

At the time Petitioners purchased the property, there existed a boardwalk from the house, over the dune ridge, to a deck with steps down to the beach. The deck had a prefabricated swimming pool in the middle of the deck. Over time, the sand underneath the pool washed away and the pool was left hanging from the deck. Petitioners removed the pool and are left with a deck with a sizeable hole in the middle. Petitioners desire to cover this hole with deck boards. If Petitioners cannot take this action, they are left with a real safety hazard. This is true not only for Petitioners and their guests, but anyone walking on the beach who might come on the deck to enjoy the view.

# **Staff's Position: No.**

Petitioners seek a variance from the Commission's oceanfront setback rules, which prohibit development waterward of the First Line of Stable and Natural Vegetation (FLSNV) except in the limited cases of oceanfront piers providing public access and state-owned bridges. While there are some exceptions (15A NCAC 07H .0309) to the oceanfront erosion setback rules (60-feet landward from FLSNV in this case), that allow limited development within the setback area, the listed structures must be located landward of the FLSNV. Structures allowed within the setback area include swimming pools, beach accessways, and 500 square feet of decking. Those exceptions are how the existing swimming pool with decking and the beach accessway were permitted in 2006. However, the Commission's rules regarding the Ocean Hazard AEC acknowledge that shoreline erosion is part of the oceanfront system, and the intent of the rules is "minimizing losses to life and property resulting from storms and long-term erosion, preventing encroachment of permanent structures on public beach areas, preserving the natural ecological conditions of the barrier dune and beach systems, and reducing the public costs of inappropriately sited development" (15A NCAC 07H .0303(b)).

Staff contend that while Petitioners face a hardship by not being able to deck over the hole left by the undermined swimming pool and admittedly causing safety concerns, given the oceanfront erosion on the lot which undermined the pool and caused the vegetation to move landward so that the remaining pool deck is located waterward of the vegetation line and on the public beach, the strict application of the Commission's oceanfront setback rules does not cause Petitioners' unnecessary hardships. Additionally, Staff note that the remaining deck was intended to serve a swimming pool which no longer exists, and was not a stand-alone deck.

II. Do such hardships result from conditions peculiar to the petitioner's property, such as location, size, or topography of the property? Explain.

# **Petitioners' Position: Yes.**

The existing deck was built prior to Petitioners purchasing the property. The previous owners obtained a CAMA permit to build the boardwalk and deck, containing the pool. The boardwalk goes up and over the dune and provides ingress and egress to and from the beach and the residence. Based on the size of the deck and the size and location of the current hole, the petitioners have a real safety hazard. The deck as currently exists it is not functional or safe.

## **Staff's Position: No.**

Staff agrees that the deck was built by the prior owner who received a CAMA permit to construct the deck. Staff also notes that the portion of the existing boardwalk (or beach accessway) located landward of the FLSNV is a conforming structure allowed by rule, providing Petitioners access the beach while limiting impact to the protective dune system. The deck and portion of the walkway waterward of the FLSNV are non-conforming and not allowed by rule as they now lie on the public trust beach seaward of the FLSNV. Staff notes that hardship of the shoreline erosion on the lot, and specifically that which has occurred since Petitioners' purchase of the lot in 2014, is not atypical for an ocean shoreline, and is contemplated in the Commission's rules for the Ocean Hazard AECs. Staff identify no peculiar conditions on the property which cause Petitioners' hardship.

## III. Do the hardships result from the actions taken by the Petitioner? Explain.

# **Petitioners' Position: No.**

The hardship does not result from actions taken by the Petitioners. The deck (with swimming pool) was built by the Petitioners predecessor in title and was done with a valid CAMA Permit. The shifting sand caused the pool to become detached from the deck and created a safety issue. Petitioners seek to correct this situation. Petitioners contend that decking over the hole in the deck is the most reasonable and practical solution to this problem.

# **Staff's Position: No.**

While Staff agree that Petitioners did not cause the erosion of the vegetation line and dune system on their lot and did not cause the deck to be located waterward of the FLSNV vegetation line, shoreline erosion, and specifically that erosion which has occurred since Petitioners' purchase of the lot in 2014, is not atypical for an ocean shoreline, and is contemplated in the Commission's rules for the Ocean Hazard AECs. Staff disagree that decking over the hole in a structure now located waterward of the FLSNV is the most practical solution.

Staff suggest that Petitioners could also address the safety concerns about the hole in the deck by removing the deck structure from the public trust beach waterward of the FLSNV, and retaining the dune accessway. Depending on how much decking Petitioners already have within the setback area (the first 60-feet of area landward of the FLSNV), Petitioners could construct up to 500 square feet of elevated decking to replace the use they now propose while meeting the rules, and not siting new development inappropriately where it is more at risk from long-term erosion and storm events.

IV. Will the variance requested by the petitioner (1) be consistent with the spirit, purpose, and intent of the rules, standards, or orders issued by the Commission; (2) secure the public safety and welfare; and (3) preserve substantial justice? Explain.

### Petitioners' Position: Yes.

The variance requested by petitioners will be consistent with the spirit, purpose and intent of the rules or orders of the Commission; will secure the public safety and welfare; and will preserve substantial justice. The boardwalk and deck were constructed prior to Petitioners purchasing the property; and was done under a valid CAMA permit. Due to the removal of the pool, there is a safety concern. Decking over this hole will eliminate this safety issue and help preserve the deck. It is the most logical solution to this issue; will not cause any harm to the surrounding area and is in keeping with the spirit, purpose and intent of the rules or orders of the Commission.

Petitioners have actively sought to further stabilize the beach dune by planting sea grass in the area.

# Staff's Position: No.

Staff contends that granting a variance to Petitioners in order to vary the Commission's oceanfront erosion setback rules so that Petitioners can add approximately 176 square feet of new decking is not consistent with the spirit, purpose, and intent of the Commission's rules. The Commission's rules have provided an oceanfront erosion setback since 1979, and while most structures are required to meet a setback landward of the FLSNV (in this case, 60-feet), the Commission has made exceptions to allow limited development within the setback area (See the nine structures listed in 07H .0309, above). However, the Commission has strictly limited new development waterward of the FLSNV, allowing only oceanfront piers providing public access and state-owned bridges (See 07H. 0309(d)). While the additional decking proposed may seem an insignificant amount of square footage to allow in order to address the safety concerns of the hole in the existing deck , Staff believe the Commission should strictly enforce the near-ban on new development waterward of the FLSNV as the Petitioner has other options which include relocating the deck within the setback area where it is allowed by rule.

Staff contends that granting a variance will not secure public safety and welfare. While granting a variance in order to allow Petitioners will secure their own welfare and that of their guests, allowing new development waterward of the FLSNV will not secure public safety and welfare where the variance would be authorizing inappropriately sited development which can interfere with the public trust beach, be at greater risk for loss of property of Petitioners and their neighbors with more structure in harm's way, and may become a cost to the public if the public will have to pay to remove the deck as future post-storm debris.

Finally, Staff contends that granting a variance would not preserve substantial justice where the Commission's rules already make several exceptions for development which does not have to meet the oceanfront erosion setback rule, but this "exception to the exceptions" would go further and allow new development on the public trust beach waterward of the FLSNV.

# ATTACHMENT D: PETITIONERS' VARIANCE REQUEST MATERIALS

# GARY S. LAWRENCE

ATTORNEY AT LAW
1226 NORTH HOWE STREET
SOUTHPORT, NORTH CAROLINA 28461

TELEPHONE (910) 454-0606

FACSIMILE (910) 454-0663

February 24, 2016

Director
Division of Coastal Management
400 Commerce Avenue
Morehead City, NC 28557

Re: Request for Variance

Dear Sir:

I am enclosing herewith a Request for Variance and all accompanying documents. I have also sent a copy of all documents to the Attorney General's Office. Should you need additional items, please advise.

Sincerely,

Gary S. Lawrence

cc: Attorney General

enclosures

# CAMA VARIANCE REQUEST FORM

DCM FORM 11 DCM FILE No.: 6-01

PETITIONER'S NAME MARK ENGEL and KELLYANNE ENGEL COUNTY WHERE THE DEVELOPMENT IS PROPOSED BRUNSWICK

Pursuant to N.C.G.S. § 113A-120.1 and 15A N.C.A.C. 07J .0700 et seq., the above named Petitioner hereby applies to the Coastal Resources Commission (CRC) for a variance.

# VARIANCE HEARING PROCEDURES

A variance petition will be considered by the CRC at a regularly scheduled meeting, heard in chronological order based upon the date of receipt of a complete petition. 15A N.C.A.C. 07J .0701(e). A complete variance petition, as described below, must be received by the Division of Coastal Management (DCM) a minimum of six (6) weeks in advance of the first day of a regularly scheduled CRC meeting to be eligible for consideration by the CRC at that meeting. 15A N.C.A.C. 07J .0701(e). The final set of stipulated facts must be agreed to at least four (4) weeks prior to the first day of a regularly scheduled meeting. 15A N.C.A.C. 07J .0701(e). The dates of CRC meetings can be found at DCM's website: www.nccoastalmanagement.net

If there are controverted facts that are significant in determining the propriety of a variance, or if the Commission determines that more facts are necessary, the facts will be determined in an administrative hearing. 15A N.C.A.C. 07J .0701(b).

#### VARIANCE CRITERIA

The petitioner has the burden of convincing the CRC that it meets the following criteria:

- (a) Will strict application of the applicable development rules, standards, or orders issued by the Commission cause the petitioner unnecessary hardships? Explain the hardships.
- (b) Do such hardships result from conditions peculiar to the petitioner's property such as the location, size, or topography of the property? Explain.
- (c) Do the hardships result from actions taken by the petitioner? Explain.
- (d) Will the variance requested by the petitioner (1) be consistent with the spirit, purpose, and intent of the rules, standards or orders issued by the Commission; (2) secure the public safety and welfare; and (3) preserve substantial justice? Explain.

Please make your written arguments that Petitioner meets these criteria on a separate piece of paper.

For this variance request to be complete, the petitioner must provide the information listed below. The undersigned petitioner verifies that this variance request is complete and includes:

	The name and location of the development as identified on the permit application;
	A copy of the permit decision for the development in question;
	A copy of the deed to the property on which the proposed development would be located;
	A complete description of the proposed development including a site plan;
	A stipulation that the proposed development is inconsistent with the rule at issue;
·	Proof that notice was sent to adjacent owners and objectors*, as required by 15A N.C.A.C. 07J .0701(c)(7);
	Proof that a variance was sought from the local government per 15A N.C.A.C. 07J .0701(a), if applicable;
<del></del>	Petitioner's written reasons and arguments about why the Petitioner meets the four variance criteria, listed above;
	A draft set of proposed stipulated facts and stipulated exhibits. Please make these verifiable facts free from argument. Arguments or characterizations about the facts should be included in the written responses to the four variance criteria instead of being included in the facts.
<del></del>	This form completed, dated, and signed by the Petitioner or Petitioner's Attorney.

<sup>\*</sup>Please contact DCM or the local permit officer for a full list of comments received on your permit application. Please note, for CAMA Major Permits, the complete permit file is kept in the DCM Morehead City Office.

Due to the above information and pursuant to statute, the undersigned hereby requests a variance.

Signature of Petitioner or Attorney

Date

Gary s. Lawrence, Attorney for Petitioners

Printed Name of Petitioner or Attorney

P. O. Box 11369 Mailing Address

Southport, NC 28461

City

State

Email address of Petitioner or Attorney

2-24-2016

gary@southportattorney.com

(910) 454-0606 Telephone Number of Petitioner or Attorney

(910) 454-0663

Fax Number of Petitioner or Attorney

# DELIVERY OF THIS HEARING REQUEST

Zip

This variance petition must be received by the Division of Coastal Management at least six (6) weeks before the first day of the regularly scheduled Commission meeting at which it is heard. A copy of this request must also be sent to the Attorney General's Office, Environmental Division. 15A N.C.A.C. 07J .0701(e).

**Contact Information for DCM:** 

Contact Information for Attorney General's Office:

By mail, express mail or hand delivery:

Director

Division of Coastal Management

400 Commerce Avenue

Morehead City, NC 28557

By Fax:

(252) 247-3330

By Email:

Check DCM website for the email address of the current DCM Director

www.nccoastalmanagement.net

By mail:

Environmental Division 9001 Mail Service Center Raleigh, NC 27699-9001

By express mail:

**Environmental Division** 114 W. Edenton Street Raleigh, NC 27603

By Fax:

(919) 716-6767

Revised: July 2014

# RECEVED

# GARY S. LAWRENCE

ATTORNEY AT LAW

1226

<del>305</del> N. HOWE STREET

P.O. BOX 11369

SOUTHPORT, NORTH CAROLINA 28461

FEB **2 9** 2016 DCM- MHD CITY

TELEPHONE (910) 454-0606 FACSIMILE (910) 454-0663

February 26, 2016

E-MAIL ADDRESS: GARY@SOUTHPORTATTORNEY.COM

Angela Willis Division of Coastal Management 400 Commerce Avenue Morehead City, NC 28557

Re:

Request for Variance - Stipulation

Dear Ms. Willis:

Please consider this letter as a stipulation that our proposed development is inconsistent with one or more of the CRC's rules. I understand that you will be sending this letter to the Attorney General's office. Therefore I am not sending a copy to their office.

I am enclosing a copy of the certified mailing to the adjacent property owners. I will send a copy of the green cards once they are received.

Thanks for your assistance in this process.

Sincerely,

Gary S. Lawrence

enclosures

# RECEIVED

FEB 2 9 2016

U.S. Postal Service... CERTIFIED MAIL... RECEIPT M-MHD CITY Return Receipt Fee (Endorsement Required) Restricted Delivery Fee (Endorsement Required)

_	U.S. Postal CERTIFIE	DMAN BECEID-
	L'OUE JOURNAL	Only; No Insurance (ייייין: און יייין: איייין: איייין ided)
n.	For delition, and	
m	THE PERSON NAMED IN COLUMN NAM	lation visit our websii
<u> </u>		CADORE
902	Postage	\$ 100
	Certified Fee	S C UNITED S.
0001	Return Receipt Fee (Endorsement Required)	To to administration
0570	(Endorsement Required)  Total Postage & Fees	\$ U 50 CEB
7074	Street, Apt. No.; or PO Box No.	Huns 220
r-	City State, 719-4	reenside as as
	PS Form 3800, August 200	m1 NC 27707
2		See Reverse for Instructions

# GARY S. LAWRENCE

ATTORNEY AT LAW

1226 N. HOWE STREET

P.O. BOX 11369

SOUTHPORT, NORTH CAROLINA 28461

TELEPHONE (910) 454-0606 FACSIMILE (910) 454-0663 E-MAIL ADDRESS: GARY@SOUTHPORTATTORNEY.COM

March 10, 2016

Angela Willis Division of Coastal Management 400 Commerce Avenue Morehead City, NC 28557

Re:

Request for Variance

Affidavit of service

Dear Ms. Willis:

I am enclosing my affidavit of service on the adjoining property owners of my letter and notice of Mr. and Mrs. Engel's request for a variance. I have previously forwarded the certified mailing receipt and now have proof of service.

Should you need anything else, please advise. Thanks for your assistance in this process.

Sincerely,

Gary S. Lawrence

enclosures

RECEIVED

MAR 1 4 2016

DCM-MHD CITY

#### NORTH CAROLINA

# AFFIDAVIT FOR SERVICE BY

#### BRUNSWICK COUNTY

CERTIFIED MAIL

Gary S. Lawrence, being first duly sworn, deposes and says:

- 1. Affiant is an attorney at law and maintains an office in Southport, North Carolina.
- 2. He represents the Petitioner in this action.
- 3. He served the adjacent property owners of the fact that Mr. and Mrs. Engel had filed a request for a variance
- 4. On February 26, 2016, Affiant caused to be deposited in the United States mail, a letter, addressed to the adjacent property Owners notifying them of the request and the nature of what was being requested, with sufficient postage and the same was mailed to BSR Resort Properties, LLC, 945 Sugar Maple Lane, Harrisonburg, Virginia, 22801 by certified mail, certified number 70140510000190213215 a copy of which is attached hereto as Exhibit "A" and incorporated herein by reference.
- 5. The envelope containing the letter and notice was received by BSR Resort Properties, LLC on March 5, 2016, as shown by the attached USPS receipt which is attached hereto as Exhibit "B", and incorporated herein by reference.
- 6. On February 26, 2016, Affiant caused to be deposited in the United States mail, a letter, addressed to the adjacent property Owners notifying them of the request and the nature of what was being requested, with sufficient postage and the same was mailed to Mary Watkins, 12 Greenside Court, Durham, North Carolina 27707 by certified mail, certified number 70140510000190213208 a copy of which is attached hereto as Exhibit "C" and incorporated herein by reference.

RECEIVED

MAR 1 4 2016

7. The envelope containing the letter and notice was received by Mary Watkins on March 5, 2016, as shown by the attached USPS receipt which is attached hereto as Exhibit "D", and incorporated herein by reference.

This the 10 day of March, 2016.

Gary S. Lawrence Attorney for Petitioner P.O. Box 11369

Southport, North Carolina 28461

Phone: (910) 454-0606

Sworn to and subscribed before me this 10th day of March, 2016.

Barbara Negrette, Notary Public (Notary's printed or typed name)

My Commission Expires:

6-22-19

BRUNDAR COUNTY IN THE STREET OF THE STREET O

RECEIVED

MAR 1 4 2016

DCM- NHO CHY

# **EXHIBIT A**

0510 0001 9021 3215	US Postal CERTIFIE (Permestic Mail of For delivery inform OF Postage Certified Fee (Endorsement Required) Restricted Delivery Fee (Endorsement Required) Total Postage & Fees	D MAII Daly; No In	RE( surance) ur websii A I MAIUED FROM ZIPO	DEIPT 20000642817 FEB	ankr
7014	Sent To BSB Reso Street, Apt. No.; or PO Box No. 945 City, State, ZIP+4 Haw Sonbo	Sugar ura, Vi	max Max	es and	
	PS Form 3800, August 20	06		See Reverse for	Instructions

RECEIVED

MAR 1 4 2016

DCM- MHD CITY

# **EXHIBIT B**

# USPS.com® - USPS Tracking®

Page 1 of 2

English

Customer Service

USPS Mobile

Register / Sign In

# 國USPS.COM'

# USPS Tracking®



Customer Service > Have questions? We're here to help.



Get Easy Tracking Updates > Sign up for My USPS.

Tracking Number: 70140510000190213215

Updated Delivery Day: Tuesday, March 1, 2016

# **Product & Tracking Information**

Postal Product:

Features:

Certified Mail™

March 5, 2016 , 10:19 am STATUS OF ITEM

Delivered

LOCATION

HARRISONBURG, VA 22801

Your item was delivered at 10:19 am on March 5, 2016 in HARRISONBURG, VA 22801.

March 1, 2016, 3:43 pm Notice Left (No Authorized Recipient Available)

HARRISONBURG, VA 22801

March 1, 2016 , 6:57 am

Arrived at Unit

HARRISONBURG, VA 22801

February 29, 2016, 10:21 pm Departed USPS Facility

SANDSTON, VA 23150

February 29, 2016 , 4:46 am Arrived at USPS Facility

SANDSTON, VA 23150

February 27, 2016, 10:31 pm Departed USPS Facility CHARLOTTE, NC 28228

February 27, 2016, 10:07 pm

Arrived at USPS Facility

CHARLOTTE, NC 28228

## **Available Actions**

Text Updates

Email Updates

RECEIVED

MAR 1 4 2016

DCM-MHD CITY

# Track Another Package

Tracking (or receipt) number

Track It

### Manage Incoming Packages

Track all your packages from a dashboard. No tracking numbers necessary.

Sign up for My USPS



# **EXHIBIT C**

	`					
aΠ		D MAIL RI	ECEIPT e (1909:23) = (2009)ded)			
$\overline{\Box}$		dat. Adalah Perandah dari dari dari dari dari dari dari dari				
3208	For delivery informa	ation visit our webs				
m	.1985a 296009 80000	9 E3 4799 E 293	PATE TAXABLE			
-7	OFF	ICIA	<b>松沙理状态</b>			
902	Postage	\$ (150				
	Certified Fee		NACO UNITED SA			
000	Return Receipt Fee (Endorsement Required)		Allendary			
	Restricted Delivery Fee (Endorsement Required)		357 817			
0.510	Total Postage & Fees	\$ 1 50	FEB SING			
70.14	Sent To MUVY W Street, Apt. No.;		26 O O E 2 P O O O O O O O O O O O O O O O O O O			
	or PO Box No. 12 6	greenside				
	City State 71P14					
	Durham, NC27707					
	PS Form 3800, August 2		See Reverse for Instructions			
		S 200 57 A	1986年 - A. C. A.			

RECEIVED

MAR 1 4 2016

DCM-MHD CITY

## EXHIBIT D

# USPS.com® - USPS Tracking®

Page 1 of 2

English-

**Customer Service** 

USPS Mobile

Register / Sign In

# 國USPS.COM

# USPS Tracking®



Customer Service > Have questions? We're here to help.



Get Easy Tracking Updates , Sign up for My USPS.

Tracking Number: 70140510000190213208

Updated Delivery Day: Monday, February 29, 2016

# Product & Tracking Information

Postal Product:

Features:

Certified Mail™

Available Actions

**Text Updates** 

**Email Updates** 

DATE & TIME

STATUS OF ITEM

LOCATION

March 1, 2016 , 10:42 am

Delivered, Individual Picked Up at Post Office

DURHAM, NC 27717

Your item was picked up at the post office at 10:42 am on March 1, 2016 in DURHAM, NC 27717.

February 29, 2016 , 4:19 pm

Notice Left (No Authorized Recipient Available)

Arrived at USPS Facility

DURHAM, NC 27707

February 29, 2016, 6:49 am

Arrived at Unit DURHAM, NC 27707

February 29, 2016, 1:35 am

Departed USPS Facility RALEIGH, NC 27676

February 28, 2016, 10:48 am

February 27, 2016,

10:05 pm

Arrived at USPS Facility RALEIGH, NC 27676

CHARLOTTE, NC 28228

RECEIVED

MAR 1 4 2016

DOM-MHD CITY

# Track Another Package

Tracking (or receipt) number

Track It

# Manage Incoming Packages

Track all your packages from a dashboard. No tracking numbers necessary.

Sign up for My USPS >



# ATTACHMENT E: STIPULATED EXHIBITS INCLUDING POWERPOINT

Brenda M. Clemmons Register of Deeds 04-17-2014 15:22:04.003 Brunswick County, NC NC REVENUE STAMP: \$2400.00 (#389987)

# **NORTH CAROLINA GENERAL WARRANTY DEED**

This instrument prepared by Geddings, Kleva & Campbell, licensed North Carolina attorneys. Delinquent taxes, if any, to be paid by the closing attorney to the Brunswick County Tax Collector upon disbursement of closing proceeds.

Excise Tax:

\$2,400.00

Parcel ID:

Brief Description For The Index: L-5 & E 1/2 of 6 B-135 S-5B

THIS DEED made by and between,

#### **GRANTOR**

Francis W. Daily and wife, Paula M. Daily 57 Long Meadow Drive Pittsburgh, PA 15238

#### **GRANTEE**

Mark A. Engel and wife, Kellyanne K. Engel
PO Box 159
Bryson City, NC 28713

The designation Grantor and Grantee as used herein shall include said parties, their heirs, successors, and assigns, and shall include singular, plural, masculine, feminine or neuter as required by context.

WITNESSETH, that the Grantor, for a valuable consideration paid by the Grantee, the receipt of which is hereby acknowledged, has and by these presents does grant, bargain, sell and convey unto the Grantee in fee simple all that certain lot or parcel of land situated in Brunswick County, North Carolina and more particularly described in EXHIBIT A, attached hereto and made a part hereof.

Geddings, Kleva & Campbell, PLLC 8721 East Oak Island Drive, Oak Island, North Carolina 28465



TO HAVE AND TO HOLD the aforesaid lot or parcel of land and all privileges and appurtenances thereto belonging to the Grantee in fee simple.

And the Grantor covenants with the Grantee that the Grantor is seized of the premises in fee simple, has the right to convey the same in fee simple, that title is marketable and free and clear of all encumbrances, and that Grantor will warrant and defend the title against the lawful claims of all persons whomsoever except for the following exceptions hereinafter stated. Title to the property hereinabove described is subject to the following exceptions:

- 1- Ad valorem taxes for the current year;
- 2- Restrictions, easements and rights-of-way of record.

The property being conveyed is\_\_\_/ is not\_XX\_\_ the seller's primary residence.

IN WITNESS WHEREOF, the Grantor has hereunto set his hand and seal, the day and year first above written.

Francis W. Daily

(SEAL)

Paula M. Daily

(SEAL

Brunswick County, NC Register of Deeds page 3 of 4

STATE OF LEWISYLVAN.A
COUNTY OF ALLEGHENY

I, the undersigned Notary Public of the County and State aforesaid, certify that Francis W. Daily and Paula M. Daily personally appeared before me this day and acknowledged the due execution of the foregoing instrument for the purposes therein expressed. Witness my hand and Notarial stamp or seal this Line day of MACCH.

Notary Public

My commission expires:

COMMONWEALTH OF PENNSYLVANIA

Notarial Seal
Deborah A. Anker, Notary Public
Sharpsburg Boro, Allegheny County
My Commission Expires Oct. 23, 2016

MEMBER, PENNSYLVANIA ASSOCIATION OF NOTARIES

(Notary Stamp or Seal)

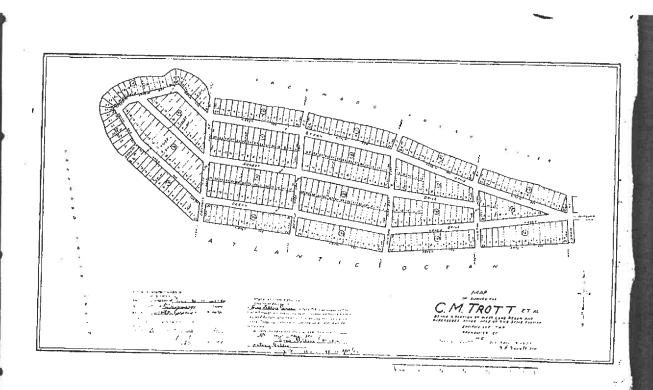
B3518 P1385 04-17-2014 15:22:04.003 Brenda M. Clemmons PROP of Deeds page 4 of 4

#### **EXHIBIT A**

BEING Lot 5 and the eastern half of Lot 6, Block 135, of King's Lynn of Long Beach (now Oak Island), as shown on map recorded in Map Book 3, Page 113, Brunswick County Registry. This property is also subject to an Agreement of Withdrawal from Dedication and Conveyance recorded in Book 158, Page 570 which withdrew from dedication all streets, roads and alleyways shown on plat recorded in Map Book 3, Page 113. The revised plat of Section 1, King's Lynn, is recorded in Map Book 7, Page 36, Brunswick County Registry.

For back reference see Deed recorded in Book 1775, Page 1379 of the Brunswick County Registry.

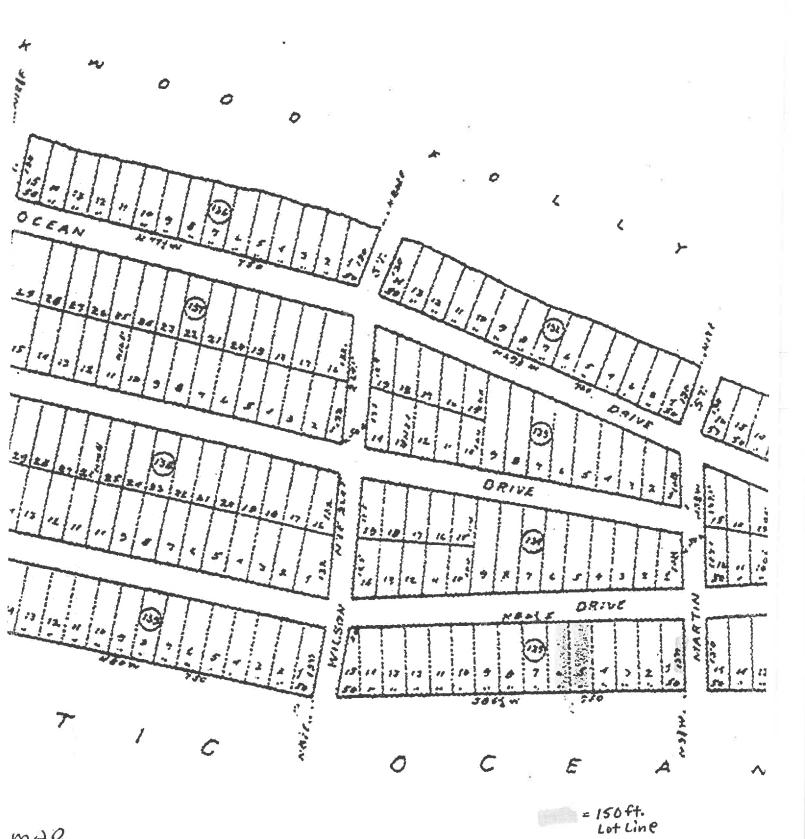
Geddings, Kleva & Campbell, PLLC 8721 East Oak Island Drive, Oak Island, North Carolina 28465



は増し

masau.

3/113



MAP 3/113

MAP OF TUBUES M. 05/27/2003 \$500.00 4



Brunswick County—Register of Deeds Robert J. Robinson Inst #159260 Book 1754Page 397 05/23/2003 04:12:30pm Rec# /40 054

Prepared by: Robert K. Serra, Attorney

Serra Law Firm, PLLC

File # 9160

RECH CK AMT CK#

CASH REF BY

Revenue Stamps \$ 500.00

Parcel # 233 NE 027

STATE OF NORTH CAROLINA

COUNTY OF BRUNSWICK

WARRANTY DEED

This Deed made this 21 day of , 2003, by and between

BONNIE J. SWAN (UNMARRIED), Grantor and MILTON C. DARR, Grantee; PO

Box 884, Oak Island, NC 28465.

	TS	AUX	CON	GR	PCL	SPL	
55.	3	0	233N	E	027	0	
WITN	ENEAR I	MPSUF.	BLK	PIN	SUF	INT	
WIIN	E-2-2-1	-1-F1-				KB	

That the Grantor, for a valuable consideration paid by the Grantee, the receipt of which is hereby acknowledged, has and by these presents does grant, bargain, sell and convey unto the Grantee in fee simple, all that certain lot or parcel of land situated in the County of Brunswick, State of North Carolina and more particularly described as follows:

BEING Lot 5 and the eastern half of Lot 6, Block 135, of King's Lynn of Long Beach (now Oak Island), NC as shown on map recorded in Map Book 3, Page 113, Brunswick County Registry. This property is also subject to an Agreement of Withdrawal from Dedication and Conveyance recorded in Book 158, Page 570 which withdrew from dedication all streets, roads and alleyways shown on plat recorded in Map Book 3, Page 113. The revised plat of Section 1, King's Lynn, is recorded in Map Book 7, Page 36, Brunswick County Registry.

Grantor acquired sole title to this property through right of survivorship upon the death of her spouse, C.J. Swan, Jr., who died on February 6, 1996 in Brunswick County, NC.

Grantor acquired title to this property by Deed recorded in Book 562, Page 893, Brunswick County Registry.

0562 0893



100 562 11 8 93

Excise Tax

Recording Time, Book and Page

THIS DEED made this 3rd day of April

· . 19 54 , by and between

GRANTOR

GRANTEE

SANDRA L. REGELHUGGE 8316 Sardis Road Matthews, NC 25105

C.J. SWAM, Jr. and wife, BONNIE J. SWAM

Enter in appropriate block for each party: name, address, and, if appropriate, character of entity, e.g. corporation or partnership.

The designation Grantor and Grantee as used herein shall include said parties, their heirs, successors, and assigns, and shall include singular, plural, masculine, feminine or neuter as required by context.

WITNESSETH, that the Granter, for a valuable consideration paid by the Grantee, the receipt of which is hereby acknowledged, has and by these presents does grant, bargain, sell and convey unto the Grantee in fee simple, all that certain lot or parcel of land situated in the City of

Long Beach

Township,

Prunswick

County, North Carolina and more particularly described as follows:

Lot 5 and the eastern half of Lot 6, Flock 135, of King's Lynn of Long Beach, as shown on a map recorded in Map Book 3, Page 113 of the Frunswick County Registry.

Being the same property conveyed to Roger R. Regelbrugge and wife, Sandra L. Regelbrugge by Deed recorded in Book 369 at Page 44 in the Prunswick County Public Registry.

233/ E

20

500K 369 MOE 42

NORTH CAROLINA
BRUNSWICK COUNTY

TO THE REAL PROPERTY.

#### WARRANTY DEED

THIS DEED, made this \_\_\_\_\_\_ day of March, 1977,
by and between WILLIAM F. COLLINS and wife, DOROTHY V. COLLINS,
herein, whether one or more, called GRANTORS, and ROGER R.
REGELBRUGGE and wife, SANDRA L. REGELBRUGGE, of Mecklenburg
County herein, whether one or more, called GRANTEES.

#### WITNESSETH THAT:

The GRANTORS, for and in consideration of the sum of
Ten Dollars (\$10.00) and other valuable considerations to them
in hand paid by the GRANTEES, the receipt whereof is hereby
acknowledged, have bargained and sold, and by these presents
do hereby bargain, sell and convey unto GRANTEES and their heirs,
successors and assigns forever, all that certain real property
located in Brunswick County, North Carolina, described as follows:

Lot 5 and the eastern half of Lot 6, Block 135,of King's Lynn of Long Beach, as shown on a map recorded in Map Book 3, Page 113 of the Brunswick County Registry.

Subject to restrictive covenants in the chain of title and zoning ordinances for the Town of Long Beach, North Carolina.

TO HAVE AND TO HOLD the above granted and described property, together with all and singular, the rights, privileges, easements, tenements and appurtenances thereunto belonging, or in anywise appertaining unto the said GRANTEES, their heirs, successors and assigns, in fee simple, forever.

And the GRANTORS, for themselves, their heirs, executors and administrators, do covenant to and with the said GRANTEES, their heirs, successors and assigns, that they are seized in fee of the above granted and described property; that they have good right to sell and convey the same in fee simple; that the same is free and clear from any and all restrictions, easements or encumbrances, except those mentioned above; and that they will and their heirs, executors, administrators and successors shall

Percel No.

INCB Suit 2700 Charloffe, M.C. NOTE IN A

1 2 5. 0 0

BOOK 317 HIE 514

STATE OF NORTH CAROLINA
COUNTY OF BRUNSWICK

WITNESSETH

THAT the said parties of the first part, for and in consideration of the sum of TEN DOLLARS AND OTHER VALUABLE CONSIDERATIONS to them in hand paid by the said parties of the second part, the receipt of which is hereby acknowledged, have bargained and sold and by these presents do hereby bargain, sell and convey unto the said parties of the second part, their heirs and assigns, SUBJECT TO the reservations and restrictions hereinafter referred to all those certain lots or parcels of land lying and being in Smithville Township, Brunswick County, North Carolina, and more particularly described as follows:

LOT FIVE (5) and the eastern one-half of LOT SIX (6) BLOCK ONE HUNDRED AND THIRTY-FIVE (135) of the King's Lynn Section of Long Beach, North Carolina, a map of which is duly recorded in Map Book 3 at Page 113, records of Brunswick County, North Carolina.

For a more particular description, reference is hereby made to Deed Book 150 , Page 737, Brunswick County Registry.

There is also conveyed any and all riparian rights held by parties of the first part.

This conveyance is SUBJECT TO the WITHDRAWAL OF DEDICATION AND RESTRICTIONS as recorded in Book 158 at Page 570 of the Brunswick County Registry.

TO HAVE AND TO HOLD the above described lots or parcels of land, together with all privileges and appurtenances thereunto belonging, unto the said parties of the second part, their heirs and assigns, to their only use and behoof forever, SUBJECT TO the reservations and restrictions herein above referred to.

PREVATTE & PREVATTE ATTORNEYS AT LAW SOUTHPORT, N. C.

2

PRINCE O'BRIEN, TRUSTEE

DEED

MELVIN CLANTON ET UX

YOURSEL WAS LOT WITH THE PARTY OF

4

STATE OF NORTH CAROLINA COUNTY OF BRUNSWICK

THIS DEED, Made and entered into this first day of July, 1960, by and between JETTON KING AND WIFE, MARY KING, L. P. McLENDON JR, AND WIFE, MARY I. McLENDON, of Guilford County, North Carolina, and PRINCE O'BRIEN, TRUSTEE, of Brunswick County, North Carolina, parties of the first part; and MELVIN CLANTON AND WIFE, JANE ANNE CLANTON, Guilford County, North Carolina, parties of the second part;

#### W T T N P S S S T U

THAT said parties of the first part for and in consideration of the sum of TEN DOLLARS AND OTHER VALUABLE CONSIDERATIONS, to them in hand paid by the said parties of the second part, the receipt of which is hereby acknowledged, have bargained and sold, and by these presents do hereby bargain, sell and convey unto the said parties of the second part, their heirs and assigns, that certain tract or parcel of land in Smithville Township, Brunswick County, North Carolina, and more particularly described as follows:

LOT Number 6 and the western one-half of Lot Number 5 (said portion of Lot Number 5 being twenty-five feet in width) in Block 135, according to a map of Long Beach made by H. R. Hewett, surveyor, which map is duly recorded in the Office of the Register of Deeds of Brunswick County, North Carolina, in Book of Maps 3 at Page 113. It is the intent and purpose of this deed to convey to the parties of the second part both ribarian and accretive rights incident to the ownership of said lands.

PRINCE O'Brien trustee, join in the execution of this deed for the sole purpose of roleasing lien of deed of trust on one-half of Lot Number 5 herein described and conveyed, said lien being created by the certain deed of trust from L. P. Mctendon Jr and wife, Mary I. McLendon to PRINCE O'BRIEN, trustee, recorded in Book 114, at page 33, in the Office of the Register of Deeds of Brunswick County, North Carolina.

IT IS COVENANTED AND AGREED by and between the parties hereto and made a part of the consideration hereof that the above described property herein conveyed is sold subject to the following limitations, conditions, restrictions and provisions:

- (1) No lots in said subdivision shall be occupied, sold or owned by any Negro, Mulatto, Japanese or Chinese person, or persons of such extraction or color. These restrictions shall not prevent occupancy by domestic servants domiciled with an owner or tenant
- (2) There shall be no outside toilets in any section of this subdivision, nor shall any seewage or refuse be deposited in either Davis Creek, Mavis Creek Sound, Lockwood's Folly River, Lockwood's Folly Sound or the Atlantic Ceean. All sewage disposal shall at all times meet with the approval of the North Carolina State
- (3) Blocks, 130, 130A, 131, 132, 133, 134, 135, 136, 137, 138, 139, 140, 141, 142, and 143, according to said aforementioned map may not be used for any purpose other than residential purposes.
- (4) Blocks 144, 145, 146, 147, or any individual lot within said blocks may be used for either residential or business purposes provided, however, that no business establishment or building may be constructed within said area without the express written consent of the grantors named in this deed or their duly authorized agent or agents. Any person wishing to use any portion of said area for business purposes must submit to the grantor, their agent or agents, a written statement setting forth the purposes for which said lot is to be used together with a complete set of plans and specifications for said proposed building or buildings. If the purchaser uses said lot for residential purposes then the restrictions and conditions imposed on the blocks enumerated in Paragraph 3 above shall apply to said lot or lots in the same manner as those enumerated for residential blocks aforesaid.
- (5) All constructions within said subdivision shall be carried out according to the following rules;
  - (a) No residence or building within the residential area as above designated with the exception of garages as hereinafter provided, shall be smaller than 750 square feet of floor space on the ground floor and such space shall be exclusive of porches, steps, walks, and other additions of such character.
  - (b) There shall be no more than one dwelling on any one lot in Blocks, 130, 130A, 131, 132, 133, 134, 135, 136, 137, 138, 139, 140, 141, 142, 143, as shown on said plat of said subdivision, except that a person may have a garage in addition to said dwelling, and may have living quarters within said building, with no limitation as to the amount of floor space in said garage.
  - (c) There shall be no temporary shacks built in the residential area of this subdivision.
  - (d) All outside walls of all buildings shall be bilt either of concrete blocks and/or studeo, cinder blocks, brick, asbestos shingles or wood.
- (6) These covenants are to run with the land and shall be binding on all parties claiming under them until January 1, 1977, at which time said covenants shall be automatically extended for successive periods of 10 years unless by vote of the majority of the then owners of the lots it is agreed to change said covenants in whole or part.

(7) If the parties hereto, or any of them, or their heirs and assigns, shall violate or attempt to violate any of the covenants herein, it shall be lawful for any person or persons owning any real property situate in said development or subdivision to prosecute any proceeding at law or in equity against the person or persons violating or attempting to violate any such covenants, and to prevent him or them from doing so.

(8) Invalidation of any one of these restrictions shall not invalidate the others.

TO HAVE AND TO HOLD the herein above described tracts or parcels of land, together with all privileges and appurtenances thereunto belonging, unto the said parties of the second part, their heirs and assigns, to their only use and behoof forever, subject, however, to the above enumerated restrictions.

AND the said parties of the first part covenant to and with the said parties of the second part, their heirs and assigns, that they are seized of the said promises in fee subject only to the above enumerated restrictions and conditions, and that they have a right to convey the same in fee simple; that the same is free and clear of all enumbrances, and that they do hereby and will forever warrant and defend the title to the same against the lawful claims of all persons whomseever.

IN WITNESS WHEREOP, the said parties of the first part have hereunto set their hands and seals as of the date first above written.

REVENUE STAMP: \$2.20

L. P. McLendon Jr. Mary J. McLendon Jetton King Mary King Prince O'Brien (Seal) (Seal) (Seal)

STATE OF NORTH CAROLINA COUNTY OF GUILPORD

I, Frances M. Bridges, Notary Public, do hereby certify that JETTON KING AND WIFE, MARY KING, personally appeared before me this day and acknowledged the due execution of the foregoing need for the purposes therein set forth.

Witness my hand and notarial seal, this the first day of July, 1960.

My commission expires: 2-5-62 N. P. Seal

Frances M. Bridges Notary Public

STATE OF NORTH CAROLINA COUNTY OF GUILFORD

I, Frances M. Bridges Notary Public, do hereby certify that L.P. McLENDON JR. AND WIFE, MARY I. MCLENDON, PERSONALLY appeared before me this day and acknowledged the due execution of the foregoing beed for the purposes therein set forth.

Witness my hand and notarial seal, this the first day of July, 1960.

My commission expires; 2-5-62 N. P. Seal

Frances M. Bridges Notary Public

STATE OF NORTH CAROLINA COUNTY OF BRUNSWICK

I. Neil Lewis, Notary Public do hereby certify that Prince O'Brien, trustee, appeared before me personally this day and acknowledged the due execution of the foregoing Deed for the purposes therein set forth.

Withess my hand and notarial seal this the 19th. day of July, 1960.

My commission expires: Jan. 25, 1962 N. P. Scal STATE OF NORTH CAROLINA COUNTY OF BRUNSWICK

Neil Lewis

THE Poregoing certificates of Frances M. Bridges, N. P. of Cuilford County, N. C. and Neil Lewis, Notary Public of Brunswick County, State of North Carolina, are adjudged to be correct.

Let the instrument with the certificates be registered.

Witness my hand and official seal this 22 day of July, 1960.

J. E. Brown Clerk Superior Court

Filed for registration on the 22 day of July, 1960, at 11:35 o'clock A. M. and duly recorded.

#### Brunswick - Real Estate Search



**Basic Search** 

Real Estate Search

Tax Bill Search

Sales Search Help

Hide Details...

Owner Last Name: engel

Owner First Name: mark

Account #:

CMAP

Parcel #:

SPI IN

GP PAR

Tax Year: 2016

Y PIN:

Property Address:

House # Unit # Direction Street Name

Туре 5uffix Municipality

> ₩ Search Clear

Search Results

click on a parcel number below to continue Hide Details...

arcel # BuildingsProperty Address Owner Account # Owner Name Unit/TypeLegal Description 80028058ENGEL MARK A ETUX KELLYANNE 6601 W. BEACH DR OAK 1.500 LT L-5RE 1/2 OF 6 8-135 S-1 KL PL 7/3683/113 233NE027 203619508390

Selected Parcel Info

Hide Details... 🖄

Advanced Search

Parcel #: 233NE027 PIN: 203619508390 Account #: 80028058 Owner Name: ENGEL MARK A ETUX KELLYANNE K Exempt: Exemptions:

Neighborhood: 306A - LONG BEACH WEST Legal Description: L-5&E 1/2 OF 6 B-135 S-I KL PL 7/36&3/113 Land Units: 1.500 LT

Building Value: Outbuilding Value: Land Value: Parcel Value Total: Deferred Value: Taxable Value:

672,660 9,350 412,500 1,094,510 1,094,510

Building Land OBXF Sales Property Record Cards Owners Photos Tax Codes

Total Appraised Value BLDG Heated Non-Heated Replacement AYR FYR Area Area 1,010 4,908 **Building Name Property Address** Use Model %Good Base Rate Cost New Strata Exemptions BLDG: 1 3,898 672,660 98.0% 6601 W. BEACH DR OK 172.500 686,386

Building Use/Model Descriptions USE Model Historic Indicator 07 - SFR RESORT 01 - SFR CONSTRUCTION N/A

**Building Adjustments** Category Value Quality 5 Custom 1.2500 1.0200 0.9500 Market/Design Size Size

Sub Area Information
Actual Area % Of Base Sub Area Type Description Actual Area 2,025 Effective Area Replacement Cost New BAS Base Living Area 2,025 43 160 349,313 7,418 100 WDD FOP FUS Wood Deck 216 533 020 Porch, Open, Finished 27,600 Upper Story, Finished Porch, Open, UnFinished 1,873 090 1,686 UOP 8,970

Structural Elements Point Value Air Conditioning Type Bedrooms/Bathrooms/Half-Bathrooms 03-Central 3/4/1 19-Hardy Plank 4.000 16.000 32.000 2250,000 100 Exterior Walls Fireplace 7-Prefab 3-Piers>8ft w/Con Foundation 100 4.000 1.000 4.000 Heating Fuel Heating Type Interior Floor Cover 04-Electric 100 09-Heat Pump Only 12-Hardwood 100 10,000 0.000 35,000 50 50 Interior Floor Cover 14-Carnet Interior Wall Construction 6-Custom Interior 03-Composition Shingle 100 Roofing Cover Roofing Structure 3.000 100 03-Gable Sub Floor System 4-Plywd/Ptl bd 8.000

Bedrooms/Bathrooms/Half-Bathrooms Base Area Lower Level Bathrooms 0 0 Bedrooms Half-Bathrooms

Building OBXF Condition Effective Actual Annual Depreciation Code Description
72 PIER/DOCK (RESID)
72 PIER/DOCK (RESID)
72 PIER/DOCK (RESID) Length Width Units Unit Price Factor ear Built Year Built 2007 epreciation 16,0% % Good Exemptions Value 42 20 40 252 200 16.00 16.00 84 3,387 2,688 2007 2007 16.0% 84 84 160 16.00 2007 2007 16.0% PIER/DOCK (RESID) 84 2007 16,0% 2007 **B4** 1.129

Locality OAK ISLAND Permit Number & T-06-18
Ocean Hazard Estuarine Shoreline ORW Shoreline Public Trust Shoreline Other Other Order
GENERAL INFORMATION DOM WILMINGTON, NO
LAND OWNER MAR 0 1 2006
Name Frant Paula Dail  Address 57 Long Meadow Dr  City Pittsburgh State PA Zip 15238 Phone 631-730-2578
Address 57 Long Mcaclow Dr
City P. Hisburgh State PA Zip 15238 Phone 631-730-2578
AUTHORIZED AGENT
Name Southland Coast. Ca, Inc. Address PO Box Z78
Address PO Box Z78
City Oak 15. State NC Zip 28465 Phone 278-3800
LOCATION OF PROJECT: (Address, street name and/or directions to site. If not oceanfront, what is the name of the adjacent waterbody?) L5E East. 12 of L6 y W. Beach Dr. Oak 15.
DESCRIPTION OF PROJECT: (List all proposed construction and land disturbance.) Clear, fill, grade, const. house w/ decks and swimming pool, install septic system and driveway
SIZE OF LOT/PARCEL: 11, 250 square feet 26 acres
PROPOSED USE: Residential (Single-family Multi-family ) Commercial/Industrial Other
TOTAL ENCLOSED FLOOR AREA OF A BUILDING IN THE OCEAN HAZARD AREA OF ENVIRONMENTAL CONCERN (AEC): Approx 4,600 square feet (includes all floors and roof-covered decks)
SIZE OF BUILDING FOOTPRINT AND OTHER IMPERVIOUS OR BUILT-UPON SURFACES IN THE COASTAL SHORELINE AREA OF ENVIRONMENTAL CONCERN (AEC): 7/742 sq. ft. (Calculations include the area of the roof/drip line of all buildings, driveways, covered decks, concrete or masonry patios, etc. that are within the applicable AEC. Attach your calculations with the project drawing.)  Choose the AEC area that applies to your property:  (1) within 75 feet of Normal High Water for the Estuarine Shoreline AEC  (2) within 575 feet of Normal High Water for the Estuarine Shoreline AEC, adjacent to Outstanding Resource Waters  (3) within 30 feet of the Public Trust Shoreline AEC  (Contact your Local Permit Officer if you are not sure which AEC applies to your property.)
STATE STORMWATER MANAGEMENT PERMIT: Is the project located in an area subject to a State Stormwater Management Permit issued by the N.C. Division of Water Quality?  YES NO
If yes, list the total built-upon area/impervious surface allowed for your lot or parcel square feet.

OTHER PERMITS MAY BE REQUIRED: The activity you are planning may require permits other than the CAMA minor development permit. As a service we have compiled a list of the kinds of permits that might be required. We suggest you check over the list with your LPO to determine if any of these apply to your project: Zoning, Drinking Water Well, Septic Tank (or other sanitary waste treatment system), Building, Electrical, Plumbing, Heating and Air Conditioning, Insulation and Energy Conservation, FIA Certification. Sand Dune, Sediment Control, Subdivision Approval, Mobile Home Park Approval, Highway, Connection, and others.

#### STATEMENT OF OWNERSHIP:

I, the undersigned, an applicant for a CAMA minor development permit, being either the owner of property in an AEC person authorized to act as an agent for purposes of applying for a CAMA minor development permit, certify that the pelisted as landowner on this application has a significant interest in the real property described therein. This interest can be described as: (check one)	rson
an owner or record title. Title is vested in, see Deed Book page in the County Registry of Deeds.	_
an owner by virtue of inheritance. Applicant is an heir to the estate of; probate was in County.	
if other interest, such as written contract or lease, explain below or use a separate sheet and attach to this application	•
NOTIFICATION OF ADJACENT PROPERTY OWNERS:  I furthermore certify that the following persons are owners of properties adjoining this property. I affirm that I have given ACTUAL NOTICE to each of them concerning my intent to develop this property and to apply for a CAMA permit.  (Name)  (Address)  (1) Ruth Bamford; 2700 Lafayette D.; Greensboro, NC 27408  (2) LP. McLendon; BII4 Mabe Marshall Rel.; Summer field, NC 27358  (3)	
(4)	
FOR DEVELOPERS IN OCEAN HAZARD AND ESTUARINE HAZARD AREAS:	
l acknowledge that the land owner is aware that the proposed development is planned for an area which may be susceptible to size and/or flooding. I acknowledge that the local permit officer has explained to me the particular hazard problems assetted with this lot. This explanation was accompanied by recommendations concerning stabilization and floodproofing techniques.	oci-
PERMISSION TO ENTER ON LAND:	

I furthermore certify that I am authorized to grant and do in fact grant permission to the local permit officer and his agents to enter on the aforementioned lands in connection with evaluating information related to this permit application.

This application includes: general information (this form), a site drawing as described on the back of this application, the ownership statement, the AEC hazard notice where necessary, a check for \$100.00 made payable to the locality, and any information as may be provided orally by the applicant. The details of the application as described by these sources are incorporated without reference in any permit which may be issued. Deviation from these details will constitute a violation of any permit. Any person developing in an AEC without permit is subject to civil, criminal and administrative action.

This the 13 day of February, 2006

Landowner or person authorized to act as his agent for purpose of filing a CAMA permit application.

910-278-3880

p. 1

### **AEC HAZARD NOTICE**

Project is in An: Ocean Erodible Area n	iigh Hazard Flood Area Inter Hazard Area		
Date Lot Was Platted:  This notice is intended to make you, the applicant, aware of the special risks and conditions associated with development in this area, which is subject to natural hazards such as storms, erosion and currents. The rules of the Coastal Resources Commission require that you receive an AEC Hazard Notice and acknowledge that notice in writing before a permit for development can be issued.	area expire on December 31 of the third year following year in which the permit was issued. Shortly before we begins on the project site, the Local Permit Officer and delermine the vegetation line and setback distance at yes site. If the property has seen little change and the propodevelopment can still meet the setback requirement, LPO will inform you that you may begin work. It is imposed.		
The Commission's rules on building standards, oceanfront setbacks and dune alteration are designed to minimize, but not eliminate, property loss from hazards. By granting permits, the Coastal Resources Commission does not guarantee the safety of the development and assumes no liability for future damage to the development.	tant that you check with the LPO before the permit expired for official approval to continue the work after the permit has expired. Generally, if foundation pilings have been placed and substantial progress is continuing, permit renewal may not be necessary. If substantial progress has not been made, the permit must be renewed and a new setback line established. It is unlawful to continue work		
The best available information, as accepted by the Coastal Resources Commission, indicates that the annual ocean erosion rate for the area where your property is located is feet per year.	after permit expiration without this approval.  For more information, contact:		
The rate was established by careful analysis of aerial photographs of the coastline taken over the past 50 years.	2 0. 20020 31100333111107 9 00777		
Studies also indicate that the shoreline could move as much as feet landward in a major storm.	Local Permit Officer		
The flood waters in a major storm are predicted to be about feet deep in this area.	And the second s		
Preferred oceanfront protection measures are beach nourishment and relocation of threatened structures. Hard erosion control structures such as bulkheads,	Address		
seawalls, revetments, groins, jetties and breakwaters are prohibited. Temporary devices, including sand bags, may be allowed under certain conditions.	Locailly		
This structure shall be relocated or dismantled within two years of becoming imminently threatened.	Phone		
The applicant must acknowledge this information and requirements by signing this notice in the below space. Without the proper signature, the application will not be complete.			
Applicant's Signature	**		
2/4/06			
Date / /			

Frank Paula, pls return by fax to 910-278-Bevised 11/93 TAX.



DCM WILMINGTON, NO MAR 8 \$ 7006

03/08/2006

Fran & Paula Daily 57 Long Meadow Dr. Pittsburg, PA 15238

CERT # 7004 0550 0000 8260 9639

RE: INCOMPLETE APPLICATION ADDITIONAL INFORMATION REQUIRED APPLICATION NUMBER- OI 06-18 PROJECT ADDRESS- 6601 W. Beach Dr.

Dear Fran & Paula:

We originally accepted your application under the impression that it was complete. On subsequent review, I have discovered that additional information is needed to complete the review process. Accordingly, I am requesting that you submit the following additional information to this office:

- 1. Side view rendering with topographical view of house and pool placement.
- 2. Label toe of dune on both sides of dune ridge on survey.
- 3. Site plan to include location of septic system.

In accordance with the Department of Environment and Natural Resources regulations, we note that a certain time has passed while the application has remained in our office. Upon resubmission of a complete application, a local decision will be made in twenty-seven (27) days, provided this period is not extended as provided by law.

Please contact me at 910-278-5024 if you have any questions.

Respectfully yours.

Donna F. Coleman, LPO

Town of Oak Island

cc: Jim Gregson/ DCM-Wilmington

Jeff Gross/Agent



### RECEIVED DCM WILMINGTON, NC MAR 0 1 2006

2/23/2006

Fran & Paula Daily 57 Long Meadow Dr. Pittsburg, PA 15238

RE:

NOTICE TO EXTEND TIME TO GRANT OR DENY CAMA MINOR PERMIT APPLICATION NUMBER - 01-06-18

PROJECT ADDRESS/LOCATION - 6601 W. Beach Dr.

Dear Fran & Paula:

Pursuant to NCGS 113A-121(b), the undersigned hereby gives notice to the applicant that for good cause, and in order to properly consider all information necessary to making a decision on this permit application, the time period within which a final decision shall be made has been extended an additional twenty-five (25) days.

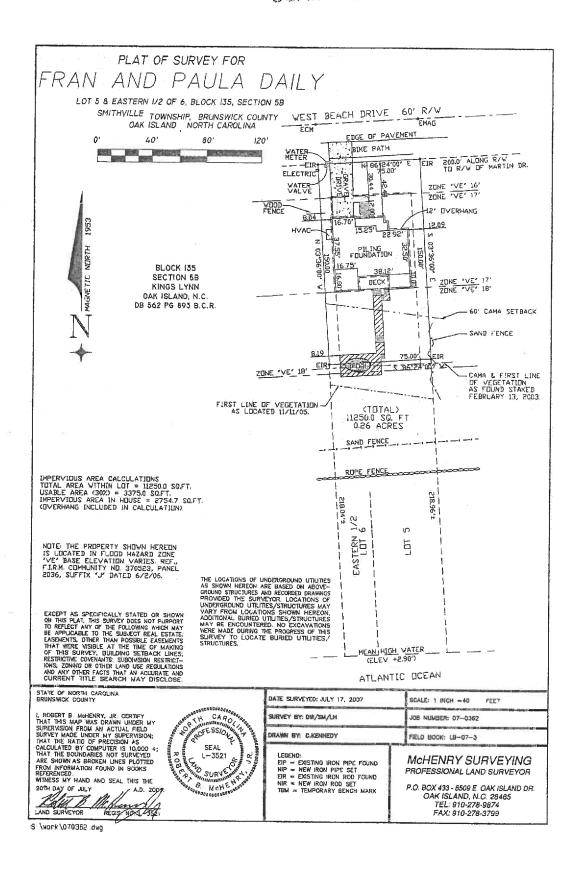
If you have any questions concerning this action, please contact me at 910-278-5024.

Sincerely,

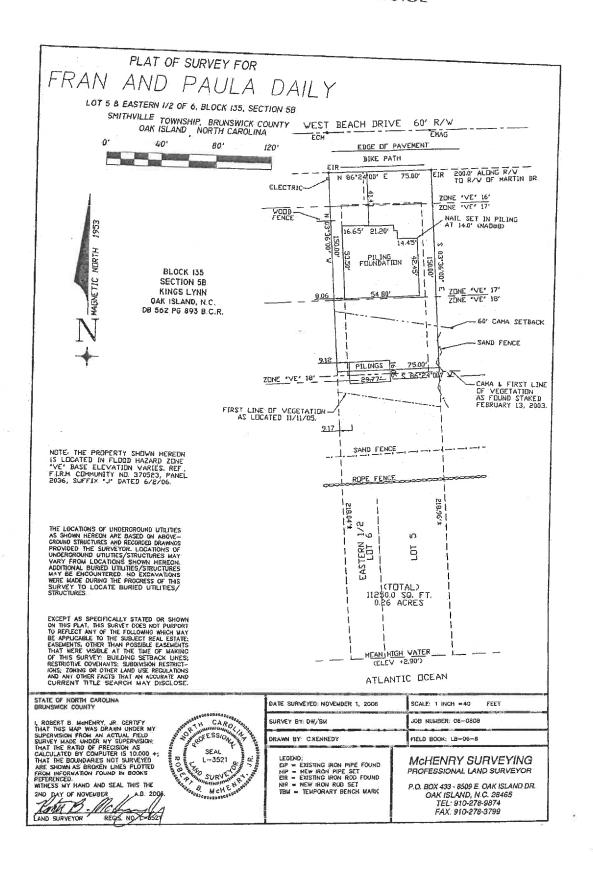
Donna F. Coleman, LPO Development Services

Cc: Jim Gregson/DCM-Wilmington Southland Construction/Agent

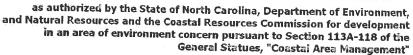
### REDUCED COPY SCALE NOT PRECISE



### REDUCED COPY SCALE NOT PRECISE



## CAMA MINOR DEVELOPMENT





Issued to Frank & Paula Daily, authorizing development in OCEAN ERODIBLE at 6601 W. Beach Dr. as requested in the permittee's application, dated 2/15/2006. This permit, issued on 6/06/2006, is subject to compliance with the application and site drawing (where consistent with the permit), all applicable regulations and special conditions and notes set forth below. Any violation of these terms may subject permittee to a fine, imprisonment or civil action, or may cause the permit to be null and void.

This permit authorizes single family residential dwelling and pool with associated development. Any other development will require additional permits or a modification of this permit. The following conditions shall apply:

- All proposed development and associated construction must be done in accordance with the permitted (1)work plat drawings(s) dated received 2/15/2006.
- All construction must conform to the N.C. Building Code requirements and all other local, State and (2)Federal regulations, applicable local ordinances and FEMA Flood Regulations.
- Any change or changes in the plans for development, construction, or land use activities will require a (3) re-evaluation and modification of this permit.
- A copy of this permit shall be posted or available on site. Contact this office for a final inspection at (4) completion of work: (910) 278-5024

Conditions continued on second page

This permit action may be appealed by the permittee or other qualified persons within twenty (20) days of the issuing date. From the date of an appeal, any work conducted under this permit must cease until the appeal is resolved.

This permit must be on the project site and accessible to the permit officer when the project is inspected for compliance.

Any maintenance work or project modification not covered under this permit, require further written permit approval.

All work must cease when this permit expires on December 31.

In issuing this permit it is agreed that this project is consistent with the local Land Use Plan and all applicable ordinances.

This permit may not be transferred to another party without the written approval of the Division of Coastal Management.

CAMA Local Permit Official

Town of Oak Island Donna F. Coleman 8500 Oak Island Dr. Oak Island, NC 28465 (910) 278-5024

Name Daily Minor Permit # OI-06-18 Date 3/10/2006

- (5) The structure must be set back a minimum of 60 feet from the first line of stable natural vegetation and no associated development is allowed beyond the first line of stable natural vegetation, as determined by DCM or the LPO.
- (6) The structure must be located entirely off of the frontal dune.
- (7) The structure must be elevated on pilings with a diameter of at least eight (8) inches and meet the elevation requirements of the designate flood zone.
- (8) All pilings shall have a tip penetration greater than eight (8) feet below the lowest ground elevation under the structure. For those structures so located on the primary dune or nearer to the ocean, the pilings must extend to five (5) feet below mean sea level or sixteen (16) feet which ever is least.
- (9) No impermeable surfaces shall be allowed over any functional part of the septic tank system.
- (10) Dune disturbances shall be allowed only to the extent necessary for development and if the dune's protective value is not weakened or reduced. Disturbed areas will be immediately stabilized vegetatively. No development shall involve the significant relocation or removal of primary or frontal dune sand or vegetation thereon.
- (11) The permittee is required to contact the Local Permit Officer shortly before he plans to begin construction to arrange a setback measurement that will be effective for sixty (60) days barring a major shoreline change. Construction must begin within sixty (60) days of the determination or the measurement is void and must be re-established.
- (12) Any structure authorized by this permit shall be relocated or dismantled when it becomes imminently threatened by changes in shoreline configuration. The structure(s) shall be relocated or dismantled within two (2) years of the time when it becomes imminently threatened, and in any case, upon its collapse or subsidence. However, if natural shoreline recovery or beach re-nourishment takes place within two (2) years of the time the structure becomes imminently threatened, so that the structure is no longer imminently threatened, then it need not be relocated or dismantled at that time. This condition shall not affect the permit holder's right to seek authorization of temporary protective measures allowed under CRC Rules.

Signature

Date

Locality			Permit Number
	· · · · · · · · · · · · · · · · · · ·		The state of the s
LUGALITY	the state of the s		
	and an expensive and an expensive contractor for the property of	and the second s	
The state of the s	an gram profession and an arrange of the forest profession and the state of the state of the state of the state of		
	The state of the s	ADMINISTRATION PRODUCTION OF THE ASSESSMENT OF THE PRODUCTION OF T	
	The state of the s		and the state of t
			The Color of the C
	A STATE OF THE SALE OF THE SALE OF THE SALE OF	Contract of the Contract of th	The state of the s
A CONTRACT OF THE PROPERTY OF		The state of the s	
	the second of th	the state of the s	AND THE PERSON OF THE PERSON O
Ocean Hazard Estuarine Shoreline ORW	The same of the sa	a property of the state of the	
A STATE OF THE STA	Charalana Character Character	OF THEIR HOTELINE	Thermore the second of the second
BDC3D4F13Z3T4長線線線線線 ESHJ3THC3NH0TC4HC線線線線線線 DD3VV		O TIMOCOHOLOHUM	
	or official use only)		
	worth and median miles		
	HACHITCIAN RECOGNITY AND		
	and the same of th		

#### **GENERAL INFORMATION**

LAND OWNER

Name:

Mark A. Engel and Kellyanne K. Engel

Address:

P. O. Box 159

City: Bryson City

State: NC

Zip: 28713

Phone: 828-507-4107

**AUTHORIZED AGENT** 

Name:

Gary S. Lawrence

Address:

P. O. Box 11369

City: Southport

State: NC

Zip: 28461

Phone: 910-454-0606

LOCATION OF PROJECT: (Address, street name and/or directions to site. If not oceanfront, what is the name of the adjacent waterbody.) 6601 W. Beach Dr., Oak Island, NC 28465; Adjacent to Atlantic Ocean

DESCRIPTION OF PROJECT: (List all proposed construction and land disturbance.) There is a wooden deck South East of residence that contained a small pool. Plan to board up the hole left when pool moved.

SIZE OF LOT/PARCEL: 11.25@quare feet acres

PROPOSED USE: Residential (Single-family Multi-family) Commerical/Industrial Other

TOTAL ENCLOSED FLOOR AREA OF A BUILDING IN THE OCEAN HAZARD AREA OF

ENVIRONMENTAL CONCERN (AEC): square feet (includes air conditioned living space, parking elevated above ground level, non-conditioned space elevated above ground level but excluding non-load-bearing attic space)

COASTAL SHORELINE AREA OF ENVIRONMENTAL CONCERN AECs: SIZE OF BUILDING FOOTPRINT AND OTHER IMPERVIOUS OR BUILTUPON SURFACES: 176 square feet (includes the area of the roof/drip line of all buildings, driveways, covered decks, concrete or masonry patios, etc. that are within the applicable AEC. Attach your calculations with the project drawing.)

Choose the AEC area that applies to your property:

X (1) within 75 feet of Normal High Water for the Estuarine Shoreline AEC

(2) within 575 feet of Normal High Water for the Estuarine Shoreline AEC, adjacent to Outstanding Resource Waters

(3) within 30 feet of the Public Trust Shoreline AEC

(Contact your Local Permit Officer if you are not sure which AEC applies to your property.)

STATE STORMWATER MANAGEMENT PERMIT: Is the project located in an area subject to a State Stormwater Management Permit issued by the NC Division of Water Quality?

YES

NO

If yes, list the total built upon area/impervious surface allowed for your lot or parcel.

square feet.

OTHER PERMITS MAY BE REQUIRED: The activity you are planning may require permits other than the CAMA minor development permit. As a service we have compiled a listing of the kinds of permits that might be required. We suggest you check over the list with your LPO to determine if any of these apply to your project. Zoning, Drinking Water Well, Septic Tank (or other sanitary waste treatment system). Building, Electrical, Plumbing, Heating and Air Conditioning, Insulation and Energy Conservation, FIA Certification, Sand Dune, Sediment Control, Subdivision Approval, Mobile Home Park Approval, Highway Connection, and others.

#### STATEMENT OF OWNERSHIP:

I, the undersigned, an applicant for a CAMA minor development permit, being either the owner of property in an AEC or a person authorized to act as an agent for purposes of applying for a CAMA minor development permit, certify that the person listed as landowner on this application has a significant interest in the real property described therein. This interest can be described as: (check one)

Mark & Kellyanne Engel

an owner or record title, Title is vested in , see Deed Book 3518 page 1382 in the Bruns workty Registry of Deeds.

an owner by virtue of inheritance. Applicant is an heir to the estate of probate was in County.

if other interest, such as written contract or lease, explain below or use a separate sheet and attach to this application.

#### NOTIFICATION OF ADJACENT PROPERTY OWNERS:

I furthermore certify that the following persons are owners of properties adjoining this property. I affirm that I have given **ACTUAL NOTICE** to each of them concerning my intent to develop this property and to apply for a CAMA permit.

(Name)

(Address)

(1) BSB Resort Properties, LLC; 945 Sugar Maple Lane, Harrisonburg, VA 22801

(2) Ruth Bamford & Mary Watkins; 12 Greenside Court, Durham, NC 27707

(3) (4)

#### FOR DEVELOPERS IN OCEAN HAZARD AND ESTUARINE HAZARD AREAS:

I acknowledge that the land owner is aware that the proposed development is planned for an area which may be susceptible to erosion and/or flooding. I acknowledge that the local permit officer has explained to me the particular hazard problems associated with this lot. This explanation was accompanied by recommendations concerning stabilization and floodproofing techniques.

#### PERMISSION TO ENTER ON LAND:

I furthermore certify that I am authorized to grant and do in fact grant permission to the local permit officer and his agents to enter on the aforementioned lands in connection with evaluating information related to this permit application.

This application includes: general information (this form), a site drawing as described on the back of this application, the ownership statement, the AEC hazard notice where necessary, a check for \$100.00 made payable to the locality, and any information as may be provided orally by the applicant. The details of the application as described by these sources are incorporated without reference in any permit which may be issued. Deviation from these details will constitute a violation of any permit. Any person developing in an AEC without permit is subject to civil, criminal and administrative action.

This the 21stday of Jan., 20 16

Landowner or person authorized to act as his agent for purpose of filing a CAMA permit application

Gary S. Lawrence Attorney for Landowner P.O. Box 11369, Southport, NC 28461 (910) 454-0606

#### SITE DRAWING/APPLICATION CHECKLIST

Please make sure your site drawing includes the following information required for a CAMA minor development permit. The drawing may be simple and not necessarily to scale. The Local Permit Officer will help you, if requested.

#### PHYSICAL DIMENSIONS

Label roads
Label highways right-of-ways
Label local setback lines
Label any and all structures and driveways currently existing on property

#### PHYSICAL CHARACTERISTICS

Draw and label mean high water mark Draw location of on-site wastewater system

If you will be working in the ocean hazard area:

Draw and label dune ridges (note height)

Draw and label toe of dune

Identify and locate first line of stable vegetation

Draw and label setback line under CAMA

Draw and label topographical features (optional)

If you will be working in an estuarine shoreline area:

Draw and label landward limit of AEC

Describe terrain (slope)

#### DEVELOPMENT PLANS

Draw and label areas that will be disturbed
If a house is to be placed on lot, describe location of house
Note size of piling and depth to be placed in ground
Draw and label all areas to be paved or graveled
Describe composition of surface
Note and list fully all trees and vegetation to be removed or relocated
Show landscaping

#### NOTE TO APPLICANT

#### Have you:

- completed all blanks and / or indicated if not applicable?
- notified and listed adjacent property owners?
- included your site drawing?
- signed both application and statement of ownership?
- enclosed the \$100.00 fee?
- completed an AEC Hazard Notice, if necessary?

FOR STAFF USE				
Site Notice Posted ———	Final Inspection ———	Fee Received ———		
Site Inspections				
Date of Action: Issued	Exempted D	enied Appeal Deadline (20 da	ys)	

#### AGENT AUTHORIZATION FOR CAMA PERMIT APPLICATION

Name of Property Owner A	Applying for Permit:	Mark A. Engel	and Kellyanne K.	Engel

Mailing address:

P. O. Box 159

Bryson City, NC 28461

Phone Number:

828-507-4107

I certify that I have authorized Gary S. Lawrence,

Agent / Contractor

to act on my behalf, for the purpose of applying and obtaining all CAMA permits necessary for the proposed covering a hole in our existing deck where a swimming pool was. The deck will not be increased; just decking over the hole.

at my property located at 6601 W. Beach Drive, Oak Island, NC 28465

Brunswick County.

This certification is valid through January 1, 2017

(Property Owner Information)

Signature

Mark A. Engel

Print or Type Name

Landowner

Title

January 21, 2015

Date

828-507-4107

Phone Number

markengel@live.com

Email Address

#### AEC HAZARD NOTICE

AEC HAZA	KD NOTICE
Project Is In An: Ocean Erodible Area	_ High Hazard Flood Area Inlet Hazard Area
Property Owner: Mark & Kellyanne Engel	
Property Address: 6601 W. Beach Drive, Oak Island	d, NC 28465
Date Lot Was Platted:	
This notice is intended to make you, the applicant, aware of the special risks and conditions associated with development in this area, which is subject to natural hazards such as storms, erosion and currents. The rules of the Coastal Resources Commission require that you receive an AEC Hazard Notice and acknowledge that notice in writing before a permit for development can be issued.	SPECIAL NOTE: This hazard notice is required for development in areas subject to sudden and massive storms and erosion. Permits issued for development in this area expire on December 31 of the third year following the year in which the permit was issued. Shortly before work begins on the project site, the Local Permit Officer must be contacted to determine the vegetation line and setback distance at your site. If the property has seen little change
The Commission's rules on building standards, oceanfront setbacks and dune alterations are designed to minimize, but not eliminate, property loss from hazards. By granting permits, the Coastal Resources Commission does not guarantee the safety of the development and assumes no liability for future damage to the development. Permits issued in the Ocean Hazard Area of Environmental Concern include the condition that structures be relocated or dismantled if they become imminently threatened by changes in shoreline configuration. The structure(s) must be relocated or dismantled within two (2) years of becoming imminently threatened, and in any case upon its collapse or subsidence.	since the time of permit issuance, and the proposed development can still meet the setback requirement, the LPO will inform you that you may begin work. Substantial progress on the project must be made within 60 days of this setback determination, or the setback must be remeasured. Also, the occurrence of a major shoreline change as the result of a storm within the 60-day period will necessitate remeasurement of the setback. It is important that you check with the LPO before the permit expires for official approval to continue the work after the permit has expired. Generally, if foundation pilings have been placed and substantial progress is continuing, permit renewal can be authorized. It is unlawful to continue work after permit expiration.
The best available information, as accepted by the Coastal Resources Commission, indicates that the annual long-term average ocean erosion rate for the area where your property is located is feet per year.	For more information, contact:  DONNA F. Coleman  Local Permit Officer
The rate was established by careful analysis of aerial photographs of the coastline taken over the past 50 years.	Local Permit Officer  HOOI E. Oak Island DR  Address
Studies also indicate that the shoreline could move as much as 335 feet landward in a major storm.	Oak Island, NC 28465
The flood waters in a major storm are predicted to be about feet deep in this area.	(910) 201-8047 Phone Number
Preferred oceanfront protection measures are beach nourishment and relocation of threatened structures. Hard erosion control structures such as bulkheads, seawalls, revetments, groins, jetties and breakwaters are prohibited. Temporary sand bags may be authorized under certain conditions.	dcoleman@ci.oak-island.nc.us
The applicant must acknowledge this information and requirements by signing this notice in the space below. Without the proper signature, the application will not be complete.	

Applicant Signature

1-21-2016

Date

Gary S. Lawrence, Attorney for landowner

#### BEFORE YOU BUILD

### Setting Back for Safety: A Guide to Wise Development Along the Oceanfront

When you build along the oceanfront, you take a calculated risk. Natural forces of water and wind collide with tons of force, even on calm days.

Man-made structures cannot be guaranteed to survive the force of a hurricane. Long-term erosion (or barrier island migration) may take from two to ten feet of the beach each year, and, sooner or later, will threaten oceanfront structures. These are the facts of life for oceanfront property owners.

The Coastal Resources Commission (CRC) has adopted rules for building along the oceanfront. The rules are intended to avoid an unreasonable risk to life and property, and to limit public and private losses from storm and long-term erosion. These rules lessen but do not eliminate the element of risk in oceanfront development.

As you consider building along the oceanfront, the CRC wants you to understand the rules and the risks. With this knowledge, you can make a more informed decision about where and how to build in the coastal area.

#### The Rules

When you build along the oceanfront, coastal management rules require that the structure be sited to fit safely into the beach environment.

Structures along the oceanfront, less than 5,000 square feet in size, must be behind the frontal dune, landward of the crest of the primary dune, and set back from the first line of stable natural vegetation a distance equal to 30 times the annual erosion rate (a minimum of 60 feet). The setback calculation increases as the size of the structure increases [15A NCAC 7H.0306(a)(2)]. For example: A structure between 5,000 and 10,000 square feet would require a setback from the first line of stable, natural vegetation to a distance equal to 60 times the annual erosion rate (a minimum of 120 feet). The graduated setback continues to increase through structure sizes greater than 100,000 square feet.

#### The Reasons

The beachfront is an ever-changing landform. The beach and the dunes are natural "shock absorbers," taking the beating of the wind and waves and protecting the inland areas. By incorporating building setbacks into the regulations, you have a good chance of enjoying the full life of the structure. At first, it seems very inviting to build your dream house as close to the beach as possible, but in five years you could find the dream has become a nightmare as high tides and storm tides threaten your investment,

#### The Exception

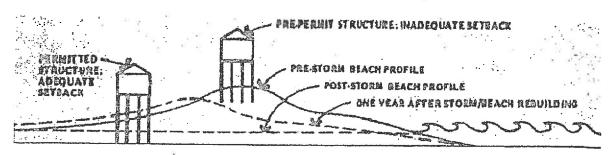
The Coastal Resources Commission recognized that these rules, initially passed in June 1979, might prove a hardship for some property owners. Therefore, they established an exception for lots that cannot meet the setback requirement. The exception allows buildings in front of the current setback, if the following conditions apply:

- (1) the lot must have been platted as of June 1, 1979, and is not capable of being enlarged by combining with adjoining land under the same ownership;
- (2) development must be constructed as far back on the property as possible and in no case less than 60 feet landward of the vegetation line;
- (3) no development can take place on the frontal dune:
- (4) special construction standards on piling depth and square footage must be met; and
- (5) all other CAMA, state and local regulations must be met.

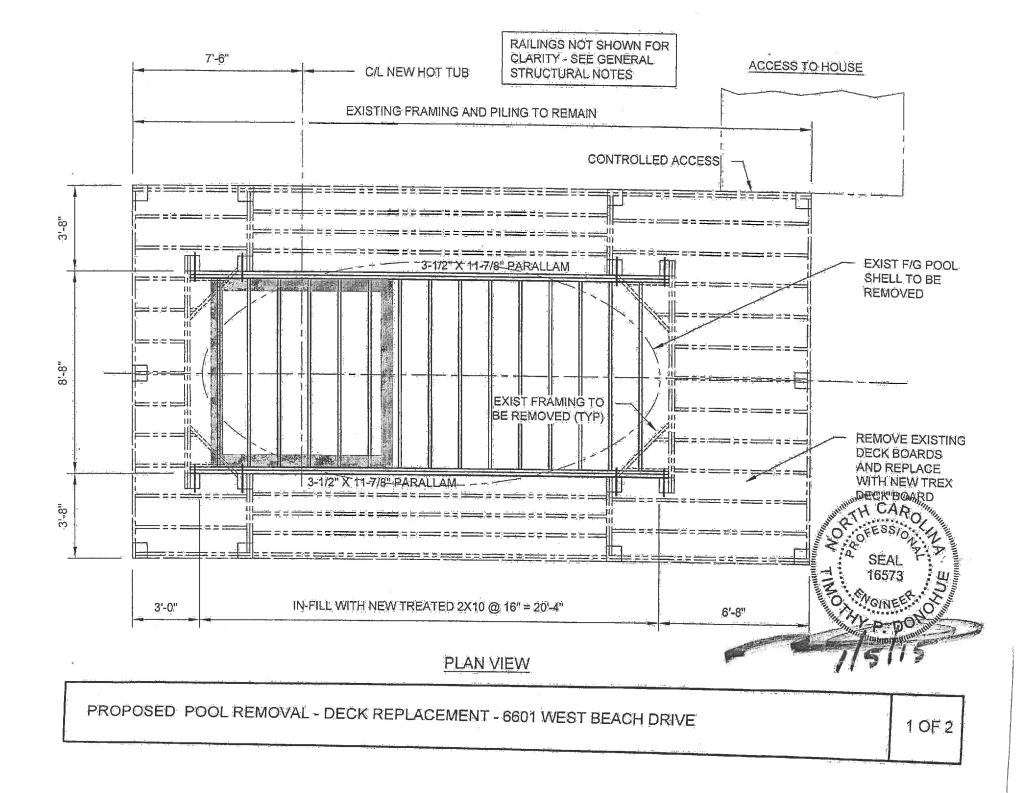
### The exception is not available in the Inlet Hazard Area,

To determine eligibility for the exception the Local Permit Officer will make these measurements and observations:

	required setback from vegetation line
	exception setback (maximum feasible)
	rear property line setback
1	nax, allowable square footage on lowest floor
	niling length needed to extend 4 feet below MS



After the storm, the house on the dune will be gone. The other house has a much better chance of survival.



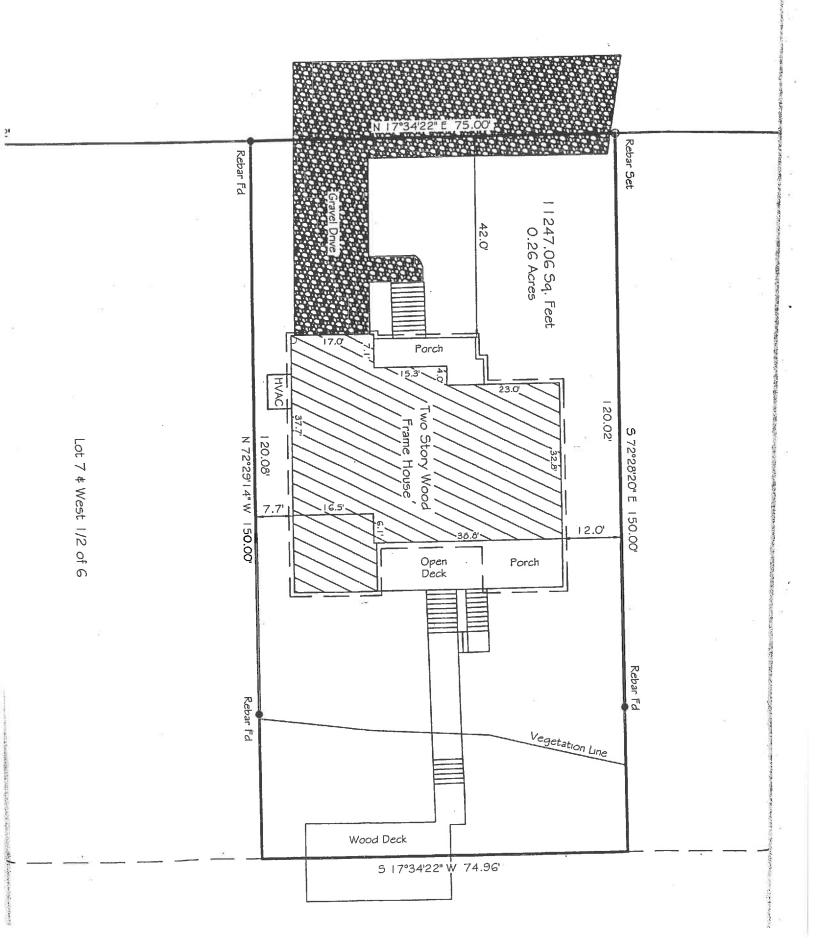
### **GENERAL STRUCTURAL NOTES:**

- 1. ALL WORK SHALL BE COMPLETED IN ACCORDANCE WITH THE 2012 NORTH CAROLINA RESIDENTIAL BUILDING CODE. REFER TO APPENDIX M WOOD DECKS.
- 2. ALL EXISTING CONDITIONS TO BE VERIFIED PRIOR TO CONSTRUCTION.
- 3. DESIGN LOAD: LIVE 40 PSF HOT TUB - 100 PSF (84" X 84" - 370 GAL)
- 4. ALL EXTERIOR MATERIALS SHALL BE SUITABLE FOR USE IN EXTERIOR ENVIRONMENT.
- 5. EXISTING JOIST, HEADER AND PILE FRAMING TO REMAIN, EXCEPT AS NOTED.
- 6. PROVIDE TEMPORARY SUPPORT OF EXISTING DECK FRAMING AS REQUIRED.
- 7. NEW/REPLACEMENT FRAMING TO BE TREATED #2 SYP OR BETTER.
- 8. RAILING FRAMING NOT SHOWN FOR CLARITY, ALL RAILINGS TO BE REMOVED FOR GONSTRUCTION, STORED, SALVAGED AND PUT BACK PRIOR TO COMPLETION.
- 9. PARALAM BEAMS TO BE CONTINUOUS (NO SPLICE), ATTACH PARALAM BEAMS TO ALL EXISTING PILES WITH A MINIMUM OF (2) 3/4" DIA GALVANIZED THROUGH BOLTS AT EACH PILE.
- 10. ATTACH ALL NEW 2X10 FRAMING WITH GALVANIZED JOIST HANGERS AND LEDGER BOARDS WITH STAINLESS STEEL FASTENERS.
- 11. REPAIR ANY ADJACENT DETERIORATED FRAMING AS REQUIRED.

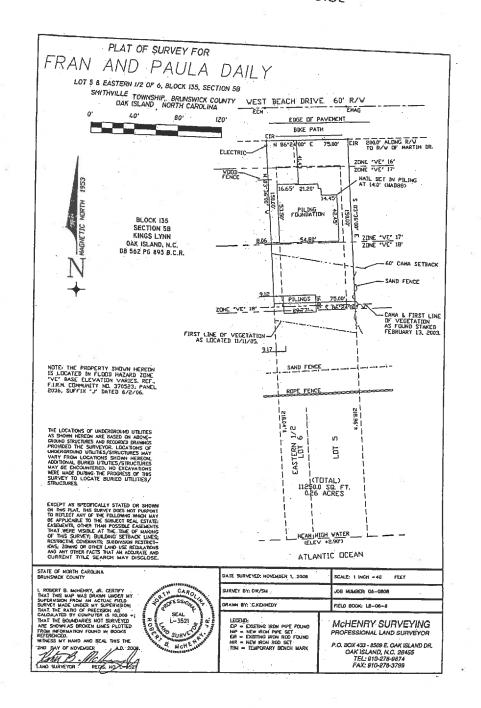


## W. Beach Drive

60' RW



### REDUCED COPY SCALE NOT PRECISE



±1 :0	U.S. Postal Ser	AIL™ RECFIPT	
	For delivery information	1. 10 mm 10	ed)
	ÖFFI	CIAINTIK	
	Postage \$	(05° 4	
	Certified Fee	000 UNITED STA	
Date	Return Receipt Fee	TO T Programmy	, ,
BSB Resort Properties,	LLC Hestricted Delivery Fee (Endorsement Required)	DIA 7	1
Adjacent Property Owner 945 Sugar Maple Lane	げ Total Postage & Fees \$	OSO PERSON	
Mailing Address	Sent TBSB RESON	t Pmosvars ILC	
Harrisonburg, VA 2280	01 PO BOX NO. 945 S	ugar Masil Eane	
City, State, Zip Code	City, State, ZIP+4 HUMSMOUVC		The state of the s
	PS Form 3800, August 2006	See Reverse for Instr	uctions
Dear Adjacent Property:			
This letter is to inform you that I,	Mark & Kellyanne Engel have app Property Owner	lied for a CAMA Minor	
Permit on my property at 6601	W. Beach Drive, Oak Island, NC 2846	5, in Brunswick	
t offsit off my property at	Property Address	) 11 21 (10 11 11 11 11 11 11 11 11 11 11 11 11 1	
County. As required by CAMA re	egulations, I have enclosed a copy of my permit appl	lication and project	
drawing(s) as notification of my p	proposed project. No action is required from you or y	ou may sign and return	
the enclosed no objection form.	If you have any questions or comments about my pro	oposed project, please	
contact me at 828-507-410 Applicant's		below. If you wish to	
file written comments or objection	ns with the Town of Oak Island CAMA Minor Permit	Program, you may submit	
them to:			
	Donna F. Coleman Local Permit Officer for the Town of C	Dak Island	
	4601 E. Oak Island Dr.	in the property of the propert	
	SENDER: COMPLETE THIS SECTION	COMPLETE THIS SECTION ON I	DELIVERY
Sincerely,	Complete items 1, 2, and 3.	A. Signatuse	
Mark & Kellyanne Enge	Print your name and address on the reverse so that we can return the card to you.	X JAhren	☐ Agent ☐ Addresse
Property Owner	Attach this card to the back of the mallpiece, or on the front if space permits.	B. Received by (Printed Name)	C. Date of Delive
P. O. Box 1579  Mailing Address	1. Article Addressed to:	D. Is delivery address different from If YES, enter delivery address t	
Bryson City, NC 28713	38B RESORT Properties, LLC	in TES, citter delivery address t	pelow. [] NO
City, State, Zip Code	1945 Sugar Maple Lane Harrison bury, VA 22801		
	i sati con tear 9, viv	É	
	11 M M 1 M 1 M 1 M 1 M 1 M 1 M 1 M 1 M	3. Service Type	☐ Priority Mail Express®
¥		☐ Adult Signature ☐ Adult Signature Restricted Delivery ☐ Certified Mail®	<ul> <li>☐ Registered Mail ™</li> <li>☐ Registered Mail Restrict</li> <li>Delivery</li> </ul>
	9590 9403 0293 5155 9090 98	☐ Certified Mail Restricted Delivery ☐ Collect on Delivery	<ul> <li>□ Return Receipt for Merchandise</li> <li>□ Signature Confirmation</li> </ul>
	2. Article Number (Transfer from service label) 7014 0510 0001 9021 27	Collect on Delivery Restricted Delivery	☐ Signature Confirmation Restricted Delivery
		Company of the Compan	

DC Earm 2811 April 2015 DON 7520\_02\_000\_0052

Domestic Return Receipt

## ADJACENT RIPARIAN PROPERTY OWNER STATEMENT FOR CAMA MINOR PERMITS

I hereby certify that	I own property adjacent to	Mark &	Kellyanne Engel	s
-			of Property Owner)	
property located at	6601 W. Beach Drive			
27			, Road, etc.)	
Atlantic Ocea				NC
(Waterbod	y)	(Town a	and nd/or County)	, 14.O.
He has described to is proposing at that	me as shown in the attach location, and, I have no obj	ned applications to	ation and project drawing(s), the deve his proposal.	lopment h
(APPLICATION A	AND DRAWING OF PE	ROPOSI	ED DEVELOPMENT ATTACHE	D)
			Signature	<del></del>
			BSB Resort Properties, LLC Print or Type Name	
			Telephone Number	
			Date	

	5 1.5 1.5	(Domestic Mail Only For delivery informatio	VIAIL™ RECFIPT ; No Insurance C. J. 1890 & Covided	D
Date	ហ ដ	Bastago \$	(050 18 83831	
Ruth Bamford & Mary V	/atkins	Certified Fee	ON UNITED STATE	
Adjacent Property Owner		Return Receipt Fee	O D D Somarky	
12 Greenside Court			281 1 %	
Mailing Address		(Endorsement Required)	10 50	
Durham, NC 27707				
City, State, Zip Code		Sent To	ord and Mars allitki	mS
<b>,</b> ,,		or PO Box No. 2	rensicle Cart	
	Γ-	Play State 710 A	m, NC 27707	
Dear Adjacent Property:		PS Form 3800, August 2006	See Reverse for Instr	uctions
This letter is to inform you that I,	Mark & Kellyanne Eng Property Owner	gel have applie	d for a CAMA Minor	
Permit on my property at 6601	W. Beach Drive, Oak Property Address	Island, NC 28465	, in Brunswick	
County. As required by CAMA re	gulations, I have enclosed a co	ppy of my permit applica	ation and project	
drawing(s) as notification of my p	roposed project. No action is re	equired from you or you	ı may sign and return	
the enclosed no objection form. I	fyou have any questions or co	mments about my prop	osed project, please	
contact me at 828-507-410		at the address listed b		
Applicant's 7	elephone	at the address listed b	Clow. If you wich to	
file written comments or objection	ns with the Town of Oak Island	CAMA Minor Permit P	rogram, you may submit	
them to:	4601 E. (	Coleman or the Town of Oak Isla Dak Island Dr. Id, NC 28465	nd	
Sincerely,				
Mark & Kellyanne Engel Property Owner	SENDER: COMPLETE THIS	SECTION	COMPLETE THIS SECTION ON DELI	VERY
P. O. Box 1579	■ Complete items 1, 2, and 3 ■ Print your name and addre		A. Signature	☐ Agent
Mailing Address	so that we can return the	eard to you.	B. Received by (Printed Name)	☐ Addres
Bryson City, NC 28713	Attach this card to the bac or on the front if space per	rmits.	MARY WATKINS	26016
City, State, Zip Code			D. Is delivery address different from item     If YES, enter delivery address below	
Only, oldio, zip oodo	RM BOANTOLO	Beach HC 111		
	in Consenside C	purt Mary Helan		
	1. Article Addressed to:  RHAR CONFORM  NOTE: 12 Greenside Control  Durham, NCA	1707 WATKINS		
	9590 9403 0293 5		3. Service Type □ Pr □ Adult Signature □ Re □ Adult Signature Restricted Delivery □ Re □ Certified Mail® □ Pr □ Certified Mail Restricted Delivery □ Re	iority Mail Express aglstered Mail™ aglstered Mail Resi livery eturn Receipt for erchandise
	2. Article Number (Transfer from		☐ Collect on Delivery Restricted Delivery ☐ Si	gnature Confirmati gnature Confirmati
	100 0510 051	07 4057 5227	Mail Restricted Delivery Re	estricted Delivery

## ADJACENT RIPARIAN PROPERTY OWNER STATEMENT FOR CAMA MINOR PERMITS

I hereby certify that I own property adjacent to	Mark & Kellyanne	_'s
property located at 6601 W. Beach Drive,	(Name of Property Owner)	
Address, L	ot, Block, Road, etc.)	
on Atlantic Ocean , in, in	Oak Island (Town and/or County)	, N.C.
He has described to me as shown in the attach is proposing at that location, and, I have no objection.		velopment he
(APPLICATION AND DRAWING OF PE	ROPOSED DEVELOPMENT ATTACH	ED)
Signature	Signature	
Ruth Bamford	Mary Watkins Print or Type Name	
Telephone Number	Telephone Number	
Date	Date	





2/12/2016

CERTIFIED MAIL - INSERT CERTIFIED MAIL # VIA EMAIL
RETURN RECEIPT REQUESTED

Mark & Kellyanne Engel PO Box 159 Bryson City, NC 28713

RE:

DENIAL OF CAMA MINOR DEVELOPMENT PERMIT APPLICATION NUMBER- OI 16-12 PROJECT ADDRESS- 6601 W. Beach Dr.

Dear Mr. & Mrs. Engel:

After reviewing your application in conjunction with the development standards required by the Coastal Area Management Act (CAMA) and our locally adopted Land Use Plan and Ordinances, it is my determination that no permit may be granted for the project which you have proposed. This decision is based on my findings that your request violates NCGS 113A-120(a)(8) which requires that all applications be denied which are inconsistent with CAMA guidelines and Local Land Use Plans. You have applied to add decking to an existing pool deck which is seaward of the 1998 static vegetation line and is inconsistent with 15A NCAC 07H .0309(a)(3).

Your application is also inconsistent with 15A NCAC 07H .0601, which states that no development shall be allowed in any AEC which would result in a contravention or violation of any rules, regulations or laws of the State of North Carolina or of local government in which the development takes place. On page 88 of the local Land Use Plan, you will find that:

Policy 2.A.17: Ocean Hazard Areas: The Town supports State policies that do not conflict with the Town's development regulations, for ocean hazard areas as set forth in Chapter 15NCAC subchapter 7H of the State CAMA regulations. Suitable land uses in ocean hazard areas include ocean shoreline erosion control activities, dune establishment and stabilization. Residential, commercial and recreational land uses and parking lots for beach access are also acceptable uses in ocean hazard areas provided they meet all general and specific standards of 15 NCAC: 7H that do not conflict with the Town's development regulations.

If you wish to appeal this denial, you are entitled to a hearing. The hearing will involve appearing before an Administrative Law Judge who listens to evidence and arguments of both parties and then makes a recommendation to the Coastal Resources Commission (CRC). Your request for a hearing must be in the form of a written petition, complying with the requirements of §150B of General Statues of North Carolina, and must be filed with the Office of Administrative Hearings, 6714 Mail Service Center, Raleigh, NC 27699-6714, within twenty (20) days from the date of this letter. Please contact me so I can provide you with the proper forms and any other information you may require.

You may also petition for a variance from the CRC by means of the procedures described in 15A NCAC 07J .0700. I have enclosed a copy of the current rules as well as the CAMA Variance Request Form (DCM Form 11).

Respectfully yours,

Donna F. Coleman, LPO Town of Oak Island

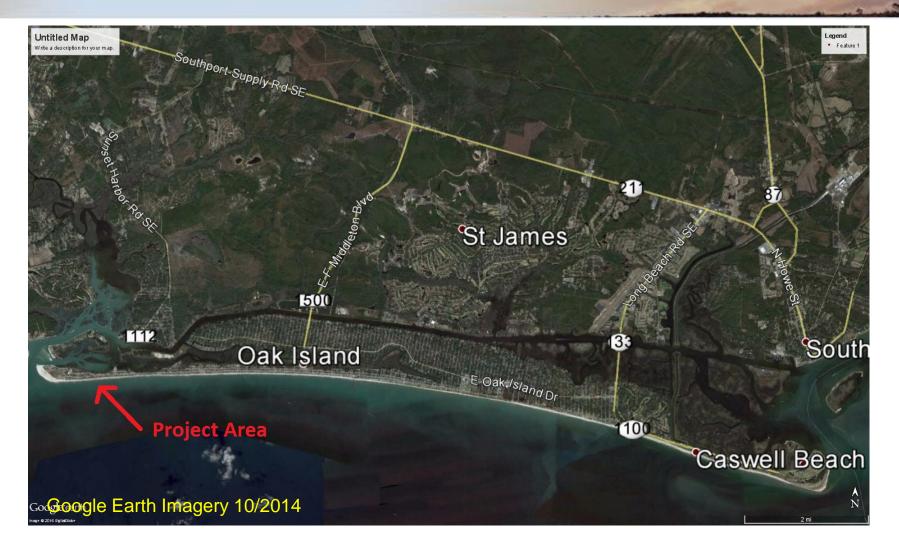
cc: Sean Ferrell Wilmington-DCM






# July 13, 2016 Department of Environmental Quality

















**Engel Residence** 

**DCM Aerial Reference Photo** 

January 29, 2016



Department of Environmental Quality



**Existing Pool Deck** 

Photo taken from rear of house

March 9, 2016



Department of Environmental Quality



**Existing Pool Deck** 

Photo taken facing West

**April 7, 2016** 



Department of Environmental Quality



**Existing Pool Deck** 

Photo taken facing East

**April 7, 2016** 



Department of Environmental Quality



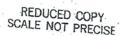
**Existing Pool Deck** 

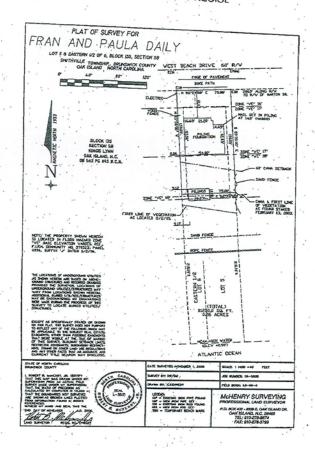
Photo taken facing North

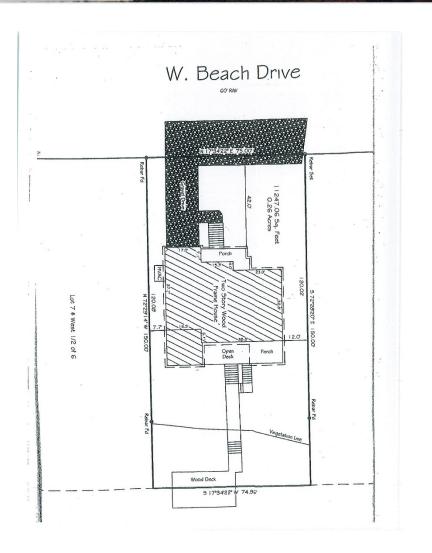
**April 7, 2016** 



Department of Environmental Quality









### VARIANCE CRITERIA 15A NCAC 07J.0703 (f)

- -to grant a variance, the Commission must affirmatively find each of the following factors listed in G.S. 113A-120.1(a).
- (A) that unnecessary hardships would result from strict application of the development rules, standards, or orders issued by the Commission;
- (B) that such hardships result from conditions peculiar to the petitioner's property such as the location, size, or topography of the property;
- (C) that such hardships did not result from actions taken by the petitioner; and
- (D) that the requested variance is consistent with the spirit, purpose and intent of the Commission's rules, standards or orders; will secure the public safety and welfare; and will preserve substantial justice.

