


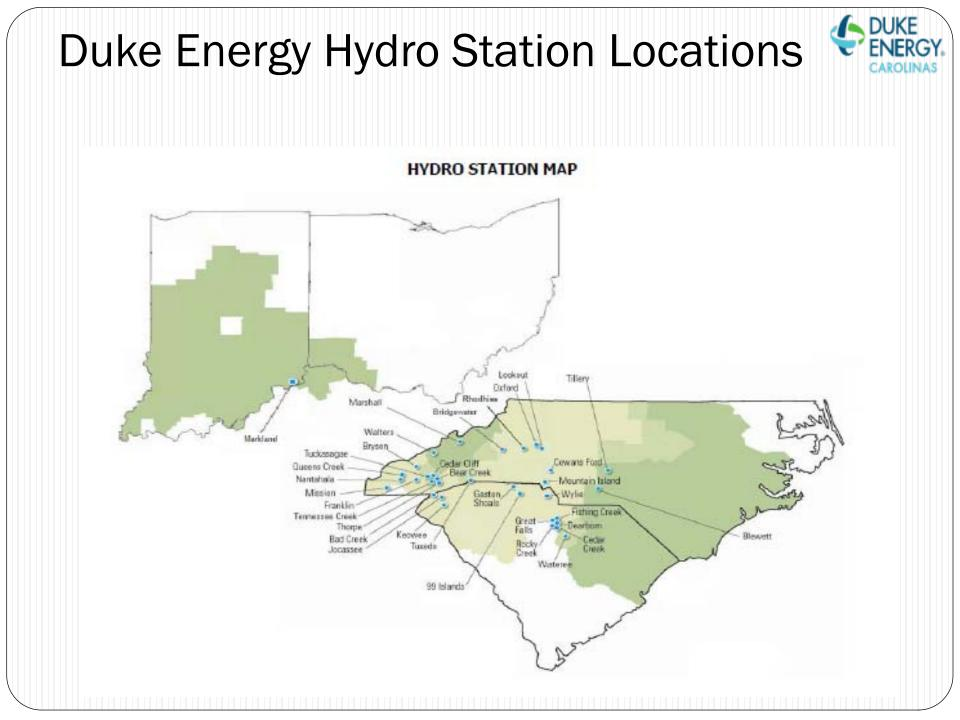
Catawba Wateree River Basin Advisory Commission High-Water Management in the Catawba River

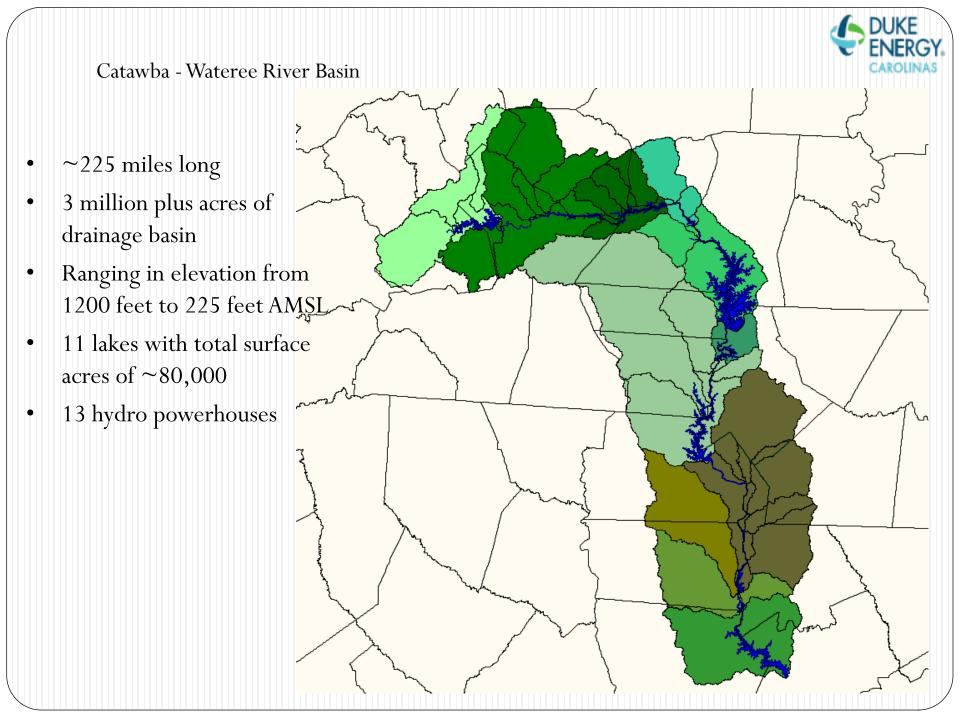
September 27, 2013

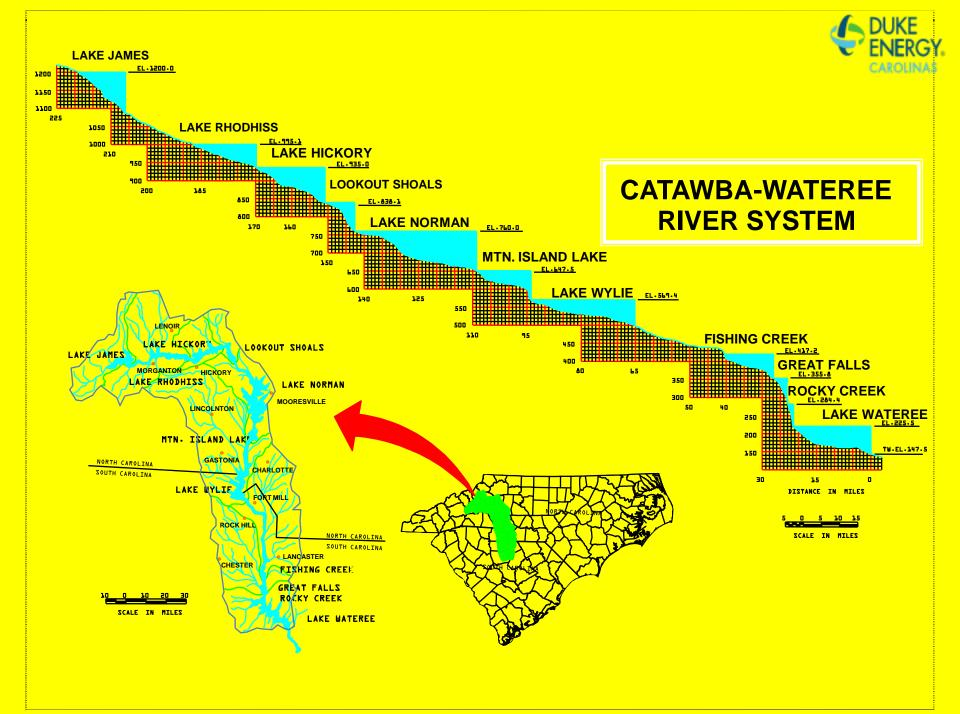
George A. Galleher, P.E. Consulting Engineer Duke Energy Carolinas, LLC Hydro Fleet Operations

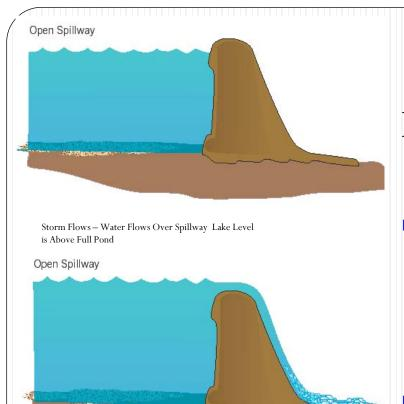
Hurricanes and Tropical Storms











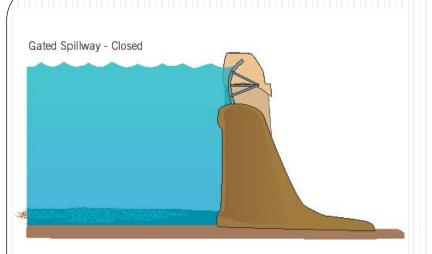
Different Kinds of Dams NERGY

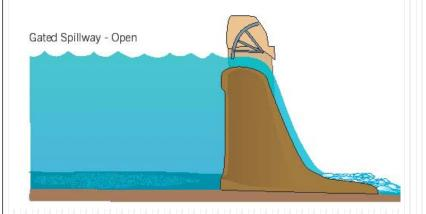
Lakes with Ungated Spillways (Overflow Spillways):

- When the lake reaches full pond and there is more river flow coming into the lake than can be passed through the powerhouse, the lake level rises above the crest of the spillway and flows over the top.
- The lake level will be higher than full pond



- for the remainder of the event.
- The extra flow passes over the spillway. The storm runoff determines the maximum lake level during the event.





Different Kinds of Dams NERGY

Lakes with Gated Spillways:

 When the lake approaches full pond and there is more river flow coming into the lake than can be passed through the powerhouse, spillway gates are opened to pass the extra flow.






Lake Hickory

Lake James





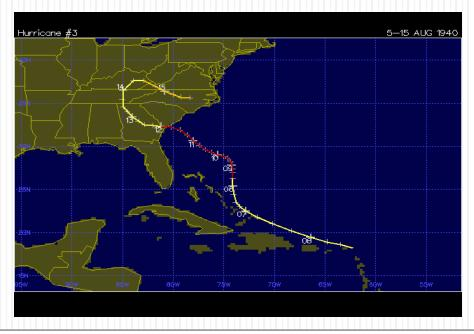
Lookout Shoals Lake



Brief History

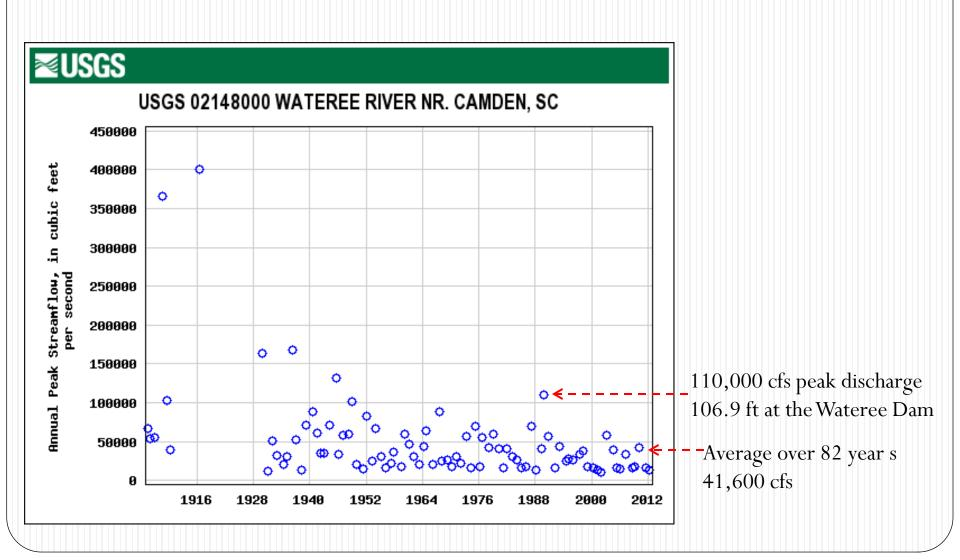
- 2004 Hurricanes: Charlie, Francis and Ivan
- 1989 Hurricane Hugo
- Un-named storm in August 1940

- 1940 Storm
 - Unnamed Category 1 Hurricane hit the South Carolina/Georgia coast sometime between Aug 11th and Aug 12th.
 - 15 inches of rain fell across the NC mountains.
 - \$13 million in damage Over 60 lives lost.



Wateree River near Camden, SC

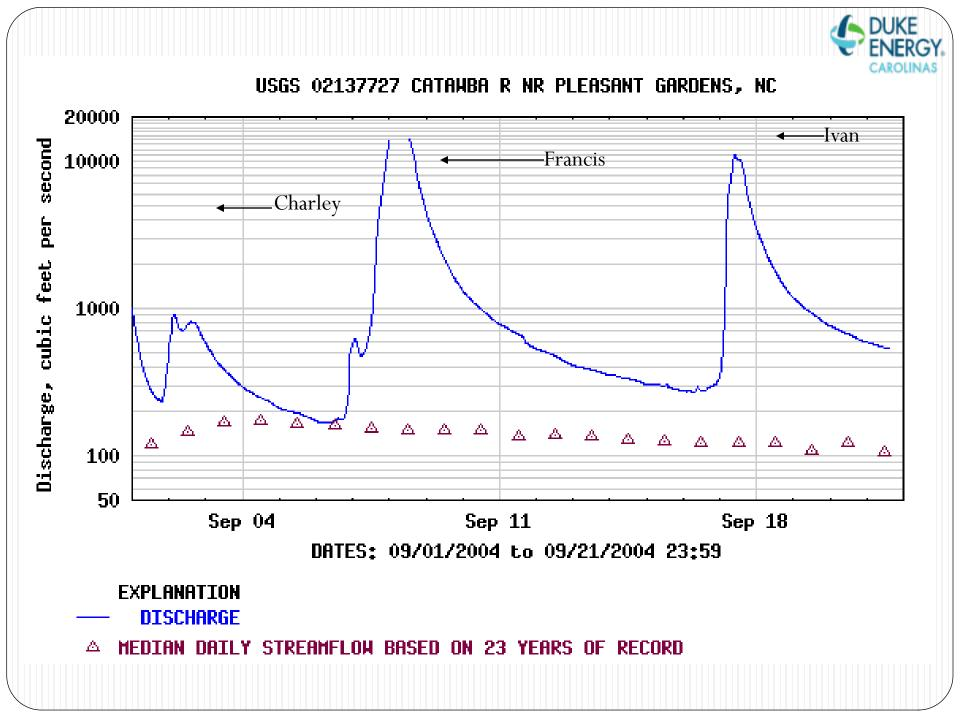


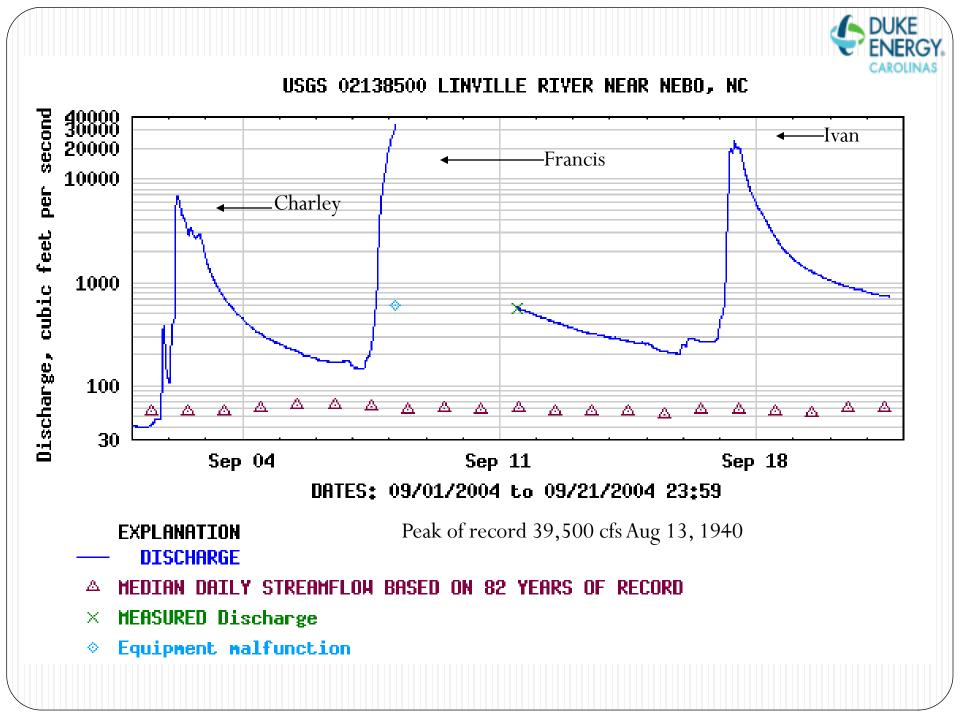




Managing floods: What is required?

- Tools computational, forecasts and lots of experience
- Vigilance attention to detail, having the "long view"
- Time using time, understanding what time can buy you, using all of your options
- What Duke Energy doesn't do in managing potential flooding events?
 - Manage single lakes, but we do manage the whole system.
 - Add to the total water volume over what would have been present without the dam being constructed

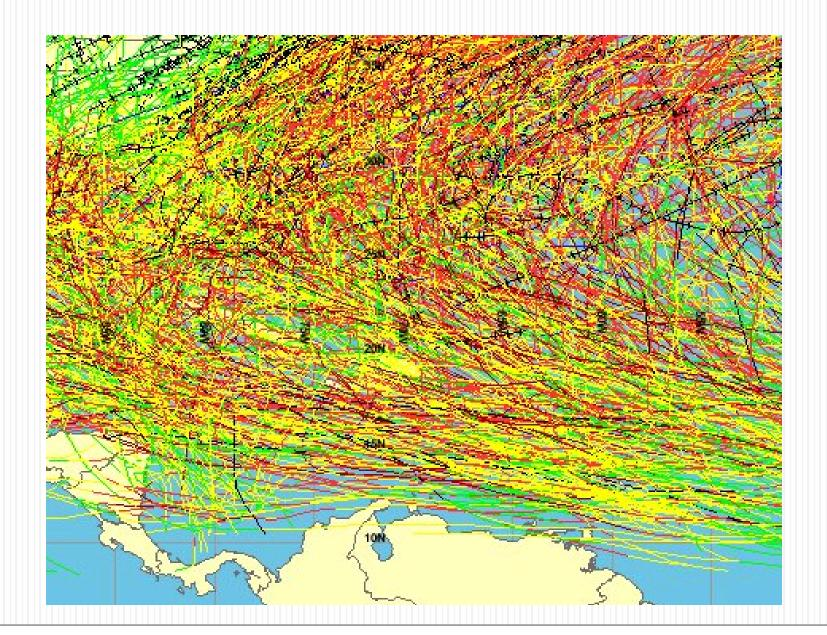




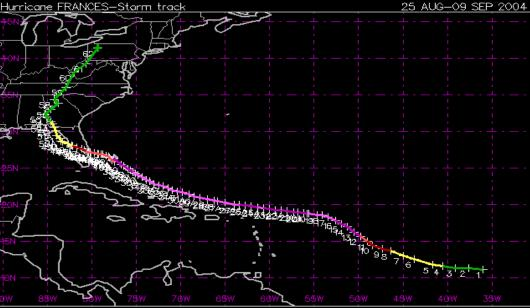
"Why can't you tell how high the lakes will get before the storm arrives?"

- How much is it going to rain?
- Will it rain the same everywhere?
- How fast will it rain?
- How wet is the ground?
- How long will it take for the water to reach the river?
- Now, explain these answers for each of the 3,000,000+ acres in the drainage basin.....
- The high water impacts cannot be realistically estimated until the rain has finished and stream levels are no longer rising.

Which way is the storm coming?







Here is a projection on a Saturday of what Hurricane Francis was going to do by Tuesday.

In reality, by Tuesday afternoon, the storm had taken a hard right turn and was pounding western NC with rainfalls that produced up to 17" totals.

Drawdowns and Drawbacks

- Would it be possible to draw down the reservoirs to handle the "expected" rainfall from a hurricane?
- What would be the downstream effects?
- What will happen if the "expected" hurricane doesn't bring rains to our area?
- What happens after that if it doesn't rain much for the next several weeks or months?

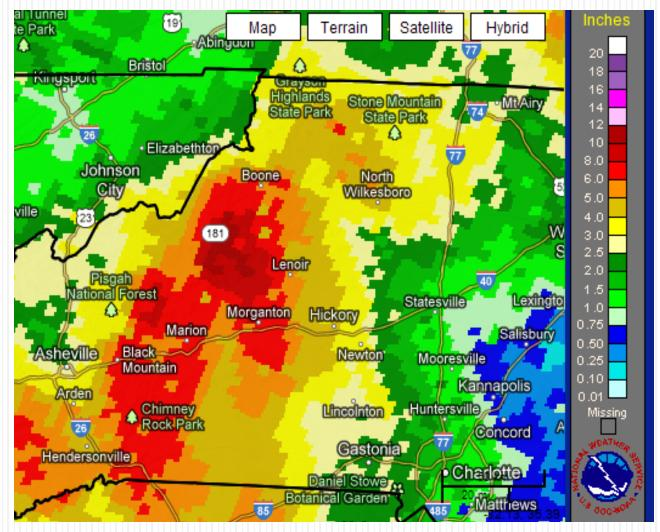
Objective of High Water Event Management

- Operate hydro generating units and floodgates in a manner that will minimize the impacts upstream, downstream and on the lakes.
- Develop a staged preparation strategy to increase preparedness as confidence in the storm path strengthens. (Duke Energy lakes were actually pulled down in preparation for Hurricanes Bonnie and Charley forecasted earlier in 2004... both of which produced much less than expected rainfall in our service area over the Catawba-Wateree River Basin)
- Do not overreact and leave the lakes too low in the event that the path changes and our service territory is not affected. (*Hurricane Floyd was predicted to come right across our service area. In the Piedmont, we received zero rainfall from the event while areas in the eastern part of the state received 15 to 20 inches and more in a 30 hour period.*)
- Communications, communications, communications

In summary:

- Hydro operations are dynamic
- Weather is important to our operations (along with customer demand, etc.)
- Streamflow is made up of two key components:
 - direct runoff from rainfall events and,
 - base flow from groundwater
- Hydrographs from rainfall are impacted by many different factors including when, where, how fast and how long it rains
- Oh and by the way Not all significant rainfall is developed from tropical storms.

NWS Radar Summary of the precipitation that fell over the 5 - Day Period May 4 - May 9, 2013. The principle rainfall occurred May 4-6, 2013. Just under 12 inches in places.





"As you can see, ladies and gentlemen, the available data clearly suggest six more weeks of winter."