

**MAP 14** 

Craven County



## Craven County, North Carolina Community Facilities

#### Legend

/ Major Roads

/ Waterlines

#### **Participating Municipalities**

Vanceboro

Dover

Cove City



County Administration Building

CarolinaEast Medical Center

Sheriff's Department

Public Schools

Fire Stations

#### **County Owned & Operated Parks**

1. Spring Garden Landing

2. Cowpen Landing

3. Creekside Park

4. Rocky Run Park

5. Brice's Creek Canoe Trail

6. West Craven Park (undeveloped)

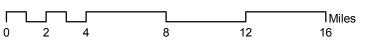
7. Cove City Park (undeveloped)

8. Harlowe Community Park

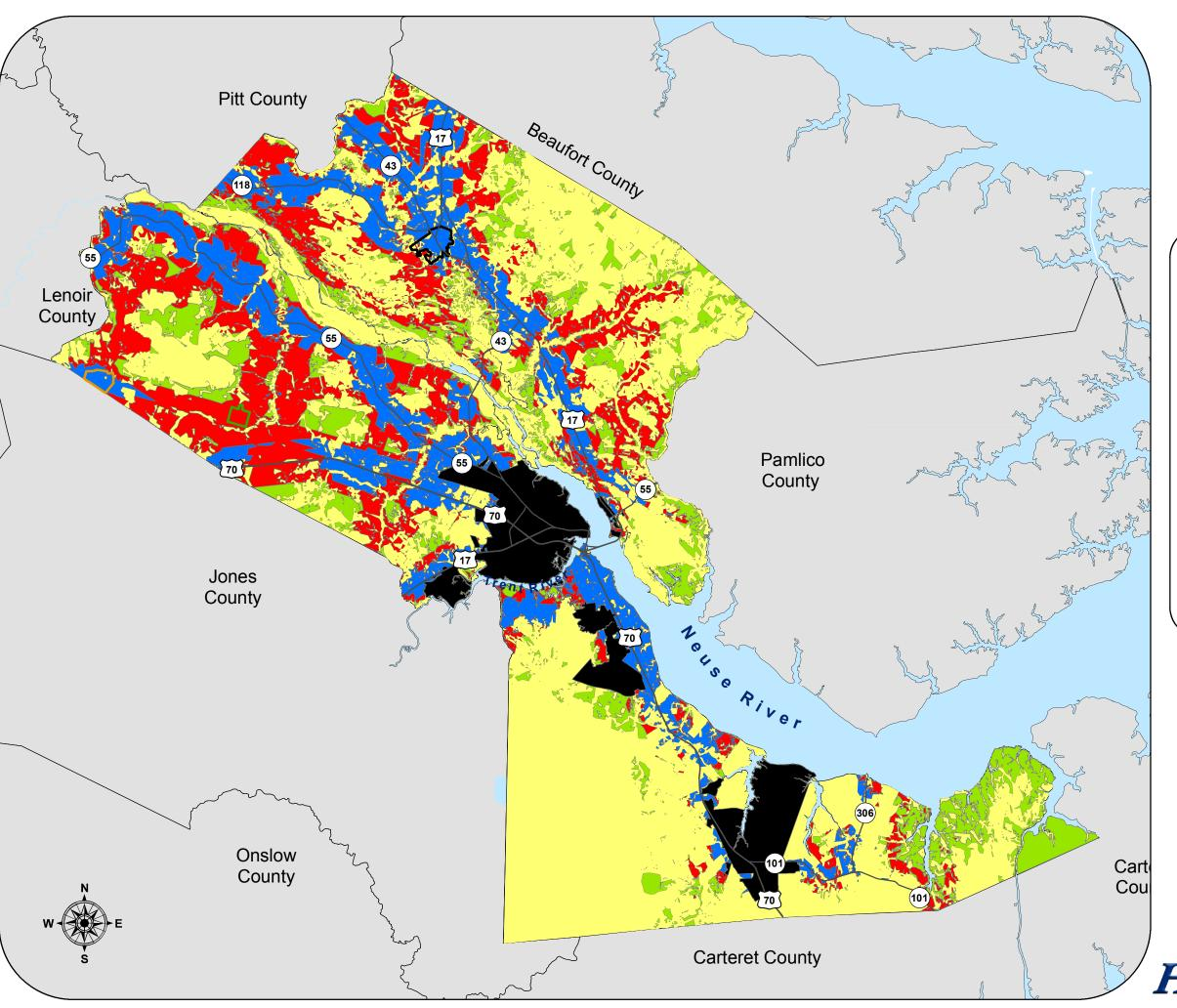
9. Latham-Whitehurst Park

The preparation of this map was financed in part through a grant provided by the North Carolina Coastal Management Program, through funds provided by the Coastal Zone Management Act of 1972, as amended, which is administered by the Office of Ocean and Coastal Resource Management, National Oceanic and Atmospheric Administration.

#### 1 inch = 5 miles









# Craven County, North Carolina *Land Suitability Analysis*

## Legend

/ Major Roads

Non-Participating Planning Jurisdictions

### **Participating Municipalities**

Vanceboro

Cove City

**D**over

#### **Suitability for Urban Development**

Least Suitability

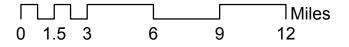
Low Suitability

Moderate Suitability

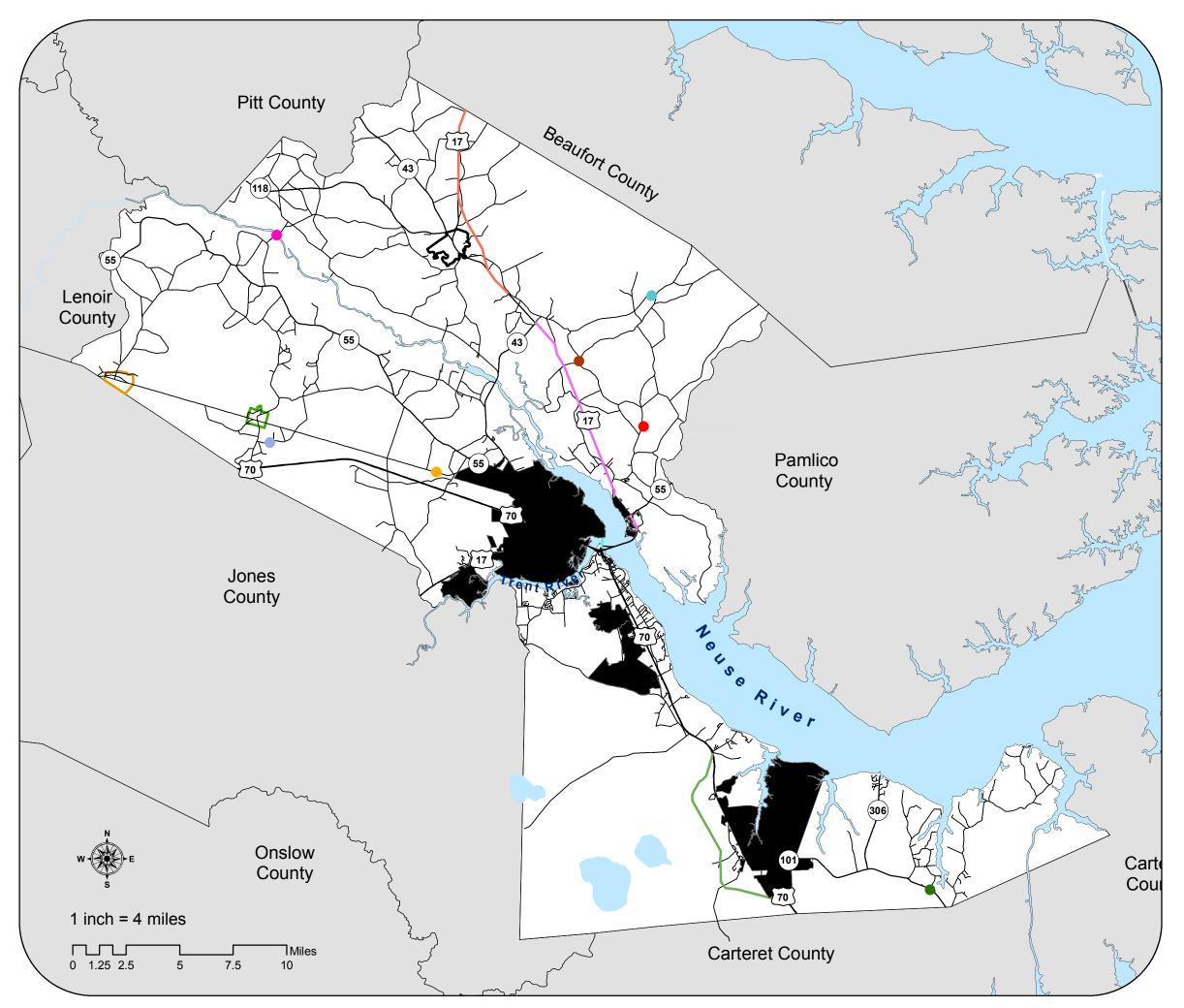
High Suitability

The preparation of this map was financed in part through a grant provided by the North Carolina Coastal Management Program, through funds provided by the Coastal Zone Management Act of 1972, as amended, which is administered by the Office of Ocean and Coastal Resource Management, National Oceanic and Atmospheric Administration.

1 inch = 4 miles







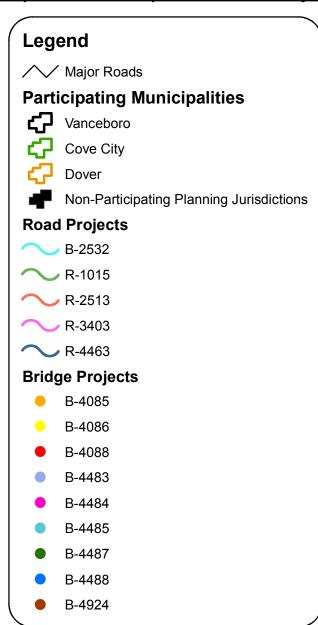
MAP 16

Craven County



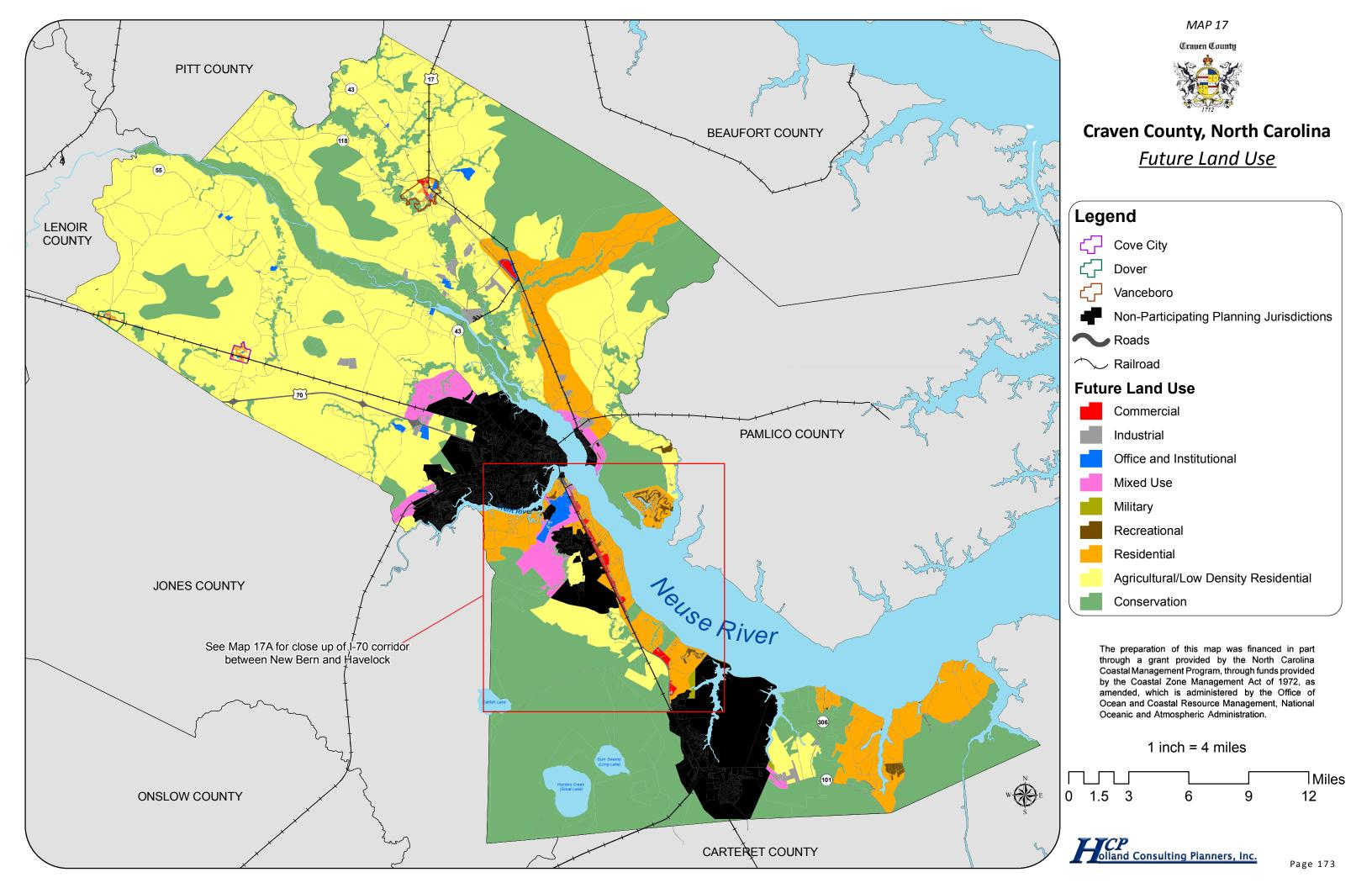
## 

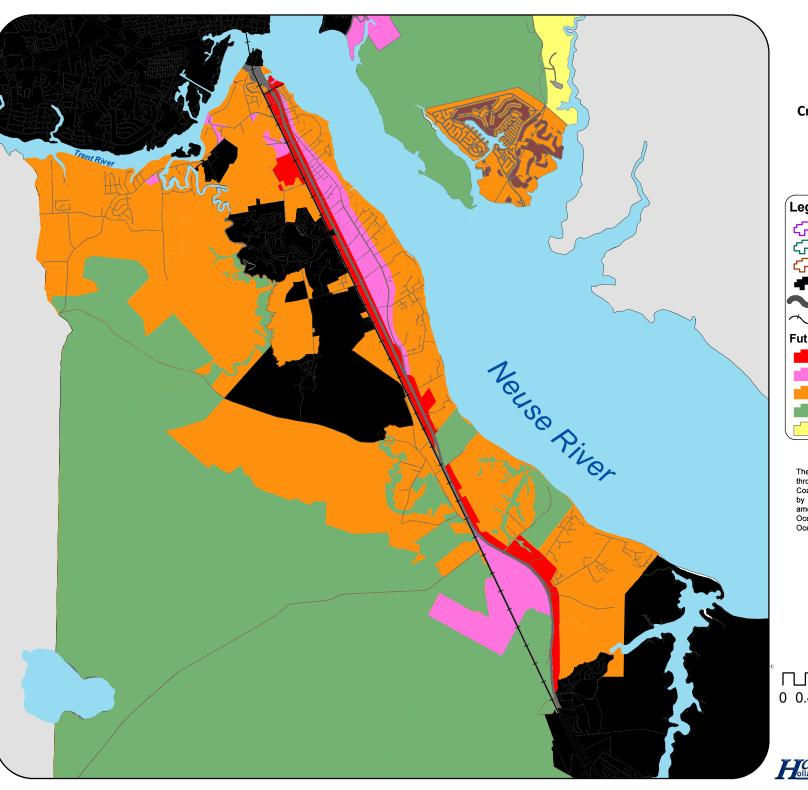
#### <u>Transportation Improvement Projects</u>



The preparation of this map was financed in part through a grant provided by the North Carolina Coastal Management Program, through funds provided by the Coastal Zone Management Act of 1972, as amended, which is administered by the Office of Ocean and Coastal Resource Management, National Oceanic and Atmospheric Administration.









## Craven County, North Carolina <u>Future Land Use</u>



The preparation of this map was financed in part through a grant provided by the North Carolina Coastal Management Program, through funds provided by the Coastal Zone Management Act of 1972, as amended, which is administered by the Office of Ocean and Coastal Resource Management, National Oceanic and Atmospheric Administration.

Agriculture/ Low Density Residential

