



Updates to the Sedimentation Pollution Control Program

Erosion & Sediment Control Workshop

December 6, 2023

Division of Energy, Mineral and Land Resources

Julie Coco, PE State Sedimentation Program Engineer

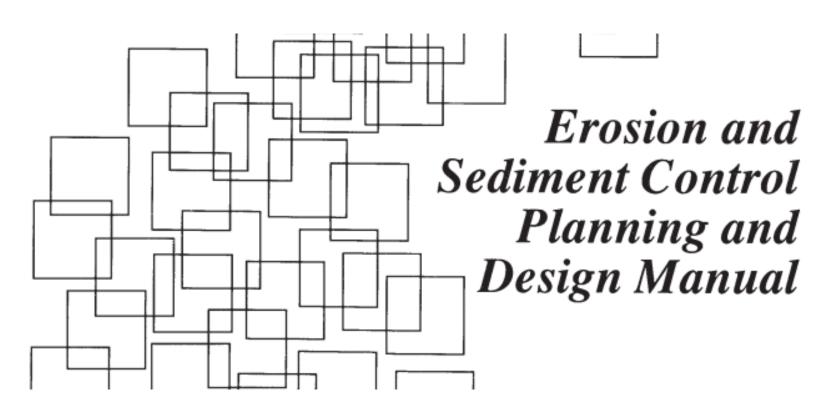


Sedimentation Pollution Control Program Updates

- Erosion & Sediment Control Planning and Design Manual
- American Rescue Plan Act of 2021 -Coronavirus State & Local Fiscal Recovery Funds
- AccessDEQ



Sedimentation Pollution Control Program Updates







Erosion and Sediment Control Planning and Design Manual

SITE	CONSTRUCTION SEQUENCE SCHEDULE	6.01.1
PREPARATION	LAND GRADING	6.02.1
	SURFACE ROUGHENING	6.03.1
	TOPSOILING	6.04.1
	TREE PROTECTION	6.05.1
	TEMPORARY GRAVEL CONSTRUCTION ENTRANCE/EXIT	6.06.1
SURFACE	TEMPORARY SEEDING	6.10.1
STABILIZATION	PERMANENT SEEDING	6.11.1
	SODDING	6.12.1
	TREES, SHRUBS, VINES, AND GROUND COVERS	6.13.1
	MULCHING	6.14.1
	RIPRAP	6.15.1
	VEGETATIVE DUNE STABILIZATION	6.16.1
	ROLLED EROSION CONTROLLED PRODUCTS	6.17.1
	COMPOST BLANKETS	6.18.1
RUNOFF CONTROL	TEMPORARY DIVERSIONS	6.20.1
MEASURES	PERMANENT DIVERSIONS	6.21.1
	DIVERSION DIKE	6.22.1
	(Perimeter Protection)	
	RIGHT-OF-WAY DIVERSION	6.23.1
	(Water Bars) RIPARIAN AREA SEEDING	6.24.1
	RIPARIAN AREA SEEDING	0.24.1

Eleven Practice Standards from Chapter 6 edited by the Commission Technical Committee to date







12-member committee made up of design engineer, contractors, forester, consultant, local government representative, researcher, others





Funds are allocated for:

Public health emergency response

Revenue loss from government services or postponed upgrades

PO water & sewer infrastructure upgrades (stormwater included)

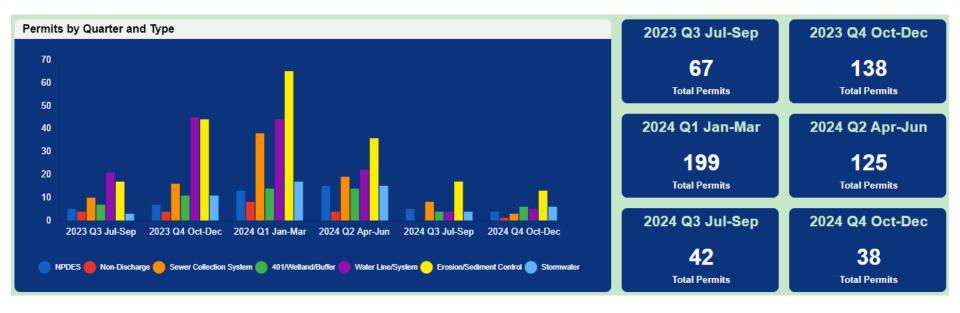


Orchestrators

- DEQ's Division of Water Infrastructure &
 State Water Infrastructure Authority
- OSBM's NC Pandemic Recovery Office (NCPRO)
- DEQ's Office of Continuous Improvement (OCI) assist with resource allocation and information management
- DEQ's Division of Energy, Mineral and Land Resources hiring dedicated ARPA-funded staff for plan reviews, training and consulting



Anticipated permits by type, count and timeline



Based on a 95.4% response rate

Data current as of 12/1/23



				1
Did Survey?	Project Number	▼ Project Name		
TRUE	SRP-D-ARP-0226	Water Line Re	placement	
TRUE	VUR-D-ARP-0002	Leatherwood S	torage Tank Replacement	
TRUE		WW Treatmen	t Plan Upgrade ARPA	
	VUR-W-ARP-0066			
TRUE		Water Distribu	tion Core System Replaceme	
	SRP-D-ARP-0020			
				can Rescue Plan Act) Funded? *
TRUE		SW Angier Dra		
	ODD OM ADD 0000		Yes	
	SRP-SW-ARP-0006			
			ADDA Destant Name t	
TRUE	SRP-W-ARP-0019	WWTP Cap U	ARPA Project Name *	
TRUE	AIA-D-ARP-0046	Water AIA - A		I a a a a a a a a a a a a a a a a a a a
			Rocky Mount Water Line Rep	lacement
TRUE	AIA-W-ARP-0045	Wastewater Al		
TRUE	SRP-D-ARP-0349	Drinking Wate		
TRUE	AIA-W-ARP-0052	Eval of State C	ARPA Project Number *	
TRUE	AIA-D-ARP-0080	Water Systems		
			SRP-D-ARP-0226	

Provide ARPA-funded project name & number on applications





ARPA Permit Application Timeline Estimate

No Permit(s) Required	
Check this box if your project rest of the form below	t does not require a permit, otherwise please complete the
Check All Permit Typ	es That Apply
Division of Water Resources	s
NPDES Permit (includes	Authorization to Construct [ATC])
Non-Discharge Permit (ii	ncludes Authorization to Construct [ATC])
	Permit (includes variance requests)
401/Wetland/Buffer Cer	tification/Permit/Authorization
Water Line/System Pern	it
DEMLR Permits	
Erosion/Sediment Contr	ol Permit
Stormwater Permit	
Send me a copy of my respo	nses
Out well	
Submit	

Local Governments:

Please complete the survey!



AccessDEQ Digital Hub

deq.nc.gov/accessdeq

New Online Permitting System!



Part of the DEQ's Permitting Transformation Program



Components of the Online Permitting System

ONLINE PORTAL + DATABASE

for intake, processing, tracking, reports, compliance and communications



NCDEQ Divisions



























Capabilities for the Sedimentation Pollution Control Program

 Application and Plan intake, including authorizations & fees

Portal accepts applications for all regional offices

Plan reviews

Standard Reviews and Express Reviews

- Inspections & Compliance
- Complaints



Portal Terminology

- Permit plan approval
- New Location Request DEQ-wide general term referring to a facility, site, outfall, etc. at a specific location that is related to a permit, certificate, plan approval, etc.
- Responsible Official individual who has (signature)
 authority to act on behalf of a new Location/Project Site
- **Preparer** individual with access to the Location to prepare applications on behalf of the Responsible Official or his/her delegate



Check if this project is ARPA-funded	
Attach a copy of the Letter of Intent to Fund	

FINANCIAL RESPONSIBILITY/OWNERSHIP FORM SEDIMENTATION POLLUTION CONTROL ACT

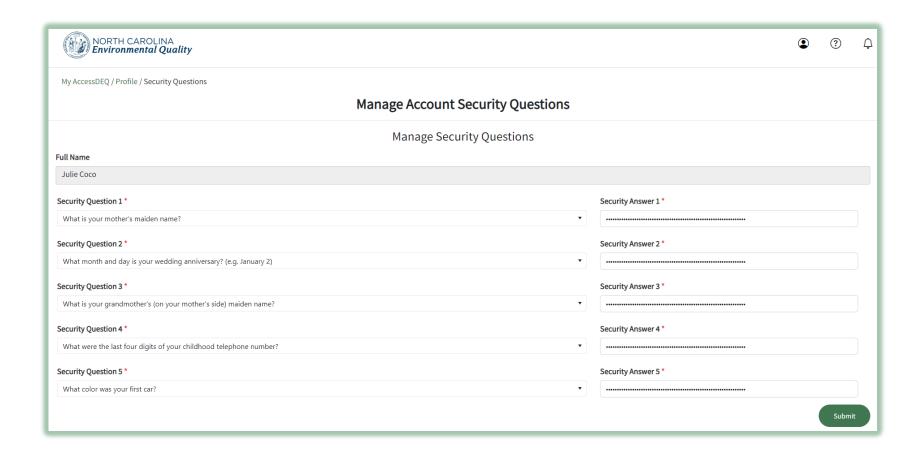
No person may initiate any land-disturbing activity on one or more acres as covered by the Act, including any activity under a common plan of development of this size as covered by the NCG01 permit, before this form and an acceptable erosion and sedimentation control plan have been completed and approved by the Land Quality Section, N.C. Department of Environmental Quality. Submit the completed form to the appropriate Regional Office. (Please type or print and, if the question is not applicable or the e-mail address or phone number is unavailable, place N/A in the blank.)

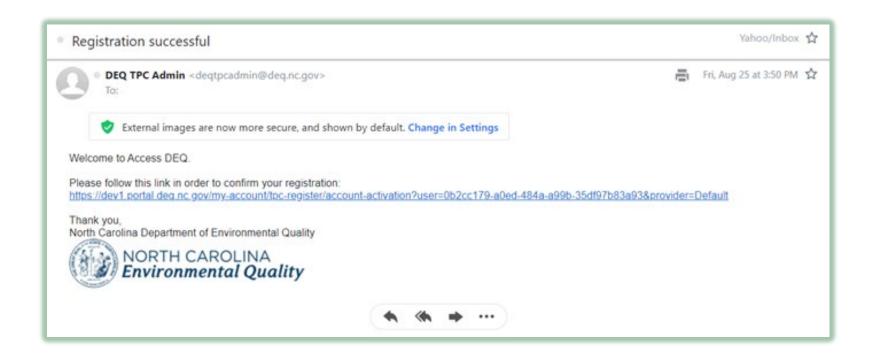
Part A.

1.	Project Name					
	*If this project involves America Number (e.g., SRP-D-ARP-012 Division of Water Infrastructure	1) below				
2.	Location of land-disturbing activity: Co	ounty		_ City or Townsh	ip	
	Highway/Street	Latitu	Ide(decimal degrees)	Longitud	e(decimal degrees)	
3.	Approximate date land-disturbing activ	ity will c	ommence:			
4.	Purpose of development (residential, o	ommer	cial, industrial, in	stitutional, etc.):_		
5.	Total acreage disturbed or uncovered	(includir	ng off-site borrow	and waste areas):	
6.	Amount of fee enclosed: \$_ up to the next acre) is assessed witho Checks should be addressed to NCDI	ut a ceil				
7.	Has an erosion and sediment control p	lan bee	n filed? Yes □	Enclosed	No □	
8.	Person to contact should erosion and s	sedimen	t control issues a	arise during land-	disturbing activi	ty:
	Name		E-mail Addres	ss		
	Phone: Office#		Mobile#			
9.	Landowner(s) of Record (attach accord	npanied	page to list addit	tional owners):		
	Name		Phone: Office	e#	Mobile #	
	Current Mailing Address		Current Street	t Address		
	City State	Zip	City	State		Zip
10.	Deed Book NoPag	je No		Provide a copy of	the most curre	nt deed.

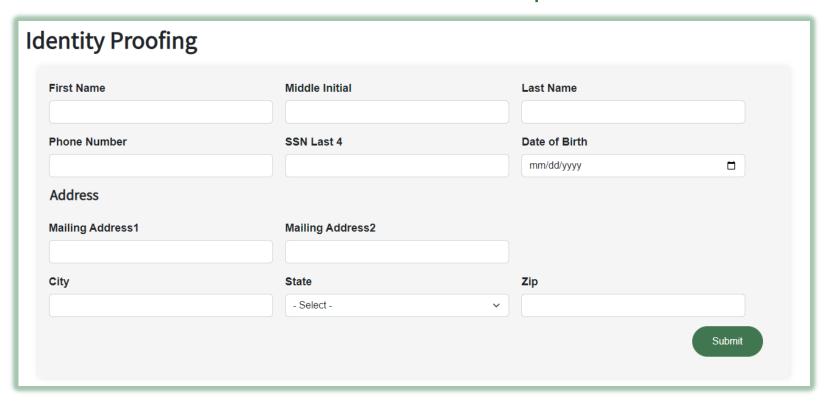
Ancient Paper Application

NORTH CAROL Environmental	_INA I Quality
Register	
	Registration
	First name
	Lestanes
	Last name
	Email
	Password
	Repeat password
	Register
	Already registered? <u>Log in</u>

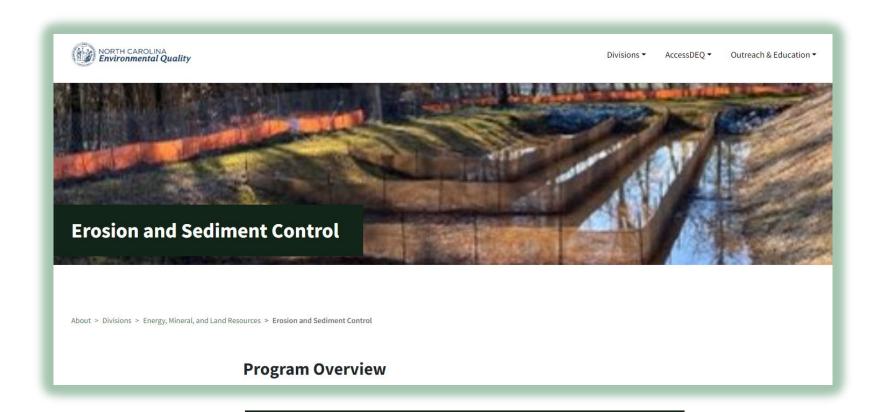




Replaces the notarial act



Erosion & Sediment Control Program Home Page



New Online Erosion and Sediment Control Application

The Erosion and Sediment Control Application is now available online, <u>learn how to apply online here</u>.

More information about the AccessDEQ digital hub can be found <u>here</u>.

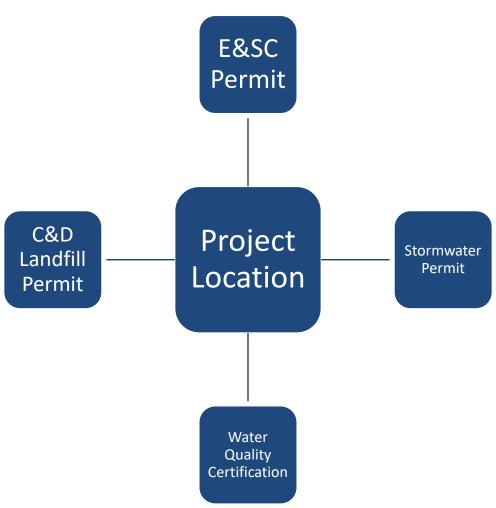


Sedimentation Pollution Control Program Application Intake & Plan Review Process



Status Bar

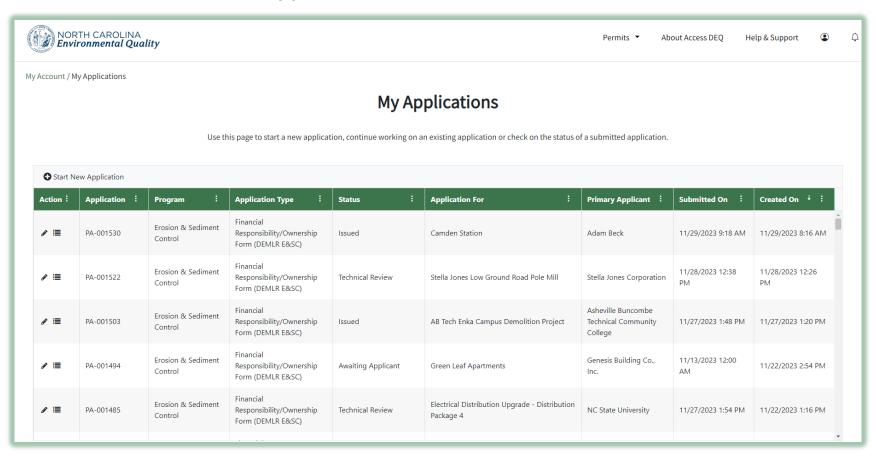
Central Concept



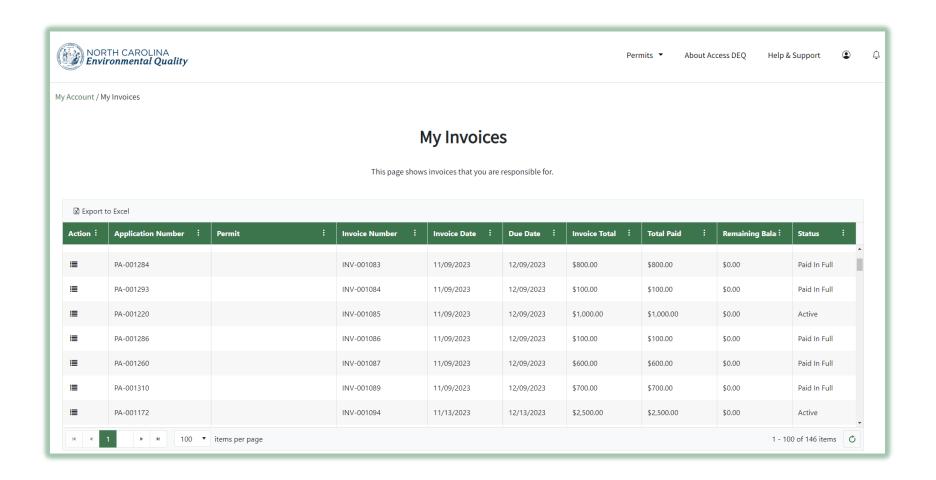


Portal

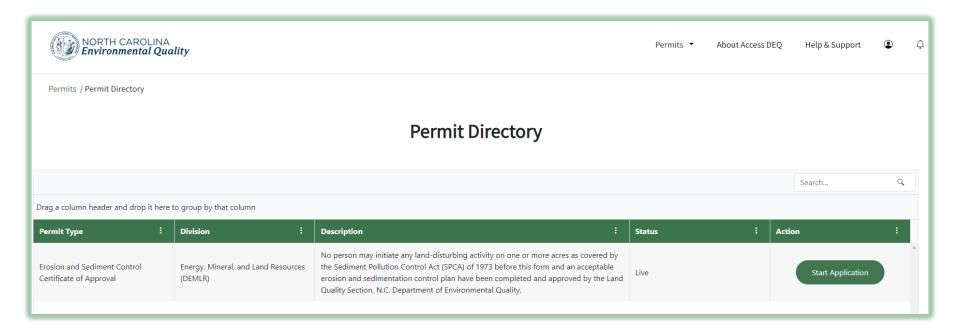
Application numbers in addition to Permit Numbers



Portal



Portal



Portal - Complaints

inymous" toggle on the form. Infor sclosed to third parties by an auth	plaints about an environmental concern. In order to remain rmation entered via this form is subject to the North Carolina
e anonymous suggestions or comp nymous" toggle on the form. Infor sclosed to third parties by an auth this Access DEQ portal. If the progr	plaints about an environmental concern. In order to remain rmation entered via this form is subject to the North Carolina
e appropriate personnet.	ram is not yet live in Access DEQ, we will pass complaints alon
2 Location	3 Complaint Details
Follow-Up Requested?	and the second s
Complainant Last Name *	•
Complainant City *	
Complainant Zip Code *	
Complainant Phone	
	Follow-up once we have investigat Follow-Up Requested? Complainant Last Name Complainant City * Complainant Zip Code *

Benefits of Electronic Plan Submittals

- Streamlined permitting process
- 24/7 access to the status of your permits
- More ways to pay with convenient online payment options
- Future integration of online application with the e-NOI



Questions?

Please Remember to Complete the End of Workshop Evaluation



https://bit.ly/2023EscEval





