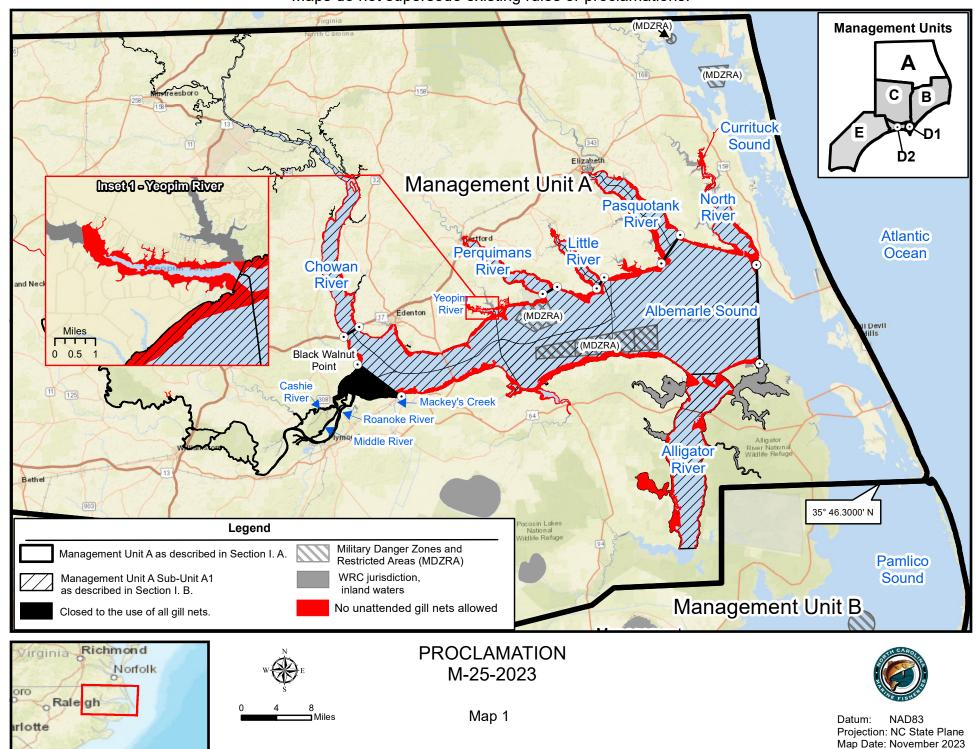
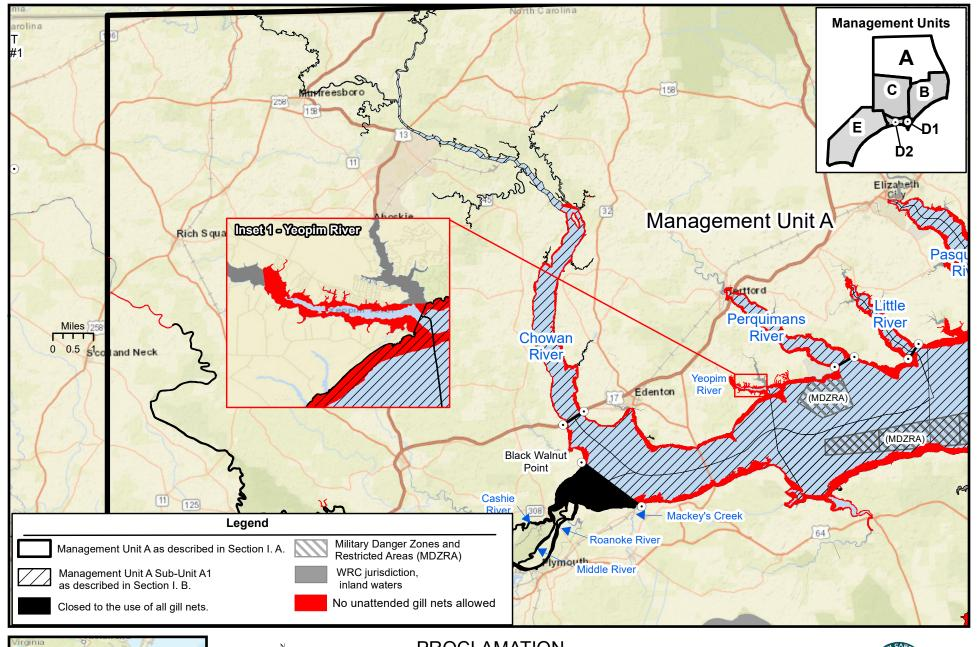
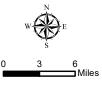
Maps are provided for illustrative purposes to assist the public. Maps do not supersede existing rules or proclamations.



Maps are provided for illustrative purposes to assist the public. Maps do not supersede existing rules or proclamations.





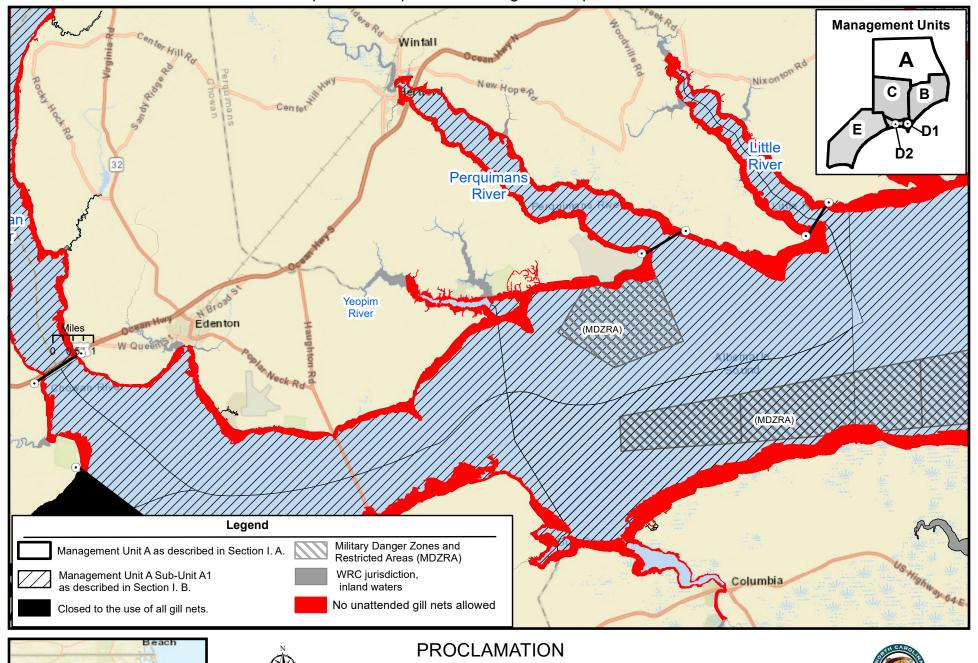


PROCLAMATION M-25-2023





Datum: NAD83 Projection: NC State Plane Map Date: November 2023 Maps are provided for illustrative purposes to assist the public. Maps do not supersede existing rules or proclamations.







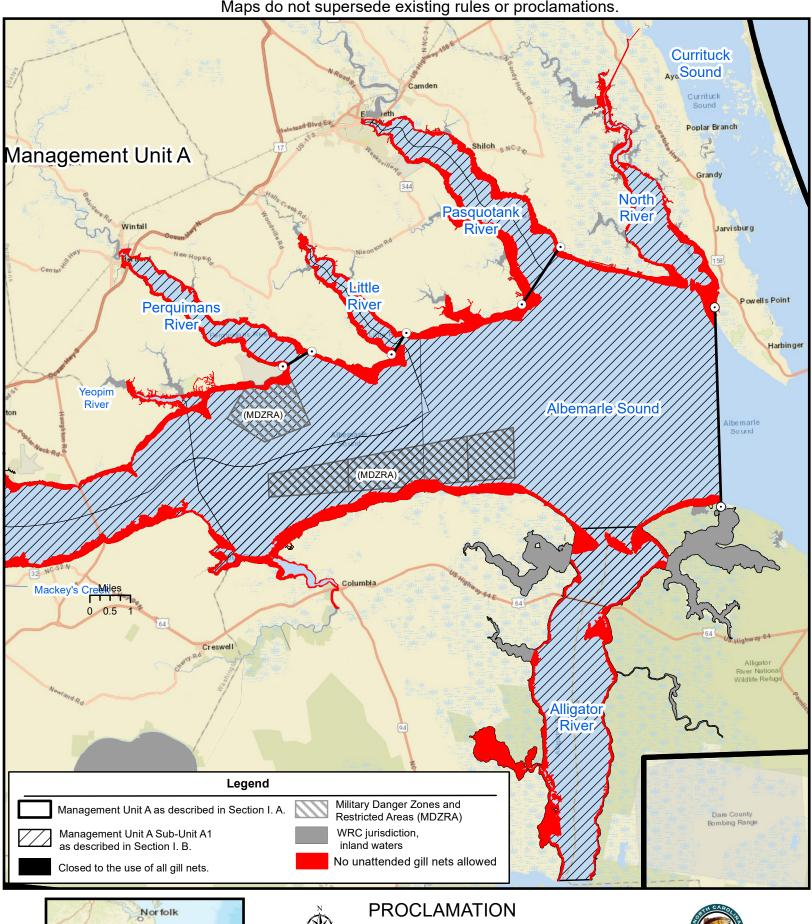
M-25-2023

Map 3



Datum: NAD83 Projection: NC State Plane Map Date: November 2023 Maps are provided for illustrative purposes to assist the public.

Maps do not supersede existing rules or proclamations.









Datum: NAD83 Projection: NC State Plane Map Date: November 2023