Maps are provided for illustrative purposes to assist the public. Maps do not supersede existing rules or proclamations. White Oak River Swansboro Highway 24 West Channel-Cedar Point Island Channel Emerald Isle ".. between the Highway 58 Bridge and Bogue Bear Inlet Channel." Bogue Inlet Background imagery is from Word Street Map.

## Areas Open To Crab Potting By II., V.-IX. Indicated By Hatching

These maps may not include all areas open to pots and areas closed to pots in the crab spawning sanctuaries. Please see General Information E. and F. for more details.

Miles
0 0.5 1

Datum: NAD83 Projection: NC State Plane Map Date: May 2024

#### PROCLAMATION PT-2-2024



Map 1





Maps do not supersede existing rules or proclamations. White Oak River Swansbord VI. E. **Fosters** Bay Queens Creek VI. G. Bear Creek VI. F. Saunders Creek Bear VI. H. Creek Muddy Creek **Bogue** Inlet State Park Bear Island VI. D. **Banks Channel** Bear Inlet Military Danger Zones and Restricted Areas VI. G. Brown Island Bear Creek Military Danger Zones and Restricted Areas Military Danger Zones and Restricted Areas Background imagery is from Word Street Map.

Maps are provided for illustrative purposes to assist the public.

## Areas Open To Crab Potting By II., V.-IX. Indicated By Hatching

These maps may not include all areas open to pots and areas closed to pots in the crab spawning sanctuaries. Please see General Information E. and F. for more details.

Miles
0 0.5 1

Datum: NAD83 Projection: NC State Plane Map Date: May 2024

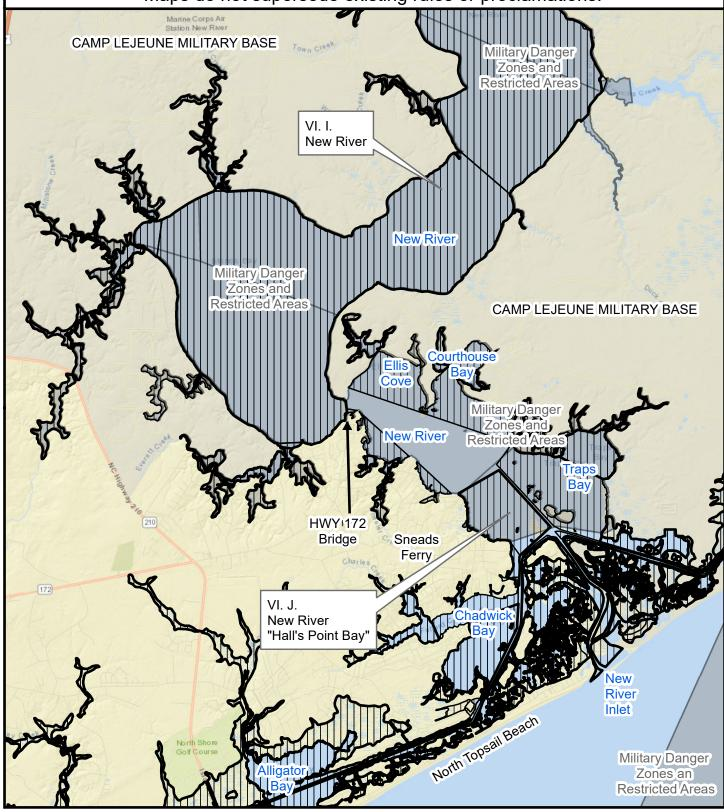
### PROCLAMATION PT-2-2024







Maps are provided for illustrative purposes to assist the public. Maps do not supersede existing rules or proclamations.



Background imagery is from Word Street Map.

## Areas Open To Crab Potting By II., V.-IX. Indicated By Hatching

These maps may not include all areas open to pots and areas closed to pots in the crab spawning sanctuaries. Please see General Information E. and F. for more details.

Miles
0 0.5 1 2

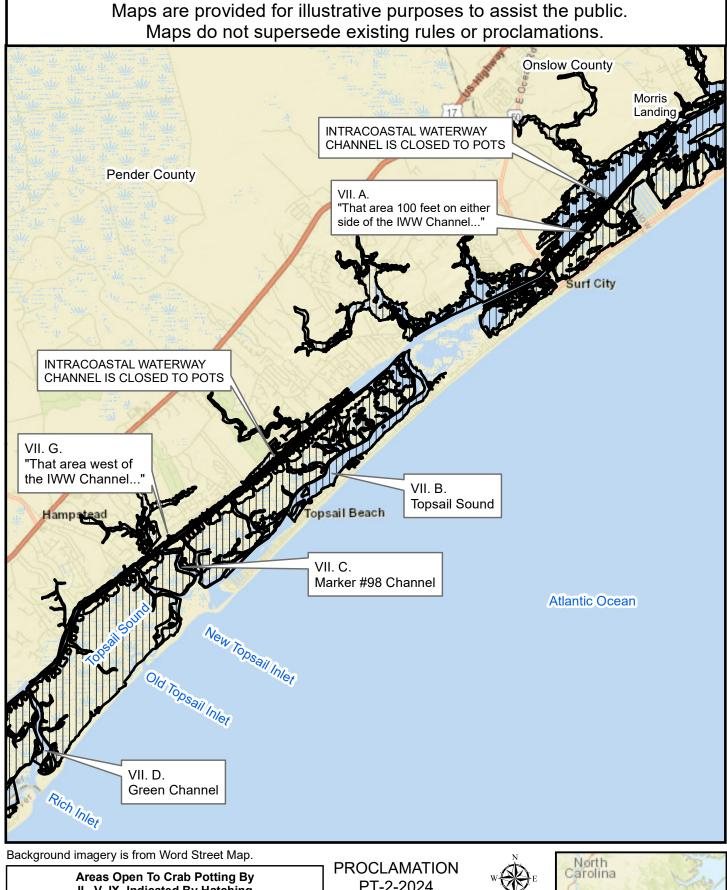
Datum: NAD83 Projection: NC State Plane Map Date: May 2024

### PROCLAMATION PT-2-2024









## II., V.-IX. Indicated By Hatching

These maps may not include all areas open to pots and areas closed to pots in the crab spawning sanctuaries. Please see General Information E. and F. for more details.

Miles

Datum: NAD83 Projection: NC State Plane Map Date: May 2024

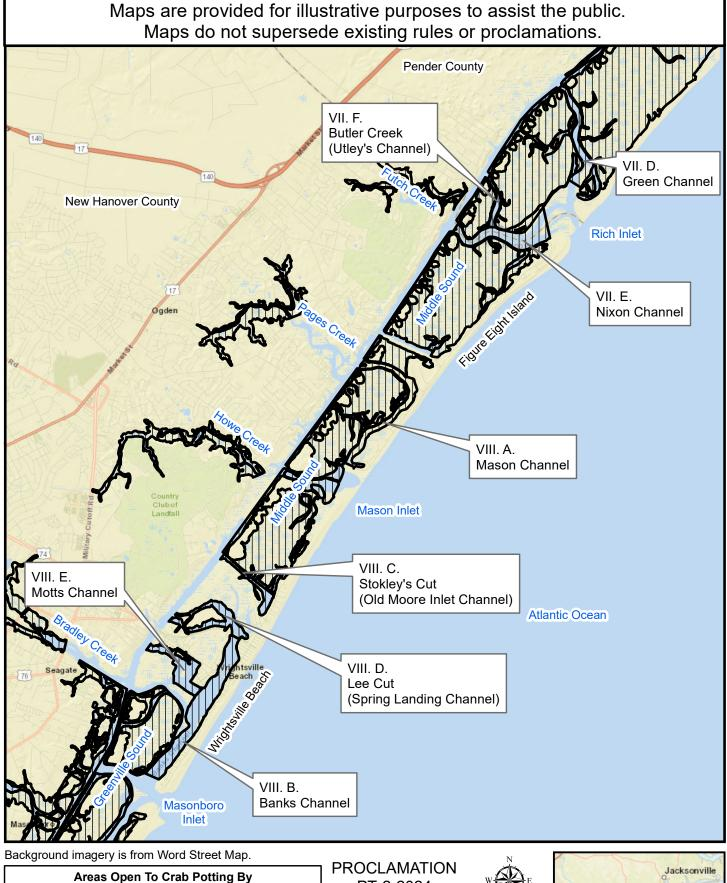
## PT-2-2024











### II., V.-IX. Indicated By Hatching

These maps may not include all areas open to pots and areas closed to pots in the crab spawning sanctuaries. Please see General Information E. and F. for more details.

Miles

Datum: NAD83 Projection: NC State Plane Map Date: May 2024

## PT-2-2024







Maps are provided for illustrative purposes to assist the public. Maps do not supersede existing rules or proclamations. New Hanover County VIII. G. Danger Carolina Beach Zones **Boat Basin** Sunny Point and Military Ocean Terminal Kure Beach Brunswick VIII. F. County Cape Fear River Fort Fisher State Recreation Area Southport **Atlantic Ocean** IX. A. Cape Fear Elizabeth River River **Entrance** 

Background imagery is from Word Street Map.

## Areas Open To Crab Potting By II., V.-IX. Indicated By Hatching

These maps may not include all areas open to pots and areas closed to pots in the crab spawning sanctuaries. Please see General Information E. and F. for more details.

Miles
0 1 2

Datum: NAD83 Projection: NC State Plane Map Date: May 2024

### PROCLAMATION PT-2-2024







Maps are provided for illustrative purposes to assist the public. Maps do not supersede existing rules or proclamations. Supply IX.B. Folly Eastern Channel -River Montgomery Slough Shallotte River Inlet Holden Beach Holden Beach Colonial Beach **Atlantic Ocean** Background imagery is from Word Street Map.

#### Areas Open To Crab Potting By II., V.-IX. Indicated By Hatching

These maps may not include all areas open to pots and areas closed to pots in the crab spawning sanctuaries. Please see General Information E. and F. for more details.

Miles 0

Datum: NAD83 Projection: NC State Plane Map Date: May 2024

### **PROCLAMATION** PT-2-2024







Map 7

# Maps are provided for illustrative purposes to assist the public. Maps do not supersede existing rules or proclamations. Channel I/ Rd SW hingle tree Swamp **Brunswick County** Calabash Creek Shady Forest Dr SW North Carolina Sunset Beach Main St IX. D. Jinks Creek South Carolina IX. E. **Bonaparte Creek**

Background imagery is from Word Street Map.

## Areas Open To Crab Potting By II., V.-IX. Indicated By Hatching

These maps may not include all areas open to pots and areas closed to pots in the crab spawning sanctuaries. Please see General Information E. and F. for more details.

Miles
0 0.5 1

Datum: NAD83 Projection: NC State Plane Map Date: May 2024

### PROCLAMATION PT-1-2024







