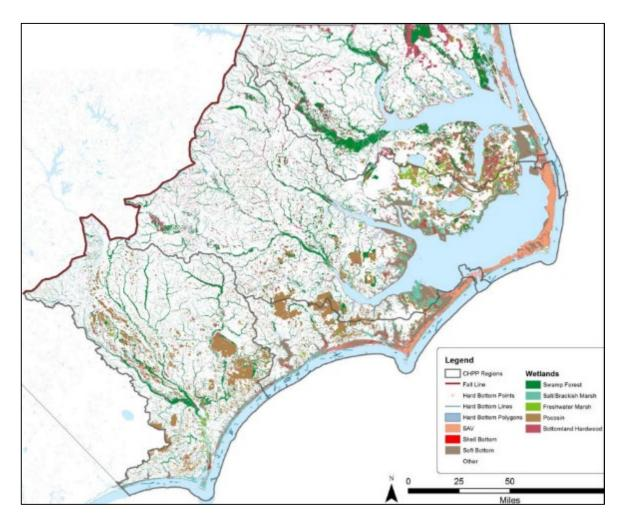
Coastal Wetland Mapping and Monitoring



Pre-survey Results



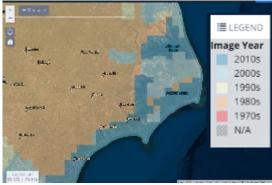
Coastal Wetland Mapping: Mapping Efforts

Question: Briefly list any efforts you or your organization are currently undertaking to map and/or monitor NC's coastal wetlands (estuarine and freshwater in the coastal plain).

NOAA C-CAP







Survey Respondents Mapping Efforts

- NC NERR Sampling
- PKS Aquarium & Teddy Roosevelt Natural Areas
- Trent River Watershed
- Natural Heritage Program Mapping
- Drones to Delineate Salt Marsh Upland Boundary (location unspecified)
- Marine Robotics and Remote Sensing Lab Using Drones, Satellite Imagery, and Deep Learning to Map Wetlands Along NC Coast



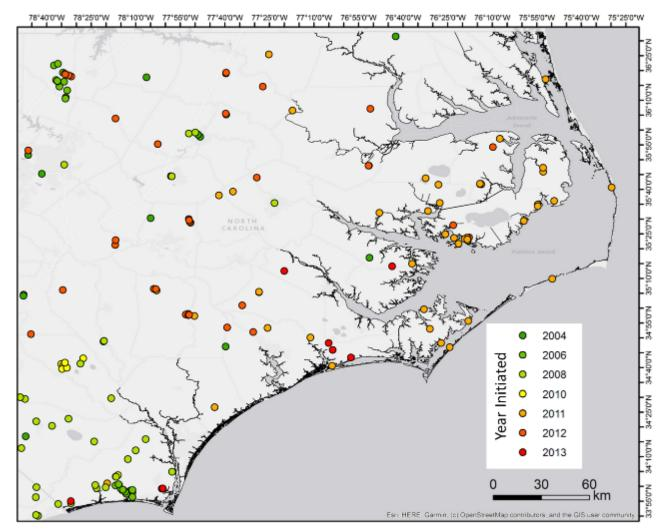
Coastal Wetland Mapping: Mapping Efforts

Question: Briefly list any efforts you or your organization are currently undertaking to map and/or monitor NC's coastal wetlands (estuarine and freshwater in the coastal plain).

Survey Responses: Lack of spatial specificity.



DWR Wetlands Monitoring Projects 2004-2015



Sampling Duration (yrs)	Number of Sites	Percentage of Sites
1	147	59%
2	27	11%
3	50	20%
4	10	4%
8	8	3%
10	6	2%



NC Sentinel Site Cooperative – Surface Elevation Tables



125 SETs in coastal North Carolina



NC Sentinel Site Cooperative – Surface Elevation Tables



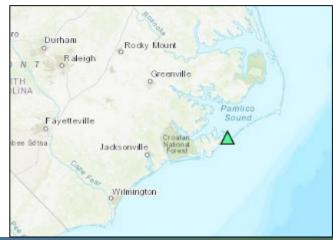
Estuarine Embayment Marsh



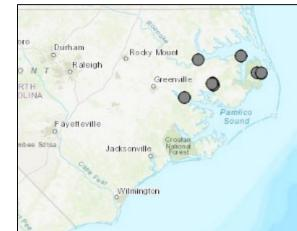
Estuarine Brackish Marsh



Non-tidal Brackish Marsh



Non-tidal Forests





Pre-Survey Results





Coastal Wetland Mapping: Barrier/Shortcomings & Solutions



Coastal Wetland Mapping: Barriers & Shortcomings

<u>Question</u>: Barriers or shortcomings to estuarine and freshwater wetland mapping include: *insufficient frequency, accuracy, funding, imagery resolution to differentiate habitat type, delineating edge, and identifying species*. Are there other barriers you are aware of?

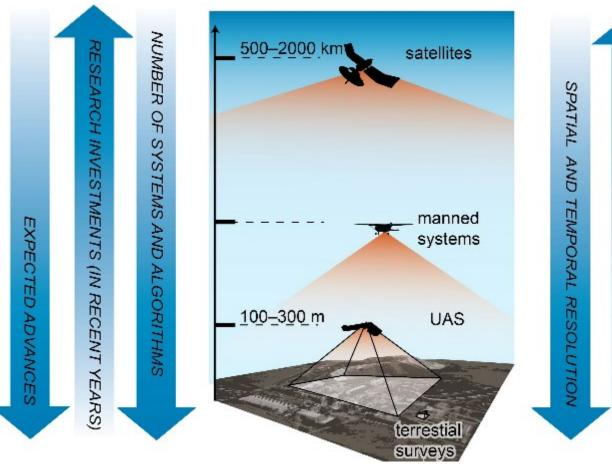
- Challenges remote sensing salinity
- Challenges remote sensing hydrological regime
- Impediments to remotely sensing soil thickness
- Impediments to mapping wetland function
- Accurate tide level information during image acquisition

- Insufficient field validation
- Lack of standard mapping protocol
- Insufficient DEQ staffing to conduct mapping and compile data
- Lack of centralized repository
- Insufficient collaboration between groups conducting mapping



Coastal Wetland Mapping: Barriers & Shortcomings Poll (Q1)

PATIAL COVERAGE



Please Select Your Top 3 Impediments to Coastal Wetland Mapping

Please Focus on Shortcomings that Hinder Effective Management of Coastal Wetlands



Jeziorska 2019

Coastal Wetland Mapping: Barriers & Shortcomings

Please select the three (3) greatest barriers to, or shortcomings of, estuarine and freshwater wetland mapping?

Choices	Results
Insufficient temporal resolution of remotely sensed data	10/52 (19%)
Insufficient spatial resolution of remotely sensed data	14/52 (27%)
Impediments to remotely sensing (salinity, hydrology, soil thickness, etc.)	10/52 (19%)
Impediments to inferring function	0/52 (0%)
Lack of standardized mapping protocol	13/52 (25%)
Lack of centralized data repository	10/52 (19%)
Limited collaboration	14/52 (27%)
Limited field validation	9/52 (17%)
Lack of funding (grant and legislative)	27/52 (52%)
No Answer	15/52 (29%)

Coastal Wetland Mapping: Overcoming Impediments


Question: Please list any recommendations you have to address the shortcomings of current mapping efforts?

- Increased collaboration to address duplicative and nonintegrated efforts via steering committee or Wetland Mapping Coalition
- Standardized mapping protocol
- Frequent communication of mapping needs to facilitate adaptive management
- Increased funding for mapping and ground truthing

- Leveraging citizen scientists
- Legislative mandate to reconcile and integrate collection platforms, collection systems, & datasets (Centralized repository)
- Outreach highlighting community resilience implications of impacts to wetland resources
 -> increased funding



Coastal Wetland Mapping: Overcoming Impediments Poll (Q2)



Please Select Your Top 3 Actions To Address/Overcome Mapping Shortcomings That Hinder Effective Management of Coastal Wetlands



Coastal Wetland Mapping: Overcoming Impediments Poll Answers (Q2)

Please select the three (3) actions that would provide the greatest benefit to wetland mapping and its use in effective management and conservation?

Choices	Results
Increased collaboration via steering committee or mapping coalition	25/51 (49%)
Creation of centralized data repository	15/51 (29%)
Standardized mapping protocol	13/51 (25%)
Greater communication of urgent mapping needs for management	12/51 (24%)
Increased funding for mapping and ground truthing (grant and legislative)	33/51 (65%)
Leveraging citizen scientists	4/51 (8%)
Outreach highlighting community resilience implications of impacts to wetlands (justifying funding)	15/51 (29%)
No Answer	12/51 (24%)

Pre-Survey Results



Coastal Wetland Monitoring: Barrier/Shortcomings & Solutions



Coastal Wetland Monitoring: Barriers & Shortcomings

<u>Question</u>: Barriers or shortcomings to estuarine and freshwater wetland monitoring include: *insufficient frequency, standardization, funding, staff, and habitat condition*. Are there other barriers you are aware of?

- Restoration funding not contingent on standardized, quantitative monitoring and reporting
- Lack of centralized repository (funding and staff needs)
- Insufficient NCDEQ funding to conduct monitoring
- Insufficient availability of matching funds (state dollars) to leverage external funding opportunities.
- Insufficient sentinel sites coverage
- Limited access to (or time consuming to acquire access to) private land to conduct monitoring

- Lack of training and monitoring equipment for standardized monitoring technique.
- Duplicative and nonintegrated efforts
- Concerns over destructive sampling techniques and trampling wetlands to acquire data



Coastal Wetland Monitoring: Barriers & Shortcomings Poll (Q3)



Watch as police drone finds British man trapped in marshland

f 💆 🔕 🥶 in 📾

Please Select Your Top 3 Actions To Address/Overcome Monitoring Shortcomings That Hinder Effective Management of Coastal Wetlands



Coastal Wetland Monitoring: Barriers & Shortcomings Poll Answers (Q3)

Please select the three (3) greatest barriers to, or shortcomings of, estuarine and freshwater wetland monitoring?

Choices	Results
Insufficient temporal resolution	9/48 (19%)
Insufficient spatial resolution (too few sentinel sites)	14/48 (29%)
Limited access to private lands	6/48 (13%)
Insufficient grant funding	7/48 (15%)
Insufficient NCDEQ staffing and funding for monitoring	21/48 (44%)
Lack of centralized database	10/48 (21%)
Lack of training and monitoring equipment for standardized monitoring	8/48 (17%)
Duplicative and nonintegrated efforts (lack of collaboration/communication)	15/48 (31%)
Destructive sampling techniques and incidental sampling impacts (trampling)	1/48 (2%)
Piecemeal assessments of wetland function	7/48 (15%)
No Answer	13/48 (27%)

Coastal Wetland Monitoring: Overcoming Impediments


Question: Please list any recommendations you have to address the shortcomings of current monitoring efforts?

- Increased use of citizen science
- Mandate and fund development of centralized repository for monitoring data
- Increased collaboration to address duplicative and nonintegrated efforts via steering committee or Wetland Mapping Coalition
- Standards/requirements for monitoring statefunded restoration: duration and methodology
- Provide training and monitoring equipment for standardized monitoring technique.

- Research and outreach highlighting social and ecological benefits of wetlands and their restoration
- Expand sentinel site network



Coastal Wetland Monitoring: Overcoming Impediments Poll (Q4)



Please select three (3) actions that would have the greatest benefit to wetland monitoring and its use in effective management and conservation?



Coastal Wetland Monitoring: Overcoming Impediments Poll Answers (Q4)

Please select the three (3) actions that would have the greatest benefit to wetland monitoring and its use in effective management and conservation?

Choices	Results
Increased use of citizen scientists	
Increased collaboration via steering committee or mapping coalition	
Centralized data repository creation	14/44 (32%)
Development of standardized monitoring requirements for state-funded restoration	11/44 (25%)
Increased availability of training and monitoring equipment for standardized monitoring	
Increased funding for monitoring (grant and legislative)	28/44 (64%)
Expanded sentinel site network	8/44 (18%)
Outreach highlighting social and ecological benefits of wetlands (justifying funding)	
No Answer	8/44 (18%)