







# MONITORING YEAR 4 ANNUAL BUFFER REPORT FINAL

#### **CATFISH POND MITIGATION SITE**

Durham County, NC Neuse River Basin HUC 03020201

NCDEQ Contract No. 007424 DMS Project No. 100039 NCDWR Project No. 2018-0196 RFP No. 16-007279

Data Collection Period: September 2023 Draft Submission Date: October 2023 Final Submission Date: December 2023

#### **PREPARED FOR:**



NC Department of Environmental Quality Division of Mitigation Services 1652 Mail Service Center Raleigh, NC 27699-1652

#### **PREPARED BY:**



Wildlands Engineering, Inc. 312 West Millbrook Road, Suite 225 Raleigh, NC 27609

**Jason Lorch** 

jlorch@wildlandseng.com Phone: (919) 851-9986

### **CATFISH POND MITIGATION SITE**

Monitoring Year 4 Buffer Report

TAB			

Section 1: PROJECT OVERVIEW	
1.1 Project Summary	
1.2 Project Goals and Objectives	
1.3 Monitoring Year 4 Data Assessment	
1.3.1 Vegetative Assessment	
1.3.2 Vegetation Areas of Concern	3
1.4 Monitoring Year 4 Summary	3
Section 2: REFERENCES	4

i

#### **APPENDICES**

Appendix 1	General Figures and Tables
Figure 1	Project Vicinity Map
Figure 2	Service Area Map
Figure 3	Project Component/Asset Map
Figure 4	Catfish Pond II Mitigation Bank Parcel Site Map
Table 1	Buffer Project Areas and Assets
Table 2	Project Activity and Reporting History
Table 3	Project Contact Table
Table 4	Project Information and Attributes
Table 5	Adjacent Forested Areas Existing Tree and Shrub Species
Table 6	Planted Tree Species
Appendix 2	Visual Assessment Data
Figure 5-5b	Monitoring Plan View Maps
Table 7	Vegetation Condition Assessment Table
	Vegetation Plot Photographs
	Overview Photographs
Appendix 3	Vegetation Plot Data
Table 8	Vegetation Plot Criteria Attainment Table
Table 9	Vegetation Plot Data
Table 10	Vegetation Performance Standards Summary Table
Table 11	Vegetation Height Data

## **Section 1: PROJECT OVERVIEW**

#### 1.1 Project Summary

Wildlands Engineering, Inc. (Wildlands) implemented a full delivery project at the Catfish Pond Mitigation Site (Site) for the North Carolina Department of Environmental Quality Division of Mitigation Services (DMS). A total of 7,140 linear feet of perennial and intermittent streams were restored and enhanced in Durham County, NC. A conservation easement comprised of 20.73 acres along Catfish Creek and three unnamed tributaries in the Neuse River Basin are included in the project. A total of 18.22 acres (793,207 ft²) of riparian buffer have been restored or enhanced and are expected to generate 523,358.865 riparian buffer credits, with potential to convert some buffer credits to nutrient offset credits dependent on the need. The Site is located approximately 12 miles north of the City of Durham and approximately 3 miles east of the Orange County/Durham County border (Figure 1). The project resides within Hydrologic Unit Code 03020201020040 and North Carolina Department of Water Resources (NCDWR) Sub-basin 03-04-01. Two unnamed tributaries (UT1 and UT2) drain to Catfish Creek, which drains to Mountain Creek, and one unnamed tributary (Mountain Tributary) drains directly to Mountain Creek. Mountain Creek flows into Little River, the Eno River, and then Falls Lake. Falls Lake is classified as Water Supply Waters (WS-IV) and Nutrient Sensitive Waters (NSW).

Work at the Site was planned, designed, and constructed per the Catfish Pond Mitigation Site – Riparian Buffer Mitigation Plan (Wildlands, 2019) and the Consolidated Buffer Mitigation Rule 15A NCAC 02B .0295 (effective November 1, 2015). The purpose of the riparian buffer restoration is to provide riparian buffer credits to compensate for buffer impacts within the Hydrologic Unit Code 03020201 and the Falls Lake Watershed. The service area for the riparian buffer credits is depicted in Figure 2. The mitigation credits generated from the Site are included in Table 1 and illustrated in Figure 3 located in Appendix 1. With the addition of Catfish Pond II Mitigation Bank Parcel (Catfish Pond II, DWR Project Number 2018-0196v2), it is not necessary to deduct credits for lack of diffuse flow where Ditch D enters the DMS conservation easement. The Catfish Pond II conservation easement completely encompasses Ditch D allowing for diffuse flow through the riparian buffer. Fencing has been installed around Catfish Pond II (Appendix 1, Figure 4).

#### 1.2 Project Goals and Objectives

Prior to construction, the primary degradation of Catfish Creek was the creation of Catfish Pond sometime between 1940 and 1955. Within the same period, extensive logging and farm road construction took place. Aerial photographs from 1972 suggest that UT1 had been straightened for agricultural purposes. Catfish Creek above and below the pond, UT2, and Mountain Tributary showed few signs of channel manipulation.

The major goals of the riparian restoration project are to provide ecological and water quality enhancements to the Neuse River Watershed within the Falls Lake Water Supply Watershed by creating a functional riparian corridor and restoring the riparian area. The project supports specific goals identified in the 2010 Neuse River Basin Restoration Priorities (RBRP) for the Neuse River Targeted Local Watershed, which highlights the importance of riparian buffers for stream restoration projects (Breeding, 2010). Forested riparian areas immobilize and retain nutrients and suspended sediment. The RBRP also supports the Falls Lake Nutrient Management Strategy (NCDWR, 2011). Falls Lake is the receiving water supply water body downstream of the Site and is classified as WS-IV and NSW. Specific enhancements to water quality and ecological processes are outlined below:

• Exclude cattle from project streams – Fencing has been installed around project areas adjacent to cattle pastures.

- Decrease nutrient levels Filtering runoff from the agricultural fields through restored native riparian zones. The off-site nutrient input is absorbed on-site by filtering flood flows through restored floodplain areas, where flood flows can disperse through native vegetation.
- Decrease water temperature and increase dissolved oxygen concentrations Riparian areas will create additional long-term shading of the channel flow to reduce thermal pollution.
- Restore and enhance native floodplain vegetation Planted native tree species in riparian zone
  where tree growth was insufficient.
- Permanently protect the project Site from harmful uses Established a conservation easement on the site.

The 20.73-acre Site is protected with a permanent conservation easement. Of the 20.73 acres, Neuse riparian buffer credits were generated by restoring 5.92 acres and enhancing 12.30 acres. No buffer credit will be generated from the remaining 2.51 acres. In general, riparian buffer restoration area widths on streams extend out to 50 feet from top of bank on each side of the stream channel. Figure 3 and Table 1 in Appendix 1 detail the buffer credit generation.

#### 1.3 Monitoring Year 4 Data Assessment

The Mitigation Plan (Wildlands, 2019) was submitted and accepted by DMS in July 2019. Construction activities by Main Stream Earthwork, Inc. and tree planting by Bruton Natural Systems, Inc. were both completed in March 2020. The baseline as-built survey was completed by Kee Mapping and Surveying in April 2020. Refer to Appendix 1 for detailed project activity, history, contact information, and watershed/site background information.

Vegetative performance for buffer restoration areas will be in accordance with 15A NCAC 02B .0295(n)(2)(B), and (n)(4) (effective November 1, 2015). To meet success criteria, areas generating buffer mitigation credits shall include a minimum of four native hardwood tree species, where no one species is greater than 50 percent of stems, and shall have a survival of at least 260 stems per acre at the end of the required five-year monitoring period. For monitoring to be completed and buffer credit to be awarded, NCDWR must provide written approval of successful revegetation of buffer restoration areas. Year 4 monitoring (MY4) was conducted to assess the condition of the vegetation in September 2023.

#### 1.3.1 Vegetative Assessment

The quantity of monitoring vegetation plots was determined in accordance with the Carolina Vegetative Sampling Protocol (Lee et al., 2008) such that at least 2 percent of the Site is encompassed in monitoring plots. A total of 7 vegetation plots (each 100 square meters) were established within the conservation easement boundaries. The plot corners have been marked and are recoverable either through field identification or with the use of a GPS unit. Reference photographs are taken at the origin looking diagonally across the plot to the opposite corner on an annual basis. Trees will be marked annually with flagging tape. Species composition, vigor, height, density, and survival rates will be evaluated by plot on an annual basis. The extent of invasive species coverage will also be monitored and controlled as necessary.

The 2023 annual vegetation monitoring resulted in an average survival of 486 stems per acre of the project planting list species, which exceeds the final requirement of 260 stems per acre at the end of Monitoring Year 5. Plot stem densities range from 324 to 567 stems per acre and each plot includes at least two planted species. The majority of planted stems have excellent (4) vigor (see Table 11 in Appendix 3). When approved species that were not on the project planting list are included, all plots have at least 5 different tree species. The average stem density across vegetation plots also increases to 578, with individual plots ranging from 486 to 648 stems per acre.

The Site is on track to surpass the final success criteria. Refer to Appendix 2 for the vegetation condition assessment table, the monitoring plan view map, vegetation plot and overview photographs. Appendix 3 contains vegetation plot data and the vegetation performance summary table.

#### 1.3.2 Vegetation Areas of Concern

While planted trees are growing well, herbaceous vegetation is dense. In May 2023, another round of herbicide ring sprays was applied around the base of trees, targeting the area around trees waist high or less in height. Soil amendments were also added to the base of these stems to give them an advantage in competing for resources, therefore helping them grow above herbaceous vegetation. Soil amendments consisted of a mix of nutrients and lime to help neutralize soil, making it easier for roots to absorb those nutrients.

In March 2023, invasive and aggressively growing species were treated using various approaches along Catfish Creek. Resprouts of Chinese Privet (*Ligustrum sinense*) were treated through a cut stump herbicide application or hand pulled. Sporadic patches of multiflora rose (*Rosa multiflora*), Japanese honeysuckle (*Lonicera japonica*), and competing blackberry (*Rubus spp.*) were treated with a foliar spray of triclopyr. Wildlands will continue to monitor for invasive species and additional treatments will be applied as necessary.

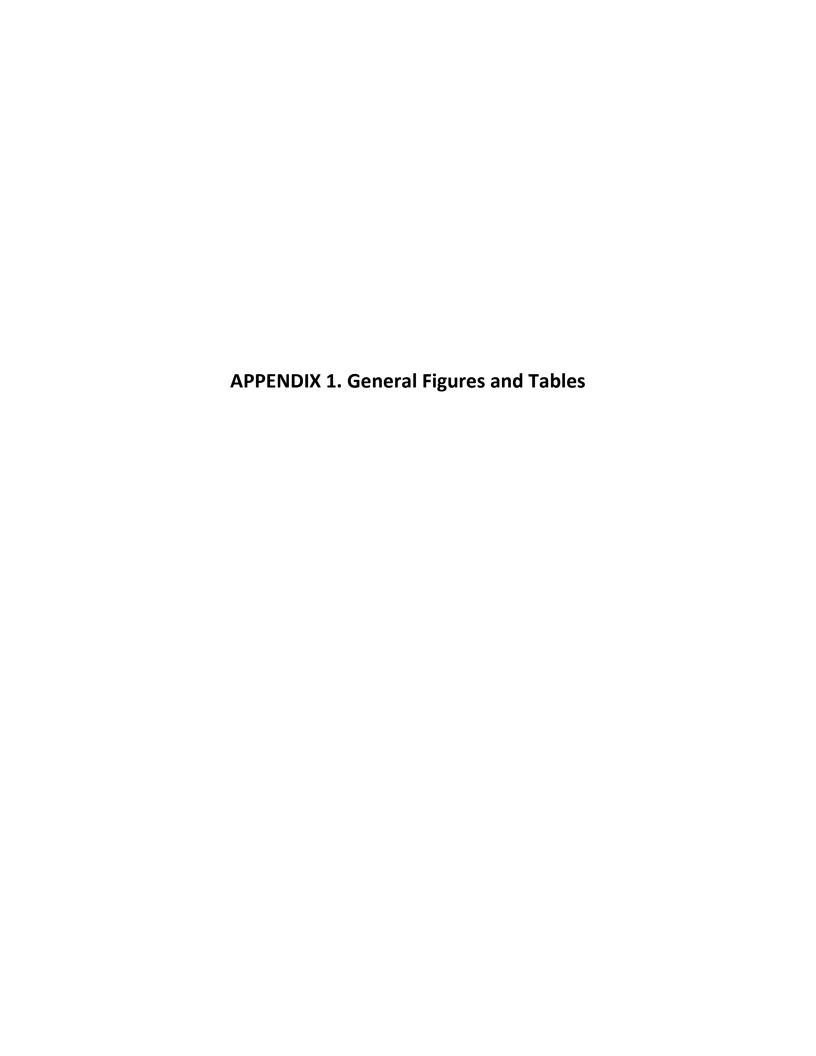
#### 1.4 Monitoring Year 4 Summary

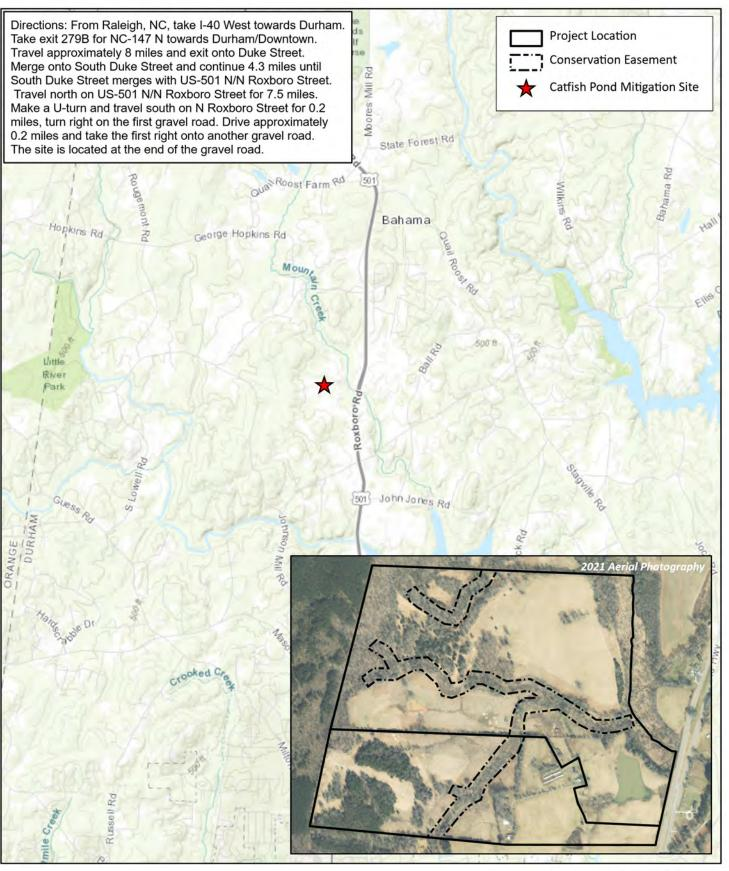
Vegetation across the Parcel is exceeding performance standards. Monitoring Year 4 data shows an average stem density of 486 stems per acre of planting list species across vegetation plots. The Parcel is on track to achieve the final success criteria of 260 stems per acre at the end of Monitoring Year 5. Sporadic resprouts of invasive vegetation were treated and herbicide ring sprays were applied around trees in Monitoring Year 4. Wildlands will continue to monitor and treat as necessary. The Site has been walked and no fencing issues, livestock access, or other easement encroachments have been identified.

Summary information/data related to the performance of various project and monitoring elements can be found in the tables and figures in the report appendices. Narrative background and supporting information, formerly found in these reports, can be found in the Mitigation Plan (Wildlands, 2019) available on DMS's website. All raw data supporting the tables and figures in the appendices are available from DMS upon request.

#### **Section 2: REFERENCES**

- Breeding, R. 2010. Neuse River Basin Restoration Priorities. North Carolina Ecosystem Enhancement Program. Accessed at:
- Lee, M.T., Peet, R.K., Roberts, S.D., & Wentworth, T.R. 2008. CVS-EEP Protocol for Recording Vegetation Version 4.2. Accessed at: http://cvs.bio.unc.edu/protocol/cvs-eep-protocol-v4.2-lev1-2.pdf
- North Carolina Department of Environmental Quality, Division of Mitigation Services (NCDMS). 2017. Riparian Buffer and Nutrient Offset Buffer Baseline and Annual Monitoring Report Template version 2.0 Accessed at:
  - https://files.nc.gov/ncdeq/Mitigation%20Services/Document%20Management%20Library/Guidance%20and%20Template%20Documents/RB\_NO\_Base\_Mon\_Template\_2.0\_2017\_5.pdf
- North Carolina Department of Environmental Quality, Division of Water Resources (NCDWR). 2000. 15A NCAC 02B .0233 Neuse River Basin: Nutrient Sensitive Waters Management Strategy: Protection and Maintenance of Existing Riparian Buffers. Accessed at:
  - http://reports.oah.state.nc.us/ncac/title%2015a%20-
  - %20environmental%20quality/chapter%2002%20-
  - %20environmental%20management/subchapter%20b/15a%20ncac%2002b%20.0233.pdf
- North Carolina Department of Environmental Quality, Division of Water Resources (NCDWR). 2011. Falls Lake Nutrient Management Strategy. Accessed at: https://deq.nc.gov/about/divisions/water-resources/water-planning/nonpoint-source-planning/falls-lake-nutrient-strategy
- North Carolina Department of Environmental Quality, Division of Water Resources (NCDWR). 2015. 15A NCAC 02B .0295 Mitigation Program Requirements for Protection and Maintenance of Riparian Buffers. Accessed at: http://reports.oah.state.nc.us/ncac/title%2015a%20-%20environmental%20quality/chapter%2002%20-
  - %20environmental%20management/subchapter%20b/15a%20ncac%2002b%20.0295.pdf
- North Carolina Department of Environmental Quality, Division of Water Resources (NCDWR). 2011. Surface Water Classifications. Accessed at: https://deq.nc.gov/about/divisions/water-resources/planning/classification-standards/classifications#DWRPrimaryClassification
- Wildlands Engineering, Inc. 2019. Catfish Pond Mitigation Site Riparian Buffer Mitigation Plan. North Carolina Department of Environmental Quality, Division of Mitigation Services (NCDMS), Raleigh, NC.





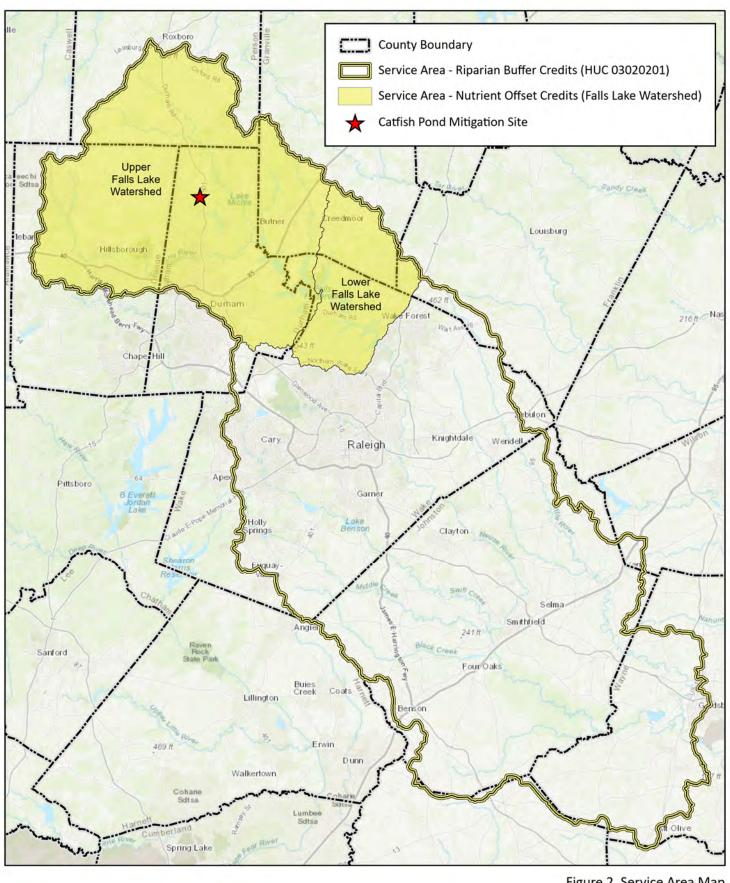




0 0.5 1 Miles



Figure 1. Project Vicinity Map Catfish Pond Mitigation Site Monitoring Year 4 – 2023 Neuse River Basin (03020201)

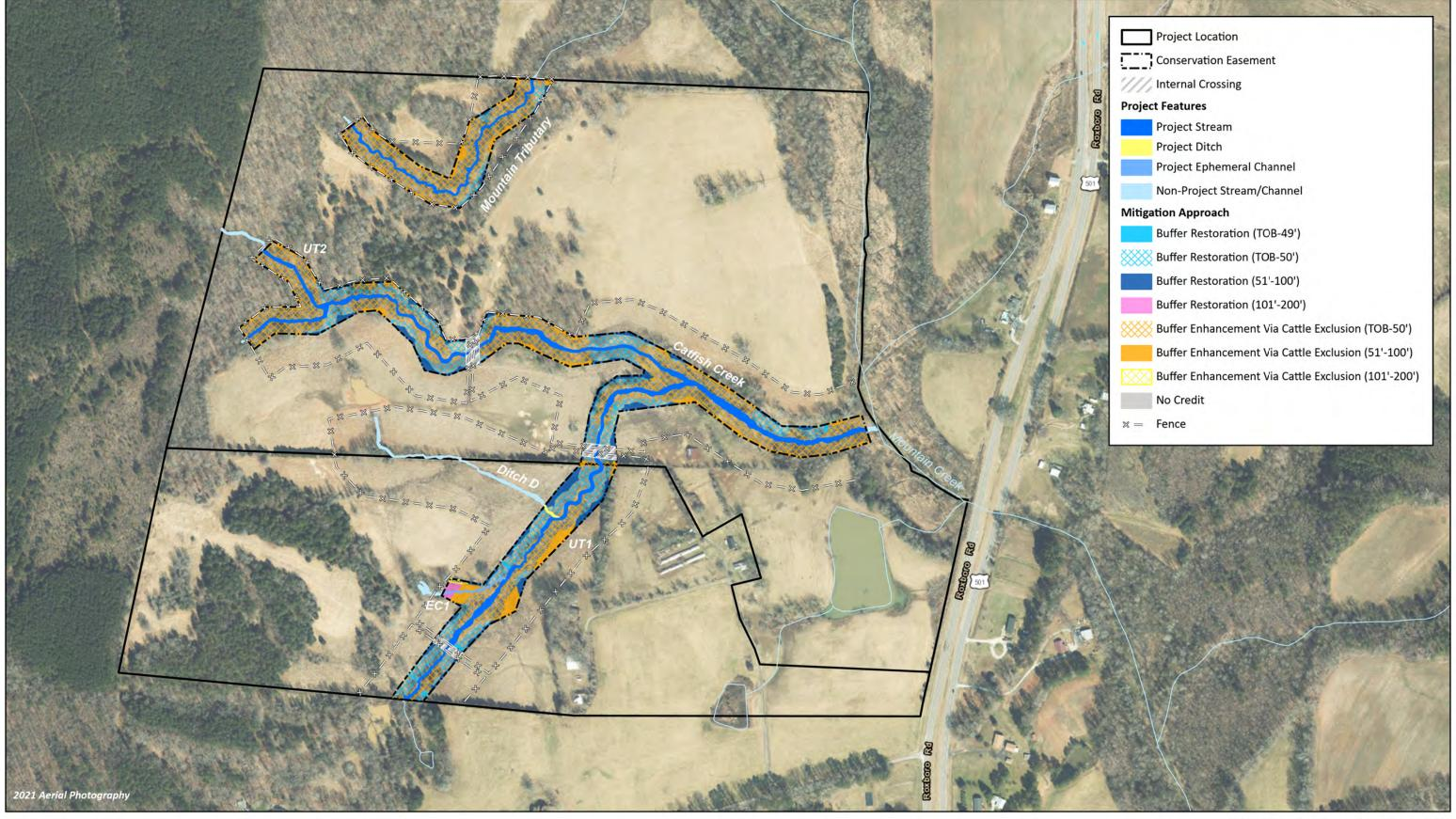






0 5 10 Miles

Figure 2. Service Area Map Catfish Pond Mitigation Site Monitoring Year 4 – 2023 Neuse River Basin (03020201)



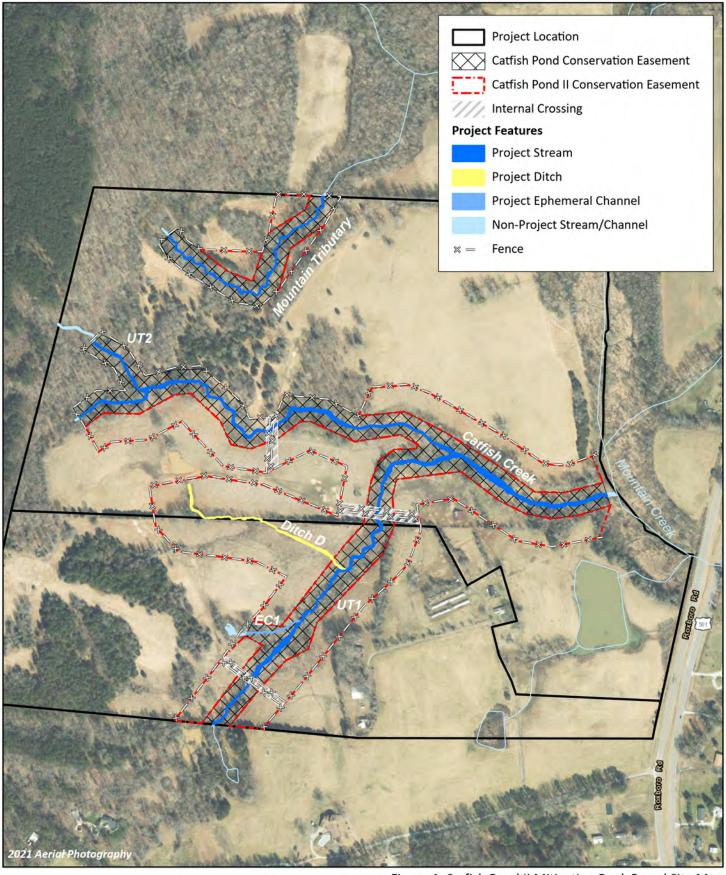




0 400 800 Feet



Figure 3. Project Component/Asset Map Catfish Pond Mitigation Site Monitoring Year 4 – 2023 Neuse River Basin (03020201)



250





Figure 4. Catfish Pond II Mitigation Bank Parcel Site Map
Catfish Pond Mitigation Site
Monitoring Year 4 – 2023
Neuse River Basin (03020201)

Durham County, NC

#### Table 1. Buffer Project Areas and Assets

Catfish Pond Mitigation Site DMS Project No. 100039 Monitoring Year 4 - 2023

Ne	use 0302020	01 - Upper Falls La	ike	Project Area	ject Area											
	19	9.16394		N Credit Conversion	edit Conversion Ratio (ft²/pound)											
	29	7.54099	P Credit Conversion Ratio (ft²/pound)													
Credit Type	Location	Subject? (enter NO if ephemeral or ditch <sup>1</sup> )	Feature Type	Mitigation Activity	Min-Max Buffer Width (ft)	Feature Name	Total Area (ft²)	Total (Creditable) Area of Buffer Mitigation (ft²)	Initial Credit Ratio (x:1)	% Full Credit	Final Credit Ratio (x:1)	Convertible to Riparian Buffer?	Riparian Buffer Credits	Convertible to Nutrient Offset?	Nutrient Offset:	Delivered Nutrient Offset: P (lbs)
Buffer	Rural	Yes	I/P	Restoration	0-50	Catfish Creek, UT1	4,369	4,369	1	100%	1.00000	Yes	4,369.000	No	_	-
Buffer	Rural	Yes	I/P	Restoration	0-100	Catfish Creek, UT1, UT2, Mountain Trib	252,086	252,086	1	100%	1.00000	Yes	252,086.000	Yes	13,154.184	847.231
Buffer	Rural	Yes	I/P	Restoration	101-200	UT1	1,063	1,063	1	33%	3.03030	Yes	350.790	Yes	55.469	3.573
Buffer	Rural	Yes	I/P	Enhancement via Cattle Exclusion	0-100	Catfish Creek, UT1, UT2, Mountain Trib	531,834	531,834	2	100%	2.00000	Yes	265,917.000	No	_	_
Buffer	Rural	Yes	I/P	Enhancement via Cattle Exclusion	101-200	UT1	3,855	3,855	2	33%	6.06061	Yes	636.075	No	-	_
						Totals:	793,207	793,207								

Enter Preservation Credits Below Eligible for Preservation (ft <sup>2</sup> ):						264,402						
Credit Type	Location	Subject?	Feature Type	Mitigation Activity	Min-Max Buffer Width (ft)	Feature Name	Total Area (sf)	Total (Creditable) Area for Buffer Mitigation (ft²)	Initial Credit Ratio (x:1)	% Full Credit	Final Credit Ratio (x:1)	Riparian Buffer Credits
Buffer				Preservation								_

Preservation Area Subtotal (ft²): 0
Preservation as % Total Area of Buffer Mitigation: 0.0%
Ephemeral Reaches as % Total Area of Buffer Mitigation: 0.0%

TOTAL AREA OF BUFFER MITIGATION (TABM)						
Mitigatio	on Totals	Square Feet	Credits			
Resto	ration:	257,518	256,805.790			
Enhanc	ement:	535,689	266,553.075			
Preser	vation:	0	0.000			
Total Ripa	rian Buffer:	793,207	523,358.865			
TO	TAL NUTRIENT	OFFSET MITIG	ATION			
Mitigatio	on Totals	Square Feet	Credits			
Nutrient	Nitrogen:	0	0.000			
Offset:	Phosphorus:	U	0.000			

last updated 01/17/2020

#### Table 2. Project Activity and Reporting History

Catfish Pond Mitigation Site DMS Project No. 100039 Monitoring Year 4 - 2023

Activity or Report		Data Collection Complete	Completion or Scheduled Delivery	
Mitigation Plan		July 2019	July 2019	
Final Design - Construction Plans		August 2019	August 2019	
Construction		February-March 2020	March 2020	
Temporary S&E mix applied to entire proje	ct area <sup>1</sup>	March 2020	March 2020	
Permanent seed mix applied to reach/segn	nents <sup>1</sup>	April 2020	April 2020	
Bare root and live stake plantings for reach	/segments	March 2020	March 2020	
Baseline Monitoring Document (Year 0)		March 2020	June 2020	
	Competitive Vegetation Treatment <sup>2</sup>	April-May 2020		
Year 1 Monitoring	Invasive Vegetation Treatment		May & September 2020	
	Vegetation Survey	October 2020	December 2020	
Voca 2 Maniharina	Invasive Vegetation Treatment	Invasive Vegetation Treatment		
Year 2 Monitoring	Vegetation Survey	September 2021	December 2021	
	Competitive Vegetation Treatment <sup>2</sup> with	Competitive Vegetation Treatment <sup>2</sup> with Soil Amendments		
Year 3 Monitoring	Invasive Vegetation Treatment		May 2022	
	Vegetation Survey	September 2022	December 2022	
	Invasive Vegetation Treatment	Invasive Vegetation Treatment		
Year 4 Monitoring	Competitive Vegetation Treatment <sup>2</sup> with	Soil Amendments	May 2023	
	Vegetation Survey	September 2023	December 2023	
Year 5 Monitoring	•	2024	December 2024	

<sup>&</sup>lt;sup>1</sup>Seed and mulch is added as each section of construction is completed.

#### Table 3. Project Contact Table

Catfish Pond Mitigation Site DMS Project No. 100039 Monitoring Year 4 - 2023

	Wildlands Engineering, Inc.
Designer	497 Bramson Ct, Suite 104
Daniel Johnson, PE	Mt. Pleasant, SC 29464
	843.277.6221
	Main Stream Earthwork, Inc.
Construction Crew	631 Camp Dan Valley Rd
	Reidsville, NC 27320
	Bruton Natural Systems, Inc
Planting Contractor	P.O. Box 1197
	Fremont, NC 27830
	Canady's Landscaping & Erosion
Seeding Contractor	256 Fairview Acres Rd
	Lexington, NC 27295
Seed Mix Sources	Garrett Wildflower Seed Farm
	1591 Cleveland Rd
	Smithfield, NC 27577
	Ernst Conservation Seeds, Inc.
	8884 Mercer Pike
	Meadville, PA 16335
Nursery Stock Suppliers	Dykes and Sons Nursery and Greenhouse
Bare Roots	825 Maude Etter Rd
	McMinnville, TN 37110
Live Stakes	Bruton Natural Systems, Inc
	Foggy Mountain Nursery
	797 Helton Creek Rd
	Lansing, NC 28643
Monitoring Performers	Wildlands Engineering, Inc.
Monitoring, POC	Jason Lorch
	919.851.9986

 $<sup>^2\</sup>mbox{Herbicide}$  ring sprays around the base of planted stems.

### **Table 4. Project Information and Attributes**

Catfish Pond Mitigation Site DMS Project No. 100039 **Monitoring Year 4 - 2023** 

PROJECT INFORMATION						
Project Name	Catfish Pond Mitigation Site					
County	Durham County					
Project Coordinates (latitude and longitude)	36° 9′ 48.03″ N, 78° 54′ 37.66″ W					
Project Area (acres)	20.73					
Planted Acreage (acres of woody stems planted)	8.00					
PROJECT WATERSHED SUMMARY INFORMATION						
Physiographic Province	Carolina Slate Belt of the Piedmont Physiographic Province					
River Basin	Neuse River					
USGS Hydrologic Unit 8-digit	03020201					
USGS Hydrologic Unit 14-digit	03020201020040					
DWR Sub-basin	03-04-01					
Project Drainiage Area (acres)	227 (Catfish Creek - 197, Mountain Tributary - 30)					
Project Drainage Area Percentage of Impervious Area	0.0%					
CGIA Land Use Classification	45.6% forested, 54.2% cultivated, 0.2% wetland					

### Table 5. Adjacent Forested Areas Existing Tree and Shrub Species

Catfish Pond Mitigation Site DMS Project No. 100039 Monitoring Year 4 - 2023

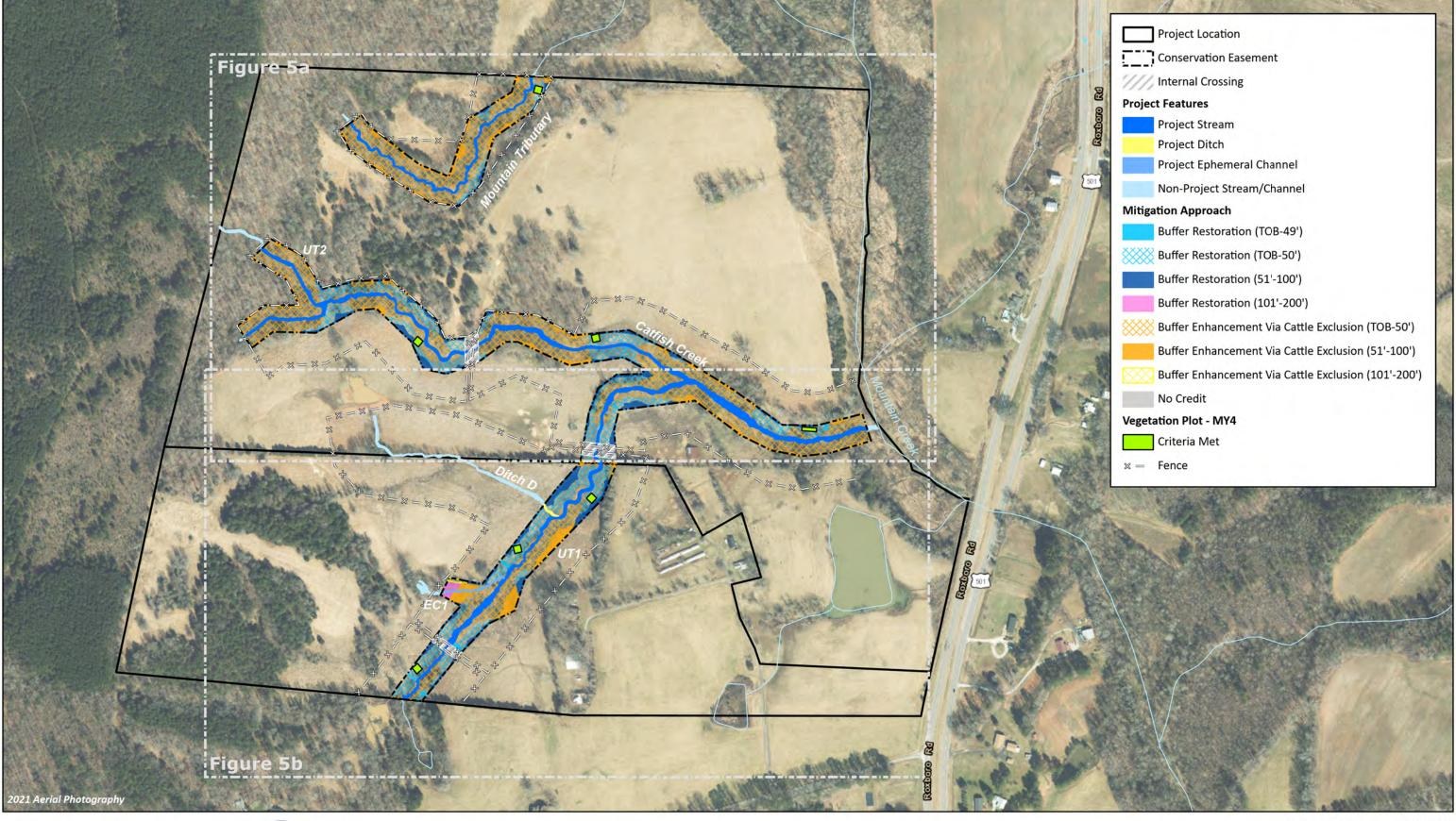
Common Name	Scientific Name	Wetland Indicator Status
Black Willow	Salix nigra	OBL
Eastern Red Cedar	Juniperus virginiana	FACU
Green Ash	Fraxinus pennsylvanica	FACW
Hazel Alder	Alnus serrulata	OBL
Paw Paw	Asimina triloba	FAC
Red Maple	Acer rubrum	FAC
Sweet Gum	Liquidambar styraciflua	FAC
Sycamore	Platanus occidentalis	FACW
White Oak	Quercus alba	FACU
Yellow Poplar	Liriodendron tulipifera	FACU

### **Table 6. Planted Tree Species**

Catfish Pond Mitigation Site DMS Project No. 100039 Monitoring Year 4 - 2023

Common Name	Scientific Name	Number Planted	% of Total	
Arrowwood Viburnum	Viburnum dentatum	55	1.0%	
Green Ash	Fraxinus pennsylvanica	646	11.5%	
Overcup Oak	Quercus lyrata	365	6.5%	
River Birch	Betula nigra	927	16.5%	
Shumard Oak	Quercus shumardii	646	11.5%	
Smooth Serviceberry	Amelanchier laevis	55	1.0%	
Swamp Chestnut Oak	Quercus michauxii	646	11.5%	
Sycamore	Platanus occidentalis	1,207	21.5%	
White Oak	Quercus alba	365	6.5%	
Willow Oak	Quercus phellos	646	11.5%	
Yellow Buckeye	Aesculus flava	55	1.0%	





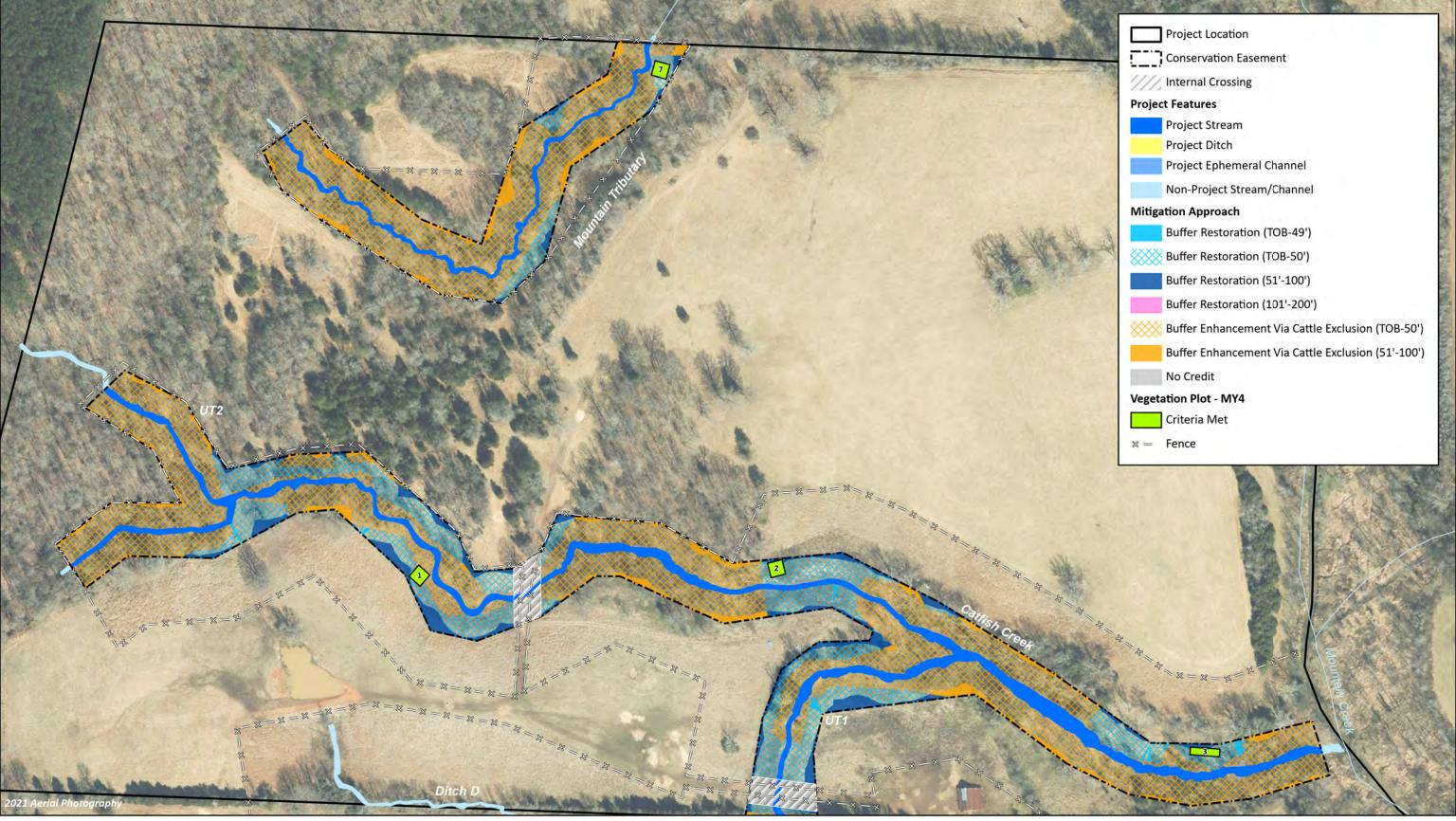




9 400 800 Feet



Figure 5. Monitoring Plan View Map Catfish Pond Mitigation Site Monitoring Year 4 – 2023 Neuse River Basin (03020201)



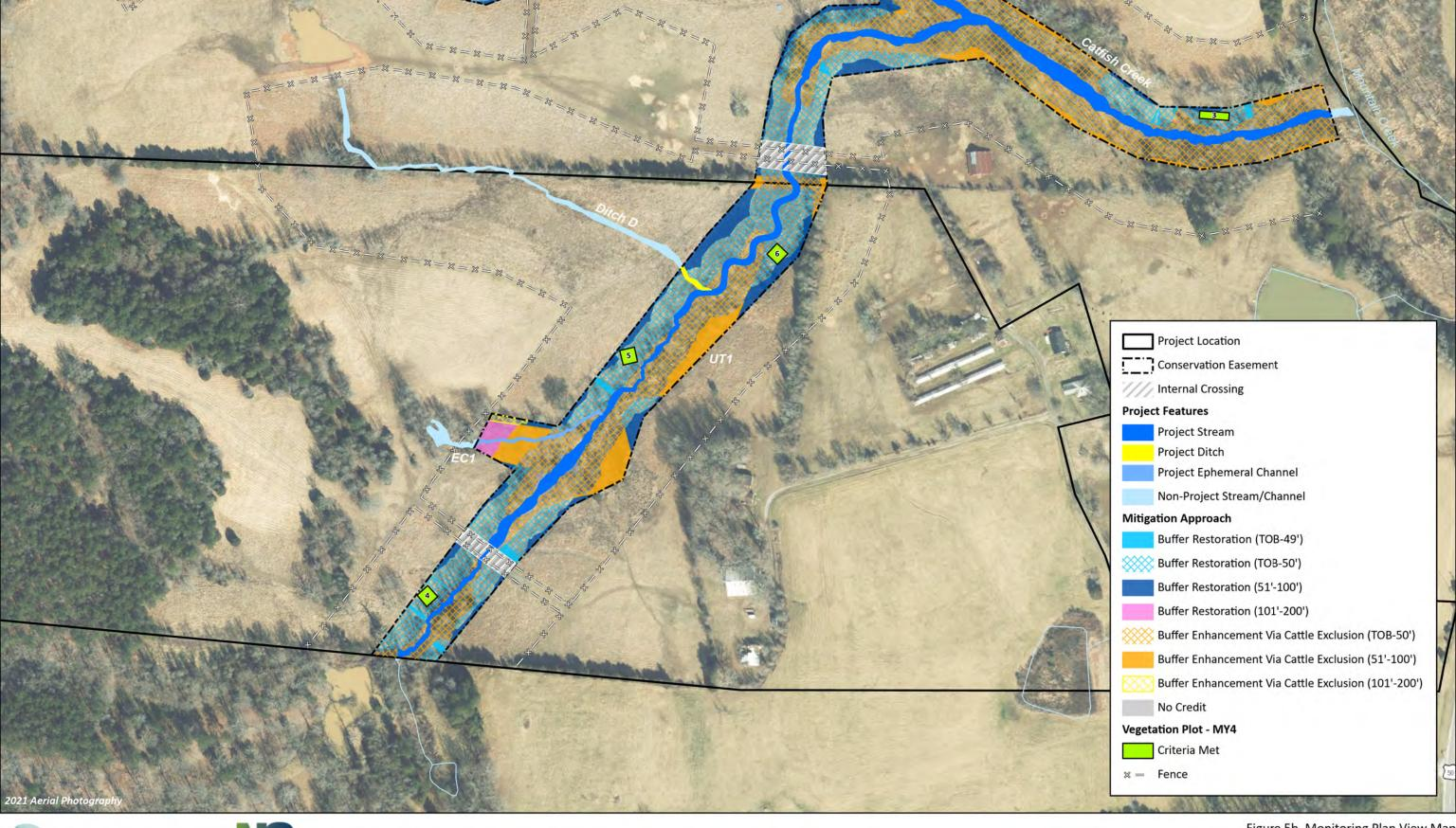




0 200 400 Feet



Figure 5a. Monitoring Plan View Map Catfish Pond Mitigation Site Monitoring Year 4 – 2023 Neuse River Basin (03020201)







0 200 400 Feet



Figure 5b. Monitoring Plan View Map Catfish Pond Mitigation Site Monitoring Year 4 – 2023 Neuse River Basin (03020201)

#### **Table 7. Vegetation Condition Assessment Table**

Catfish Pond Mitigation Site DMS Project No. 100039 Monitoring Year 4 - 2023

Planted Acreage 8.00

Vegetation Category	Definitions	Mapping Threshold (ac)	Combined Acreage	% of Planted Acreage
Bare Areas	Very limited cover of both woody and herbaceous material.	0.10	0	0%
Low Stem Density Areas	Woody stem densities clearly below target levels based on MY3, 4, or 5 stem count criteria.	0.10	0	0%
		Total	0.00	0%
Areas of Poor Growth Rates	Areas with woody stems of a size class that are obviously small given the monitoring year.	0.25	0	0%
	nulative Total	0.00	0%	

Visual assessment was completed October 13, 2023.

Easement Acreage 20.73

Vegetation Category	Definitions	Mapping Threshold (ac)	Combined Acreage	% of Easement Acreage
Invasive Areas of Concern	Areas of points (if too small to render as polygons at map scale).	0.10	0	0%
Easement Encroachment Areas	Areas of points (if too small to render as polygons at map scale).	none	0 Encroachn / 0	nents Noted ) ac

Visual assessment was completed October 13, 2023.







**VEG PLOT 7** (09/06/2023)





09/06/2023



09/06/2023



09/06/2023



09/06/2023



09/06/2023



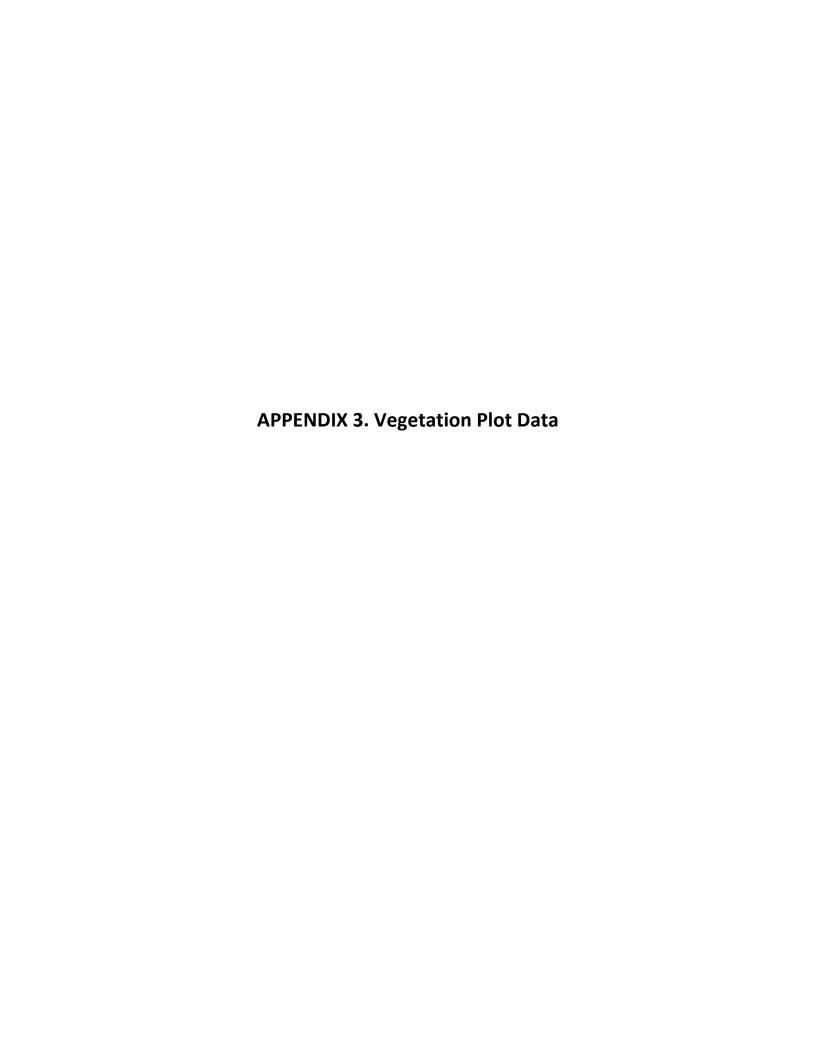
09/06/2023



09/06/2023



09/06/2023



## **Table 8. Vegetation Plot Criteria Attainment Table**

Catfish Pond Mitigation Site DMS Project No. 100039 Monitoring Year 4 - 2023

Plot	Success Criteria Met*	Tract Mean
1	Yes	
2	Yes	
3	Yes	
4	Yes	100%
5	Yes	
6	Yes	
7	Yes	

<sup>\*</sup>Based on the target stem density for MY5 of 260 stems per acre.

#### Table 9. Vegetation Plot Data

Catfish Pond Mitigation Site DMS Project No. 100039 Monitoring Year 4 - 2023

Planted Acreage	8.00
Date of Initial Plant	2020-03-25
Date of Current Survey	2023-09-06
Plot size (ACRES)	0.0247

	Scientific Name	Common Name	Tree/	Indicator	Veg P	lot 1 F	Veg P	lot 2 F	Veg P	lot 3 F	Veg P	lot 4 F	Veg Pl	ot 5 F	Veg P	lot 6 F	Veg P	lot 7 F
	Scientific Name	Common Name	Shrub	Status	Planted	Total	Planted	Total	Planted	Total	Planted	Total	Planted	Total	Planted	Total	Planted	Total
	Betula nigra	river birch	Tree	FACW					1	1							4	4
	Fraxinus pennsylvanica	green ash	Tree	FACW			2	2				2	3	3	1	1		í
Species	Platanus occidentalis	American sycamore	Tree	FACW	4	7	6	6	3	3	8	8	2	2	5	5	6	6
Included in	Quercus alba	white oak	Tree	FACU			2	2										í
Approved	Quercus michauxii	swamp chestnut oak	Tree	FACW			1	1	2	2	1	1	2	2	2	2		í
Mitigation Plan	Quercus phellos	willow oak	Tree	FAC	4	5			2	2	1	1	3	3	1	1		í
	Quercus shumardii	Shumard's oak	Tree	FAC	1	1	1	1			2	2	2	4	1	1		
	Salix nigra	black willow	Tree	OBL												3		í
Sum			Performa	nce Standard	9	13	12	12	8	8	12	14	12	14	10	13	10	10
	Alnus serrulata	hazel alder	Tree	OBL												2		í
	Cercis canadensis	eastern redbud	Tree	FACU														1
Post Mitigation	Diospyros virginiana	common persimmon	Tree	FAC						5		1						í
Plan Species	Juglans nigra	black walnut	Tree	FACU														1
rian species	Juniperus virginiana	eastern redcedar	Tree	FACU		1												
	Liquidambar styraciflua	sweetgum	Tree	FAC								1		1				2
	Nyssa biflora	swamp tupelo	Tree	FACW		1												
Sum			Propo	sed Standard	9	15	12	12	8	13	12	16	12	15	10	15	10	14
		Cı	ırrent Yea	r Stem Count		13		12		8		14		14		13		10
Mitigation Plan				Stems/Acre		526		486		324		567		567		526		405
Performance				Species Count		3		5		4		5		5		6		2
Standard		Dominant Sp				47		50		38		50		27		33		43
		A	verage Pl	ot Height (ft.)		7		14		7		11		7		11		7
				% Invasives		0		0		0		0		0		0		0
		Cı	irrent Yea	r Stem Count		15		12		13		16		15		15		14
Post Mitigation				Stems/Acre		607		486		526		648		607		607		567
Plan				Species Count		5		5		5		7		6		7		5
Performance		Dominant Species Composition (%)				47		50		38		50		27		33		43
Standard		A	verage Pl	ot Height (ft.)		7		14		6		11		7		11		7
				% Invasives		0		0		0		0		0		0		0

<sup>1).</sup> Bolded species are proposed for the current monitoring year, italicized species are not approved, and a regular font indicates that the species has been approved.

<sup>1).</sup> Boulous species are proposed on the current minimum gives, relative species are not approved, and a regular into intributates that the species mode.

2). The "Species Included in Approved Mitigation Plan section contains not hybrose species that were included in the original approved mitigation plan. The "Post Mitigation Plan Species" section includes species that are being proposed through a mitigation plan addendum for the current monitoring year (bolded), species that have been approved in prior monitoring years through a mitigation plan addendum (regular font), and species that are not approved (italicized).

<sup>3).</sup> The "Mitigation Plan Performance Standard" section is derived only from stems included in the original mitigation plan, whereas the "Post Mitigation Plan Performance Standard" includes data from mitigation plan approved, post mitigation plan approved, and proposed stems.

Table 10. Vegetation Performance Standards Summary Table

4

3

3

5

526

648

648

Catfish Pond Mitigation Site DMS Project No. 100039 Monitoring Year 4 - 2023

Monitoring Year 2

Monitoring Year 1

Monitoring Year 0

	_											
		Veg P	lot 1 F			Veg P	lot 2 F			Veg P	lot 3 F	
	Stems/Ac.	Av. Ht. (ft)	# Species	% Invasives	Stems/Ac.	Av. Ht. (ft)	# Species	% Invasives	Stems/Ac.	Av. Ht. (ft)	# Species	% Invasives
Monitoring Year 5												
Monitoring Year 4	526	7	3	0	486	14	5	0	324	7	4	0
Monitoring Year 3	607	4	5	0	486	10	5	0	324	6	4	0
Monitoring Year 2	405	3	4	0	526	6	5	0	405	4	5	0
Monitoring Year 1	567	3	5	0	607	4	6	0	486	3	6	0
Monitoring Year 0	567	3	5	0	607	3	6	0	486	3	6	0
	Veg Plot 4 F			Veg Plot 5 F				Veg P	lot 6 F			
	Stems/Ac.	Av. Ht. (ft)	# Species	% Invasives	Stems/Ac.	Av. Ht. (ft)	# Species	% Invasives	Stems/Ac.	Av. Ht. (ft)	# Species	% Invasives
Monitoring Year 5												
Monitoring Year 4	567	11	5	0	567	7	5	0	526	11	6	0
Monitoring Year 3	567	9	5	0	567	5	5	0	607	8	6	0
Monitoring Year 2	405	7	4	0	526	4	5	0	567	4	5	0
Monitoring Year 1	405	4	4	0	526	3	5	0	567	3	5	0
Monitoring Year 0	405	4	4	0	526	3	5	0	607	2	6	0
		Veg P	lot 7 F									
	Stems/Ac.	Av. Ht. (ft)	# Species	% Invasives								
Monitoring Year 5												
Monitoring Year 4	405	7	2	0								
Monitoring Year 3	445	5	3	0								

0

0

Catfish Pond Mitigation Site DMS Project No. 100039 Monitoring Year 4 - 2023

Plot	Scientific Name	Common Name	Х	Υ	Height (ft)	Vigor
1	Quercus shumardii	Shumard's oak	0.2	3.0	Dead	0
1	Quercus michauxii	swamp chestnut oak	2.2	2.1	Dead	0
1	Platanus occidentalis	American sycamore	4.3	1.2	16.4	4
1	Quercus phellos	willow oak	8.5	2.7	4.3	4
1	Quercus phellos	willow oak	6.6	3.5	4.9	4
1	Aesculus flava	yellow buckeye	4.9	4.2	Missing	М
1	Platanus occidentalis	American sycamore	3.0	5.1	13.1	4
1	Quercus phellos	willow oak	1.4	6.1	3.2	4
1	Quercus phellos	willow oak	3.0	8.9	Dead	0
1	Quercus phellos	willow oak	5.2	7.4	5.5	4
1	Platanus occidentalis	American sycamore	6.0	6.7	7.3	4
1	Quercus shumardii	Shumard's oak	7.7	6.1	2.3	4
1	Quercus michauxii	swamp chestnut oak	9.4	5.5	Dead	0
1	Platanus occidentalis	American sycamore	9.8	8.9	14.8	4

Catfish Pond Mitigation Site DMS Project No. 100039 Monitoring Year 4 - 2023

Plot	Scientific Name	Common Name	Х	Υ	Height (ft)	Vigor
2	Betula nigra	river birch	0.3	0.3	Dead	0
2	Platanus occidentalis	American sycamore	3.5	0.8	20.7	4
2	Quercus alba	white oak	7.2	1.6	3.2	2
2	Platanus occidentalis	American sycamore	7.7	4.1	23.0	4
2	Platanus occidentalis	American sycamore	4.1	2.9	22.3	4
2	Platanus occidentalis	American sycamore	0.5	2.1	Dead	0
2	Quercus shumardii	Shumard's oak	0.6	4.1	6.0	4
2	Fraxinus pennsylvanica	green ash	4.2	4.5	7.5	4
2	Platanus occidentalis	American sycamore	7.9	6.6	23.3	4
2	Fraxinus pennsylvanica	green ash	4.4	6.8	10.8	4
2	Platanus occidentalis	American sycamore	1.1	5.9	21.3	4
2	Platanus occidentalis	American sycamore	1.5	7.7	23.0	4
2	Quercus alba	white oak	1.5	9.8	2.7	4
2	Quercus michauxii	swamp chestnut oak	5.1	9.2	9.0	4
2	Quercus shumardii	Shumard's oak	8.5	8.8	Missing	М

Catfish Pond Mitigation Site DMS Project No. 100039 Monitoring Year 4 - 2023

Plot	Scientific Name	Common Name	Х	Υ	Height (ft)	Vigor
3	Quercus michauxii	swamp chestnut oak	2.2	1.9	3.3	4
3	Platanus occidentalis	American sycamore	6.5	0.6	5.6	4
3	Quercus phellos	willow oak	17.7	0.4	3.7	4
3	Platanus occidentalis	American sycamore	15.0	1.0	10.2	4
3	Quercus michauxii	swamp chestnut oak	13.6	1.0	6.7	4
3	Quercus lyrata	overcup oak	10.2	1.5	Missing	М
3	Platanus occidentalis	American sycamore	7.2	2.8	10.0	4
3	Quercus phellos	willow oak	2.6	3.5	7.5	4
3	Betula nigra	river birch	14.4	2.7	10.3	4
3	Quercus phellos	willow oak	18.1	2.7	Missing	М
3	Quercus lyrata	overcup oak	18.8	3.8	Dead	0
3	Quercus shumardii	Shumard's oak	14.9	4.3	Dead	0

Catfish Pond Mitigation Site DMS Project No. 100039 Monitoring Year 4 - 2023

Plot	Scientific Name	Common Name	Х	Υ	Height (ft)	Vigor
4	Quercus phellos	willow oak	1.3	1.2	6.5	4
4	Platanus occidentalis	American sycamore	4.9	2.0	14.1	4
4	Platanus occidentalis	American sycamore	9.0	1.6	14.4	4
4	Platanus occidentalis	American sycamore	8.4	3.7	13.8	4
4	Platanus occidentalis	American sycamore	4.8	3.4	13.8	4
4	Quercus michauxii	swamp chestnut oak	1.0	4.2	6.7	4
4	Quercus shumardii	Shumard's oak	0.7	5.9	3.5	4
4	Platanus occidentalis	American sycamore	4.3	6.5	20.0	4
4	Platanus occidentalis	American sycamore	8.4	5.9	14.8	4
4	Platanus occidentalis	American sycamore	7.9	7.8	13.5	4
4	Platanus occidentalis	American sycamore	4.2	8.6	19.4	4
4	Quercus shumardii	Shumard's oak	0.9	8.0	5.0	4

Catfish Pond Mitigation Site DMS Project No. 100039 Monitoring Year 4 - 2023

Plot	Scientific Name	Common Name	Х	Υ	Height (ft)	Vigor
5	Quercus shumardii	Shumard's oak	1.9	0.3	10.2	4
5	Fraxinus pennsylvanica	green ash	6.3	0.8	6.6	4
5	Quercus michauxii	swamp chestnut oak	9.8	1.2	Missing	М
5	Quercus michauxii	swamp chestnut oak	8.7	3.2	10.7	4
5	Quercus phellos	willow oak	5.0	3.0	5.9	4
5	Platanus occidentalis	American sycamore	0.6	2.3	14.8	4
5	Fraxinus pennsylvanica	green ash	4.0	5.1	10.3	4
5	Quercus michauxii	swamp chestnut oak	7.3	5.3	4.2	4
5	Quercus shumardii	Shumard's oak	6.5	7.6	8.4	4
5	Quercus phellos	willow oak	3.1	7.3	2.6	4
5	Fraxinus pennsylvanica	green ash	2.1	9.3	3.1	4
5	Platanus occidentalis	American sycamore	5.6	9.8	9.5	4
5	Quercus phellos	willow oak	9.7	8.5	6.1	4

Catfish Pond Mitigation Site DMS Project No. 100039 Monitoring Year 4 - 2023

Plot	Scientific Name	Common Name	Х	Υ	Height (ft)	Vigor
6	Platanus occidentalis	American sycamore	1.9	0.3	15.9	4
6	Quercus shumardii	Shumard's oak	5.9	0.0	Missing	М
6	Unknown	Other	8.8	0.6	Dead	0
6	Quercus phellos	willow oak	8.6	2.6	7.9	4
6	Platanus occidentalis	American sycamore	5.3	2.0	12.8	4
6	Quercus michauxii	swamp chestnut oak	1.0	2.3	4.9	4
6	Fraxinus pennsylvanica	green ash	0.4	4.6	7.5	4
6	Quercus shumardii	Shumard's oak	4.4	3.8	9.2	4
6	Platanus occidentalis	American sycamore	7.7	4.3	16.1	4
6	Platanus occidentalis	American sycamore	8.5	7.5	14.4	4
6	Platanus occidentalis	American sycamore	6.6	6.2	Missing	М
6	Quercus phellos	willow oak	5.3	8.1	Missing	М
6	Platanus occidentalis	American sycamore	2.6	7.5	11.8	4
6	Quercus michauxii	swamp chestnut oak	2.0	9.8	9.8	4
6	Quercus phellos	willow oak	7.7	9.6	Missing	М

Catfish Pond Mitigation Site DMS Project No. 100039 Monitoring Year 4 - 2023

Plot	Scientific Name	Common Name	Х	Υ	Height (ft)	Vigor
7	Platanus occidentalis	American sycamore	0.2	0.2	5.2	4
7	Betula nigra	river birch	1.9	0.8	2.3	4
7	Betula nigra	river birch	3.7	1.2	7.1	4
7	Fraxinus pennsylvanica	green ash	5.8	1.4	Missing	М
7	Quercus alba	white oak	8.0	2.0	Missing	М
7	Quercus shumardii	Shumard's oak	10.0	5.2	Missing	М
7	Betula nigra	river birch	8.1	5.1	Dead	0
7	Platanus occidentalis	American sycamore	5.9	4.5	7.4	4
7	Betula nigra	river birch	4.0	4.2	1.4	4
7	Betula nigra	river birch	2.1	0.9	Missing	М
7	Betula nigra	river birch	0.1	3.0	1.8	4
7	Platanus occidentalis	American sycamore	0.2	6.2	13.1	4
7	Platanus occidentalis	American sycamore	2.1	7.1	18.0	4
7	Platanus occidentalis	American sycamore	4.1	7.1	10.8	4
7	Betula nigra	river birch	6.2	7.7	Dead	0
7	Platanus occidentalis	American sycamore	8.4	8.5	5.9	4