# **Annual Monitoring Report**

# FINAL

Project Name: East Fork Pigeon River Wetland Monitoring Year 5 NCDMS Contract No.: 006035 NCDMS Project No.: 94203

> Haywood County, North Carolina Data Collected: 5/23/2018-11/7/2018 Date Submitted: November 2018



Submitted to: North Carolina Division of Mitigation Services North Carolina Department of Environmental Quality 1652 Mail Service Center Raleigh, NC



November 16<sup>th</sup>, 2018

Mr. Paul Wiesner Project Manager NCDEQ Division of Mitigation Services 5 Ravenscroft Dr., #102 Asheville, NC 28801

Subject: East Fork Pigeon River Wetland Project (EEP Project #94203) – MY5 Final Report Comments

Dear Mr. Wiesner:

The North Carolina Division of Mitigation Services (DMS) contracted the services of Equinox to perform project assessment and monitoring services for the East Fork Pigeon River Wetland Project Site, per contract # 006035. Comments provided by DMS are listed below with the red text indicating how each was addressed by Equinox within the final report.

- Section 1.4: In the report text, please note that an additional invasive treatment will be completed on the site in the growing season of 2019 prior to closeout. Text about a growing season treatment in 2019 has been added to the report.
- **Table 1:** The MY5 monitoring report needs to match the DMS internal project credit database. Please update the report assets as follows: The preservation wetland WMUs should be 2.338 WMUs; the TOTAL WMUs should be updated to 3.468 WMUs. Table 1 has been updated to show that the total preservation WMUs are 2.338 and that the total WMUs for the project are 3.468.
- **Table 3:** In the table, please note that HARP was the planting contractor and the invasive control contractor from 2012-2014. Also, the "Seeding Contractor" section of the table can be removed from the table as no seeding was conducted. HARP was added to Table 3 as the invasive control contractor for 2012-2014. The "Seeding Contractor" section has been removed from Table 3.
- **Table 3:** Monitoring Performers (Y1-Y5): MY1 was 2014. Please update the cell to show that 2014-2018 as the applicable monitoring years. Also; Edenton is misspelled in the Carolina Silvis cell. The cell has been updated to show 2014-2018 as the applicable monitoring years. Edenton has been corrected in the Carolina Slivics cell.
- **Figure 2 and Table 4:** The map shows numerous areas of invasives on the site and the able reports a 1.94 combined acreage of invasives on the site. DMS visited the site on 10/24/18 and did not observe the magnitude of invasives reported in the draft. Honeysuckle is not a major invasive of concern and should not be reported in the mapping and table unless it is inhibiting tree growth. Please update the map and table in the final report as necessary. Areas of honeysuckle not inhibiting the growth of planted stems have been removed from Figure 2 and Table 4.



• **Table 6:** The table incorrectly reports MY1 as 2015. MY1 was 2014. Please update the table accordingly. Table 6 has been updated to show MY1 as 2014.

The project manager for this project is Mr. Drew Alderman. His contact information is as follows:

Drew Alderman, Natural Resource Specialist Equinox Environmental Consultation & Design, Inc. 37 Haywood Street Asheville, NC 28801 828-253-6856 ext. 213 direct office line 828-253-8256 fax

The contracting entity for this work is Equinox Environmental Consultation & Design, Inc., with federal tax ID number 55-0789032.

n Miller

Sincerely, Drew Alderman

**Prepared by:** 



balance through proper planning

37 Haywood Street, Suite 100 Asheville, NC 28801

Project Contact: Drew Alderman Email: drew@equinoxenvironmental.com

# Table of Contents

1.0	Project Summary	. 1
1.1.	Project History and Background	. 1
1.2.	Project Goals and Objectives	. 2
1.3.	Project Success Criteria	.2
1.4.	Annual Monitoring Results	. 2
2.0	Methodology	. 3
3.0	References	. 3
Appen	dix A General Tables and Figures	. 5
Appen	dix B Visual Assessment Data	.9
Appen	dix C Vegetation Data	18

This Page Intentionally Left Blank

## 1.0 PROJECT SUMMARY

### 1.1. Project History and Background

The East Fork Pigeon River Wetlands Project (EFPR) restoration site is located in the French Broad River Basin (HUC8- 06010106) near Cruso in Haywood County, NC. It is a North Carolina Division of Mitigation Services (DMS) site whose purpose is to provide wetland mitigation for unavoidable losses at other locations within the basin. The site is situated between the right-descending bank of the East Fork of the Pigeon River and Old Michael Road, off of Highway US 276.

The established goals for the EFPR site were as follows:

- Enhance and protect existing wetlands and wildlife habitat along the East Fork Pigeon River. Specifically, the target goal was to enhance the vegetative community of the wetlands by removing identified invasive plant species through manual and/or chemical methods and by replanting the site with native species.
- Protect the wetlands on the site with a permanent Conservation Easement.
- Preserve approximately 1,411 feet of the East Fork of the Pigeon River and approximately 664 feet of Perennial Stream with a permanent Conservation Easement.

The project did not require Clean Water Act Section 404 / Section 401 permits as no ground disturbing activities within jurisdictional wetlands were anticipated or occurred on the site. Additionally, the project was instituted prior to July 28, 2010 and did not require a mandatory IRT mitigation plan review.

On November 3, 2010, the U.S. Army Corps of Engineers approved a wetland Jurisdictional Determination (JD) on the project site. The JD was used to prepare a mitigation plan that would result in enhanced wetland function. The mitigation plan for the project was completed by Mactec Engineering and Consulting, Inc (Currently AMEC Environment and Infrastructure, Inc.) in March 2011

The control of nuisance plant species within the bottomland hardwood forest and shrub/understory open areas on the site entailed the treatment of the seven invasive nuisance plant species: Bamboo (*Phyllostachys sp.*), common cattail (*Typha latifolia*), multiflora rose (*Rosa multiflora*), Japanese knotweed (*Reynoutria japonica*), Japanese honeysuckle (*Lonicera japonica*), kudzu (*Pueraria montana*), and Chinese privet (*Ligustrum sinense*).

A majority of the invasive species infestations were mapped in the 2011 mitigation plan; however Chinese privet and multiflora rose were essentially scattered throughout the entire bottomland hardwood forest. The control methods entailed the treatment of small-sized plants with foliar spray and larger stems by hack and squirt. The chemical 'aquatic glyphosate' was used for the herbicide applications. The cut bamboo was placed in a slash pile and burned on the site. New shoots of bamboo, which developed after the initial treatment, were treated with aquatic glyphosate. All invasive control treatments and planting efforts were conducted by Habitat Assessment & Restoration Professionals (HARP; Charlotte, NC). The nuisance plant species were treated for two growing seasons prior to the planting of the site. Upon review, however, DMS postponed the planting of the site for a third growing season to allow for additional nuisance species control before replanting. Spot treatments of invasive species will continue through the scheduled 5-year monitoring term.

The 2011 mitigation plan estimated the wetland planting area to be approximately 5.64 acres. Based on 2013 site conditions and the extent of the invasive plant treatment areas, approximately 2.26 acres of the project's 13.95 acres were planted in December 2013. The wetland areas that were excluded from the planting operation encompassed: (1) a deepwater wetland drainageway that occurred along the southern shoulder of Old Michael Road and was determined to be an historical channel of the East Fork Pigeon River; (2) the stream banks of East Fork Pigeon River (bankfull bench and spoil areas); and (3) the

heavily forested portions of the bottomland hardwood forest. Therefore, the planting operation primarily encompassed the areas of the bottomland hardwood forest that were open and lacking an overstory of trees or a dense shrub component. The planting of trees (seedlings) within these open areas will essentially restore the hardwood overstory of the wetlands.

The 2011 Mitigation plan and project implementation did not include any enhancement activities for the East Fork Pigeon River or the unnamed perennial stream that occurs within the western portion of the site. These surface waters are essentially unimpaired and provide suitable habitat for fish and benthic macro-invertebrates. The proposed stream preservation assets have a minimum 30-foot buffer from edge of bank on both sides of the channel.

## **1.2.** Project Goals and Objectives

The established mitigation goals for the EFPR site were to enhance and protect existing wetlands and wildlife habitat along the East Fork Pigeon River. Specifically, the target goal was the vegetative enhancement of the existing wetland community. The project objectives included:

- Enhance existing wetlands by removing identified invasive plant species through manual and/or chemical methods and by replanting the site with native species.
- Protecting the wetlands with a permanent Conservation Easement.
- Preservation of 2,075 feet of perennial stream.

## 1.3. Project Success Criteria

The project success criteria are as follows:

- Vegetation success within the wetland areas that were planted and proposed for Wetland Enhancement (2.26-acres) will be based on the criteria established in the USACE Stream Mitigation Guidelines (2003). This document states that vegetation monitoring results indicate the following planted stem density minimums in the corresponding monitoring years: 320 stems/acre through year three, 288 stems/acre in year four, and 260 stems/acre in year five.
- Vegetation monitoring will not be conducted in the wetland preservation areas; however, the entire site will be monitored via yearly photo points. Invasive plant species and beaver colonization will be suppressed on the entire site until project closeout; however, there will be no success criteria linked to treatment of the invasive plant species or beaver removal.

## 1.4. Annual Monitoring Results

Monitoring Year 5 (MY5) data collection consisted of monitoring previously established vegetation plots in three of the four planted areas. Results from vegetation monitoring indicate all three of the plots are meeting the final MY5 success criteria of 260 planted stems per acre (Table 6). Planted stem density averaged 472 stems per acre across all plots. Stem density ranged from 283 stems per acre to 850 stems per acre. When naturally recruited stems are included, densities ranged from 769 to 931 stems per acre with an MY5 mean of 836 stems per acre across all plots. Seven woody species were documented in the vegetation plots.

Visual assessments performed on May 25, 2018 and November 7, 2018 focused on planted stems outside of the permanent vegetation monitoring plots and the status of invasive exotic vegetation. Although no quantifiable data related to planted stems were collected during the visual assessment, observations suggest that the planted stems are surviving throughout the easement. Dead stems were noted; however, these were limited to isolated stems and not large areas.

In addition to planted stems, an inventory of invasive exotic vegetation was performed. Japanese honeysuckle, oriental bittersweet, multiflora rose, and Chinese privet were documented throughout drier, upland areas of the easement and scattered in low densities throughout the easement (Figure 2, CCPV).

Along the road in the northwestern portion of the easement, a patch of kudzu was documented. This infestation has responded well to treatments and has been reduced to only a few small vines. Bamboo was also noted in the wetter, more central portions of the easement. Specifically two smaller infestations were noted just north of Vegetation Plot 3 along the backwater channel. A third small bamboo infestation was noted in the southern portion of the easement along the Pigeon River just south of Photo Point 14. Other small infestation of invasive exotic vegetation occur in various spots throughout the easement and consists mostly of Japanese honeysuckle, however these population are not inhibiting planted tree growth. Treatments of invasive exotic vegetation during MY5 occurred in June and October 2018. During the June treatment, kudzu, multiflora rose, Japanese knotweed, privet sp., and oriental bittersweet were treated with both a foliar spray of glyphosate in a 3% and 7% solution and a cut and stump spray of a 50% solution of Refuge (glyphosate). During the October treatments, 2% solution of Transline (clopyralid) was foliar sprayed on kudzu vines present along the roadside infestation. Foliar sprays of 3% and 7% glyphosate were used on infestations of bamboo, privet, multiflora rose, and knotweed. Cut and stump spray treatments of a 50% solution of glyphosate were also used to treat oriental bittersweet and kudzu vines. Treatments showed good efficacy; however, populations of invasive-exotic vegetation still persist in small quantities throughout the easement (Figure 2). Additional invasive-exotic treatments will be completed on site in the growing season of 2019 prior to project closeout.

Summary information/data related to the occurrence of items such as beaver or easement encroachment and statistics related to performance of various project and monitoring elements can be found in the tables and figures in the report appendices. Narrative background and supporting information formerly found in these reports can be found in the Final Wetland Mitigation Report on NCDMS's website (NCEEP 2014). All raw data, supporting tables, and figures in the appendices are available from NCDMS upon request.

### 2.0 <u>METHODOLOGY</u>

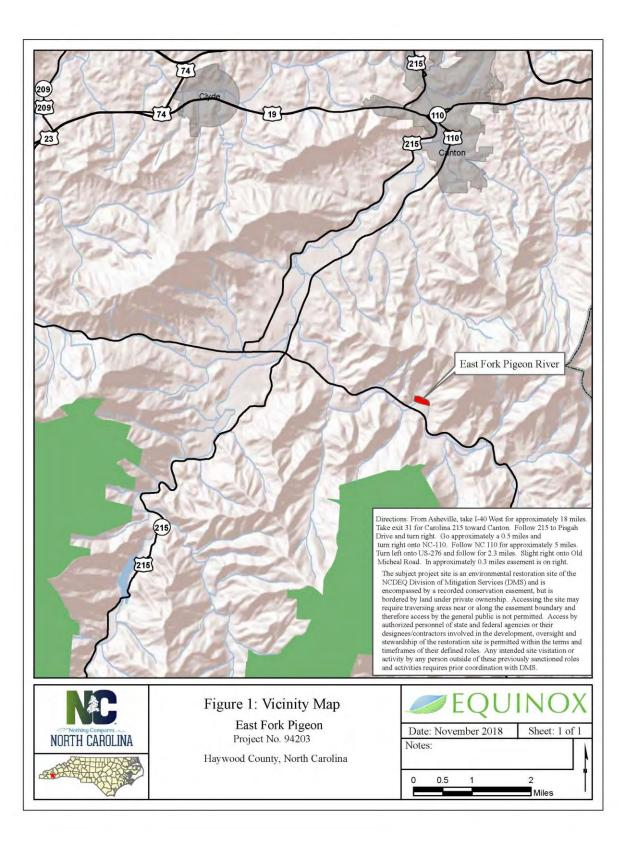
Vegetation plot monitoring data were collected following the standard CVS-EEP Protocol for Recording Vegetation, Level II, Version 4.2 (Lee et al. 2008). A total of three plots were monitored for this project.

### 3.0 <u>REFERENCES</u>

- Lee, Michael T., R.K. Peet, S.D. Roberts, and T.R. Wentworth. 2008. CVS-EEP Protocol for Recording Vegetation, Version 4.2 (<u>http://cvs.bio.unc.edu/methods.htm</u>)
- NCEEP (North Carolina Ecosystem Enhancement Program). 2014. Final Wetland Mitigation Report-East Fork Pigeon River Wetlands Project. Haywood County, North Carolina. Raleigh.

This Page Intentionally Left Blank

Appendix A General Tables and Figures Appendix A



## Appendix A

	Table 1. Project Components and Summation   East Fork of Pigeon Wetland / Project No. 94203														
Feature	Mitigation Approach	Quantity (Linear Footage/Acreage)	Mitigation Units (SMU/WMU)												
Stream															
Perennial Stream	Р	664	5:1	133											
East Fork of the Pigeon River	Р	1,411	5:1	282											
	Total:	2,075	Total:	415											
Wetland															
Bottomland Hardwood Forest	Е	2.26	2:1	1.13											
Bottomland Hardwood Forest	Р	11.69	5:1	2.338											
	Total	13.95	Total	3.468											

Table 2. Project Activity & Reporting History   Fort Fork of Birgon Wetland / Project No. 04203											
East Fork of Pigeon Wetland / Proje											
	Data	Actual									
	Collection	Completion									
Activity or Report	Complete	or Delivery									
Land Acquisition	-	Dec 2010									
Environmental Resource Technical Report	N/A	N/A									
Restoration Plan	N/A	March 2011									
Permit Date	N/A	N/A									
Initial Wetland Delineation	-	Oct 2010									
Initial Invasive Exotic Reconnaissance	-	Oct 2010									
USACE Jurisdictional Determination		Nov 2010									
Topographic Survey	-	Nov 2010									
Initial Mitigation Plan / As-built	-	March 2011									
Invasive Exotic Treatment	-	June 2012									
Invasive Exotic Treatment	-	Nov 2012									
Invasive Exotic Treatment	-	July 2013									
Invasive Exotic Treatment	-	Nov 2013									
Invasive Exotic Treatment	-	Dec 2013									
Wetland Planting	-	Dec 2013									
Final Mitigation Plan (Year 0 Monitoring - Baseline)	-	March 2014									
Invasive Exotic Treatment	-	July 2014									
Year 1 Monitoring	Oct 2014	Nov 2014									
Year 2 Monitoring	Dec 2015	Dec 2015									
Invasive Exotic Treatment (MY3)	-	Sep 2016									
Invasive Exotic Treatment (MY3)	-	Oct 2016									
Year 3 Monitoring	Oct 2016	Nov 2016									
Invasive Exotic Treatment (MY4)	-	May 2017									
Invasive Exotic Treatment (MY4)	-	Aug 2017									
Year 4 Monitoring	Oct 2017	Nov 2017									
Invasive Exotic Treatment (MY5)	-	June 2018									
Invasive Exotic Treatment (MY5)	-	Oct 2018									
Year 5 Monitoring	Nov 2018	Nov 2018									
N/A - Item does not apply.											

 $N\!/\!A$  - Item does not apply.

- Information Unavailable

### Appendix A

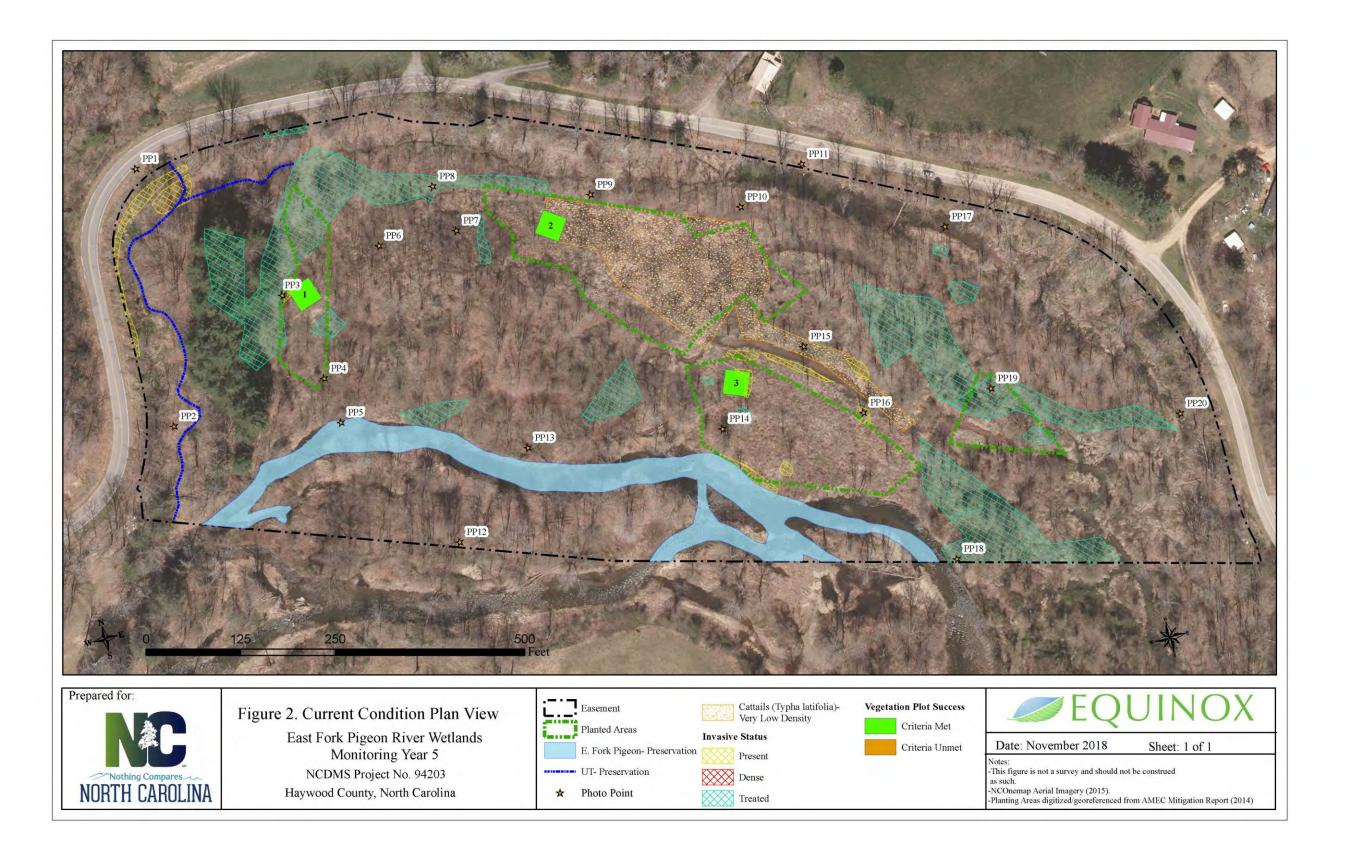
Table 3. Pro	ject Contacts
East Fork of the Pigeon W	/etland / Project No. 94203
Designer	AMEC Environment and Infrastructure, INC.
	4021 Stirrup Creek Drive, Suite 100
	Durham, North Carolina 27701
Primary Project Design POC	Richard Harmon (919)381-9909
Construction Contractor	N/A
	N/A
	N/A
Construction Contractor POC	N/A
Planting Contractor	Habitat Assessment and Restoration Professionals
	301 McCullough Drive, 4th Floor
	Charlotte, North Carolina 28262
Planting Contractor POC	(704) 841-2841
Monitoring Performers (Y0) - 2013	AMEC Environment and Infrastructure, INC.
	4021 Stirrup Creek Drive, Suite 100
	Durham, North Carolina 27701
Monitoring POC	Richard Harmon (919)381-9909
Monitoring Performers	Equinox
(Y1-Y5) - 2014- 2018	37 Haywood Street, Suite 100
	Asheville, North Carolina 28801
Monitoring POC	Drew Alderman (828) 253-6856
Invasive Control Contractor	Habitat Assessment and Restoration Professionals
2012-2014	301 McCullough Drive, 4th Floor
	Charlotte, North Carolina 28262
Invasive Contractor POC	(704) 841-2841
Invasive Control Contractor	Carolina Silvics
(Y2-Y5) - 2015-2018	908 Indian Trail Road
	Edenton, NC 27932
Invasive Contractor POC	(252) 482-8491

N/A - Item does not apply.

- Information Unavailable

# Appendix B Visual Assessment Data

# This Page Intentionally Left Blank



This Page Intentionally Left Blank

Table 4. Vegetation Condition Assessment   East Fork of the Pigeon Wetland / Project No. 94203													
Planted Acreage:	2.29												
Vegetation Category	Definitions	Number of Polygons	Combined Acreage	% of Planted Acreage									
1. Bare Areas	Very limited cover of both woody and herbaceous material.	N/A	0	0.00	0%								
2. Low Stem Density Areas	Woody stem densities clearly below target levels based on MY3, 4, or 5 stem count criteria.	Stipple Orange Dots White Background	0	0.00	0%								
	0	0.00	0%										
3. Areas of Poor Growth Rates or Vigor	N/A	0	0.00	0%									
		Cumulative Totals	0	0.00	0%								
Easement Acreage:	16.53												
Vegetation Category	Definitions	CCPV Depiction	Number of Polygons*	Combined Acreage*	% of Easement Acreage								
4. Invasive Areas of Concern	as of Concern Areas or points (if too small to render as polygons at map scale).		h - Present) 10		1%								
5. Easement Encroachment Areas	Areas or points (if too small to render as polygons at map scale).	Stipple Purple Dots White Background	0	0.00	0%								

\*Inludes treated areas (marked with green cross hatch on CCPV)

N/A - Item does not apply.



Permanent Photo Station 1 East/Southeast



Permanent Photo Station 2 West



Permanent Photo Station 4 North



Permanent Photo Station 5 Upstream



Permanent Photo Station 3 North



Permanent Photo Station 6 Southwest



Permanent Photo Station 7 East



Permanent Photo Station 10 South/Southwest



Permanent Photo Station 8 South/Southeast



Permanent Photo Station 11 Southeast



Permanent Photo Station 9 Southwest



Permanent Photo Station 12 East



Permanent Photo Station 13 Upstream



Permanent Photo Station 15 North



Permanent Photo Station 13 Downstream



Permanent Photo Station 16 West



East Fork Pigeon River-Permanent Photo Station 14 East/Southeast



Permanent Photo Station 17 Northwest



Permanent Photo Station 20 North



Permanent Photo Station 18 North/Northeast



Permanent Photo Station 19 South/Southwest

# Appendix C Vegetation Data

Table 5. Vegetation Plot Criteria AttainmentEast Fork Pigeon River Wetland / Project No. 94203											
Vegetation Plot ID	Vegetation Survival Threshold Met?	Tract Mean									
1	Yes										
2	Yes	100%									
3	3 Yes										

		Tab	le 6. Pla						s (Speci etland /					Mea	ins)																
	Current Plot Data (MY5 2018)										Annual Means																				
			Р	Plot 1			Plot 1			Plot 2			Plot 3		MY5 (2018)		8)	MY4	(201	7)	MY3 (2016)		6)	MY	2 (20	(2015)		MY1 (201		MY	(2014)
Scientific Name	Common Name	Species Type	PnoLS	PnoLS P-all T		PnoLS P-all		Т	PnoLS P-a		Т	PnoLS	PnoLS P-all		PnoLS	noLS P-all T		PnoLS	P-all	Т	PnoLS	P-all	Т	PnoLS	P-all	Т	PnoLS	P-all T			
Acer rubrum	Red Maple	Tree						4						4						2			1								
Acer rubrum var. rubrum	Red Maple	Tree															4									1					
Aesculus	Buckeye																						2	2		2					
Aesculus flava	Yellow Buckeye	Tree																		2											
Alnus serrulata	Hazel Alder	Shrub						4						4			3			1			1			1					
Cornus amomum	Silky Dogwood	Shrub				1	. 1	l 1				1	1	. 1	1	1	1	1	1	1	4	4	4 4	4 4	4	4	. 4	4			
Fraxinus pennsylvanica	Green Ash	Tree	4	4	5	4	4	4 4	4	4	6	12	12	15	12	12	12	13	13	17	14	14	14	14	14	14	12	12 1			
Lindera benzoin	Northern Spicebush	Shrub																					1								
Lindera benzoin var. benzoin	Northern Spicebush	Shrub																								1					
Liriodendron tulipifera var. tulipifera	Tulip-tree, Yellow Poplar, Whitewood	Tree																									6	6			
Morus rubra	Red Mulberry	Tree																		4			1			1					
Nyssa sylvatica	Blackgum	Tree	5	5	5				1	1	1	6	6	6 6	6	6	6	6	6	6	1(	) 10	) 10	10	10	10	12	12 1			
Platanus occidentalis	American Sycamore	Tree			1									1									1								
Platanus occidentalis var. occidentalis	Sycamore, Plane-tree	Tree	12	12	12	2	2 2	2 2	2	2	2	16	16	16	16	16	16	18	18	18	22	2 22	2 22	22	22	23	24	24 2			
Salix caroliniana	Coastal Plain Willow	Tree																		3											
Salix nigra	Black Willow	Tree						5			10			15			18			18			22			22					
Sambucus	Elderberry	Shrub																					2			2					
Sambucus canadensis	Common Elderberry	Shrub																			1	. 1	1	. 1	1	1	1	1			
		Stem count	21	21	23	7	1 7	7 20	7	7	19	35	35	62	35	35	60	38	38	72	51	51	82	51	51	82	. 59	59 5			
		size (ares)		1			1			1			3			3			3			3			3			3			
		size (ACRES)		).02		(	0.02		0.02			0.07		0.07 0.07		0.07 0.07				0.07			0.07		(	0.07					
		Species count	3	3	4	3	3	6 6	3	3	4	4	4	8	4	4	7	4	4	10	5	5	5 13	5	5	12	. 6	6			
	Ste	ems per ACRE	850	850	931	283	283	809	283	283	769	472	472	836	472	472	809	513	513	971	688	688	3 1106	688	688	1106	796	796 79			

<sup>1</sup>PnoLS: No livestakes included in tally; P-all: All planted stems included in tally; T: Total stems including recruitment.

Color for Density

Exceeds requirements by 10% Exceeds requirements, but by less than 10% Fails to meet requirements, by less than 10% Fails to meet requirements by more than 10% Recruit Stems

East Fork Pigeon River Site NCDMS Project No. 94203 Monitoring Year 5 of 5

### Appendix C




Vegetation Monitoring Plot 1 Monitoring Year 5 – October 5, 2018



Vegetation Monitoring Plot 2 Monitoring Year 5 – October 5, 2018

## Appendix C



Vegetation Monitoring Plot 3 Monitoring Year 5 – October 5, 2018