### South Fork Site Wetland Restoration Monitoring Report Project # 93507 Monitoring Year 01 2010



Submitted to:



NCDENR-EEP, 1652 Mail Service Center, Raleigh, NC 27699-1652

Construction Completed: May 2005 Gauges Installed: April 2010 Submitted: December 2010



Landmark Center II, Suite 220 4601 Six Forks Road Raleigh, NC 27609 Phone: (919) 783-9214 Fax: (919) 783-9266

Project Manager: Adam Spiller Email: adam.spiller@kci.com Project No: 12071067D\_SF10

#### **TABLE OF CONTENTS**

1.0	EXECUTIVE SUMMARY / PROJECT ABSTRACT	1
2.0	METHODOLOGY	2
3.0	REFERENCES	2

#### APPENDIX A – GENERAL FIGURES AND TABLES

Figure 1.	Vicinity Map	4
Figure 2.	Current Condition Plan View	5
Table 1a.	Project Components	7
Table 1b.	Component Summations	8
Table 2.	Project Activity and Reporting History	8
Table 3.	Project Contacts	8
Table 4.	Project Attributes	9

#### **APPENDIX B – SITE PHOTOS**

Wetland / Gauge Location Photos	11
---------------------------------	----

#### **APPENDIX C – HYDROLOGIC DATA**

30-70 Precipita	tion Graph	.15
Wetland Gaug	e Plots	.16
Table 5.	Wetland Gauge Attainment Data	.23

#### 1.0 EXECUTIVE SUMMARY / PROJECT ABSTRACT

The South Fork Site is located in southern Catawba County, North Carolina, approximately five miles southwest of Newton, and is in the Northern Inner Piedmont ecoregion of the Piedmont physiographic province. The project is located in USGS Hydrologic Unit 03050102-04-0010 of the Catawba River Basin. The site is made up of two parcels (denoted here as Northern and Southern) that are approximately 1,500 feet apart. Most of the site had been historically cleared of vegetation, but portions of sparse forest were left adjacent to some of the existing streams. The rest of the site was planted with native vegetation as part of the stream restoration.

The South Fork Restoration Site was completed in May 2005 as a stream restoration site. The 68-acre site is a full delivery project provided for the North Carolina Ecosystem Enhancement Program (EEP) by EBX-Neuse-I, LLC (EBX). During the full delivery process, wetland credits were not requested and were not a part of the contract with EBX. KCI conducted a wetland feasibility study of the South Fork Site for the NC EEP in 2009 to determine the extent of the wetlands on the site. This study found that the stream restoration project created, restored, and enhanced some wetlands, while other wetlands unaffected by the stream project were preserved as part of the conservation easement. These wetlands are available as potential mitigation credit for the EEP.

The wetland component of the site does not have a vegetation success criterion, so vegetation monitoring is not a part of this monitoring report. The entire site was planted with native vegetation as a part of the stream restoration project and this site is currently being monitored for vegetative success. The stream monitoring reports have reported that the site has been meeting the project's vegetation success criterion. This report provides photos of the areas where the gauges are installed as a qualitative record of the wetland conditions.

Seven gauges have been established within the created wetlands. Data were collected bi-monthly from the gauges over the monitoring period. The gauges are installed in representative wetlands, which reflect the different hydrology regimes found at the site. The gauges are installed in Wetlands 1, 5, 7, 11, 18, 28, and 33. During the 2010 growing season all of the gauges met the success criteria of having saturated soil conditions occurring within 12 inches of the ground surface for a minimum of 10% (22 days) of the 225 day growing season (March 25 to November 4) during average climatic conditions. The daily rainfall data obtained from a local weather station shows that the area had average rainfall during the 2010 growing season.

Summary information/data related to the occurrence of items such as beaver or encroachment and statistics related to performance of various project and monitoring elements can be found in the tables and figures in the report appendices. Narrative background and supporting information formerly found in these reports can be found in the mitigation and restoration plan documents available on the EEPs website. All raw data supporting the tables and figures in the appendices are available upon request.

#### 2.0 <u>METHODOLOGY</u>

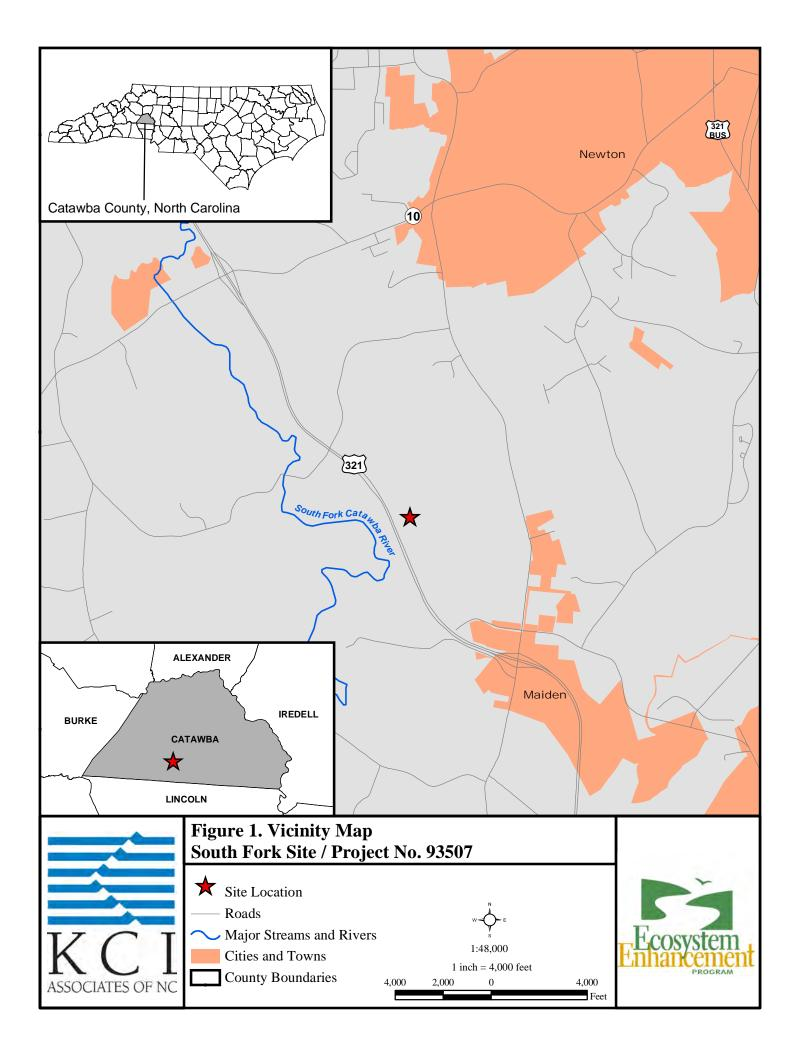
RDS Ecotone gauges provided by the EEP are downloaded on a bi-monthly basis to monitor the wetland hydrology.

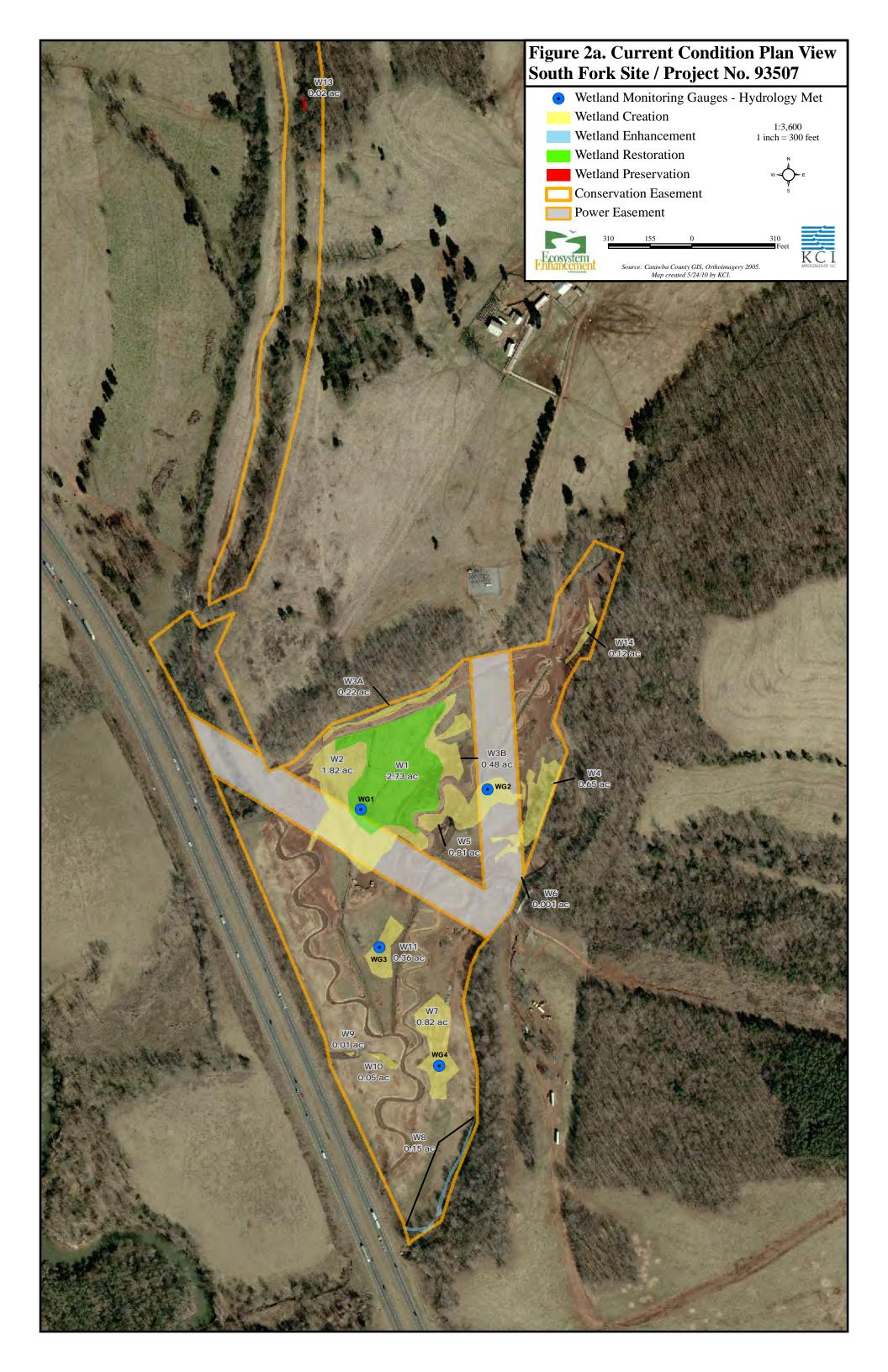
#### 3.0 <u>REFERENCES</u>

KCI. 2009. South Fork Wetland Feasibility Memo. Produced for the EEP. Raleigh, NC.

# **APPENDIX** A

General Figures and Tables





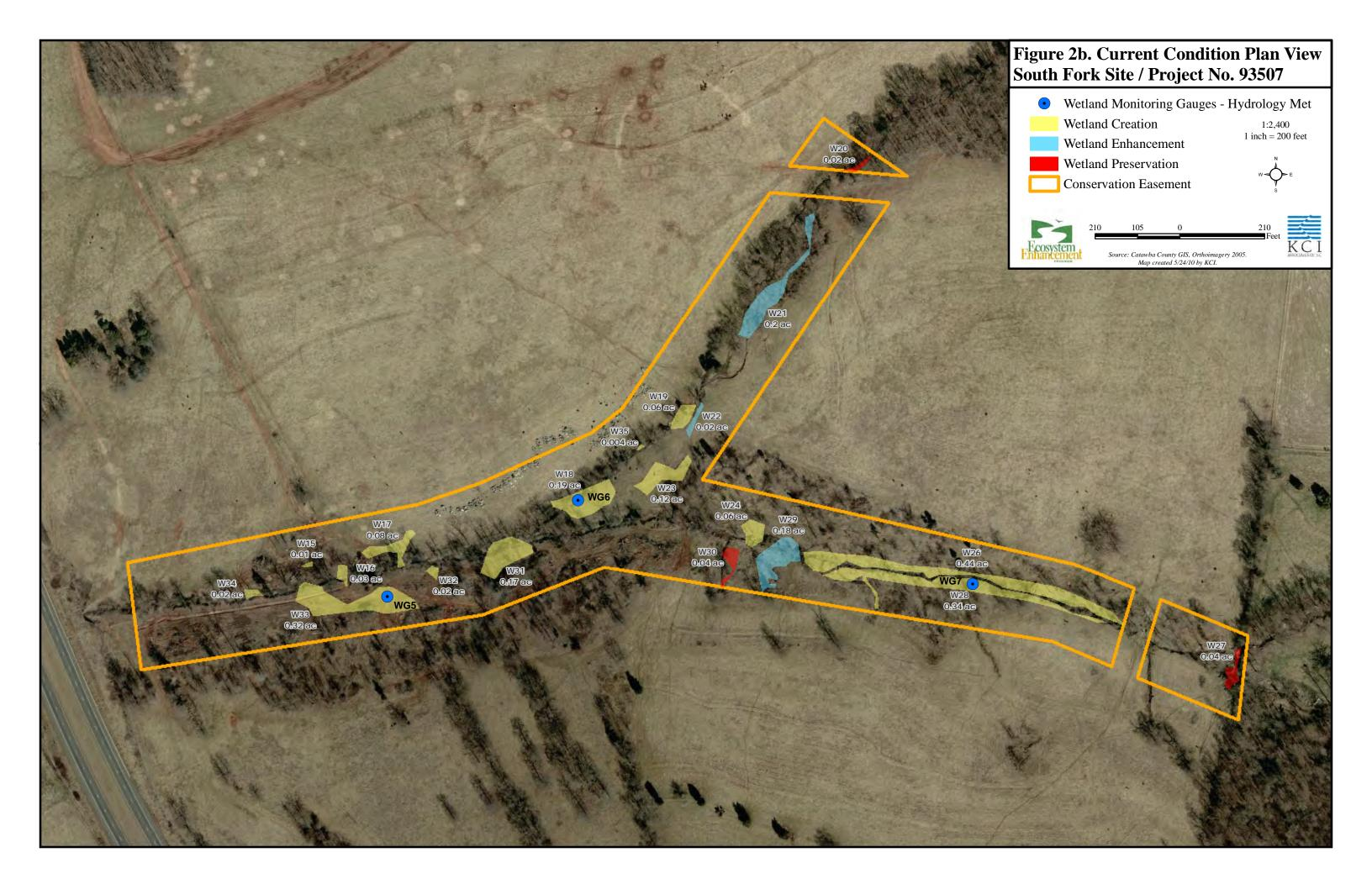


	Table 1a. Project Components					
	South Fork Site / Project No. 93507					
Wetland Unit	Riparian or Non- Riparian	Wetland Creation (ac)	Wetland Enhancement (ac)	Wetland Restoration (ac)	Wetland Preservation (ac)	Notes
W1	Riparian			2.73		Wetland restored by raising stream bed elevation thus blocking outflow of ditches. Wetland has been planted with trees, but many areas remain open and covered by herbaceous vegetation.
W2	Riparian	1.82				Wetland created by raising stream bed elevation thus blocking outflow from ditches. Wetland has been planted with trees, but many areas remain open and covered by herbaceous vegetation.
W3A	Riparian	0.22				Wetland created by digging ditch along toe of slope for spoil to construct utility and owner access road. Wetland dominated by herbaceous/shrub
W3B	Riparian	0.48				vegetation. Wetland created by raising stream bed elevation thus blocking outflow from ditches. Wetland has been planted with trees, but many areas remain
W4	Riparian	0.65				open and covered by herbaceous vegetation. Wetland created by installing ditch plugs and raising stream bed elevation thus blocking outflow from ditches. Wetland is forested.
W5	Riparian	0.81				Wetland created by raising stream bed elevation thus blocking outflow from ditches. Wetland has been planted with trees, but many areas remain
W6	Riparian	0.001				open and covered by herbaceous vegetation. Wetland created by raising stream bed elevation and grading floodplain at confluence of ditch. Wetland dominated by herbaceous/shrub
		0.02				vegetation. Depressional wetland created by grading new channel at higher elevation and only partially filling old channel. Wetland has been planted with
W7	Riparian	0.82				trees, but many areas remain open and covered by herbaceous vegetation.
W8	Non-Riparian		0.15			Originally a natural wetland that was excavated then blocked during stream construction, which enhanced the wetland's hydrology. Wetland is
W9	Non-Riparian	0.01				Depressional wetland created for stormwater runoff. Has significant aquatic function. Wetland is predominantly covered by forest.
W10	Riparian	0.05				Depressional stormwater wetland created by blocking the outlet with fill while grading new channel at higher elevation. Wetland is predominantly covered by forest.
W11	Riparian	0.36				Depressional wetland created by grading new channel at higher elevation during stream construction and only partially filling old channel. Wetland has been planted with trees, but many areas remain open and covered by herbaceous vegetation.
W13	Riparian				0.02	Natural wetland formed from hillside seepage coming onto floodplain bench. Wetland is forested.
W14	Riparian	0.12				Depressional wetland created by grading floodplain and constructing new channel at a higher elevation. Stream overflow and seepage through left bank is retained in graded depressional floodplain. Wetland has been planted with trees.
W15	Riparian	0.01				Wetland created by floodplain grading and vernal pool construction in floodplain. Wetland has been planted with trees and is partially forested.
W16	Riparian	0.03				Wetland created by floodplain grading, vernal pool construction in floodplain and in-stream structures. Wetland has been planted with trees and is partially forested.
W17	Riparian	0.08				Wetland created by floodplain grading, vernal pool construction in floodplain and in-stream structures. Wetland has been planted with trees and is partially forested.
W18	Riparian	0.19				Wetland created by floodplain grading, vernal pool construction in floodplain and in-stream structures. Wetland has been planted with trees and is partially forested.
W19	Riparian	0.06				Wetland created by floodplain grading, vernal pool construction in floodplain and in-stream structures. Wetland has been planted with trees and is
W20	Riparian				0.02	partially forested. Natural wetland along floodplain of stream.Wetland is forested.
W20 W21	Riparian		0.20		0.02	Natural wetland along stream fed from hillside seeps and enhanced by construction of in-stream structures. Wetland is partially forested.
W22	Riparian		0.02			Natural wetland along stream enhanced by the construction of in-stream structures. Wetland has been planted with trees and is partially forested.
W23	Riparian	0.12				Wetland created by raising stream bed elevation onto abandoned floodplain with in-stream structures. Wetland has been planted with trees and is
	1					covered by herbaceous/shrub vegetation. Wetland created by raising stream bed elevation, floodplain grading and vernal pool construction. Also receives hydrology from hillside seepage
W24	Riparian	0.06				along toeslope. Wetland has been planted with trees and is covered by herbaceous/shrub vegetation.
W26	Riparian	0.44				Wetland created by connecting floodplain elevation and bankfull elevation. Wetland has been planted with trees and is covered by herbaceous/shrub vegetation.
W27	Riparian				0.04	Natural headwater wetland fed by hillside seepage that is adjacent to stream. Wetland is forested.
W28	Riparian	0.34				Wetland created by excavating new floodplain at the existing bankfull elevation. Hillside and groundwater seepage supports wetland. Wetland has been planted with trees and is covered by herbaceous/shrub vegetation.
W29	Riparian		0.18			Natural wetland along new channel fed from hillside seeps and hydrologically enhanced by construction of in-stream structures, which raised the local water table. Wetland has been planted with trees and is partially forested.
W30	Riparian				0.04	Natural wetland fed by hillside seepage. Wetland has been planted with trees and is partially forested.
W31	Riparian	0.17				Wetland created by floodplain grading, floodplain pool construction and the construction of in-stream structures. Wetland has been planted with trees and is covered with herbaceous/shrub vegetation.
W32	Riparian	0.02				Wetland created by grading and vernal pool construction in floodplain. Wetland has been planted with trees and is covered with herbaceous/shrub vegetation.
W33	Non-Riparian	0.32				Wetland created by excavating uplands, floodplain grading and enhanced by construction of in-stream structures to raise stream bed elevations.
W34	Riparian	0.02				Wetland has been planted with trees and is partially forested and partially covered with cattails. Wetland created by grading, vernal pool construction and enhanced by construction of in-stream structures to raise stream bed elevations.
W35	Riparian	0.004				Wetland has been planted with trees and is covered with herbaceous/shrub vegetation. Wetland created by grading, vernal pool construction in floodplain and enhanced by construction of in-stream structures. Wetland has been
	1 ···		0.55	2 7 2	0.12	planted with trees and is covered with herbaceous/shrub vegetation.
Total	1	7.21	0.55	2.73	0.12	

Table 1b. Component SummationsSouth Fork Site / Project No. 93507								
Restoration Level Stream (lf)		<b>Riparian Wetland (Ac)</b>		Non-Ripar (Ac)	Upland (Ac)	Buffer (Ac)	BMP	
		Riverine	Non-Riverine					
Restoration		2.73	0	0				
Enhancement		0.40	0	0.15				
Creation		6.88	0	0.33				
Preservation		0.12	0	0				
Totola		10.13	0					
Totals		10.13		0.48				

Table 2. Project Activity & Reporting HistorySouth Fork Site / Project No. 93507				
Activity or Report	Data Collection Complete	Actual Completion or Delivery		
Stream Restoration Plan		July 2004		
Planting		April 2005		
Site Construction		May 2005		
Stream As-built Report		July 2005		
Year 1 Stream Monitoring		Nov 2005		
Year 2 Stream Monitoring		Nov 2006		
Year 3 Stream Monitoring	Sep 2007	Nov 2007		
Year 4 Stream Monitoring		Nov 2008		
Year 5 Stream Monitoring		Nov 2009		
Wetland Feasibility Study	March - Nov 2009	Dec 2009		
Wetland Monitoring Gauges Installed		Apr 2010		
Baseline Wetland Monitoring Report		Jun 2010		
Year 1 Wetland Monitoring	Nov 2010	Dec 2010		

Table 3. Project ContactsSouth Fork Site / Project No. 93507			
Full Delivery Provider	EBX-Neuse 1, LLC		
	909 Capability Drive, Suite 3100		
	Raleigh, NC 27606		
Primary Project Design POC	Norton Webster (919) 829-9909		
Designer	Buck Engineering		
Primary Project Design POC	Kevin Tweedy (919) 463-5488		
Stream Monitoring Performers	WK Dickson and Co., Inc		
Monitoring POC	Daniel Ingram (919) 782-0495		
Wetland Feasibility and	KCI Associates of NC, PA		
Monitoring Performers	4601 Six Forks Road, Suite 220		
_	Raleigh, NC 27609		
Monitoring POC	Adam Spiller (919) 783-9214		

Table 4 P	roject Attributes		
	e / Project No. 93507		
Project County		a County	
Physiographic Region		Imont	
Ecoregion		ner Piedmont	
River Basin		awba	
USGS HUC		02040010	
NCDWQ Sub-Basin		08-35	
Within Extent of EEP Watershed Plan		No	
WRC Class		arm	
% of Project Easement Demarcated		0%	
Beaver Activity Observed During Design Phase		lo	
	·		
Restoration Co	omponent Attributes		
	Northern Parcel	Southern Parcel	
Drainage Area (sq.mi.)	1.8	0.4	
Stream Order	N/A	N/A	
Restored Length (feet)	N/A	N/A	
Perennial or Intermittent	N/A	N/A	
Watershed Type	Rural	Rural	
Watershed LULC Distribution		•	
Forest/Wetland		-	
Pasture/Managed Herbaceous		-	
Developed		-	
Watershed Impervious Cover	<	5%	
NCDWQ AU/Index Number	11-12	9-(0.5)	
NCDWQ Classification	W	S-V	
303d Listed	Ν	No	
Upstream of 303d Listed Segment	Ν	No	
Reasons for 303d Listing or Stressor	N	I/A	
Total Acreage of Easement	68.0		
Total Vegetated Acreage within Easement	65	8.0	
Total Planted Acreage as Part of Restoration		-	
Rosgen Classification of Pre-Existing	N/A	N/A	
Rosgen Classification of As-Built	N/A	N/A	
Valley Type	II / VIII / X	II / VII	
Valley Slope	0.002	0.021	
Valley Side Slope Range	_	-	
Valley Toe Slope Range	-	-	
Cowardin Classification	-	-	
Trout Waters Designation	No		
Species of Concern, Endangered, Etc.	N	one	
Dominant Soil Series and Characteristics			
Series	Chev	wacla	
Depth		-	
Clay%	-	-	
K	-	-	
Т	_	-	

### **APPENDIX B**

Site Photos



Gauge 1 – Wetland #2, 4/8/2010



Gauge 1 – Wetland #2, 11/16/2010



Gauge 2 – Wetland #1, 4/8/2010



Gauge 2 – Wetland #1, 11/16/2010



Gauge 3 – Wetland #7, 4/8/2010



Gauge 3 – Wetland #7, 11/16/2010


South Fork Site EEP Project # 93507



Gauge 4 – Wetland #19, 4/8/2010



Gauge 4 – Wetland #19, 11/16/2010



Gauge 5 – Wetland #12, 4/8/2010



Gauge 5 – Wetland #12, 11/16/2010



Gauge 6 – Wetland #13, 4/8/2010



Gauge 6 – Wetland #13, 11/16/2010



Gauge 7 – Wetland #13, 4/8/2010

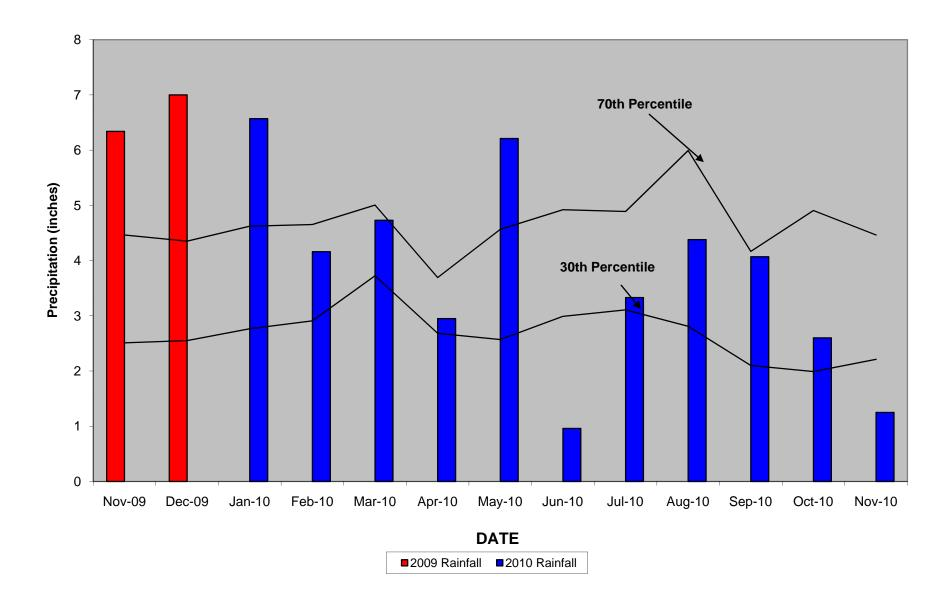


Gauge 7 – Wetland #13, 11/16/2010

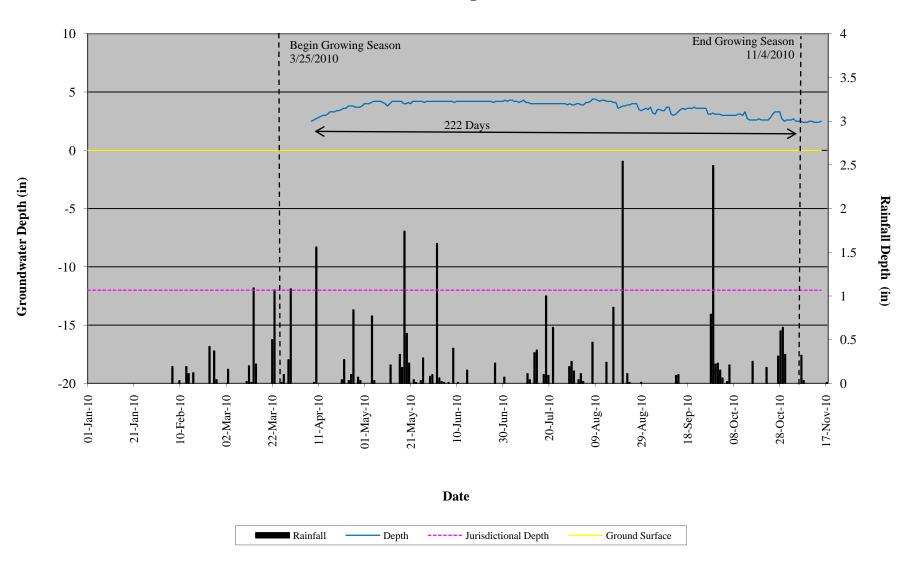
## **APPENDIX C**

Hydrologic Data

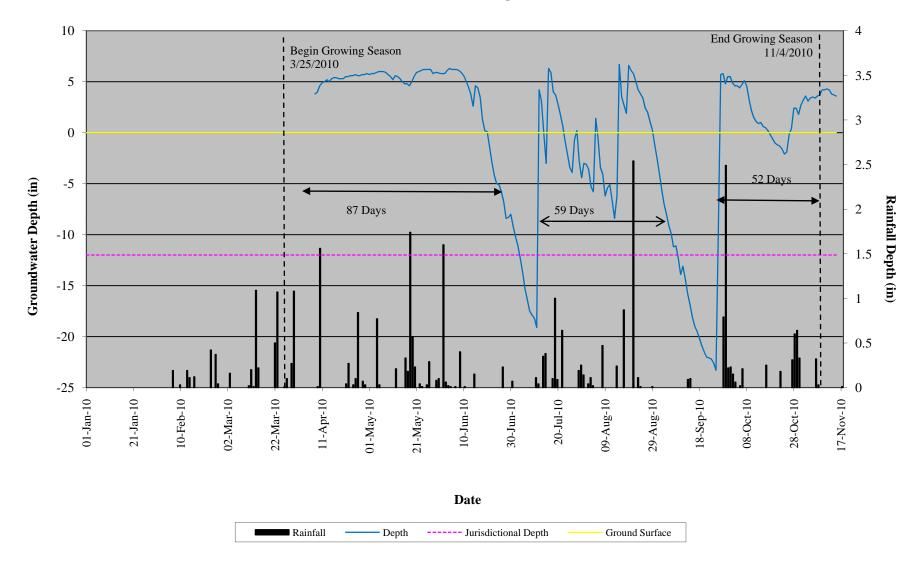
South Fork 30-70 Percentile Graph Lincolnton, NC



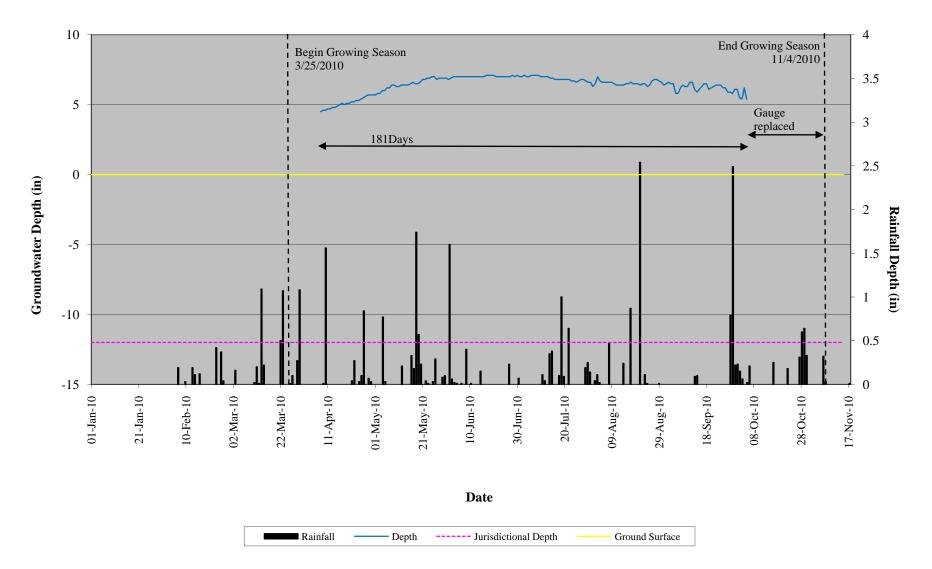
#### South Fork Wetland Monitoring Groundwater Gauge #1 (Wetland #14)



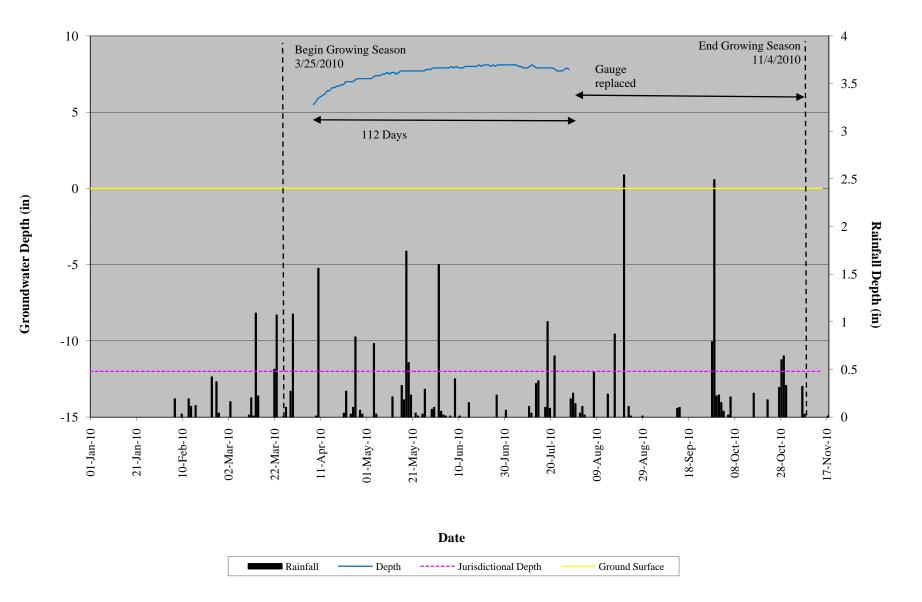
South Fork Wetland Monitoring Groundwater Gauge #2 (Wetland #1)



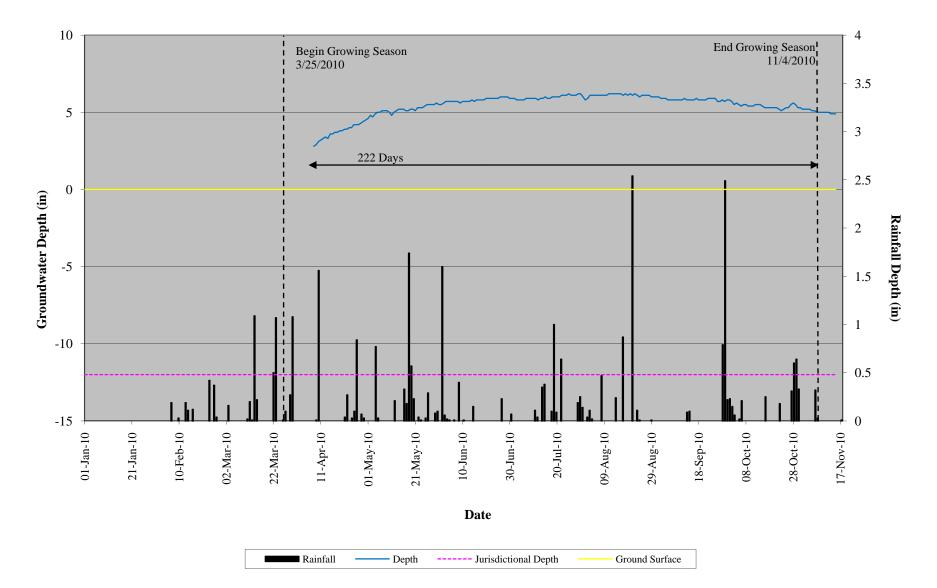
South Fork Wetland Monitoring Groundwater Gauge #3 (Wetland #11)

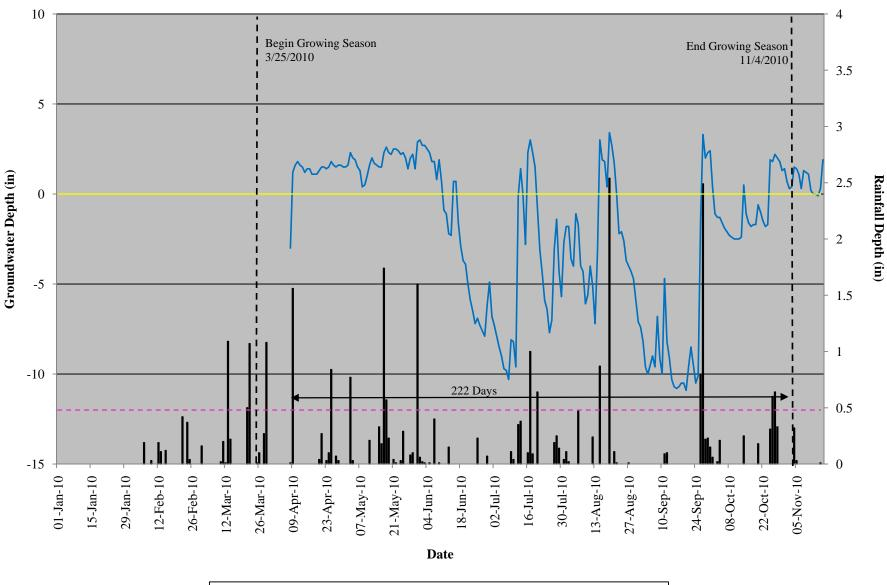


South Fork Wetland Monitoring Groundwater Gauge #4 (Wetland #7)



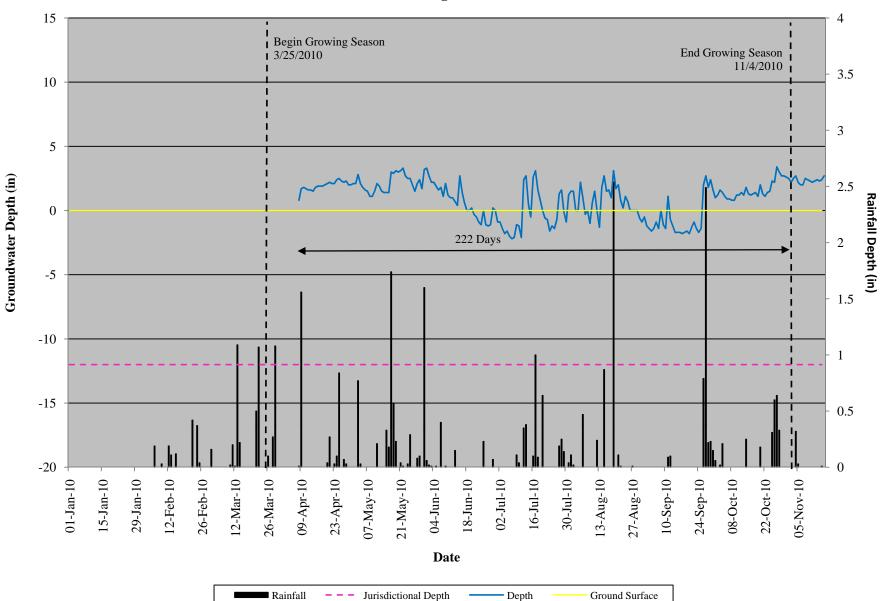
#### South Fork Wetland Monitoring Groundwater Gauge #5 (Wetland #33)





South Fork Wetland Monitoring Groundwater Gauge #6 (Wetland #18)

Rainfall ---- Jurisdictional Depth — Depth Ground Surface



#### South Fork Wetland Monitoring Groundwater Gauge #7 (Wetland #28)

Table 5. Wetland Gauge Attainment DataSouth Fork Site / Project No. 93507				
Gauge	Success Criteria Achieved / Max Consecutive Days During Growing Seasor (Percentage)			
	Year 1 (2010)			
Causa 1	Yes/222			
Gauge 1	(99%)			
Course 2	Yes/87			
Gauge 2	(39%)			
Gauge 3	Yes/181			
Gauge 5	(80%)			
Gauge 4	Yes/112			
Guuge +	(50%)			
Gauge 5	Yes/222			
Guuge 5	(99%)			
Gauge 6	Yes/222			
	(99%)			
Gauge 7	Yes/222			
	(99%)			