
CITY OF GOLDSBORO, NC **VICINITY MAP**

I. ELISABETH G. TURNER, AS A DULY REGISTERED PROFESSIONAL LAND IS AN ACCURATE AND COMPLETE REPRESENTATION OF WHAT WAS ELEVATIONS SHOWN THUS ARE AS-BUILT CONDITIONS EXCEPT WHERE

THE FOLLOWING INFORMATION WAS USED TO PERFORM THE SURVEY

- (1) CLASS OF SURVEY: CLASS C
- (2) POSITIONAL ACCURACY AT 95% CONFIDENCE LEVEL:
- HORIZONTAL= 0.038 USFT, VERTICAL= 0.056 USFT (3) TYPE OF GPS FIELD PROCEDURE: REAL-TIME KINEMATIC/VRS
- (4) DATES OF SURVEY: APRIL 30 & MAY 15, 2013
- (5) DATUM/EPOCH: NAD83 (2011)
- (6) PUBLISHED/FIXED-CONTROL USE: EXISTING NAD83(2007) CONTROL POINT #2 NORTHING= 592300.10 USFT, EASTING= 2299662.30 USFT, ELEV= 79.44 USFT
- (7) GEOID MODEL: GEOID 12
- (8) COMBINED GRID FACTOR: 0.99987510



GENERAL NOTES

- 1. ALL DISTANCES ARE HORIZONTAL UNLESS OTHERWISE NOTED.
- 2. THE VERTICAL DATUM IS NAVD88.
- 3. THE BASIS OF BEARINGS IS NCGS STATE PLANE GRID COORDINATES NAD83 (NSRS 2007) DATUM.
- 4. CONTROL IS BASED ON EXISTING CONTROL DATA AS SHOWN ON SHEET 3 OF THE DESIGN PLANS AND RECOVERED DURING THE CONSTRUCTION & AS-BUILT SURVEYS. ADDITIONAL CONTROL ESTABLISHED USING GPS/RTK METHODS PRIOR TO CONSTRUCTION. THE CONTROL POINTS USED DURING THE AS-BUILT SURVEY ARE LISTED ON SHEET 1.
- 5. THIS MAP IS NOT FOR RECORDATION, SALES, OR CONVEYANCES AND DOES NOT COMPLY WITH G.S. 47-30 MAPPING REQUIREMENTS.
- 6. THE SOLE PURPOSE OF THIS SURVEY IS TO SHOW THE CONSTRUCTED STREAM AND THE FEATURES RELATED TO THE RESTORATION PROJECT.
- 7. THE LONGITUDINAL STATIONING SHOWN ON THE PLAN VIEW AND PROFILE IS THE AS-BUILT SURVEY LENGTH WHICH MAY VARY FROM THE DESIGN LENGTH.
- 8. FEATURES OUTSIDE THE AS-BUILT LIMITS OF DISTURBANCE INCLUDING BUT NOT LIMITED TO EXISTING UTILITIES, EASEMENTS, DRAINAGE, & PROPERTY LINES WERE NOT LOCATED BY TURNER LAND SURVEYING, PLLC AND WERE NOT PROVIDED BY DESIGNER.
- 9. CONSERVATION EASEMENT LINE SHOWN PROVIDED BY EEP AND WAS NOT SURVEYED BY TURNER LAND SURVEYING, PLLC. 10. FOR CONSERVATION EASEMENT REFERENCE SEE THE MAP TITLED "CONSERVATION
- EASEMENT SURVEY FOR THE STATE OF NORTH CAROLINA, ECOSYSTEM ENHANCEMENT PROGRAM, UT TO NEUSE (THE BIG DITCH)" BY JON ERIC DAVIS, PLS L-3464, OF SEPI ENGINEERING LOCATED IN PLAT CABINET N. SLIDE 46 D & E AS RECORDED IN THE WAYNE COUNTY REGISTER OF DEEDS. FOR CONSERVATION EASEMENT REVISION SEE ALSO DB 2871. PAGE 720.
- 11. ALL TREES SHOWN ARE PLANTED BALL & BURLAP UNLESS OTHERWISE NOTED.

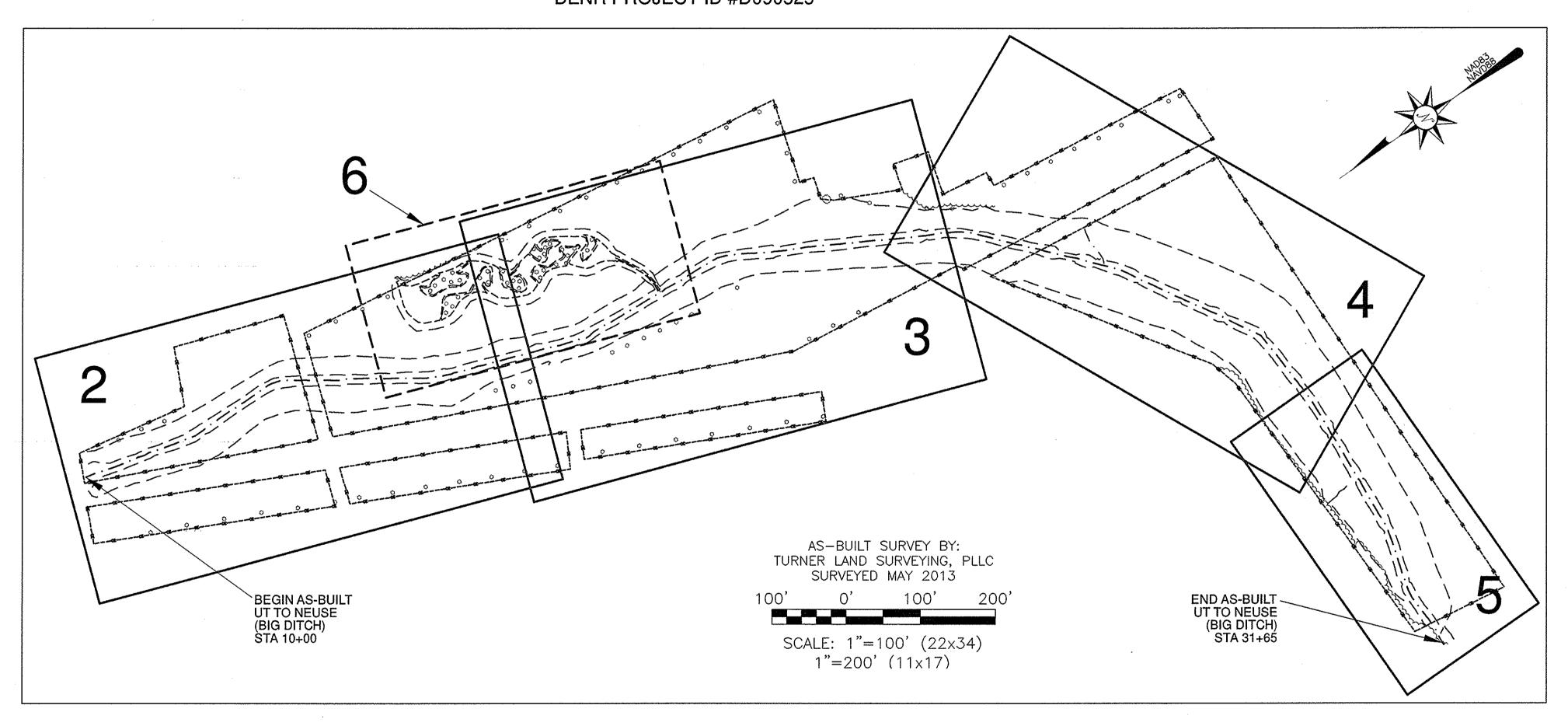
AS-BUILT CONTROL POINTS

PT.#	Northing(Y)	Easting(X)	Elev(Z)	Description
2 "	592300.10 [°]	2299662.30	79.4 4 ´	CP(EIP OPUS)
12	592628.84	2299741.70	78.35	TLS#12 NAIL
20	591913.17	2299544.32	81.60	TLS#20 NAIL
21	591788.95	2299031.07	76.27	TLS#21 NAIL

AS-BUILT SURVEY OF UT TO NEUSE (BIG DITCH) STREAM RESTORATION PROJECT

WAYNE COUNTY, NC

SCO PROJECT NO. #090776201 EEP PROJECT ID #92682 DENR PROJECT ID #D090525



SHEET INDEX

SHEET 1 - TITLE, VICINITY MAP, AND SHEET INDEX

SHEET 2 - PLAN & PROFILE STA 10+00 TO 16+00

SHEET 3 - PLAN & PROFILE STA 16+00 TO 22+00

SHEET 4 - PLAN & PROFILE STA 22+00 TO 28+00

SHEET 5 - PLAN & PROFILE STA 28+00 TO 31+65

SHEET 6 - PLAN VIEW STORMWATER WETLAND

REFERENCES:

NORTH CAROLINA ECOSYSTEM **ENHANCEMENT PROGRAM** 217 WEST JONES ST., SUITE 3000A RALEIGH, NC 27603 (919)707-8976 EEP PROJ. MANAGER: JESSICA KEMP

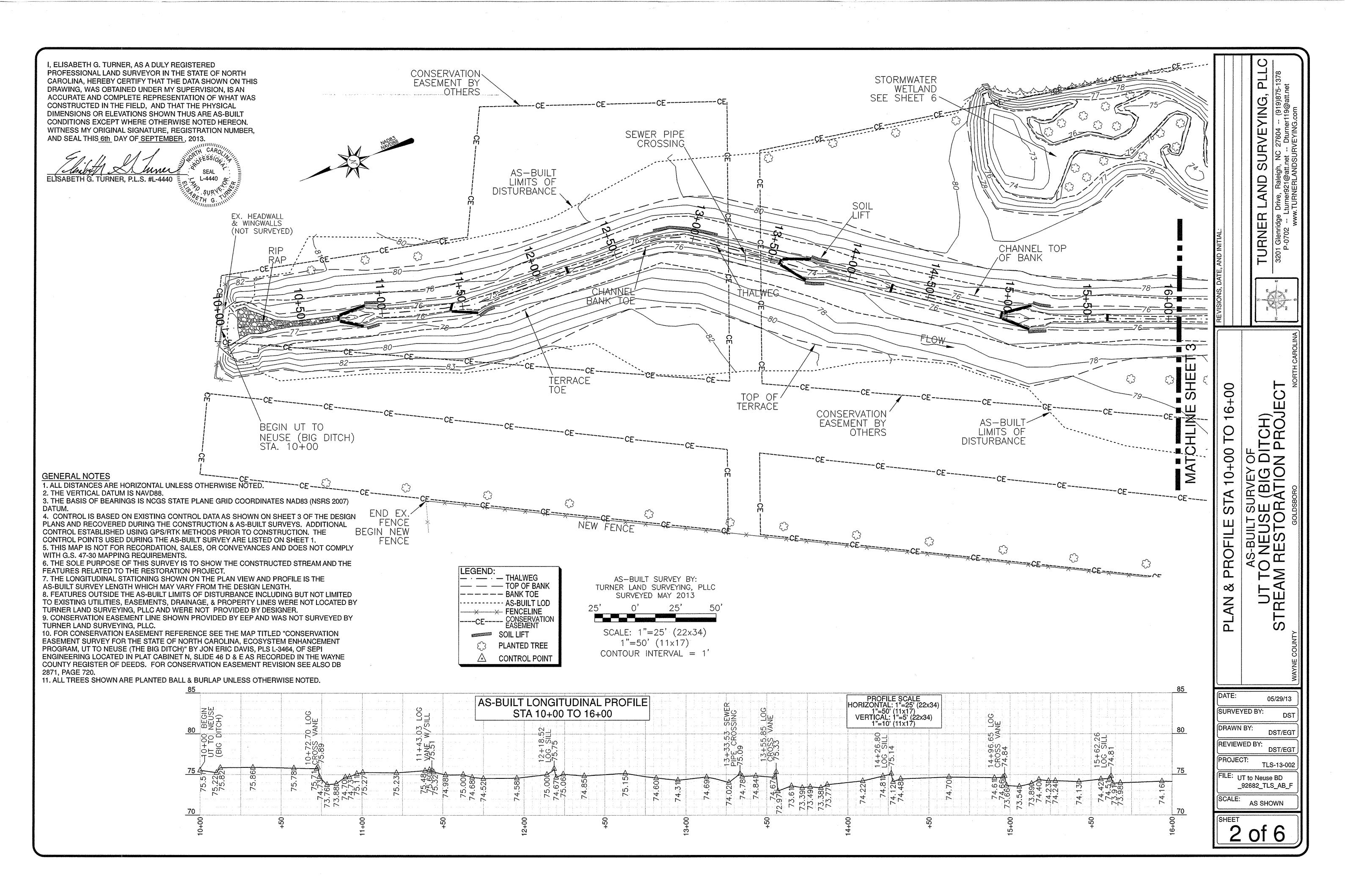
CONTRACTOR:
CAROLINA ENVIRONMENTAL CONTRACTING, INC. MOUNT AIRY, NC (336)320-3849

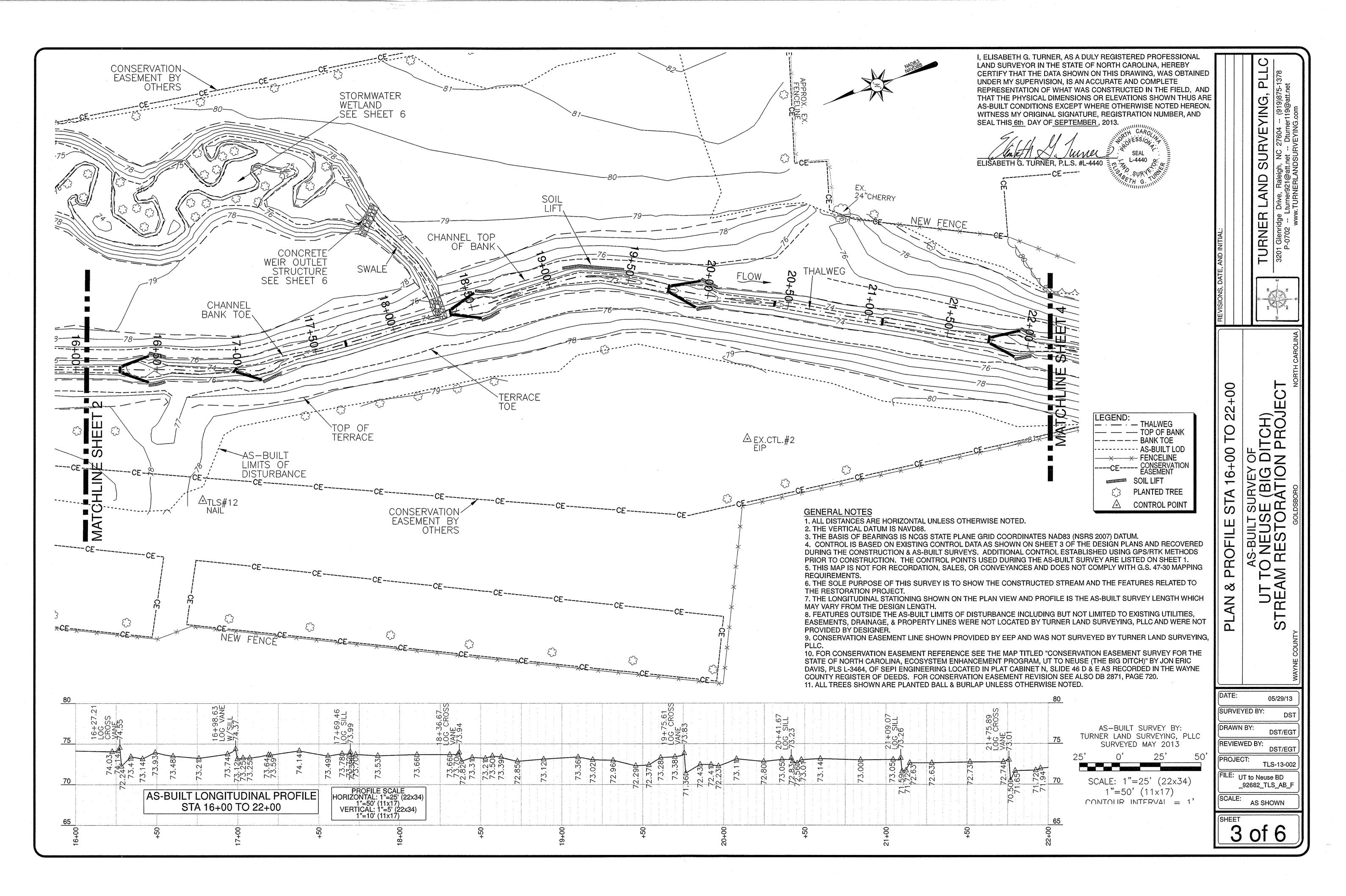
<u>DESIGNER:</u> FLORENCE & HUTCHESON **CONSULTING ENGINEERS** RALEIGH, NC (919)851-6066

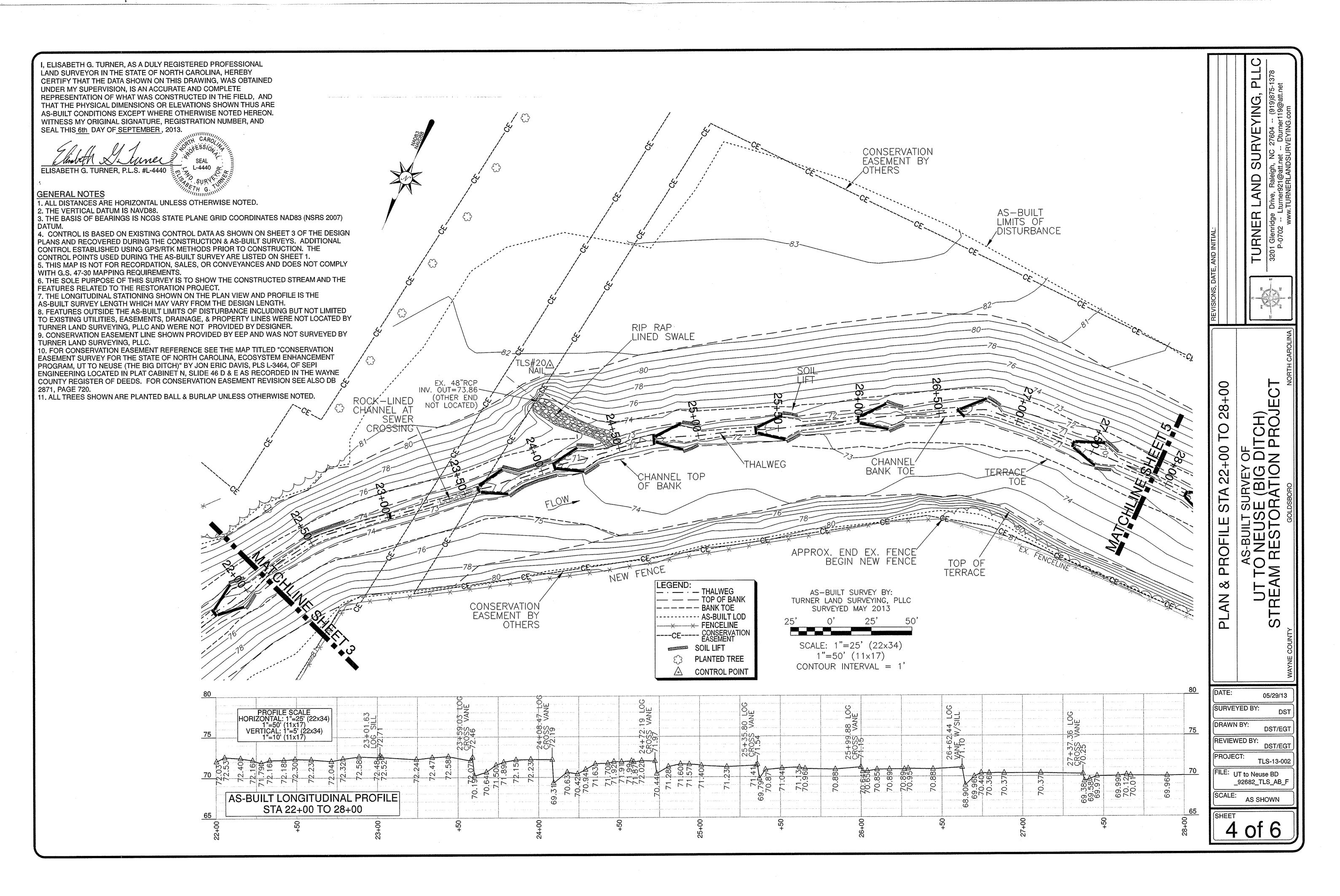
T INDEX AS-BUILT S TO NEUSE A RESTOR VICINITY - \square

05/29/13 SURVEYED BY: DRAWN BY: DST/EGT REVIEWED BY: DST/EGT PROJECT: TLS-13-002 FILE: UT to Neuse BD _92682_TLS_AB_F SCALE: AS SHOWN

of 6





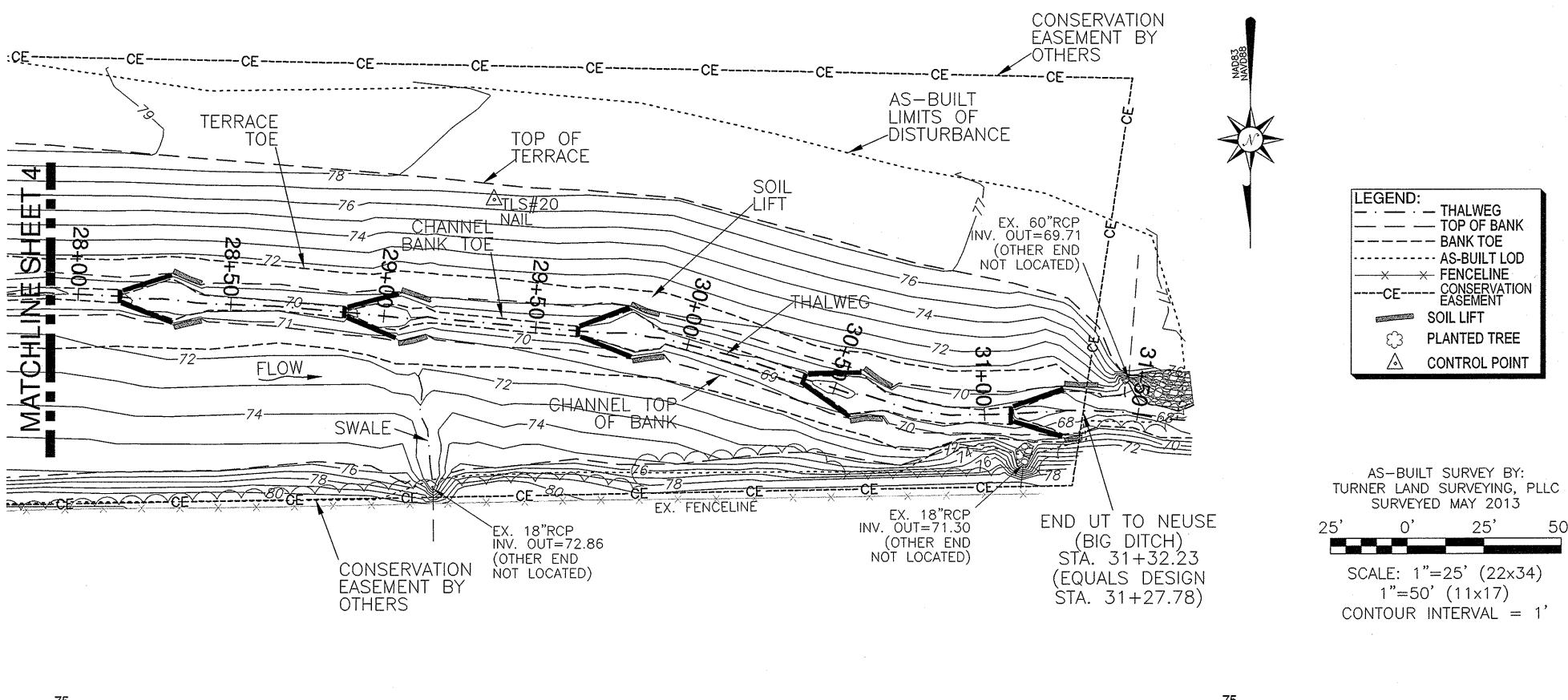


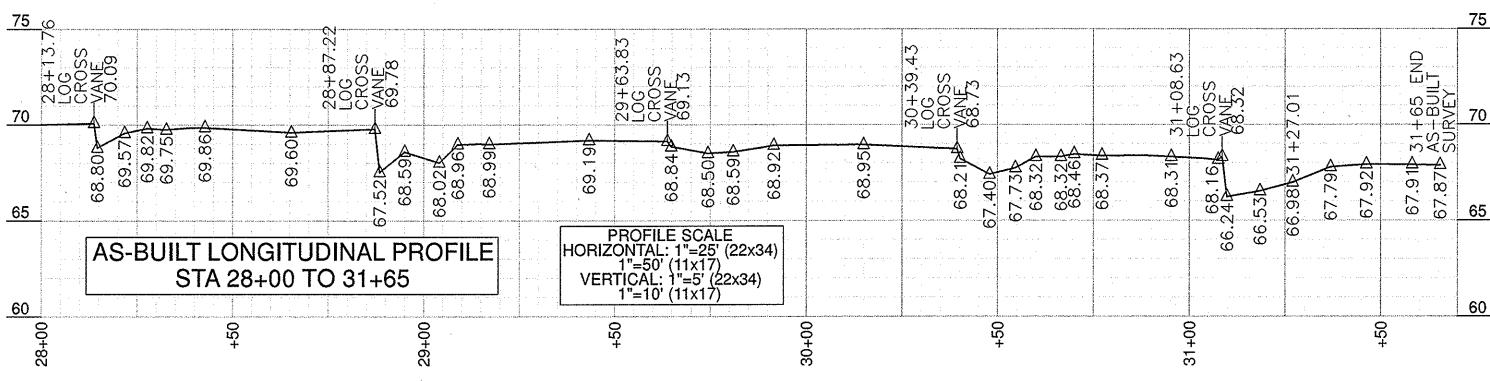
I, ELISABETH G. TURNER, AS A DULY REGISTERED PROFESSIONAL LAND SURVEYOR IN THE STATE OF NORTH CAROLINA, HEREBY CERTIFY THAT THE DATA SHOWN ON THIS DRAWING, WAS OBTAINED UNDER MY SUPERVISION, IS AN ACCURATE AND COMPLETE REPRESENTATION OF WHAT WAS CONSTRUCTED IN THE FIELD, AND THAT THE PHYSICAL DIMENSIONS OR ELEVATIONS SHOWN THUS ARE AS-BUILT CONDITIONS EXCEPT WHERE OTHERWISE NOTED HEREON. WITNESS MY ORIGINAL SIGNATURE, REGISTRATION NUMBER AND SEAL THIS 6th DAY OF SEPTEMBER, 2013.

ELISABETH G. TURNER, P.L.S. #L-4440

GENERAL NOTES

- 1. ALL DISTANCES ARE HORIZONTAL UNLESS OTHERWISE NOTED.
- 2. THE VERTICAL DATUM IS NAVD88
- 3. THE BASIS OF BEARINGS IS NCGS STATE PLANE GRID COORDINATES NAD83 (NSRS 2007) DATUM.
- 4. CONTROL IS BASED ON EXISTING CONTROL DATA AS SHOWN ON SHEET 3 OF THE DESIGN PLANS AND RECOVERED DURING THE CONSTRUCTION & AS-BUILT SURVEYS. ADDITIONAL CONTROL ESTABLISHED USING GPS/RTK METHODS PRIOR TO CONSTRUCTION. THE CONTROL POINTS USED DURING THE AS-BUILT SURVEY ARE LISTED ON SHEET
- 5. THIS MAP IS NOT FOR RECORDATION, SALES, OR CONVEYANCES AND DOES NOT COMPLY WITH G.S. 47-30 MAPPING REQUIREMENTS.
- 6. THE SOLE PURPOSE OF THIS SURVEY IS TO SHOW THE CONSTRUCTED STREAM AND THE FEATURES RELATED TO THE RESTORATION PROJECT. 7. THE LONGITUDINAL STATIONING SHOWN ON THE PLAN VIEW AND PROFILE IS THE AS-BUILT SURVEY LENGTH WHICH MAY VARY FROM THE DESIGN LENGTH. 8. FEATURES OUTSIDE THE AS-BUILT LIMITS OF DISTURBANCE INCLUDING BUT NOT LIMITED TO EXISTING UTILITIES, EASEMENTS, DRAINAGE, & PROPERTY LINES WERE NOT LOCATED BY TURNER LAND SURVEYING, PLLC AND WERE NOT PROVIDED BY DESIGNER.
- 9. CONSERVATION EASEMENT LINE SHOWN PROVIDED BY EEP AND WAS NOT SURVEYED BY TURNER LAND SURVEYING, PLLC.
- 10. FOR CONSERVATION EASEMENT REFERENCE SEE THE MAP TITLED "CONSERVATION EASEMENT SURVEY FOR THE STATE OF NORTH CAROLINA, ECOSYSTEM ENHANCEMENT PROGRAM, UT TO NEUSE (THE BIG DITCH)" BY JON ERIC DAVIS, PLS L-3464, OF SEPI ENGINEERING LOCATED IN PLAT CABINET N, SLIDE 46 D & E AS RECORDED IN THE WAYNE COUNTY REGISTER OF DEEDS. FOR CONSERVATION EASEMENT REVISION SEE ALSO DB 2871, PAGE 720. 11. ALL TREES SHOWN ARE PLANTED BALL & BURLAP UNLESS OTHERWISE NOTED.





28+00 AS-BUILT SURVEY (FO NEUSE (BIG I STA PROFILE ∞ర PLAN DATE: SURVEYED BY: DRAWN BY:

50Z

TO 31+65

PLLC

SURVEYING

TURNER

05/29/13 DST/EGT REVIEWED BY: DST/EGT PROJECT TLS-13-002 FILE: UT to Neuse BD _92682_TLS_AB_F SCALE: AS SHOWN

5 of 6

