

# Public Information Meeting: Davidson Asbestos Community Site

January 13, 2020



#### Carolina Asbestos Corporation and Davidson Asbestos Community Site



The "Donut" is the residential area surrounding former Carolina Asbestos Corporation site.

The "Donut Hole" is the former Carolina Asbestos Corporation property located 301 Depot Street.

#### **Community Questions**

- How is asbestos risk is being managed?
- What are the tools being used and proposed?
- Who will manage this Asbestos Watch Area?

Initial EPA Map 2016



# Site Summary: Background



- Developed in 1890s with a warehouse for a cotton mill.
- Former operations: Linden Cotton Mill, Davidson Cotton Mill, and Carolina Asbestos Corporation. Currently, it is commercial and warehouse use.
- The property manufactured asbestos products 1930s-1960s.







# Carolina Asbestos Corporation



Carolina Asbestos Corporation generated asbestos waste during manufacturing activities, 1930s through 1960s.

- Raw materials were transported to the site via rail and unloaded in the eastern portion of the original warehouse.
- Asbestos waste was disposed in the western portion of the property within a former holding pond.

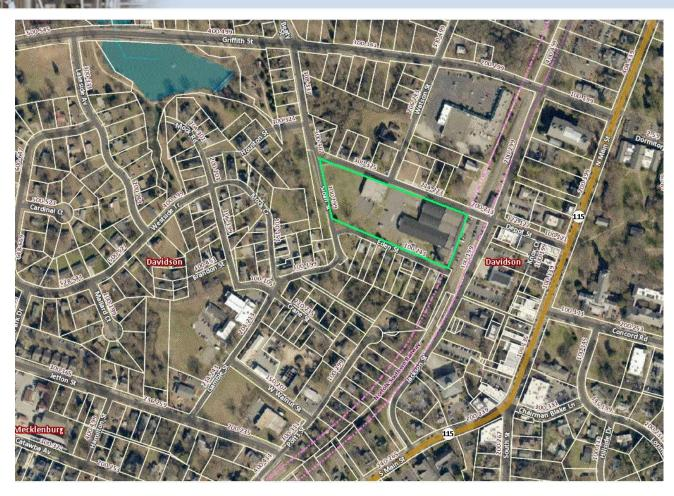






## Davidson Community Asbestos Site





What is the Davidson Asbestos Site?

- Asbestos containing material (ACM) was reportedly moved from a former manufacturing facility.
- This material was reportedly used as fill soil by area residents on their properties.



# Initial Complaint



- Public information meeting held by a developer with local citizens for redevelopment of the former Carolina Asbestos Corporation property.
- Citizens expressed great concerns over redevelopment and asbestos exposure to human health and environment.
- NCDEQ learned of potential asbestos issues at the property and surrounding residential properties.
- September through November 2016: NCDEQ contacts EPA to investigate the site and the surrounding area.

# Release of Asbestos at the Property November 2016

- The NCDEQ and EPA identified suspect asbestos-containing material (ACM) along Eden and Sloan streets.
- The release was a result of varmints digging into the slope along Sloan Street and erosion from rain events.
- The suspected material was analyzed and confirmed to be 70% asbestos.









November 2016



#### November 2016



- Current owner conducted emergency removal of ACM from the street and controls further releases (November 2).
- The work was overseen by the EPA.
- EPA inspects residential properties in the surrounding area for asbestos.







Department of Environmental Quality

## Initial Response Follow-up 2016



Nov. 6 – EPA, NCDEQ, NCDHHS and property manager conducted an inspection of the completed removal action by HEPACO.

Nov. 15 – NCDEQ, NCDHHS and EPA met with the Town of Davidson:

- Update on planned residential work and completed work at the property.
- Requested a lawn mowing and leaf blowing restriction.
- Temporary moving the bus stop on Sloan Street.
- Develop plans to notify anyone working in the area about the potential risk of coming into contact with ACM.
- Communication strategy and need for public meetings and weekly agency calls.



"Donut" residential area surrounding 301 Depot Street Property.

 Residential properties assessed and mitigated by EPA for ACM.

"Donut Hole" is the 301 Depot Street Property

- NCDEQ took the lead to repair and reduce exposure of ACM on the property.
- Long-term solution to be implemented as part of a Brownfields redevelopment.





# Carolina Asbestos Corporation and Davidson Asbestos "Community" Sites



Abatement Actions at Donut Hole.....









Bare soil areas on the property covered



5 traps set at the property





#### NCDEQ Oversees Repair of Slope at the Former Carolina Asbestos Corporation







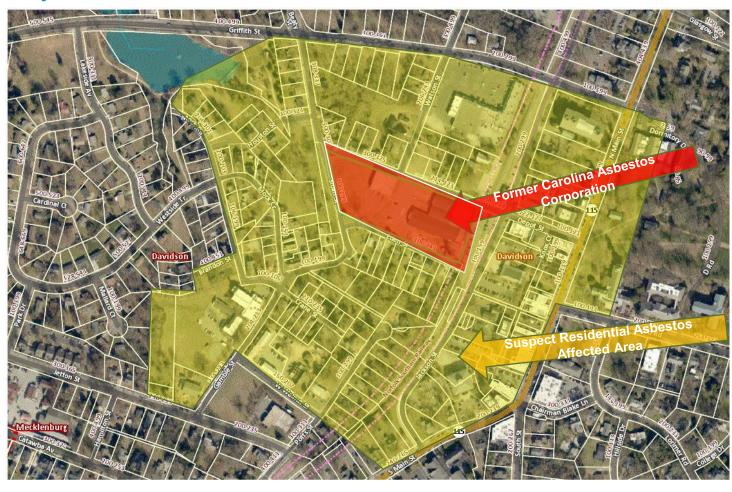


Department of Environmental Quality



# Davidson Asbestos Community Site



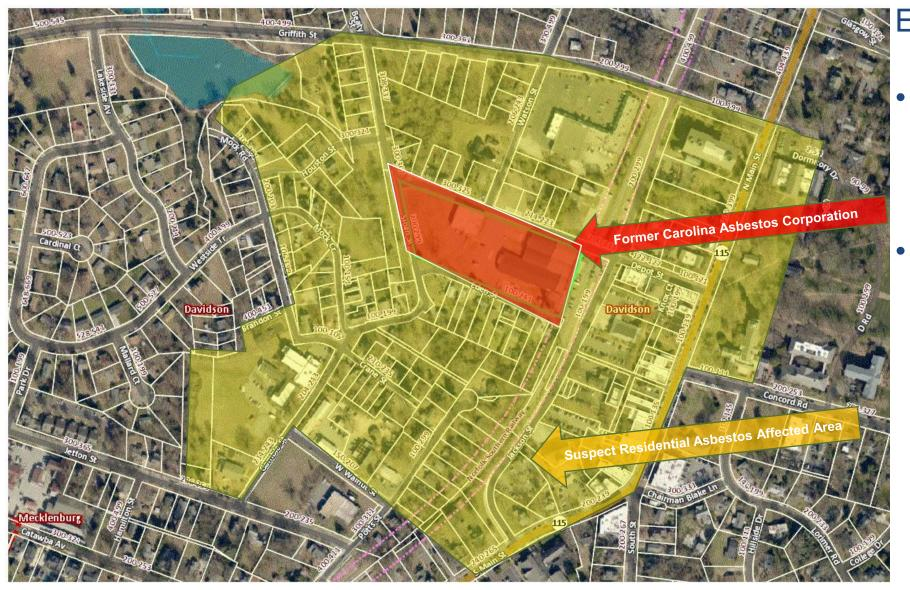


**Initial EPA Sites Map** 

Department of Environmental Quality

1<sup>st</sup> Public Meeting December 6, 2016



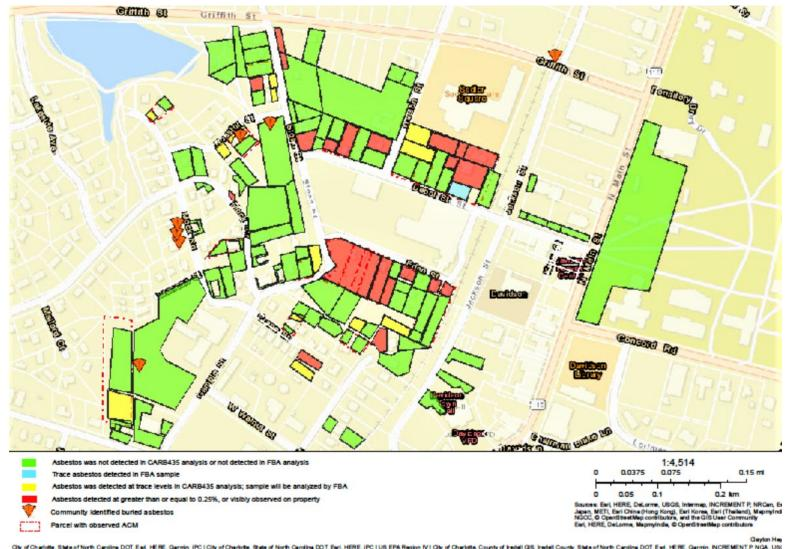


#### **Estimated Affected Area:**

- After 1<sup>st</sup> public meeting and conversations with area residents
- EPA offered to sample properties and do visual assessment of the potential affected area



# Final EPA Assessment Map



Sample Data Map:

- EPA sampled 77 properties
- 332 total composite soil samples
- 20 properties required mitigation based on soil sample results
- 12 properties based on visual
- 32 properties were mitigated in total





# EPA Mitigation Area Map





- Between May and September 2017 EPA mitigated ACM within the neighborhood
- 32 properties were mitigated in total



A constant and a cons

# Visible Asbestos in the Soil



# Residential Area Mitigation....Donut







Removal of 1-2 feet of asbestos containing soil


Visual barrier with fence material

# Restoration of Mitigated Areas





1-2 feet of certified clean topsoil added



Fertilizer and sod cover added



## Disposal of ACM and Impacted Soils





Approximately 6,204 tons of asbestos-containing waste was disposed at two State of North Carolina-approved asbestos landfills.





## EPA Actions Recap

#### For the Donut.....



- Removal activities occurred between May 2017 through August 2017.
- EPA sampled 77 properties. 32 were found to require further action.



#### Removal:

- Excavated asbestos containing soil.
- Replaced with clean fill.
- Covered with sod grass.
- Restored areas to their original condition.



# Current Risk Management Post-Removal and Restoration



- State, county and town governments working to promote and maintain awareness.
  - Distribution of public health information and how to avoid exposure.
  - Town asbestos webpage dedicated to providing information to community on the asbestos issue with links to additional guidance and contacts.
  - NCDEQ and NCDHHS updating materials on best practices so work can be done safely.



# Proposed Risk Management and Awareness Plan



- Town webpage dedicated to the management area with links to additional information and contacts.
- Mecklenburg County Polaris Tool to identify the area where ACM might be found.
- NCDEQ Inactive Hazardous Site Branch (IHSB) and NCDHHS to provide advice and review before and during soil disturbance, so it is done safely.
- Work with NCDOT, Charlotte Water and other entities to ensure proper testing and asbestos management is in place as needed for future projects.



# Activities that Require Risk Management and Awareness

- Property specific intrusive work
  - Plantings
  - Foundations
  - Driveways
  - Grading
- Road and Right-of-Way Work
  - Sloan Potts realignment/Connector
- Utility Work
  - Water Main extension
  - Repairs and Maintenance
- Other work
  - Environmental sampling, testing and excavation









# Management Tools

#### Davidson Asbestos Watch Area (AWA)



#### Town Of Davidson:

- Webpage dedicated to the Asbestos Watch Area with links to additional information and government contacts
- Planning Department will flag permits within the Asbestos Watch Area
- www.townofdavidson.org/asbestos

#### Mecklenburg County:

- Polaris Tool to identify Asbestos Watch Area where ACM has been observed or may be found
- Permit Departments to use Asbestos Watch Area and any town-flagged permits
- Register of Deeds to be notified of the Asbestos Watch Area
- http://polaris3g.mecklenburgcountync.gov/





## Management Tools

#### Davidson Asbestos Watch Area (AWA)



#### **NCDEQ:**

- As needed provide information and oversight before and during soil disturbance work so it is done safely.
- Include Asbestos Watch Area in Site Locator Tool
- <a href="https://deq.nc.gov/about/divisions/waste-management/waste-management-rules-data/waste-management-gis-maps">https://deq.nc.gov/about/divisions/waste-management/waste-management-rules-data/waste-management-gis-maps</a>

#### **NCDHHS:**

- As needed provide information and oversight before and during soil disturbance work so it is done safely.
- Provide educational materials to residents related to health concerns as needed
- https://epi.dph.ncdhhs.gov/asbestos/ahmp.html

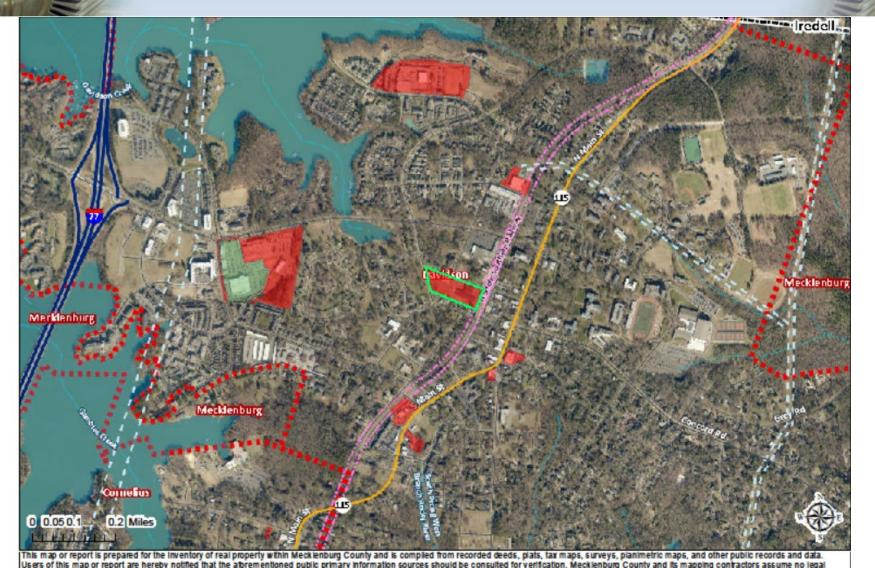
#### **Area Neighbors:**

Use the resources above to help manage your neighborhood safely



#### Other Davidson Sites Included In Polaris

**Near Depot Street** 



Properties highlighted in red are managed by state and federal environmental programs.

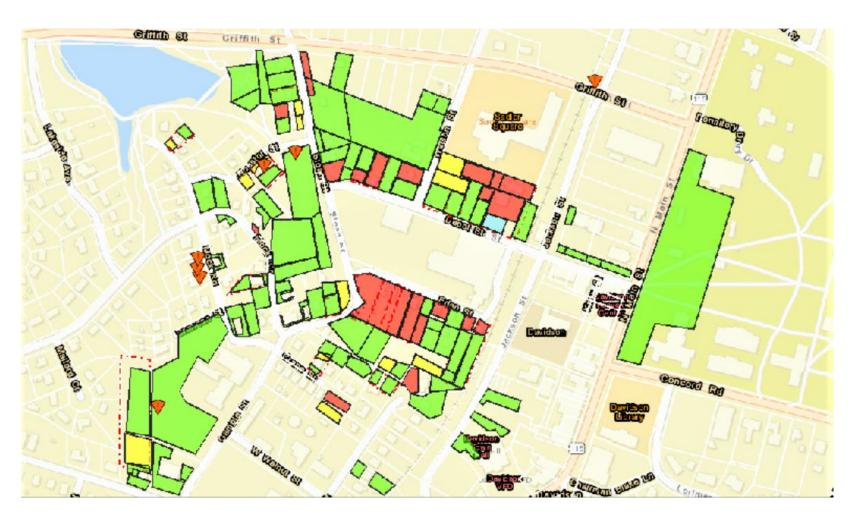
These sites are shown on Mecklenburg County's Polaris system and NCDEQ Site Locator Tool.





# Sampling Data Used to Define Proposed Asbestos Watch Area (AWA)







# Proposed Asbestos Watch Area Option A



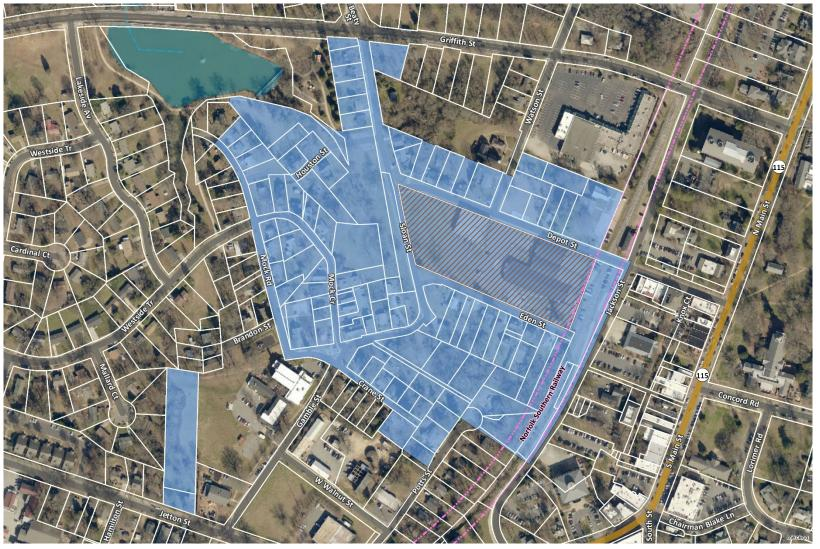


#### **Option A: Buffered AWA**

Creates AWA District that uses data as a guide and adds a buffer area to create boundaries in line with roads or blocks







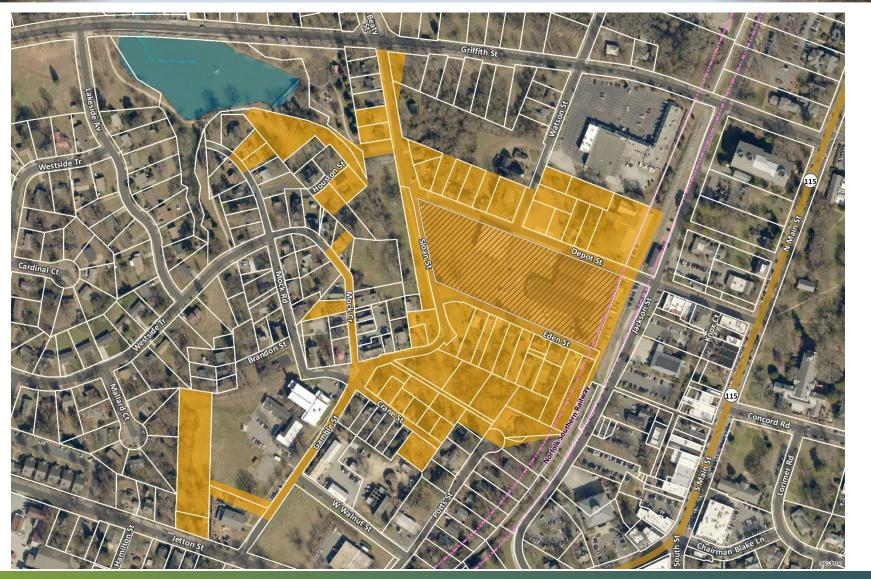
#### **Option B**

Create an AWA district based on the data and includes in-between parcels as a safety factor



# Proposed Watch Area

Option C



#### **Option C**

Creates an AWA District based primarily on the areas where asbestos was detected in samples or observed. Excludes parcels not tested and those tested that did not exceed removal action levels.



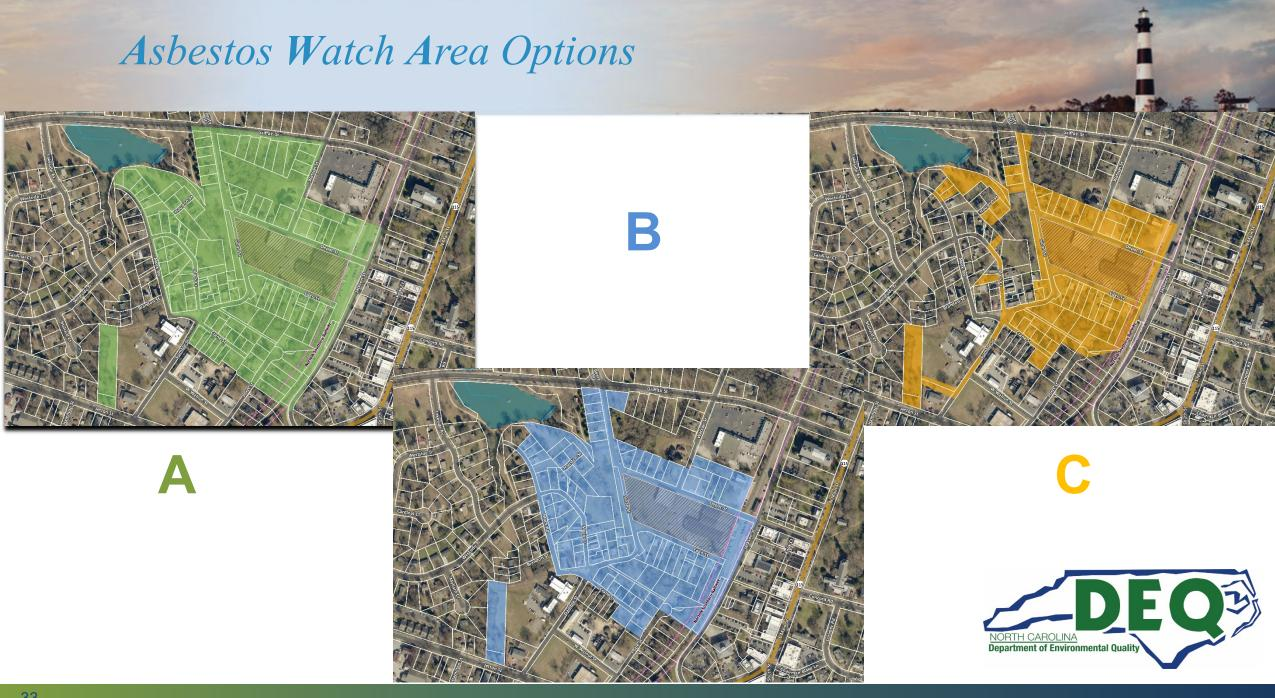
## Asbestos Watch Area (AWA)



#### **Benefits:**

- Defines a district to promote awareness to ensure that soil disturbances are done safety in this area.
- Provides ability for annual notification to tenants and owners within the area.
- Provides the assurance of long-term management of the area by multiple agencies ready to assist residents.
- Allows for community to report any issues to government agencies.







- NC DOT U-5907 Proposed extension of Potts to Sloan Street, including the addition of multiuse trail on Potts Street from NC 115 to Griffith Street and the additional of a roundabout at the Sloan Street/Griffith Street Intersection.
- Charlotte Water Davidson Water Transmission Main Phase III Extension of NC 115.
- Brownfields redevelopment (BF No 19041-15-060) of IHSB Former Carolina Asbestos Corporation IHSB NONCD000305



# Government Agencies





















#### North Carolina Department of Environmental Quality

**Miguel Alvalle** – Project Manager - Hydrogeologist, Division of Waste Management, Inactive Hazardous Sites Branch Superfund Section (704)-663-1699 office (704)-663-6040 fax Email: <a href="mailto:Miguel.Alvalle@ncdenr.gov">Miguel.Alvalle@ncdenr.gov</a>

**Jim Bateson -** Section Chief, Division of Waste Management, Superfund Section (919) 707-8329 office/fax Email: <a href="mailto:james.bateson@ncdenr.gov">james.bateson@ncdenr.gov</a>

**Carolyn Minnich** – Project Manager, Division of Waste Management, Brownfields Program (704)-661-0770 office/mobile Email: <a href="mailto:carolyn.minnich@ncdenr.gov">carolyn.minnich@ncdenr.gov</a>

**Laura Leonard**- Public Information Officer, N.C. Department of Environmental Quality (919)-707-8233 office/fax Email: <a href="mailto:laura.leonard@ncdenr.gov">laura.leonard@ncdenr.gov</a>





#### North Carolina Department of Health and Human Services

**Jeffery W. Dellinger** - Industrial Hygiene Consultant Supervisor, Division of Public Health, OEE/EH Services Branch (919) - 707-5972 office (919) - 870-4808 fax Email: <u>Jeff.dellinger@dhhs.nc.gov</u> Web: <a href="http://epi.dph.ncdhhs.gov/asbestos/healthaz.html">http://epi.dph.ncdhhs.gov/asbestos/healthaz.html</a>

**Beth Dittman** - Toxicologist and Public Health Assessor, Division of Public Health, Occupational and Environmental Epidemiology Branch (919) 707 5906 office (919) 870 4807 fax Email: <a href="mailto:Beth.Dittman@dhhs.nc.gov">Beth.Dittman@dhhs.nc.gov</a>

#### **Mecklenburg County Government**

**Shawna W. Caldwell, P.G. -** Hydrogeologist, Mecklenburg County Government Groundwater and Wastewater Services 980-314-1626 Office Email: <a href="mailto:shawna.caldwell@mecklenburgcountync.gov">shawna.caldwell@mecklenburgcountync.gov</a>

#### Thank you

# Questions, Comments, Feedback....

