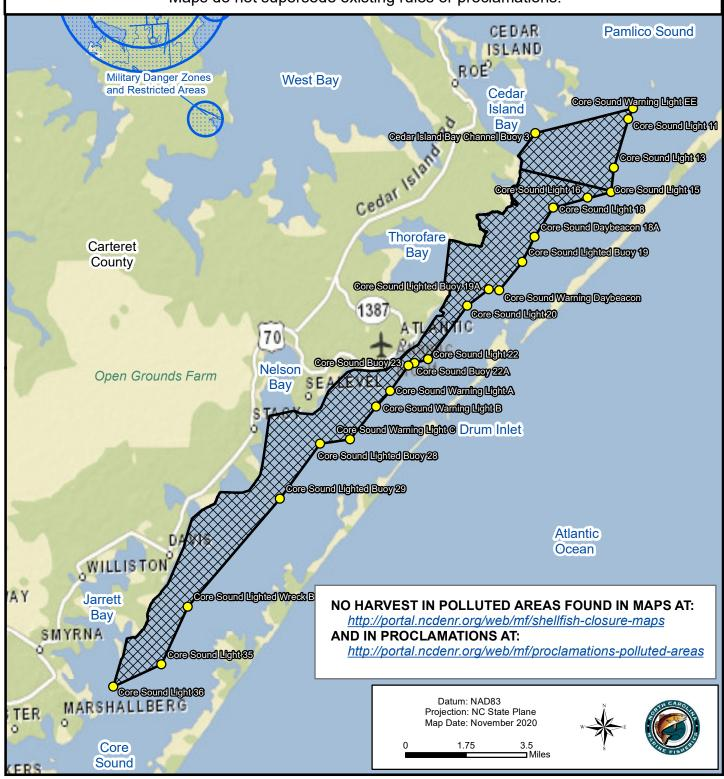
Maps are provided for illustrative purposes to assist the public.

Maps do not supersede existing rules or proclamations.





PROCLAMATION SF-7-2020

I.A. Core Sound

Map 1



Mechanical Clam Harvesting Areas

Maps are provided for illustrative purposes to assist the public. Maps do not supersede existing rules or proclamations. 70 North River Gillikin Ra Ward River Creek Club Goose Bay os Island Rd Live Oak St Gloud Tumer Creek The Straits The Straits Lennoxville Rd sland Cap NO HARVEST IN POLLUTED AREAS FOUND IN MAPS AT: http://portal.ncdenr.org/web/mf/shellfish-closure-maps Datum: NAD83 Projection: NC State Plane AND IN PROCLAMATIONS AT: Map Date: November 2020 http://portal.ncdenr.org/web/mf/proclamations-polluted-areas 0.5



PROCLAMATION SF-7-2020

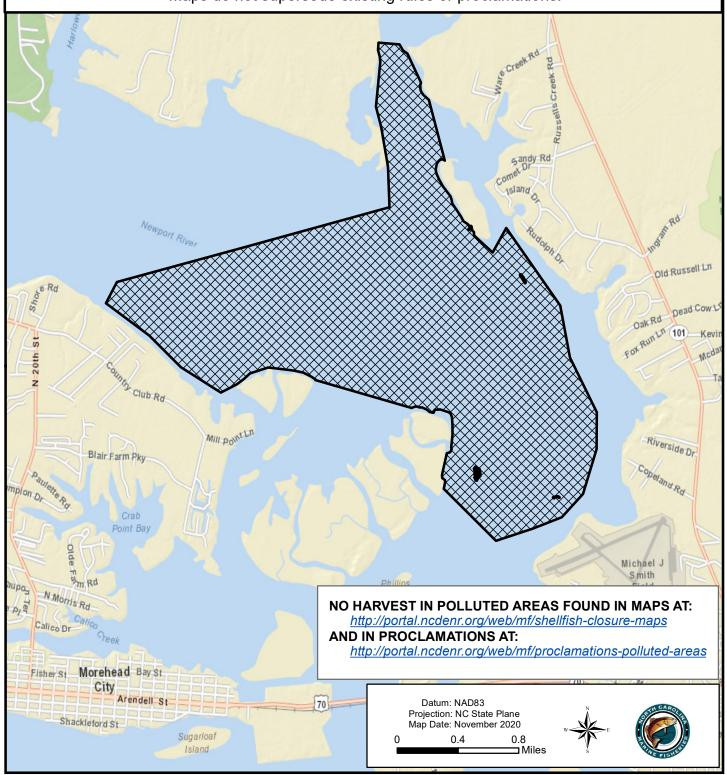
I.A. North River

XXX

Mechanical Clam Harvesting Areas

. Miles

Maps are provided for illustrative purposes to assist the public. Maps do not supersede existing rules or proclamations.





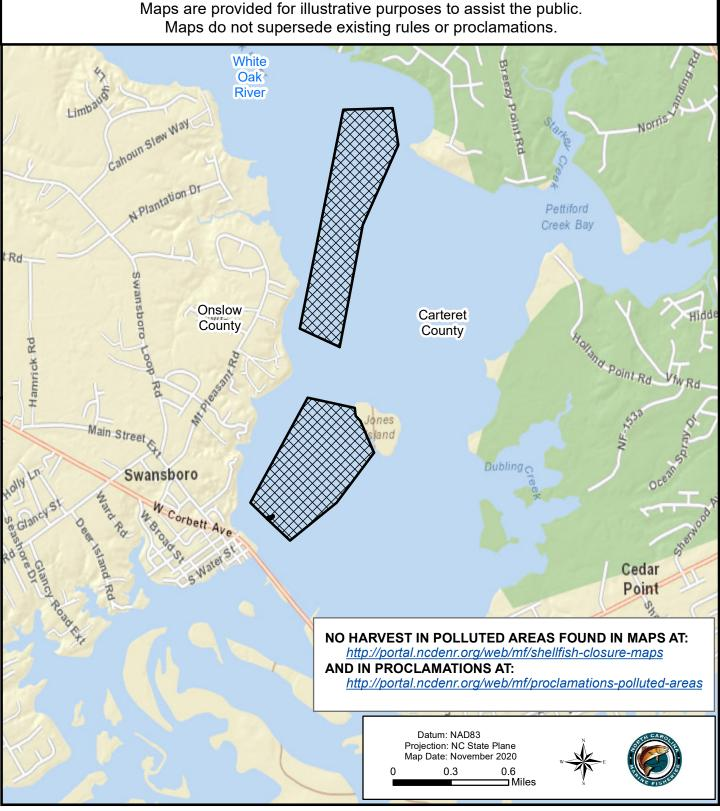
PROCLAMATION SF-7-2020

I.A. Newport River

Map 3



Mechanical Clam Harvesting Areas





PROCLAMATION SF-7-2020

I.A. White Oak River



Mechanical Clam Harvesting Areas

Maps are provided for illustrative purposes to assist the public. Maps do not supersede existing rules or proclamations. Sallier's Bay Military Danger Zones Sallier's and Restricted Are Inset Map #1 Bay New River Military Danger INTRACOASTAL WATER SNEADS FERR Zones and Restricted New River Inlet Areas Chadwick Bay Onslow County Marker "65" Carteret⁹ County Atlantic Ocean Inset Map #2 0.125 0.25 Miles Morris **INTRACOASTAL** Landing WATERWAY Island Dr Datum: NAD83 Projection: NC State Plane Map Date: November 2020 Miles Morris Landing Moll Island NO HARVEST IN POLLUTED AREAS FOUND IN MAPS AT: http://portal.ncdenr.org/web/mf/shellfish-closure-maps



AND IN PROCLAMATIONS AT:

http://portal.ncdenr.org/web/mf/proclamations-polluted-areas

PROCLAMATION SF-7-2020

I.C. Intracoastal Waterway, from Marker "65" south of Sallier's Bay, to Marker "49" at Morris Landing.





0.2 ☐Miles



Mechanical Clam Harvesting Areas

Maps are provided for illustrative purposes to assist the public. Maps do not supersede existing rules or proclamations. Bishop NO HARVEST IN POLLUTED AREAS FOUND IN MAPS AT: Onslow Morris Landing County AND IN PROCLAMATIONS AT: http://portal.ncdenr.org/web/mf/proclamations-polluted-areas Inset Map #1 **Batts Mill** Morris Creek Landing 210 Pender County W. Hew River Dr. N Shore Dr Marker #49 0.05 0.1 ☐ Miles 0.75 Miles 0.375 Datum: NAD83 Ra **Beckys** Topsail Sound Projection: NC State Plane Map Date: November 2020 Creek Inset Map #2 Virginia Creek "BC" Marker **Banks** "BC" Marker Channel **Atlantic** Ocean



Banks

Channel

PROCLAMATION SF-7-2020

I.D. within and 100 feet on either side of the Intracoastal Waterway from Marker #49 at Morris Landing to "BC" Marker at Banks Channel.







0.05

0.1

Miles

Mechanical Clam Harvesting Areas