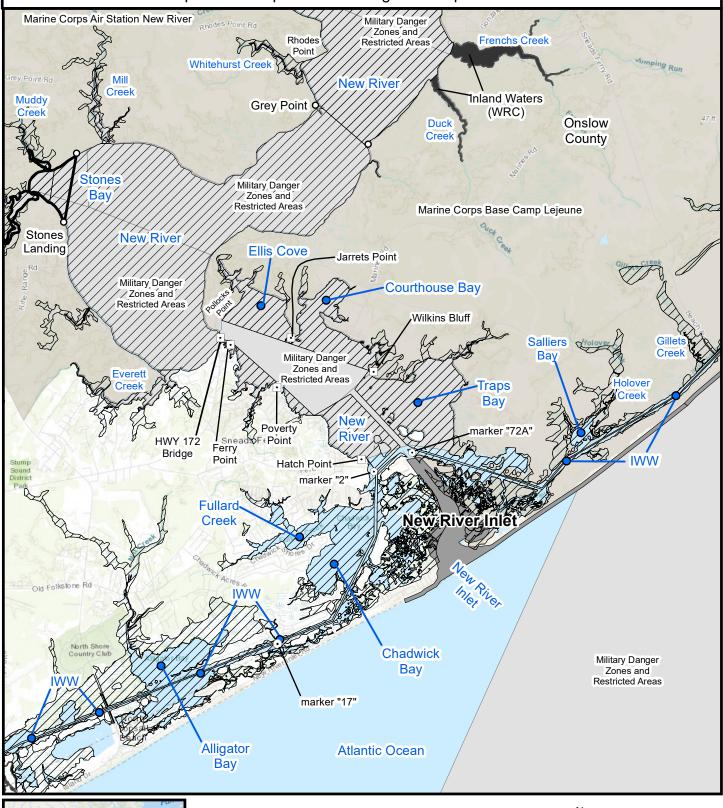


## Maps are provided for illustrative purposes to assist the public. Maps do not supersede existing rules or proclamations.





Crab Spawning Sanctuaries (closed to trawling Mar. 1 through Oct. 31 as noted in III. K.)

Closed to shrimping and crab trawling except as noted in III. G

## PROCLAMATION SH-2-2020



Map 3

Map Date: May 2020

North Carolina DEQ - Division of Marine Fisheries





Crab Spawning Sanctuaries (closed to trawling Mar. 1 through Oct. 31 as noted in III. K.)

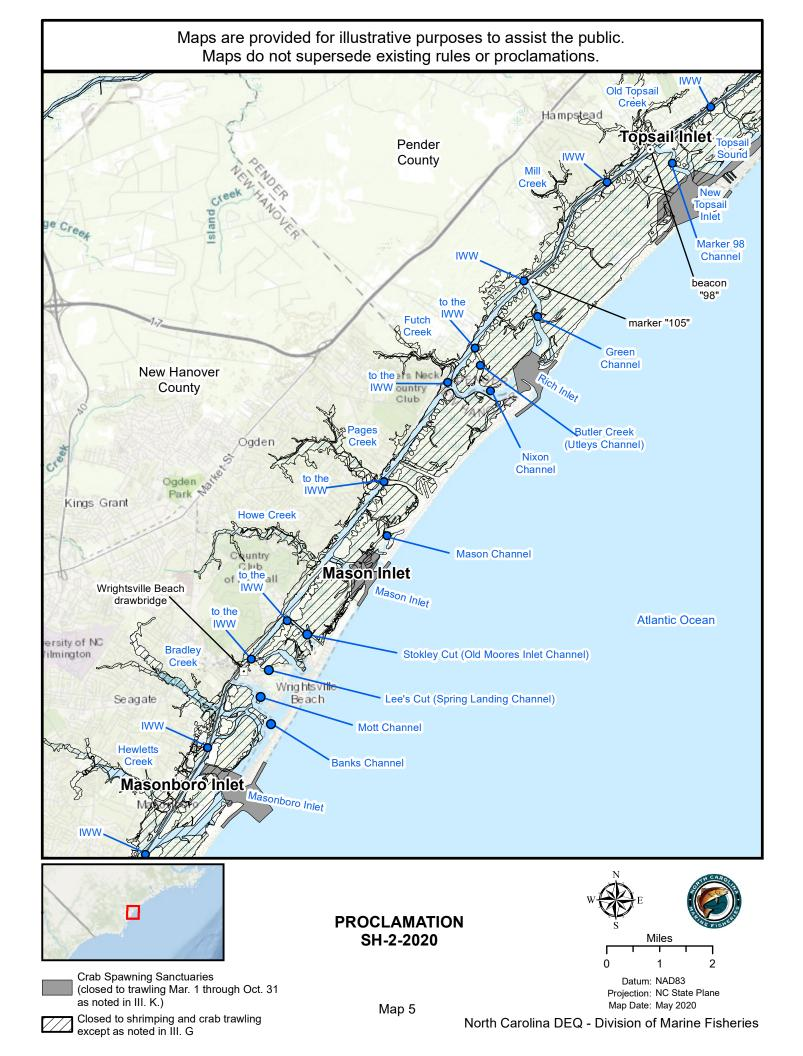
Closed to shrimping and crab trawling except as noted in III. G

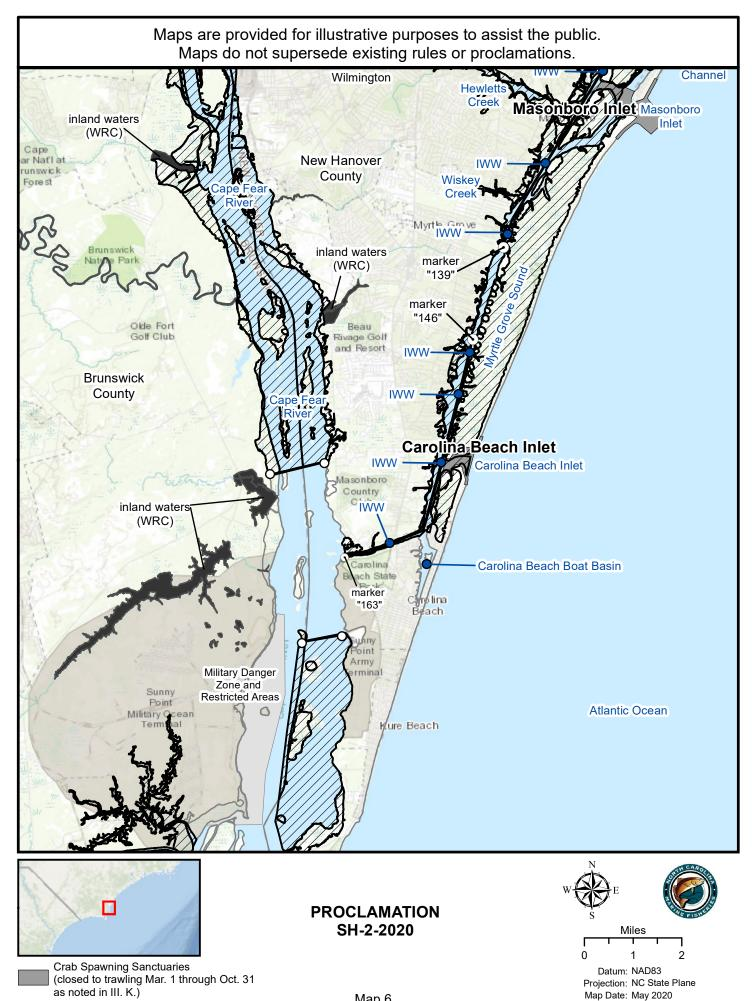
## SH-2-2020

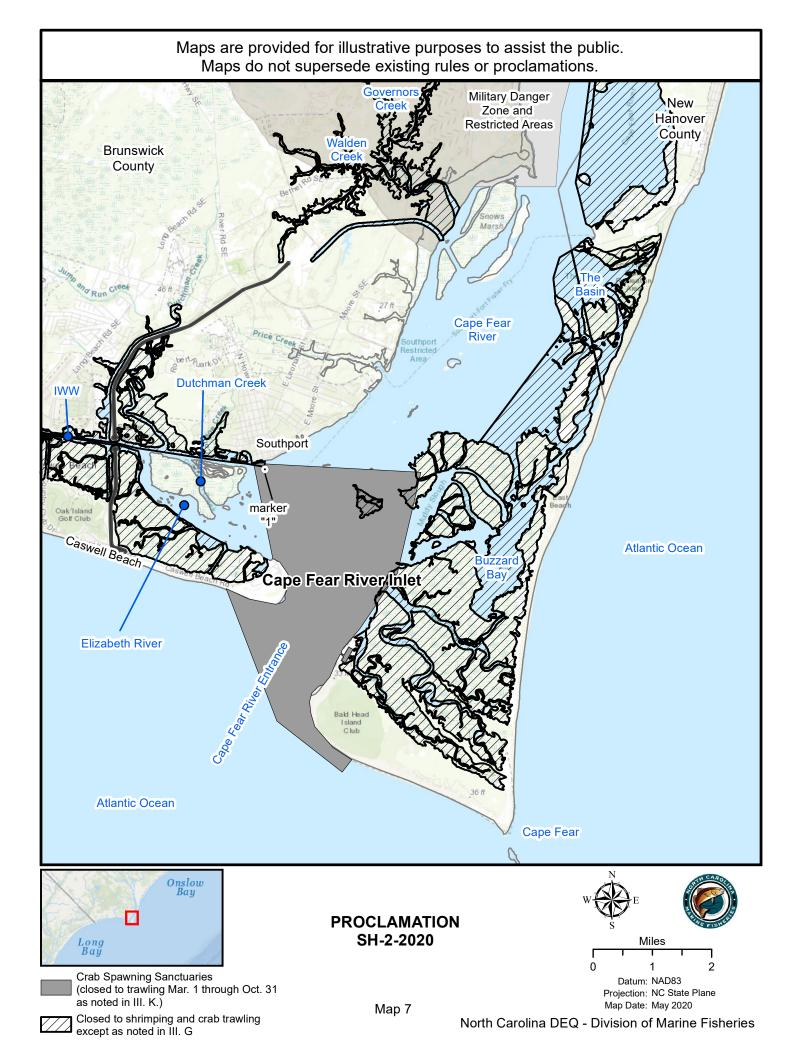


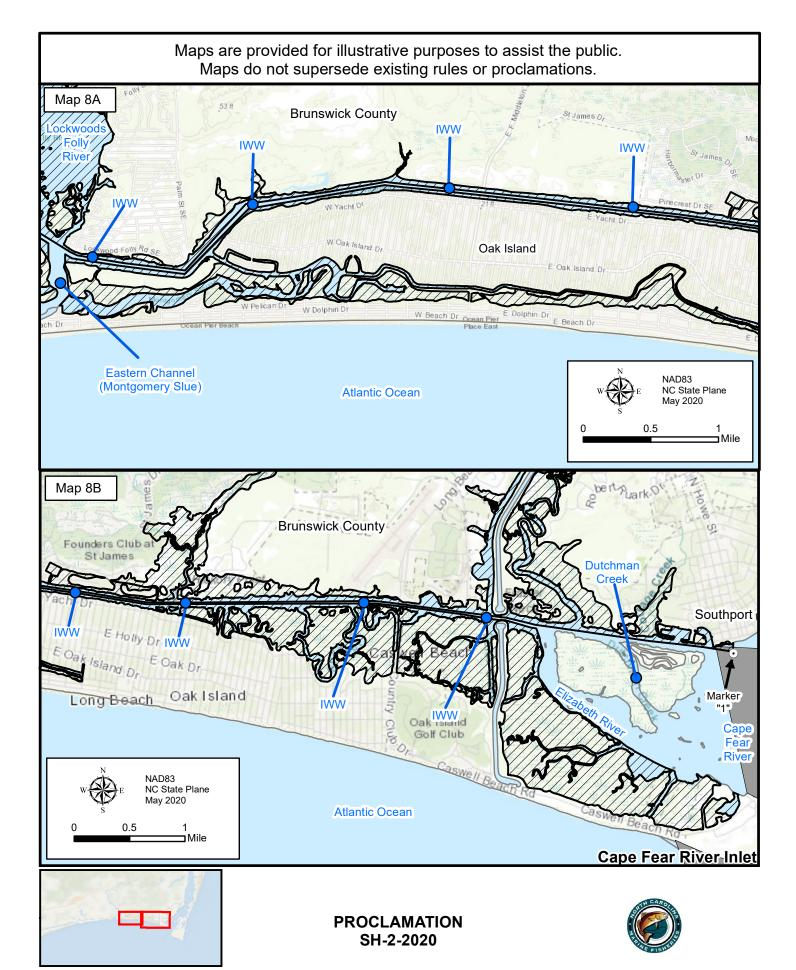
Map 4

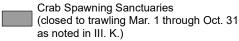
North Carolina DEQ - Division of Marine Fisheries



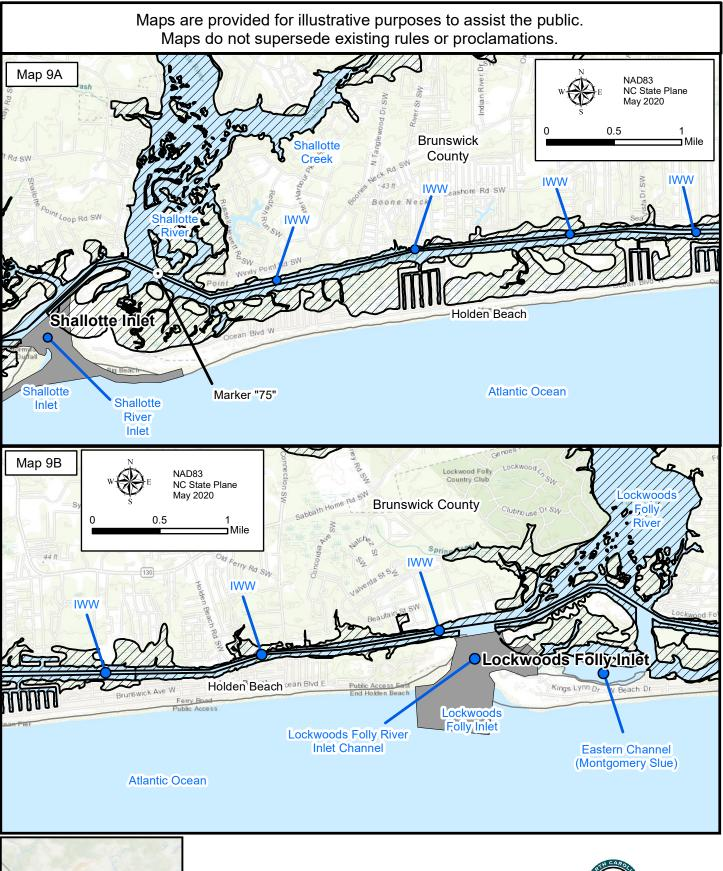








Datum: NAD83 Projection: NC State Plane Map Date: May 2020

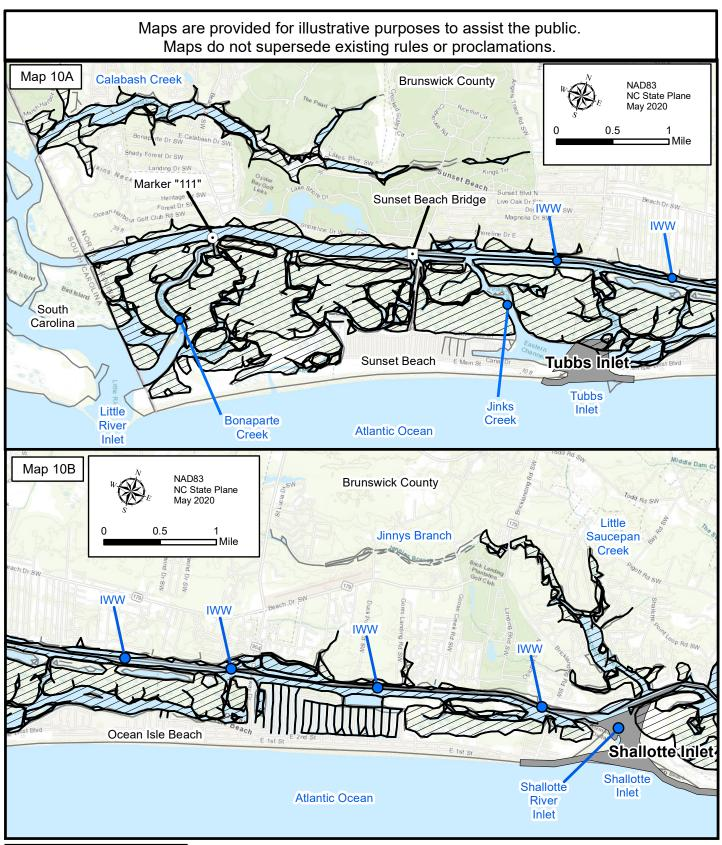




PROCLAMATION SH-2-2020



Datum: NAD83 Projection: NC State Plane Map Date: May 2020





## PROCLAMATION SH-2-2020



Crab Spawning Sanctuaries (closed to trawling Mar. 1 through Oct. 31 as noted in III. K.)

Map 10

Datum: NAD83 Projection: NC State Plane Map Date: May 2020