# High Rock Lake Nutrient Management Strategy Status Update **EMC Water Quality Committee** September 8, 2010

#### **PURPOSE**

Provide information about status of nutrient management strategy development for High Rock Lake.

#### **AGENDA**

- Regulatory Driver
- History
- Development of Models
- Data Collection Efforts
- Next Steps

### Session Law 2005-190 (aka SB981)

#### 4. Other drinking water supply reservoirs

- If DWQ has prepared or updated a calibrated nutrient response model since July 1, 2002 for an impaired drinking water supply reservoir,
- There can be no new or increased wastewater nutrient loading allocation,
- Until permanent rules to implement the nutrient management strategy become effective...

### Statutory Requirements

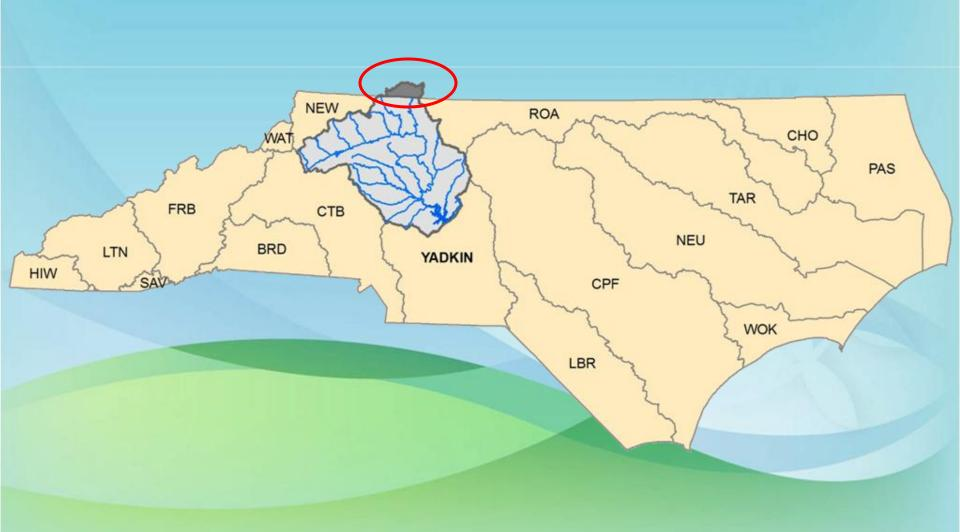
SL 2005-190 ("Senate Bill 981")

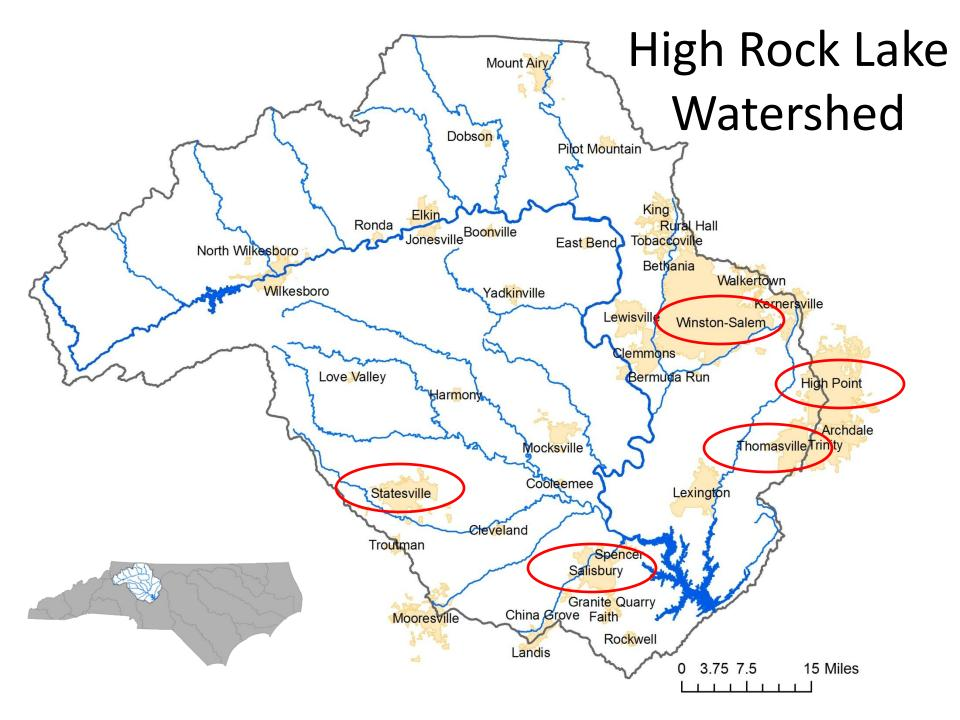
The nutrient management strategy shall be based on a calibrated nutrient response model that meets the requirement of G.S. 143-215.1(c5)

• G.S. 143-215.1(c5)

A calibrated nutrient response model shall be developed by the Department in conjunction with the affected parties and is subject to approval by the Commission


# High Rock Lake Watershed





## History

- 1928 Dam construction completed
- Dam owned and operated by Alcoa Power Generating, Inc



#### History

• First listed for chlorophyll-a in 2004

Entire lake currently impaired for chlorophyll-a

DWQ formed Technical Advisory Committee

(TAC) in 2005



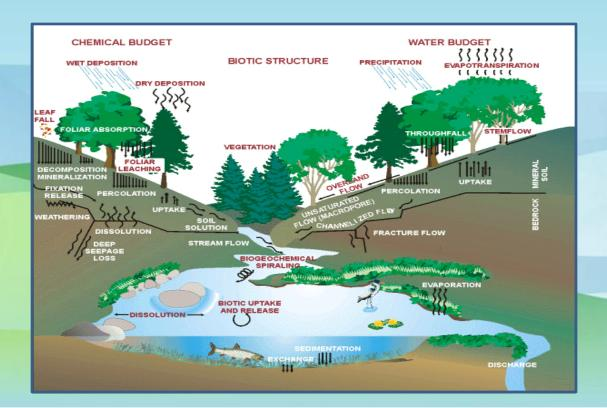
#### **High Rock TAC Members**

- Winston-Salem
- Salisbury
- Kernersville
- Duke Energy
- Alcoa
- Yadkin Riverkeeper\* (since Mar 2009)

- DWQ
- DOT
- DSWC
- Piedmont-Triad COG
- Keep Iredell Clean
- DEH\* (since Sept 2009)

#### Development of Models

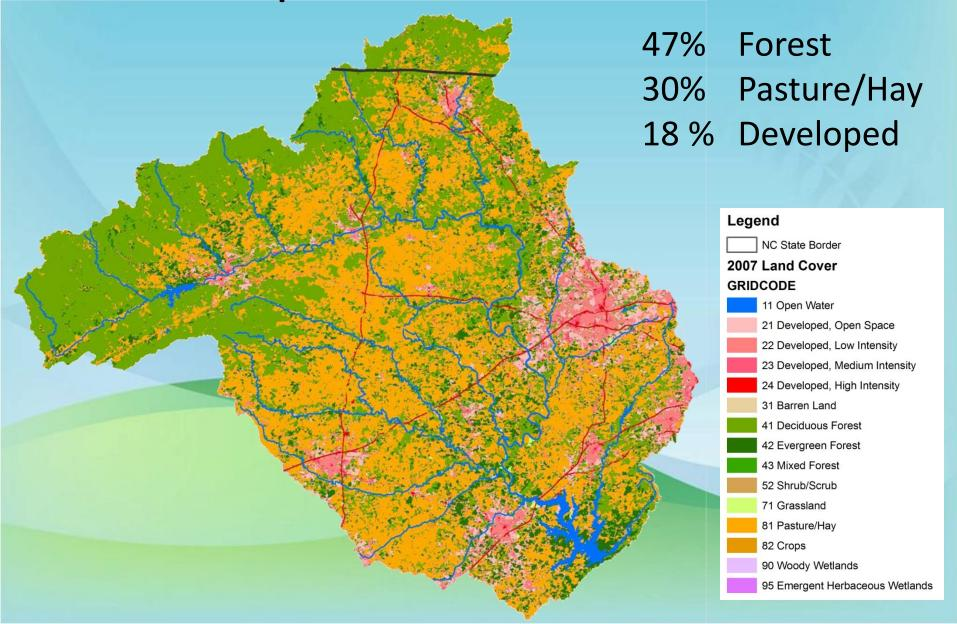
- TetraTech under contract for both watershed and nutrient response model development
- Coordination with DWQ/EPA/TAC



#### **Updated Land Cover**

- 319-Funded Updated Land Cover awarded to NC Center for Geographic Information and Analysis in FY-2007
  - 2006 and 2007 imagery
  - Percent imperviousness estimation
  - GIS Tools and Input Layers for Modeling

#### **Updated Land Cover**



#### Monitoring

- 319-Funded Intensive Monitoring awarded to Yadkin Pee-Dee River Basin Association (YPDRBA) FY-2007
  - April 2008-March 2010
  - Many partners/cooperative effort
  - Included both lake and watershed
  - Included storm events
  - Database development



#### High Rock Lake Next Steps

- DWQ expects draft models and documentation around end of 2010
- Review by DWQ/EPA/TAC
- TetraTech to finalize models
- Turn models over to DWQ

### High Rock Lake Next Steps

- DWQ runs reduction scenarios
- Final model coming to WQC for approval to take to EMC sometime in mid-2011
- Stakeholder/rulemaking process

